PECOS DISTRICT DRILLING CONDITIONS OF APPROVAL

OPERATOR'S NAME: Devon Energy Production Company, L.P.

LEASE NO.: | NMNM-061360

WELL NAME & NO.: | Gaucho Unit 59H

SURFACE HOLE FOOTAGE: 0350' FSL & 1235' FEL BOTTOM HOLE FOOTAGE 0330' FNL & 1700' FEL

LOCATION: | Section 29, T. 22 S., R 34 E., NMPM

COUNTY: | County, New Mexico

Commercial Well Determination

A commercial well determination shall be submitted after production has been established for at least six months.

Unit Wells

The well sign for a unit well shall include the unit number in addition to the surface and bottom hole lease numbers. This also applies to participating area numbers. If a participating area has not been established, the operator can use the general unit designation, but will replace the unit number with the participating area number when the sign is replaced.

I. DRILLING

A. DRILLING OPERATIONS REQUIREMENTS

The BLM is to be notified in advance for a representative to witness:

- a. Spudding well (minimum of 24 hours)
- b. Setting and/or Cementing of all casing strings (minimum of 4 hours)
- c. BOPE tests (minimum of 4 hours)

☐ Lea County

Call the Hobbs Field Station, 414 West Taylor, Hobbs NM 88240, (575) 3933612

- 1. Hydrogen Sulfide (H2S) monitors shall be installed prior to drilling out the surface shoe. If H2S is detected in concentrations greater than 100 ppm, the Hydrogen Sulfide area shall meet Onshore Order 6 requirements, which includes equipment and personnel/public protection items. If Hydrogen Sulfide is encountered, provide measured values and formations to the BLM.
- 2. Unless the production casing has been run and cemented or the well has been properly plugged, the drilling rig shall not be removed from over the hole without

- prior approval. If the drilling rig is removed without approval an Incident of Non-Compliance will be written and will be a "Major" violation.
- 3. The operator has proposed to drill multiple wells utilizing a skid/walking rig. Operator shall secure the wellbore on the current well, after installing and testing the wellhead, by installing a blind flange of like pressure rating to the wellhead and a pressure gauge that can be monitored while drilling is performed on the other wells.
- 4. Option Setting surface casing with Spudder Rig
 - a. Notify the BLM when removing the Spudder Rig.
 - b. Notify the BLM when moving in the H&P Flex Rig. Rig to be moved in within 60 days of notification that Spudder Rig has left the location. Failure to notify or have rig on location within 60 days will result in an Incident of Non-Compliance.
 - c. Once the H&P Flex Rig is on location, it shall not be removed from over the hole without prior approval unless the production casing has been run and cemented or the well has been properly plugged. If the drilling rig is removed without approval an Incident of Non-Compliance will be written and will be a "Major" violation.
 - d. BOP/BOPE test to be conducted per Onshore Oil and Gas Order No. 2 as soon as H&P Flex Rig is rigged up on well. CIT for the surface casing shall be performed and results recorded on subsequent sundry pressure to be 1200 psi.
- 5. Floor controls are required for 3M or Greater systems. These controls will be on the rig floor, unobstructed, readily accessible to the driller and will be operational at all times during drilling and/or completion activities. Rig floor is defined as the area immediately around the rotary table; the area immediately above the substructure on which the draw works is located, this does not include the dog house or stairway area.
- 6. The record of the drilling rate along with the GR/N well log run from TD to surface (horizontal well vertical portion of hole) shall be submitted to the BLM office as well as all other logs run on the borehole 30 days from completion. If available, a digital copy of the logs is to be submitted in addition to the paper copies. The Rustler top and top and bottom of Salt are to be recorded on the Completion Report.

B. CASING

Changes to the approved APD casing program need prior approval if the items substituted are of lesser grade or different casing size or are Non-API. The Operator can exchange the components of the proposal with that of superior strength (i.e. changing from J-55 to N-80, or from 36# to 40#). Changes to the

approved cement program need prior approval if the altered cement plan has less volume or strength or if the changes are substantial (i.e. Multistage tool, ECP, etc.). The initial wellhead installed on the well will remain on the well with spools used as needed.

Centralizers required on surface casing per Onshore Order 2.III.B.1.f.

Wait on cement (WOC) for Water Basin:

After cementing but before commencing any tests, the casing string shall stand cemented under pressure until both of the following conditions have been met: 1) cement reaches a minimum compressive strength of 500 psi at the shoe, 2) until cement has been in place at least 8 hours. WOC time will be recorded in the driller's log. See individual casing strings for details regarding lead cement slurry requirements.

Provide compressive strengths including hours to reach required 500 pounds compressive strength prior to cementing each casing string. Have well specific cement details onsite prior to pumping the cement for each casing string.

No pea gravel permitted for remedial or fall back remedial without prior authorization from the BLM engineer.

Possible water flows in the Rustler.

Possible lost circulation in the Rustler, Capitan Reef, and Delaware. Abnormal pressures may be encountered upon penetrating the 3rd Bone Spring Sandstone.

Surface casing shall be kept fluid filled while running into hole to meet BLM minimum collapse requirements.

- 1. The **16** inch surface casing shall be set at approximately **2280** feet (in a competent bed <u>below the Magenta Dolomite</u>, which is a <u>Member of the Rustler</u>, and if salt is encountered, set casing at least 25 feet above the salt) and cemented to the surface.
 - a. If cement does not circulate to the surface, the appropriate BLM office shall be notified and a temperature survey utilizing an electronic type temperature survey with surface log readout will be used or a cement bond log shall be run to verify the top of the cement. Temperature survey will be run a minimum of six hours after pumping cement and ideally between 8-10 hours after completing the cement job.
 - b. Wait on cement (WOC) time for a primary cement job is to include the lead cement slurry.
 - c. Wait on cement (WOC) time for a remedial job will be a minimum of 4 hours after bringing cement to surface or 500 pounds compressive strength,

Page 3 of 10

whichever is greater. d. If cement falls back, remedial cementing will be done prior to drilling out that string. 2. The minimum required fill of cement behind the 11-7/8 inch 1st intermediate casing Cement as proposed. If cement does not circulate see B.1.a, c-d above. 8-5/8" casing shall be kept fluid filled while running into hole to meet BLM minimum collapse requirements. 3. The minimum required fill of cement behind the 8-5/8 inch 2nd intermediate casing is: Option #1 (Single Stage): Cement as proposed. If cement does not circulate see B.1.a, c-d above. Excess calculates to 11% - Additional cement may be required. Option #2 (DV Tool): DV tool shall be set a minimum of 50' below previous shoe and a minimum of 200' above current shoe. Operator shall submit sundry if DV tool depth cannot be set in this range. If an ECP is used, it is to be set a minimum of 50' below the shoe to provide cement across the shoe. If it cannot be set below the shoe, a CBL shall be run to verify cement coverage. a. First stage to DV tool:____ Cement to circulate. If cement does not circulate, contact the appropriate BLM office before proceeding with second stage cement job. Operator should have plans as to how they will achieve circulation on the next stage. b. Second stage above DV tool: Cement to surface. If cement does not circulate, contact the appropriate BLM office. Excess calculates to 3% - Additional cement may be required.

Formation below the 8-5/8" shoe to be tested according to Onshore Order 2.III.B.1.i. Test to be done as a mud equivalency test using the mud weight necessary for the pore pressure of the formation below the shoe and the mud weight for the bottom of the hole. Report results to BLM office.

Centralizers required on horizontal leg, must be type for horizontal service and a minimum of one every other joint.

4.	The minimum required fil	l of cement behind the	ie 5-1/2 inch production	n casing is:

- Cement should tie-back at least 200 feet into previous casing string. Operator shall provide method of verification. Excess calculates to 0% Additional cement may be required.
- 5. If hardband drill pipe is rotated inside casing, returns will be monitored for metal. If metal is found in samples, drill pipe will be pulled and rubber protectors which have a larger diameter than the tool joints of the drill pipe will be installed prior to continuing drilling operations.

ALTERNATE DESIGN OPTION:

- 6. The **20** inch surface casing shall be set at approximately **2280** feet (in a competent bed <u>below the Magenta Dolomite</u>, which is a <u>Member of the Rustler</u>, and if salt is encountered, set casing at least 25 feet above the salt) and cemented to the surface.
 - a. If cement does not circulate to the surface, the appropriate BLM office shall be notified and a temperature survey utilizing an electronic type temperature survey with surface log readout will be used or a cement bond log shall be run to verify the top of the cement. Temperature survey will be run a minimum of six hours after pumping cement and ideally between 8-10 hours after completing the cement job.
 - b. Wait on cement (WOC) time for a primary cement job is to include the lead cement slurry.
 - c. Wait on cement (WOC) time for a remedial job will be a minimum of 4 hours after bringing cement to surface or 500 pounds compressive strength, whichever is greater.
 - d. If cement falls back, remedial cementing will be done prior to drilling out that string.

13-3/8" casing shall be kept fluid filled while running into hole to meet BLM minimum collapse requirements.

7. The minimum required fill of cement behind the 13-3/8 inch 1st intermediate casing is:

Option #1 (Single Stage):

☐ Cement to surface. If cement does not circulate see B.1.a, c-d above. Excess
calculates to negative 41% - Additional cement will be required.
Option #2 (DV Tool):
DV tool shall be set a minimum of 50' below previous shoe and a minimum of 200' above current shoe. Operator shall submit sundry if DV tool depth cannot be set in this range. If an ECP is used, it is to be set a minimum of 50' below the shoe to provide cement across the shoe. If it cannot be set below the shoe, a CBL shall be run to verify cement coverage.
a. First stage to DV tool:
Cement to circulate. If cement does not circulate, contact the appropriate BLM office before proceeding with second stage cement job. Operator should have plans as to how they will achieve circulation on the next stage. Excess calculates to 2% - Additional cement may be required.
b. Second stage above DV tool:
☐ Cement to surface. If cement does not circulate, contact the appropriate BLM office.
9-5/8" casing shall be kept fluid filled while running into hole to meet BLM minimum collapse requirements.
8. The minimum required fill of cement behind the 9-5/8 inch 2 nd intermediate casing is:
Option #1 (Single Stage):
Cement to surface. If cement does not circulate see B.1.a, c-d above. Excess calculates to negative 41% - Additional cement will be required.
Option #2 (DV Tool):
DV tool shall be set a minimum of 50' below previous shoe and a minimum of 200' above current shoe. Operator shall submit sundry if DV tool depth cannot be set in this range. If an ECP is used, it is to be set a minimum of 50' below the shoe to provide cement across the shoe. If it cannot be set below the shoe, a CBL shall be run to verify cement coverage.
c. First stage to DV tool:

X	Cement to circulate. If cement does not circulate, contact the appropriate		
	BLM office before proceeding with second stage cement job. have plans as to how they will achieve circulation on the next	•	
d.	Second stage above DV tool:		
	Cement to surface. If cement does not circulate, contact the ap office. Excess calculates to 1% - Additional cement may be		

Formation below the 9-5/8" shoe to be tested according to Onshore Order 2.III.B.1.i. Test to be done as a mud equivalency test using the mud weight necessary for the pore pressure of the formation below the shoe and the mud weight for the bottom of the hole. Report results to BLM office.

Centralizers required on horizontal leg, must be type for horizontal service and a minimum of one every other joint.

- 9. The minimum required fill of cement behind the 5-1/2 inch production casing is:
 - Cement should tie-back at least 200 feet into previous casing string. Operator shall provide method of verification.
- 10. If hardband drill pipe is rotated inside casing, returns will be monitored for metal. If metal is found in samples, drill pipe will be pulled and rubber protectors which have a larger diameter than the tool joints of the drill pipe will be installed prior to continuing drilling operations.

C. PRESSURE CONTROL

- 1. All blowout preventer (BOP) and related equipment (BOPE) shall comply with well control requirements as described in Onshore Oil and Gas Order No. 2 and API 53.
- 2. Variance approved to use flex line from BOP to choke manifold. Check condition of flexible line from BOP to choke manifold, replace if exterior is damaged or if line fails test. Line to be as straight as possible with no hard bends and is to be anchored according to Manufacturer's requirements. The flexible hose can be exchanged with a hose of equal size and equal or greater pressure rating. Anchor requirements, specification sheet and hydrostatic pressure test certification matching the hose in service, to be onsite for review. These documents shall be posted in the company man's trailer and on the rig floor. If the BLM inspector questions the straightness of the hose, a BLM engineer will be contacted and will review in the field or via picture supplied by inspector to determine if changes are required (operator shall expect delays if this occurs).

- 3. Minimum working pressure of the blowout preventer (BOP) and related equipment (BOPE) required for drilling below the surface casing shoe shall be psi.
 - a. For surface casing only: If the BOP/BOPE is to be tested against casing, the wait on cement (WOC) time for that casing is to be met (see WOC statement at start of casing section). Independent service company required.
- 4. Minimum working pressure of the blowout preventer (BOP) and related equipment (BOPE) required for drilling below the 1st intermediate casing shoe shall be psi.

5M system requires an HCR valve, remote kill line and annular to match. The remote kill line is to be installed prior to testing the system and tested to stack pressure.

Multibowl option:

- 5. Operator has proposed a multi-bowl wellhead assembly. This assembly will only be tested when installed on the surface casing. Minimum working pressure of the blowout preventer (BOP) and related equipment (BOPE) required for drilling below the surface casing shoe shall be psi.
 - a. Wellhead shall be installed by manufacturer's representatives, submit documentation with subsequent sundry.
 - b. If the welding is performed by a third party, the manufacturer's representative shall monitor the temperature to verify that it does not exceed the maximum temperature of the seal.
 - c. Manufacturer representative shall install the test plug for the initial BOP test.
 - d. Operator shall perform the intermediate casing integrity test to 70% of the casing burst. This will test the multi-bowl seals.
 - e. Operator shall perform the 1st and 2nd intermediate casing integrity tests to 70% of the casing burst. This will test the multi-bowl seals.
 - f. If the cement does not circulate and one inch operations would have been possible with a standard wellhead, the well head shall be cut off, cementing operations performed and another wellhead installed.

- 6. The appropriate BLM office shall be notified a minimum of hours in advance for a representative to witness the tests.
 - a. In a water basin, for all casing strings utilizing slips, these are to be set as soon as the crew and rig are ready and any fallback cement remediation has been done. The casing cut-off and BOP installation can be initiated four hours after installing the slips, which will be approximately six hours after bumping the plug. For those casing strings not using slips, the minimum wait time before cut-off is eight hours after bumping the plug. BOP/BOPE testing can begin after cut-off or once cement reaches 500 psi compressive strength (including lead when specified), whichever is greater. However, if the float does not hold, cut-off cannot be initiated until cement reaches 500 psi compressive strength (including lead when specified).
 - a. The tests shall be done by an independent service company utilizing a test plug **not a cup or J-packer**.
 - b. The test shall be run on a 5000 psi chart for a 2-3M BOP/BOP, on a 10000 psi chart for a 5M BOP/BOPE and on a 15000 psi chart for a 10M BOP/BOPE. If a linear chart is used, it shall be a one hour chart. A circular chart shall have a maximum 2 hour clock. If a twelve hour or twenty-four hour chart is used, tester shall make a notation that it is run with a two hour clock.
 - c. The results of the test shall be reported to the appropriate BLM office.
 - d. All tests are required to be recorded on a calibrated test chart. A copy of the BOP/BOPE test chart and a copy of independent service company test will be submitted to the appropriate BLM office.
 - e. The BOP/BOPE test shall include a low pressure test from 250 to 300 psi. The test will be held for a minimum of 10 minutes if test is done with a test plug and 30 minutes without a test plug. This test shall be performed prior to the test at full stack pressure.

D. DRILL STEM TEST

If drill stem tests are performed, Onshore Order 2.III.D shall be followed.

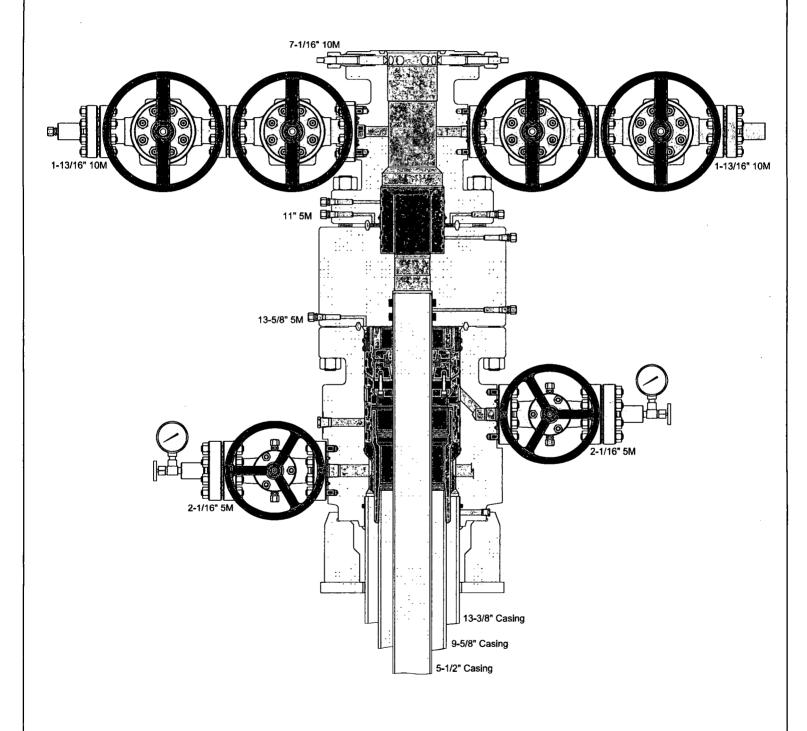
E. WASTE MATERIAL AND FLUIDS

All waste (i.e. drilling fluids, trash, salts, chemicals, sewage, gray water, etc.) created as a result of drilling operations and completion operations shall be safely contained and disposed of properly at a waste disposal facility. No waste material or fluid shall be disposed of on the well location or surrounding area.

Porto-johns and trash containers will be on-location during fracturing operations or any other crew-intensive operations.

JAM 081418

Page 10 of 10



PECOS DISTRICT SURFACE USE CONDITIONS OF APPROVAL

OPERATOR'S NAME:
LEASE NO.:
NMNM061360
WELL NAME & NO.:
SURFACE HOLE FOOTAGE:
BOTTOM HOLE FOOTAGE
LOCATION:
COUNTY:
LEA

DEVON ENERGY
NMNM061360
GUACHO UNIT 59H
350'/S & 1235'/E
330'/N & 1700'/E
SECTION 29, T22S, R34E, NMPM
LEA

TABLE OF CONTENTS

Standard Conditions of Approval (COA) apply to this APD. If any deviations to these standards exist or special COAs are required, the section with the deviation or requirement will be checked below.

General Provisions
Permit Expiration
Archaeology, Paleontology, and Historical Sites
Noxious Weeds
Special Requirements
Lesser Prairie-Chicken Timing Stipulations
Ground-level Abandoned Well Marker
Buried Line Escape Ramps
Avian Power Line Protection
Range
☐ Construction
Notification
Topsoil
Closed Loop System
Federal Mineral Material Pits
Well Pads
Roads
Road Section Diagram
☑ Production (Post Drilling)
Well Structures & Facilities
Pipelines
Electric Lines
Interim Reclamation
Final Abandonment & Reclamation

Page 1 of 22

I. GENERAL PROVISIONS

The approval of the Application For Permit To Drill (APD) is in compliance with all applicable laws and regulations: 43 Code of Federal Regulations 3160, the lease terms, Onshore Oil and Gas Orders, Notices To Lessees, New Mexico Oil Conservation Division (NMOCD) Rules, National Historical Preservation Act As Amended, and instructions and orders of the Authorized Officer. Any request for a variance shall be submitted to the Authorized Officer on Form 3160-5, Sundry Notices and Report on Wells.

II. PERMIT EXPIRATION

If the permit terminates prior to drilling and drilling cannot be commenced within 60 days after expiration, an operator is required to submit Form 3160-5, Sundry Notices and Reports on Wells, requesting surface reclamation requirements for any surface disturbance. However, if the operator will be able to initiate drilling within 60 days after the expiration of the permit, the operator must have set the conductor pipe in order to allow for an extension of 60 days beyond the expiration date of the APD. (Filing of a Sundry Notice is required for this 60 day extension.)

III. ARCHAEOLOGICAL, PALEONTOLOGY & HISTORICAL SITES

Any cultural and/or paleontological resource discovered by the operator or by any person working on the operator's behalf shall immediately report such findings to the Authorized Officer. The operator is fully accountable for the actions of their contractors and subcontractors. The operator shall suspend all operations in the immediate area of such discovery until written authorization to proceed is issued by the Authorized Officer. An evaluation of the discovery shall be made by the Authorized Officer to determine the appropriate actions that shall be required to prevent the loss of significant cultural or scientific values of the discovery. The operator shall be held responsible for the cost of the proper mitigation measures that the Authorized Officer assesses after consultation with the operator on the evaluation and decisions of the discovery. Any unauthorized collection or disturbance of cultural or paleontological resources may result in a shutdown order by the Authorized Officer.

IV. NOXIOUS WEEDS

The operator shall be held responsible if noxious weeds become established within the areas of operations. Weed control shall be required on the disturbed land where noxious weeds exist, which includes the roads, pads, associated pipeline corridor, and adjacent land affected by the establishment of weeds due to this action. The operator shall consult with the Authorized Officer for acceptable weed control methods, which include following EPA and BLM requirements and policies.

Page 2 of 22

V. SPECIAL REQUIREMENT(S)

Timing Limitation Stipulation / Condition of Approval for lesser prairie-chicken:

Oil and gas activities including 3-D geophysical exploration, and drilling will not be allowed in lesser prairie-chicken habitat during the period from March 1st through June 15th annually. During that period, other activities that produce noise or involve human activity, such as the maintenance of oil and gas facilities, pipeline, road, and well pad construction, will be allowed except between 3:00 am and 9:00 am. The 3:00 am to 9:00 am restriction will not apply to normal, around-the-clock operations, such as venting, flaring, or pumping, which do not require a human presence during this period. Additionally, no new drilling will be allowed within up to 200 meters of leks known at the time of permitting. Normal vehicle use on existing roads will not be restricted. Exhaust noise from pump jack engines must be muffled or otherwise controlled so as not to exceed 75 db measured at 30 feet from the source of the noise.

Ground-level Abandoned Well Marker to avoid raptor perching: Upon the plugging and subsequent abandonment of the well, the well marker will be installed at ground level on a plate containing the pertinent information for the plugged well. For more installation details, contact the Carlsbad Field Office at 575-234-5972.

This authorization is subject to your Certificate of Participation and/or Certificate of Inclusion under the New Mexico Candidate Conservation Agreement. Because it involves surface disturbing activities covered under your Certificate, your Habitat Conservation Fund Account with the Center of Excellence for Hazardous Materials Management (CEHMM) will be debited according to Exhibit B Part 2 of the Certificate of Participation.

Buried Pipeline Escape Ramps:

The operator will construct and maintain pipeline/utility trenches that are not otherwise fenced, screened, or netted to prevent livestock, wildlife, and humans from becoming entrapped. At a minimum, the operator will construct and maintain escape ramps, ladders, or other methods of avian and terrestrial wildlife escape in the trenches according to the following criteria:

- a. Any trench left open for eight (8) hours or less is not required to have escape ramps; however, before the trench is backfilled, the contractor/operator shall inspect the trench for wildlife, remove all trapped wildlife, and release them at least 100 yards from the trench.
- b. For trenches left open for eight (8) hours or more, earthen escape ramps (built at no more than a 30 degree slope and spaced no more than 500 feet apart) shall be placed in the trench.

Avian Power Line Protection:

Power lines shall be constructed and designed in accordance to standards outlined in "Suggested Practices for Avian Protection on Power lines: The State of the Art in 2006" Edison Electric Institute, APLIC, and the California Energy Commission 2006. The holder shall assume the

Page 3 of 22

burden and expense of proving that pole designs not shown in the above publication deter raptor perching, roosting, and nesting. Such proof shall be provided by a raptor expert approved by the Authorized Officer. The BLM reserves the right to require modification or additions to all power line structures placed on this right-of-way, should they be necessary to ensure the safety of large perching birds. The holder without liability or expense shall make such modifications and/or additions to the United States.

During construction, Devon shall minimize disturbance to existing fences, water lines, troughs, windmills, and other improvements on public lands. Devon is required to promptly repair improvements to at least their former state. Functional use of these improvements will be maintained at all times. The holder will contact the grazing permittee/allottee prior to disturbing any range improvement projects. When necessary to pass through a fence line, the fence shall be braced on both sides of the passageway prior to cutting of the fence. No permanent gates will be allowed unless approved by the Authorized Officer.

VI. CONSTRUCTION

A. NOTIFICATION

The BLM shall administer compliance and monitor construction of the access road and well pad. Notify the Carlsbad Field Office at (575) 234-5909 at least 3 working days prior to commencing construction of the access road and/or well pad.

When construction operations are being conducted on this well, the operator shall have the approved APD and Conditions of Approval (COA) on the well site and they shall be made available upon request by the Authorized Officer.

B. TOPSOIL

The operator shall strip the top portion of the soil (root zone) from the entire well pad area and stockpile the topsoil along the edge of the well pad as depicted in the APD. The root zone is typically six (6) inches in depth. All the stockpiled topsoil will be redistributed over the interim reclamation areas. Topsoil shall not be used for berming the pad or facilities. For final reclamation, the topsoil shall be spread over the entire pad area for seeding preparation.

Other subsoil (below six inches) stockpiles must be completely segregated from the topsoil stockpile. Large rocks or subsoil clods (not evident in the surrounding terrain) must be buried within the approved area for interim and final reclamation.

C. CLOSED LOOP SYSTEM

Tanks are required for drilling operations: No Pits.

The operator shall properly dispose of drilling contents at an authorized disposal site.

D. FEDERAL MINERAL MATERIALS PIT

Payment shall be made to the BLM prior to removal of any federal mineral materials. Call the Carlsbad Field Office at (575) 234-5972.

E. WELL PAD SURFACING

Surfacing of the well pad is not required.

If the operator elects to surface the well pad, the surfacing material may be required to be removed at the time of reclamation. The well pad shall be constructed in a manner which creates the smallest possible surface disturbance, consistent with safety and operational needs.

F. EXCLOSURE FENCING (CELLARS & PITS)

Page 5 of 22

Exclosure Fencing

The operator will install and maintain exclosure fencing for all open well cellars to prevent access to public, livestock, and large forms of wildlife before and after drilling operations until the pit is free of fluids and the operator initiates backfilling. (For examples of exclosure fencing design, refer to BLM's Oil and Gas Gold Book, Exclosure Fence Illustrations, Figure 1, Page 18.)

G. ON LEASE ACCESS ROADS

Road Width

The access road shall have a driving surface that creates the smallest possible surface disturbance and does not exceed fourteen (14) feet in width. The maximum width of surface disturbance, when constructing the access road, shall not exceed twenty-five (25) feet.

Surfacing

Surfacing material is not required on the new access road driving surface. If the operator elects to surface the new access road or pad, the surfacing material may be required to be removed at the time of reclamation.

Where possible, no improvements should be made on the unsurfaced access road other than to remove vegetation as necessary, road irregularities, safety issues, or to fill low areas that may sustain standing water.

The Authorized Officer reserves the right to require surfacing of any portion of the access road at any time deemed necessary. Surfacing may be required in the event the road deteriorates, erodes, road traffic increases, or it is determined to be beneficial for future field development. The surfacing depth and type of material will be determined at the time of notification.

Crowning

Crowning shall be done on the access road driving surface. The road crown shall have a grade of approximately 2% (i.e., a 1" crown on a 14' wide road). The road shall conform to Figure 1; cross section and plans for typical road construction.

Ditching

Ditching shall be required on both sides of the road.

Turnouts

Vehicle turnouts shall be constructed on the road. Turnouts shall be intervisible with interval spacing distance less than 1000 feet. Turnouts shall conform to Figure 1; cross section and plans for typical road construction.


Drainage

Page 6 of 22

Drainage control systems shall be constructed on the entire length of road (e.g. ditches, sidehill outsloping and insloping, lead-off ditches, culvert installation, and low water crossings).

A typical lead-off ditch has a minimum depth of 1 foot below and a berm of 6 inches above natural ground level. The berm shall be on the down-slope side of the lead-off ditch.

Cross Section of a Typical Lead-off Ditch



All lead-off ditches shall be graded to drain water with a 1 percent minimum to 3 percent maximum ditch slope. The spacing interval are variable for lead-off ditches and shall be determined according to the formula for spacing intervals of lead-off ditches, but may be amended depending upon existing soil types and centerline road slope (in %);

Formula for Spacing Interval of Lead-off Ditches

Example - On a 4% road slope that is 400 feet long, the water flow shall drain water into a lead-off ditch. Spacing interval shall be determined by the following formula:

400 foot road with 4% road slope:
$$\frac{400'}{4\%}$$
 + 100' = 200' lead-off ditch interval

Cattle guards

An appropriately sized cattle guard sufficient to carry out the project shall be installed and maintained at fence/road crossings. Any existing cattle guards on the access road route shall be repaired or replaced if they are damaged or have deteriorated beyond practical use. The operator shall be responsible for the condition of the existing cattle guards that are in place and are utilized during lease operations.

Fence Requirement

Where entry is granted across a fence line, the fence shall be braced and tied off on both sides of the passageway prior to cutting. The operator shall notify the private surface landowner or the grazing allotment holder prior to crossing any fences.

Public Access

Public access on this road shall not be restricted by the operator without specific written approval granted by the Authorized Officer.

Page 7 of 22

Construction Steps

- 1. Salvage topsoil
- 3. Redistribute topsoil
- 2. Construct road
- 4. Revegetate slopes

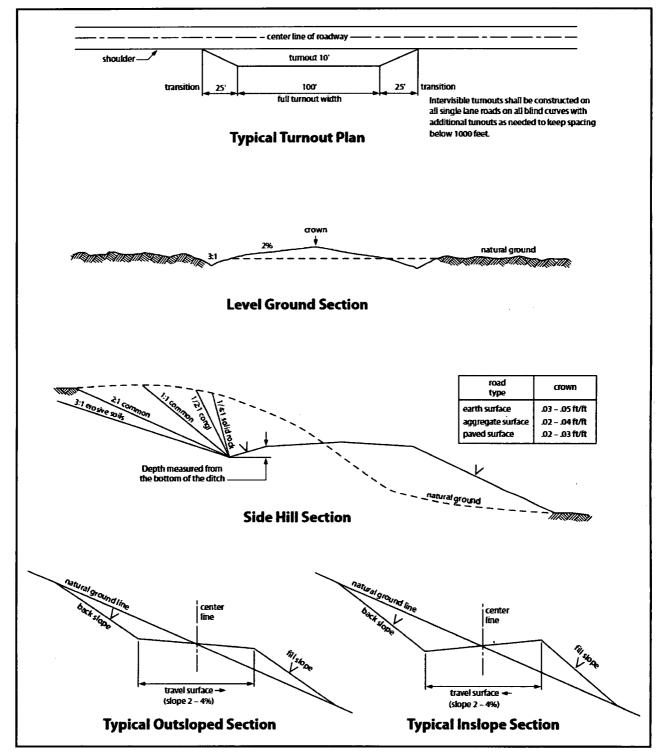


Figure 1. Cross-sections and plans for typical road sections representative of BLM resource or FS local and higher-class roads.

VII. PRODUCTION (POST DRILLING)

A. WELL STRUCTURES & FACILITIES

Placement of Production Facilities

Production facilities should be placed on the well pad to allow for maximum interim recontouring and revegetation of the well location.

Exclosure Netting (Open-top Tanks)

Immediately following active drilling or completion operations, the operator will take actions necessary to prevent wildlife and livestock access, including avian wildlife, to all open-topped tanks that contain or have the potential to contain salinity sufficient to cause harm to wildlife or livestock, hydrocarbons, or Resource Conservation and Recovery Act of 1976-exempt hazardous substances. At a minimum, the operator will net, screen, or cover open-topped tanks to exclude wildlife and livestock and prevent mortality. If the operator uses netting, the operator will cover and secure the open portion of the tank to prevent wildlife entry. The operator will net, screen, or cover the tanks until the operator removes the tanks from the location or the tanks no longer contain substances that could be harmful to wildlife or livestock. Use a maximum netting mesh size of 1 ½ inches. The netting must not be in contact with fluids and must not have holes or gaps.

Chemical and Fuel Secondary Containment and Exclosure Screening

The operator will prevent all hazardous, poisonous, flammable, and toxic substances from coming into contact with soil and water. At a minimum, the operator will install and maintain an impervious secondary containment system for any tank or barrel containing hazardous, poisonous, flammable, or toxic substances sufficient to contain the contents of the tank or barrel and any drips, leaks, and anticipated precipitation. The operator will dispose of fluids within the containment system that do not meet applicable state or U. S. Environmental Protection Agency livestock water standards in accordance with state law; the operator must not drain the fluids to the soil or ground. The operator will design, construct, and maintain all secondary containment systems to prevent wildlife and livestock exposure to harmful substances. At a minimum, the operator will install effective wildlife and livestock exclosure systems such as fencing, netting, expanded metal mesh, lids, and grate covers. Use a maximum netting mesh size of 1½ inches.

Open-Vent Exhaust Stack Exclosures

The operator will construct, modify, equip, and maintain all open-vent exhaust stacks on production equipment to prevent birds and bats from entering, and to discourage perching, roosting, and nesting. (Recommended exclosure structures on open-vent exhaust stacks are in the shape of a cone.) Production equipment includes, but may not be limited to, tanks, heater-treaters, separators, dehydrators, flare stacks, in-line units, and compressor mufflers.

Containment Structures

Proposed production facilities such as storage tanks and other vessels will have a secondary containment structure that is constructed to hold the capacity of 1.5 times the largest tank, plus

Page 9 of 22

freeboard to account for precipitation, unless more stringent protective requirements are deemed necessary.

Painting Requirement

All above-ground structures including meter housing that are not subject to safety requirements shall be painted a flat non-reflective paint color, **Shale Green** from the BLM Standard Environmental Color Chart (CC-001: June 2008).

STANDARD STIPULATIONS FOR OIL AND GAS RELATED SITES

A copy of the application (Grant/Sundry Notice) and attachments, including stipulations and map, will be on location during construction. BLM personnel may request to view a copy of your permit during construction to ensure compliance with all stipulations.

The holder agrees to comply with the following stipulations to the satisfaction of the Authorized Officer, BLM.

- 1. The holder shall indemnify the United States against any liability for damage to life or property arising from the occupancy or use of public lands under this grant and for all response costs, penalties, damages, claims, and other costs arising from the provisions of the Resource Conservation and Recovery Act (RCRA), 42 U.S.C. Chap. 82, Section 6901 et. seq., from the Comprehensive Environmental Response, Compensation and Liability Act (CERCLA), 42 U.S.C. Chap. 109, Section 9601 et. seq., and from other applicable environmental statues.
- 2. The holder shall comply with all applicable Federal laws and regulations existing or hereafter enacted or promulgated. In any event, the holder shall comply with the Toxic Substances Control Act of 1976, as amended (15 U.S.C. 2601, et. seq.) with regard to any toxic substances that are used, generated by or stored on the right-of-way or on facilities authorized by this grant. (See 40 CFR, Part 702-799 and especially, provisions on polychlorinated biphenyls, 40 CFR 761.1-761.193.) Additionally, any release of toxic substances (leaks, spills, etc.) in excess of the reportable quantity established by 40 CFR, Part 117 shall be reported as required by the Comprehensive Environmental Response, Compensation and Liability Act, Section 102b. A copy of any report required or requested by any Federal agency or State government as a result of a reportable release or spill of any toxic substances shall be furnished to the Authorized Officer concurrent with the filing of the reports to the involved Federal agency or State government.
- 3. The holder agrees to indemnify the United States against any liability arising from the release of any hazardous substance or hazardous waste (as these terms are defined in the Comprehensive Environmental Response, Compensation and Liability Act of 1980, 42 U.S.C. 9601, et. seq. or the Resource Conservation and Recovery Act, 42 U.S.C. 6901, et. seq.) on the right-of-way (unless the release or threatened release is wholly unrelated to the right-of-way holder's activity on the right-of-way). This agreement applies without regard to whether a release is caused by the holder, its agent, or unrelated third parties.

Page 10 of 22

- 4. If, during any phase of the construction, operation, maintenance, or termination of the site or related pipeline(s), any oil or other pollutant should be discharged from site facilities, the pipeline(s) or from containers or vehicles impacting Federal lands, the control and total removal, disposal, and cleanup of such oil of other pollutant, wherever found, shall be the responsibility of the holder, regardless of fault. Upon failure of the holder to control, dispose of, or clean up such discharge on or affecting Federal lands, or to repair all damages to Federal lands resulting therefrom, the Authorized Officer may take such measures as deemed necessary to control and cleanup the discharge and restore the area, including, where appropriate, the aquatic environment and fish and wildlife habitats, at the full expense of the holder. Such action by the Authorized Officer shall not relieve the holder of any liability or responsibility.
- 5. Sites shall be maintained in an orderly, sanitary condition at all times. Waste materials, both liquid and solid, shall be disposed of promptly at an appropriate, authorized waste disposal facility in accordance with all applicable State and Federal laws. "Waste" means all discarded matter including, but not limited to, human waste, trash, garbage, refuse, petroleum products, brines, chemicals, oil drums, ashes, and equipment.
- 6. The operator will notify the Bureau of Land Management (BLM) authorized officer and nearest Fish and Wildlife Service (FWS) Law Enforcement office within 24 hours, if the operator discovers a dead or injured federally protected species (i.e., migratory bird species, bald or golden eagle, or species listed by the FWS as threatened or endangered) in or adjacent to a pit, trench, tank, exhaust stack, or fence. (If the operator is unable to contact the FWS Law Enforcement office, the operator must contact the nearest FWS Ecological Services office.)
- 7. All above-ground structures not subject to safety requirements shall be painted by the holder to blend with the natural color of the landscape. The paint used shall be a color which simulates "Standard Environmental Colors" designated by the Rocky Mountain Five-State Interagency Committee. The color selected for this project is **Shale Green**, Munsell Soil Color Chart Number 5Y 4/2.
- 8. Any cultural and/or paleontological resource (historic or prehistoric site or object) discovered by the holder, or any person working on the holder's behalf, on public or Federal land shall be immediately reported to the Authorized Officer. The holder shall suspend all operations in the immediate area of such discovery until written authorization to proceed is issued by the Authorized Officer. An evaluation of the discovery will be made by the Authorized Officer to determine appropriate actions to prevent the loss of significant cultural or scientific values. The holder will be responsible for the cost of evaluation and any decision as to the proper mitigation measures will be made by the Authorized Officer after consulting with the holder.
- 9. A sales contract for removal of mineral material (caliche, sand, gravel, fill dirt) from an authorized pit, site, or on location must be obtained from the BLM prior to commencing construction. There are several options available for purchasing mineral material: contact the BLM office (575-234-5972).

Page 11 of 22

10. The operator shall be held responsible if noxious weeds become established within the areas of operations. Weed control shall be required on the disturbed land where noxious weeds exist, which includes the roads, pads, associated pipeline corridor, and adjacent land affected by the establishment of weeds due to this action. The operator shall consult with the Authorized Officer for acceptable weed control methods, which include following EPA and BLM requirements and policies.

11. Once the site is no longer in service or use, the site must undergo final abandonment. At final abandonment, the site and access roads must undergo "final" reclamation so that the character and productivity of the land are restored. Earthwork for final reclamation must be completed within six (6) months of the abandonment of the site. All pads and facility locations and roads must be reclaimed to a satisfactory revegetated, safe, and stable condition, unless an agreement is made with the landowner or BLM to keep the road and/or pad intact. After all disturbed areas have been satisfactorily prepared, these areas need to be revegetated with the seed mixture provided. Seeding should be accomplished by drilling on the contour whenever practical or by other approved methods. Seeding may need to be repeated until revegetation is successful, as determined by the BLM.

Operators shall contact a BLM surface protection specialist prior to surface abandonment operations for site specific objectives (Jim Amos: 575-234-5909).

- 12. The holder shall stockpile an adequate amount of topsoil where blading occurs. The topsoil to be stripped is approximately ___6__ inches in depth. The topsoil will be segregated from other spoil piles. The topsoil will be used for final reclamation.
- 13. The holder will reseed all disturbed areas. Seeding will be done according to the attached seeding requirements, using the following seed mix.

() seed mixture 1	() seed mixture 3
() seed mixture 2	() seed mixture 4
(X) seed mixture 2/LPC () Aplomado Falcon Mixture

- 14. In those areas where erosion control structures are required to stabilize soil conditions, the holder shall install such structures as are suitable for the specific soil conditions being encountered and which are in accordance with sound management practices. Any earth work will require prior approval by the Authorized Officer.
- 15. Open-topped Tanks The operator will take actions necessary to prevent wildlife and livestock access, including avian wildlife, to all open-topped tanks that contain or have the potential to contain salinity sufficient to cause harm to wildlife or livestock, hydrocarbons, or Resource Conservation and Recovery Act of 1976-exempt hazardous substances. At a minimum, the operator will net, screen, or cover open-topped tanks to exclude wildlife and livestock and prevent mortality. If the operator uses netting, the operator will cover and secure the open portion of the tank to prevent wildlife entry. The operator will net, screen, or cover the tanks until the operator removes the tanks from the location or the tanks no longer contain substances that could be harmful to wildlife or livestock. Use a maximum netting mesh size of 1 ½ inches. The netting must not be in contact with fluids and must not have holes or gaps

Page 13 of 22

16. The operator will prevent all hazardous, poisonous, flammable, and toxic substances from coming into contact with soil and water. At a minimum, the operator will install and maintain an

impervious secondary containment system for any tank or barrel containing hazardous, poisonous, flammable, or toxic substances sufficient to contain the contents of the tank or barrel and any drips, leaks, and anticipated precipitation. The operator will dispose of fluids within the containment system that do not meet applicable state or U. S. Environmental Protection Agency livestock water standards in accordance with state law; the operator must not drain the fluids to the soil or ground. The operator will design, construct, and maintain all secondary containment systems to prevent wildlife and livestock exposure to harmful substances. At a minimum, the operator will install effective wildlife and livestock exclosure systems such as fencing, netting, expanded metal mesh, lids, and grate covers. Use a maximum netting mesh size of 1 ½ inches.

- 17. Open-Vent Exhaust Stack Exclosures The operator will construct, modify, equip, and maintain all open-vent exhaust stacks on production equipment to prevent birds and bats from entering, and to discourage perching, roosting, and nesting. (Recommended exclosure structures on open-vent exhaust stacks are in the shape of a cone.) Production equipment includes, but may not be limited to, tanks, heater-treaters, separators, dehydrators, flare stacks, in-line units, and compressor mufflers.
- 18. Containment Structures Proposed production facilities such as storage tanks and other vessels will have a secondary containment structure that is constructed to hold the capacity of 1.5 times the largest tank, plus freeboard to account for precipitation, unless more stringent protective requirements are deemed necessary.
- 19. Special Stipulations:

Lesser Prairie-Chicken

Oil and gas activities will not be allowed in lesser prairie-chicken habitat during the period from March 1st through June 15th annually. During that period, other activities that produce noise or involve human activity, such as the maintenance of oil and gas facilities, geophysical exploration other than 3-D operations, and pipeline, road, and well pad construction, will be allowed except between 3:00 am and 9:00 am. The 3:00 am to 9:00 am restriction will not apply to normal, around-the-clock operations, such as venting, flaring, or pumping, which do not require a human presence during this period. Normal vehicle use on existing roads will not be restricted. Exhaust noise from permanent engines must be muffled or otherwise controlled so as not to exceed 75 db measured at 30 ft. from the source of the noise.

B. PIPELINES

BURIED PIPELINE STIPULATIONS

A copy of the application (Grant, APD, or Sundry Notice) and attachments, including conditions of approval, survey plat and/or map, will be on location during construction. BLM personnel may request to you a copy of your permit during construction to ensure compliance with all stipulations.

Holder agrees to comply with the following stipulations to the satisfaction of the Authorized Officer:

- 1. The Holder shall indemnify the United States against any liability for damage to life or property arising from the occupancy or use of public lands under this grant.
- 2. The Holder shall comply with all applicable Federal laws and regulations existing or hereafter enacted or promulgated. In any event, the holder shall comply with the Toxic Substances Control Act of 1976 as amended, 15 USC 2601 et seq. (1982) with regards to any toxic substances that are used, generated by or stored on the right-of-way or on facilities authorized under this right-of-way grant. (See 40 CFR Part 702-799 and especially, provisions on polychlorinated biphenyls, 40 CFR 761.1-761.193.) Additionally, any release of toxic substances (leaks, spills, etc.) in excess of the reportable quantity established by 40 CFR Part 117 shall be reported as required by the Comprehensive Environmental Response, Compensation, and Liability Act, section 102b. A copy of any report required or requested by any Federal agency or State government as a result of a reportable release or spill of any toxic substances shall be furnished to the authorized officer concurrent with the filing of the reports to the involved Federal agency or State government.
- 3. The holder agrees to indemnify the United States against any liability arising from the release of any hazardous substance or hazardous waste (as these terms are defined in the Comprehensive Environmental Response, Compensation and Liability Act of 1980, 42 U.S.C. 9601, et seq. or the Resource Conservation and Recovery Act, 42 U.S.C.6901, et seq.) on the Right-of-Way (unless the release or threatened release is wholly unrelated to the Right-of-Way holder's activity on the Right-of-Way), or resulting from the activity of the Right-of-Way holder on the Right-of-Way. This agreement applies without regard to whether a release is caused by the holder, its agent, or unrelated third parties.
- 4. If, during any phase of the construction, operation, maintenance, or termination of the pipeline, any oil or other pollutant should be discharged from the pipeline system, impacting Federal lands, the control and total removal, disposal, and cleaning up of such oil or other pollutant, wherever found, shall be the responsibility of holder, regardless of fault. Upon failure of holder to control, dispose of, or clean up such discharge on or affecting Federal lands, or to repair all damages resulting therefrom, on the Federal lands, the Authorized Officer may take such measures as he deems necessary to control and clean up the discharge and restore the area, including where appropriate, the aquatic environment and fish and wildlife habitats, at the full expense of the holder. Such action by the Authorized Officer shall not relieve holder of any responsibility as provided herein.

Page 15 of 22

7. The maximum allo	wable disturbance for construction in this right-of-way will be 30 feet:
blading opera	getation within the right-of-way will be allowed: maximum width of tions will not exceed <u>20</u> feet. The trench is included in this area. (Blading the complete removal of brush and ground vegetation.)
clearing opera this area. (C (grasses, wee	rush species within the right-of-way will be allowed: maximum width of ations will not exceed <u>30</u> feet. The trench and bladed area are included in Clearing is defined as the removal of brush while leaving ground vegetation ds, etc.) intact. Clearing is best accomplished by holding the blade 4 to 6 the ground surface.)
	g area of the right-of-way (if any) shall only be disturbed by compressing a. (Compressing can be caused by vehicle tires, placement of equipment,
topsoil to be stripped	ockpile an adequate amount of topsoil where blading is allowed. The is approximately6 inches in depth. The topsoil will be segregated from trench construction. The topsoil will be evenly distributed over the eparation of seeding.
lands. The holder is r Functional use of thes owner of any improve line, the fence shall be	dinimize disturbance to existing fences and other improvements on public required to promptly repair improvements to at least their former state. The improvements will be maintained at all times. The holder will contact the rements prior to disturbing them. When necessary to pass through a fence to braced on both sides of the passageway prior to cutting of the fence. No be allowed unless approved by the Authorized Officer.
randomly scattered or otherwise approved b match the surrounding	and rocks left as a result of construction or maintenance activity will be a this right-of-way and will not be left in rows, piles, or berms, unless y the Authorized Officer. The entire right-of-way shall be recontoured to g landscape. The backfilled soil shall be compacted and a 6 inch berm will line to allow for settling back to grade.
holder will install suc	ere erosion control structures are required to stabilize soil conditions, the h structures as are suitable for the specific soil conditions being encountered rdance with sound resource management practices.

5. All construction and maintenance activity will be confined to the authorized right-of-way.

inches between the top of the

6. The pipeline will be buried with a minimum cover of <u>36</u> pipe and ground level.

Page 16 of 22

() seed mixture 1	() seed mixture 3
() seed mixture 2	() seed mixture 4
(X) seed mixture 2/LPC	() Aplomado Falcon Mixture

- 13. All above-ground structures not subject to safety requirements shall be painted by the holder to blend with the natural color of the landscape. The paint used shall be color which simulates "Standard Environmental Colors" **Shale Green**, Munsell Soil Color No. 5Y 4/2.
- 14. The pipeline will be identified by signs at the point of origin and completion of the right-of-way and at all road crossings. At a minimum, signs will state the holder's name, BLM serial number, and the product being transported. All signs and information thereon will be posted in a permanent, conspicuous manner, and will be maintained in a legible condition for the life of the pipeline.
- 15. The holder shall not use the pipeline route as a road for purposes other than routine maintenance as determined necessary by the Authorized Officer in consultation with the holder before maintenance begins. The holder will take whatever steps are necessary to ensure that the pipeline route is not used as a roadway. As determined necessary during the life of the pipeline, the Authorized Officer may ask the holder to construct temporary deterrence structures.
- 16. Any cultural and/or paleontological resources (historic or prehistoric site or object) discovered by the holder, or any person working on his behalf, on public or Federal land shall be immediately reported to the Authorized Officer. Holder shall suspend all operations in the immediate area of such discovery until written authorization to proceed is issued by the Authorized Officer. An evaluation of the discovery will be made by the Authorized Officer to determine appropriate actions to prevent the loss of significant cultural or scientific values. The holder will be responsible for the cost of evaluation and any decision as to proper mitigation measures will be made by the Authorized Officer after consulting with the holder.
- 17. The operator shall be held responsible if noxious weeds become established within the areas of operations. Weed control shall be required on the disturbed land where noxious weeds exist, which includes associated roads, pipeline corridor and adjacent land affected by the establishment of weeds due to this action. The operator shall consult with the Authorized Officer for acceptable weed control methods, which include following EPA and BLM requirements and policies.
- 18. <u>Escape Ramps</u> The operator will construct and maintain pipeline/utility trenches that are not otherwise fenced, screened, or netted to prevent livestock, wildlife, and humans from becoming entrapped. At a minimum, the operator will construct and maintain escape ramps, ladders, or

Page 17 of 22

other methods of avian and terrestrial wildlife escape in the trenches according to the following criteria:

- c. Any trench left open for eight (8) hours or less is not required to have escape ramps; however, before the trench is backfilled, the contractor/operator shall inspect the trench for wildlife, remove all trapped wildlife, and release them at least 100 yards from the trench.
- d. For trenches left open for eight (8) hours or more, earthen escape ramps (built at no more than a 30 degree slope and spaced no more than 500 feet apart) shall be placed in the trench.
- 19. Special Stipulations:

Lesser Prairie-Chicken

Oil and gas activities will not be allowed in lesser prairie-chicken habitat during the period from March 1st through June 15th annually. During that period, other activities that produce noise or involve human activity, such as the maintenance of oil and gas facilities, geophysical exploration other than 3-D operations, and pipeline, road, and well pad construction, will be allowed except between 3:00 am and 9:00 am. The 3:00 am to 9:00 am restriction will not apply to normal, around-the-clock operations, such as venting, flaring, or pumping, which do not require a human presence during this period. Normal vehicle use on existing roads will not be restricted. Exhaust noise from pump jack engines must be muffled or otherwise controlled so as not to exceed 75 db measured at 30 ft. from the source of the noise.

C. ELECTRIC LINES

STANDARD STIPULATIONS FOR OVERHEAD ELECTRIC DISTRIBUTION LINES

A copy of the grant and attachments, including stipulations, survey plat and/or map, will be on location during construction. BLM personnel may request to you a copy of your permit during construction to ensure compliance with all stipulations.

Holder agrees to comply with the following stipulations to the satisfaction of the Authorized Officer:

- 1. The holder shall indemnify the United States against any liability for damage to life or property arising from the occupancy or use of public lands under this grant.
- 2. The holder shall comply with all applicable Federal laws and regulations existing or hereafter enacted or promulgated. In any event, the holder shall comply with the Toxic Substances Control Act of 1976 as amended, 15 USC 2601 et seq. (1982) with regards to any toxic substances that are used, generated by or stored on the right-of-way or on facilities authorized under this right-of-way grant. (See 40 CFR, Part 702-799 and especially, provisions on polychlorinated biphenyls, 40 CFR 761.1-761.193.) Additionally, any release of toxic substances (leaks, spills, etc.) in excess of the reportable quantity established by 40 CFR, Part 117 shall be reported as required by the Comprehensive Environmental Response, Compensation, and Liability Act, section 102b.

Page 18 of 22

A copy of any report required or requested by any Federal agency or State government as a result of a reportable release or spill of any toxic substances shall be furnished to the authorized officer concurrent with the filing of the reports to the involved Federal agency or State government.

- 3. The holder agrees to indemnify the United States against any liability arising from the release of any hazardous substance or hazardous waste (as these terms are defined in the Comprehensive Environmental Response, Compensation and Liability Act of 1980, 42 U.S.C. 9601, et seq. or the Resource Conservation and Recovery Act, 42 U.S.C. 6901, et seq.) on the Right-of-Way (unless the release or threatened release is wholly unrelated to the Right-of-Way holder's activity on the Right-of-Way), or resulting from the activity of the Right-of-Way holder on the Right-of-Way. This agreement applies without regard to whether a release is caused by the holder, its agent, or unrelated third parties.
- 4. There will be no clearing or blading of the right-of-way unless otherwise agreed to in writing by the Authorized Officer.
- 5. Power lines shall be constructed and designed in accordance to standards outlined in "Suggested Practices for Avian Protection on Power lines: The State of the Art in 2006" Edison Electric Institute, APLIC, and the California Energy Commission 2006. The holder shall assume the burden and expense of proving that pole designs not shown in the above publication deter raptor perching, roosting, and nesting. Such proof shall be provided by a raptor expert approved by the Authorized Officer. The BLM reserves the right to require modification or additions to all powerline structures placed on this right-of-way, should they be necessary to ensure the safety of large perching birds. Such modifications and/or additions shall be made by the holder without liability or expense to the United States.

Raptor deterrence will consist of but not limited to the following: triangle perch discouragers shall be placed on each side of the cross arms and a nonconductive perching deterrence shall be placed on all vertical poles that extend past the cross arms.

- 6. The holder shall minimize disturbance to existing fences and other improvements on public lands. The holder is required to promptly repair improvements to at least their former state. Functional use of these improvements will be maintained at all times. The holder will contact the owner of any improvements prior to disturbing them. When necessary to pass through a fence line, the fence shall be braced on both sides of the passageway prior to cutting the fence. No permanent gates will be allowed unless approved by the Authorized Officer.
- 7. The BLM serial number assigned to this authorization shall be posted in a permanent, conspicuous manner where the power line crosses roads and at all serviced facilities. Numbers will be at least two inches high and will be affixed to the pole nearest the road crossing and at the facilities served.
- 8. Upon cancellation, relinquishment, or expiration of this grant, the holder shall comply

with those abandonment procedures as prescribed by the Authorized Officer.

- 9. All surface structures (poles, lines, transformers, etc.) shall be removed within 180 days of abandonment, relinquishment, or termination of use of the serviced facility or facilities or within 180 days of abandonment, relinquishment, cancellation, or expiration of this grant, whichever comes first. This will not apply where the power line extends service to an active, adjoining facility or facilities.
- 10. Any cultural and/or paleontological resource (historic or prehistoric site or object) discovered by the holder, or any person working on his behalf, on public or Federal land shall be immediately reported to the Authorized Officer. Holder shall suspend all operations in the immediate area of such discovery until written authorization to proceed is issued by the Authorized Officer. An evaluation of the discovery will be made by the Authorized Officer to determine appropriate actions to prevent the loss of significant cultural or scientific values. The holder will be responsible for the cost of evaluation and any decision as to proper mitigation measures will be made by the Authorized Officer after consulting with the holder.

11. Special Stipulations:

- For reclamation remove poles, lines, transformer, etc. and dispose of properly.
- Fill in any holes from the poles removed.

Timing Limitation Stipulation/Condition of Approval for Lesser Prairie-Chicken:

Oil and gas activities including 3-D geophysical exploration, and drilling will not be allowed in lesser prairie-chicken habitat during the period from March 1st through June 15th annually. During that period, other activities that produce noise or involve human activity, such as the maintenance of oil and gas facilities, geophysical exploration other than 3-D operations, and pipeline, road, and well pad construction, will be allowed except between 3:00 am and 9:00 am. The 3:00 am to 9:00 am restriction will not apply to normal, around-the-clock operations, such as venting, flaring, or pumping, which do not require a human presence during this period. Additionally, no new drilling will be allowed within up to 200 meters of leks known at the time of permitting. Normal vehicle use on existing roads will not be restricted. Exhaust noise from pump jack engines must be muffled or otherwise controlled so as not to exceed 75 db measured at 30 ft. from the source of the noise.

VIII. INTERIM RECLAMATION

During the life of the development, all disturbed areas not needed for active support of production operations should undergo interim reclamation in order to minimize the environmental impacts of development on other resources and uses.

Within six (6) months of well completion, operators should work with BLM surface management specialists (Jim Amos: 575-234-5909) to devise the best strategies to reduce

Page 20 of 22

the size of the location. Interim reclamation should allow for remedial well operations, as well as safe and efficient removal of oil and gas.

During reclamation, the removal of caliche is important to increasing the success of revegetating the site. Removed caliche that is free of contaminants may be used for road repairs, fire walls or for building other roads and locations. In order to operate the well or complete workover operations, it may be necessary to drive, park and operate on restored interim vegetation within the previously disturbed area. Disturbing revegetated areas for production or workover operations will be allowed. If there is significant disturbance and loss of vegetation, the area will need to be revegetated. Communicate with the appropriate BLM office for any exceptions/exemptions if needed.

All disturbed areas after they have been satisfactorily prepared need to be reseeded with the seed mixture provided below.

Upon completion of interim reclamation, the operator shall submit a Sundry Notices and Reports on Wells, Subsequent Report of Reclamation (Form 3160-5).

IX. FINAL ABANDONMENT & RECLAMATION

At final abandonment, well locations, production facilities, and access roads must undergo "final" reclamation so that the character and productivity of the land are restored.

Earthwork for final reclamation must be completed within six (6) months of well plugging. All pads, pits, facility locations and roads must be reclaimed to a satisfactory revegetated, safe, and stable condition, unless an agreement is made with the landowner or BLM to keep the road and/or pad intact.

After all disturbed areas have been satisfactorily prepared, these areas need to be revegetated with the seed mixture provided below. Seeding should be accomplished by drilling on the contour whenever practical or by other approved methods. Seeding may need to be repeated until revegetation is successful, as determined by the BLM.

Operators shall contact a BLM surface protection specialist prior to surface abandonment operations for site specific objectives (Jim Amos: 575-234-5909).

Ground-level Abandoned Well Marker to avoid raptor perching: Upon the plugging and subsequent abandonment of the well, the well marker will be installed at ground level on a plate containing the pertinent information for the plugged well.

Page 21 of 22

Seed Mixture for LPC Sand/Shinnery Sites

Holder shall seed all disturbed areas with the seed mixture listed below. The seed mixture shall be planted in the amounts specified in pounds of pure live seed (PLS)* per acre. There shall be no primary or secondary noxious weeds in the seed mixture. Seed will be tested and the viability testing of seed shall be done in accordance with State law(s) and within nine (9) months prior to purchase. Commercial seed shall be either certified or registered seed. The seed container shall be tagged in accordance with State law(s) and available for inspection by the Authorized Officer.

Seed will be planted using a drill equipped with a depth regulator to ensure proper depth of planting where drilling is possible. The seed mixture will be evenly and uniformly planted over the disturbed area (smaller/heavier seeds have a tendency to drop the bottom of the drill and are planted first). Holder shall take appropriate measures to ensure this does not occur. Where drilling is not possible, seed will be broadcast and the area shall be raked or chained to cover the seed. When broadcasting the seed, the pounds per acre are to be doubled. Seeding shall be repeated until a satisfactory stand is established as determined by the Authorized Officer. Evaluation of growth may not be made before completion of at least one full growing season after seeding.

Species to be planted in pounds of pure live seed* per acre:

Species	lb/acre
Plains Bristlegrass	5lbs/A
Sand Bluestem	5lbs/A
Little Bluestem	3lbs/A
Big Bluestem	6lbs/A
Plains Coreopsis	2lbs/A
Sand Dropseed	1lbs/A

^{*}Pounds of pure live seed:

Pounds of seed x percent purity x percent germination = pounds pure live seed



Devon Energy Center 333 West Sheridan Avenue Oklahoma City, Oklahoma 73102-5015

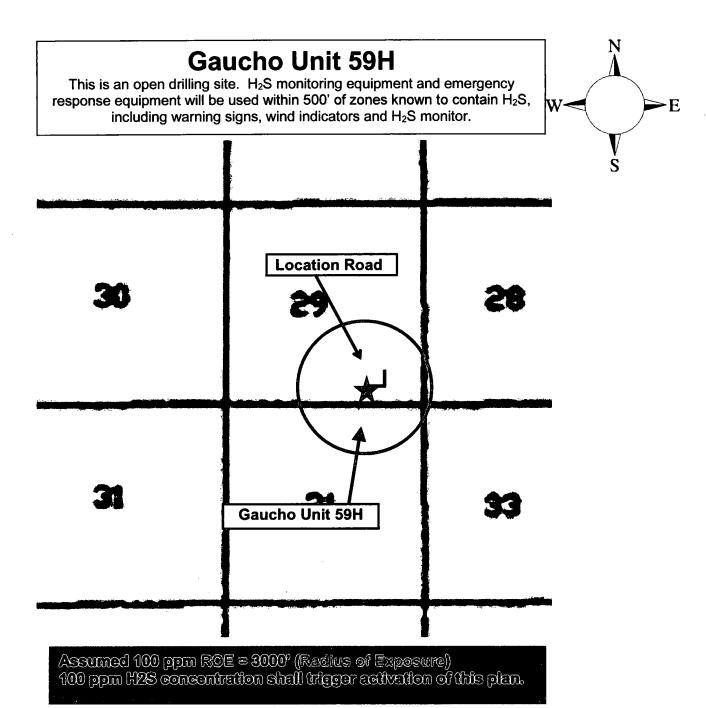
Hydrogen Sulfide (H₂S) Contingency Plan

For

Gaucho Unit 59H

Sec-29 T-22S R-34E 350' FSL & 1235' FEL LAT. = 32.3563797' N (NAD83) LONG = 103.4875972' W

Lea County NM



Escape

Crews shall escape upwind of escaping gas in the event of an emergency release of gas. Escape can be facilitated from the location entrance road. Crews should then block the entrance to the location from the lease road so as not to allow anyone traversing into a hazardous area. The blockade should be at a safe distance outside of the ROE. There are no homes or buildings in or near the ROE.

Assumed 100 ppm ROE = 3000'

100 ppm H₂S concentration shall trigger activation of this plan.

Emergency Procedures

In the event of a release of gas containing H2S, the first responder(s) must

- Isolate the area and prevent entry by other persons into the 100 ppm ROE.
- Evacuate any public places encompassed by the 100 ppm ROE.
- Be equipped with H₂S monitors and air packs in order to control the release.
- Use the "buddy system" to ensure no injuries occur during the response
- Take precautions to avoid personal injury during this operation.
- Contact operator and/or local officials to aid in operation. See list of phone numbers attached.
- Have received training in the
 - o Detection of H₂S, and
 - o Measures for protection against the gas,
 - o Equipment used for protection and emergency response.

Ignition of Gas Source

Should control of the well be considered lost and ignition considered, take care to protect against exposure to Sulfur Dioxide (SO₂). Intentional ignition must be coordinated with the NMOCD and local officials. Additionally the NM State Police may become involved. NM State Police shall be the Incident Command on scene of any major release. Take care to protect downwind whenever there is an ignition of the gas

Characteristics of H₂S and SO₂

Common Name	Chemical Formula	Specific Gravity	Threshold Limit	Hazardous Limit	Lethal Concentration
Hydrogen Su l fide	H ₂ S	1.189 Air = 1	10 ppm	100 ppm/hr	600 ppm
Sulfur Dioxide	SO ₂	2.21 Air = 1	2 ppm	N/A	1000 ppm

Contacting Authorities

Devon Energy Corp. personnel must liaison with local and state agencies to ensure a proper response to a major release. Additionally, the OCD must be notified of the release as soon as possible but no later than 4 hours. Agencies will ask for information such as type and volume of release, wind direction, location of release, etc. Be prepared with all information available. The following call list of essential and potential responders has been prepared for use during a release. Devon Energy Corp. Company response must be in coordination with the State of New Mexico's 'Hazardous Materials Emergency Response Plan' (HMER)

Hydrogen Sulfide Drilling Operation Plan

I. HYDROGEN SULFIDE (H2S) TRAINING

All personnel, whether regularly assigned, contracted, or employed on an unscheduled basis, will receive training from a qualified instructor in the following areas prior to commencing drilling operations on this well:

- 1. The hazards and characteristics of hydrogen sulfide (H₂S)
- 2. The proper use and maintenance of personal protective equipment and life support systems.
- 3. The proper use of H₂S detectors, alarms, warning systems, briefing areas, evacuation procedures, and prevailing winds.
- 4. The proper techniques for first aid and rescue procedures.

In addition, supervisory personnel will be trained in the following areas:

- The effects of H₂S metal components. If high tensile tubulars are to be used, personnel will be trained in their special maintenance requirements.
- 2. Corrective action and shut-in procedures when drilling or reworking a well and blowout prevention and well control procedures.
- 3. The contents and requirements of the H₂S Drilling Operations Plan and Public Protection Plan.

There will be an initial training session just prior to encountering a known or probable H₂S zone (within 3 days or 500 feet) and weekly H₂S and well control drills for all personnel in each crew. The initial training session shall include a review of the site specific H₂S Drilling Operations Plan and the Public Protection Plan.

II. HYDROGEN SULFIDE TRAINING

Note: All H₂S safety equipment and systems will be installed, tested, and operational when drilling reaches a depth of 500 feet above, or three days prior to penetrating the first zone containing or reasonably expected to contain H₂S.

1. Well Control Equipment

- A. Flare line
- B. Choke manifold Remotely Operated
- C. Blind rams and pipe rams to accommodate all pipe sizes with properly sized closing unit
- D. Auxiliary equipment may include if applicable: annular preventer and rotating head.
- E. Mud/Gas Separator

2. Protective equipment for essential personnel:

30-minute SCBA units located at briefing areas, as indicated on well site diagram, with escape units available in the top doghouse. As it may be difficult to communicate audibly while wearing these units, hand signals shall be utilized.

3. H₂S detection and monitoring equipment:

Portable H₂S monitors positioned on location for best coverage and response. These units have warning lights which activate when H₂S levels reach 10 ppm and audible sirens which activate at 15 ppm. Sensor locations:

- Bell nipple
- Possum Belly/Shale shaker
- Rig floor
- Choke manifold
- Cellar

Visual warning systems:

- A. Wind direction indicators as shown on well site diagram
- B. Caution/ Danger signs shall be posted on roads providing direct access to locations. Signs will be painted a high visibility yellow with black lettering of sufficient size to be reasonable distance from the immediate location. Bilingual signs will be used when appropriate.

4. Mud program:

The mud program has been designed to minimize the volume of H₂S circulated to surface. Proper mud weight, safe drilling practices and the use of H₂S scavengers will minimize hazards when penetrating H₂S bearing zones.

5. Metallurgy:

- A. All drill strings, casings, tubing, wellhead, blowout preventer, drilling spool, kill lines, choke manifold lines, and valves shall be H₂S trim.
- B. All elastomers used for packing and seals shall be H₂S trim.

6. Communication:

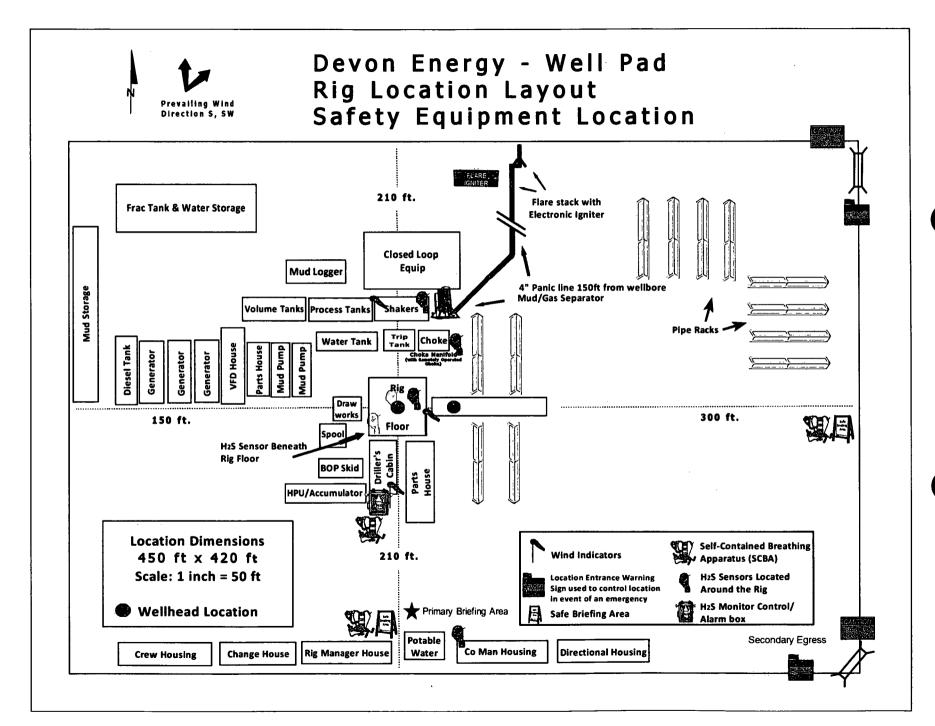
- A. Company personnel have/use cellular telephones in the field.
- B. Land line (telephone) communications at Office

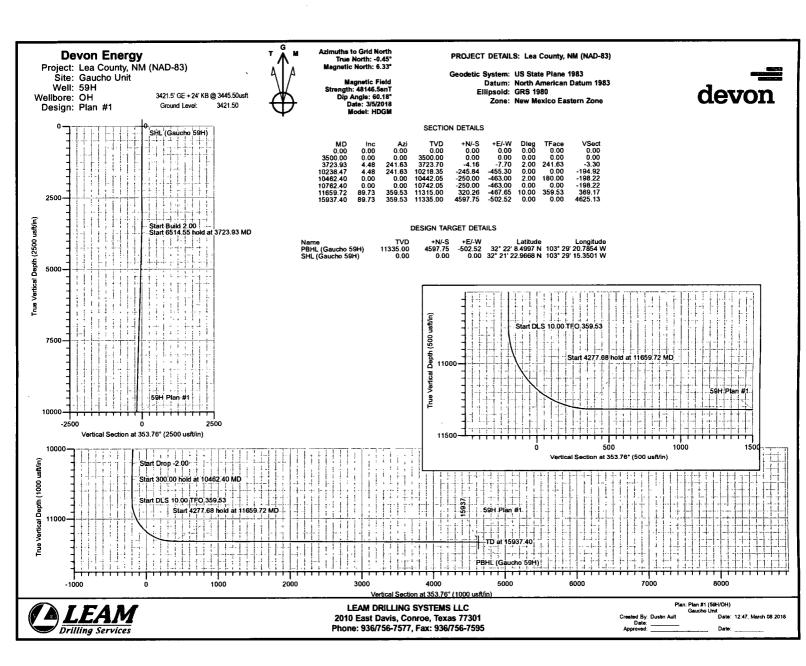
7. Well testing:

- A. Drill stem testing will be performed with a minimum number of personnel in the immediate vicinity, which are necessary to safety and adequately conduct the test. The drill stem testing will be conducted during daylight hours and formation fluids will not be flowed to the surface. All drill-stem-testing operations conducted in an H₂S environment will use the closed chamber method of testing.
- B. There will be no drill stem testing.

Devon Er	nergy Corp. Company Call List	
Drilling Su	pervisor – Basin – Mark Kramer	405-823-4796
EHS Profe	essional – Laura Wright	405-439-8129
Agency	Call List	
Lea	Hobbs	
County	Lea County Communication Authority	393-3981
<u>(575)</u>	State Police	392-5588
	City Police	397-9265
	Sheriff's Office	393-2515
	Ambulance	911
	Fire Department	397-9308
	LEPC (Local Emergency Planning Committee)	393-2870
	NMOCD	393-6161
	US Bureau of Land Management	393-3612
Eddy	Carlsbad	
County	State Police	885-3137
<u>(575)</u>	City Police	885-2111
	Sheriff's Office	887-7551
	Ambulance	911
	Fire Department	885-3125
	LEPC (Local Emergency Planning Committee)	887-3798
	US Bureau of Land Management	887-6544
	NM Emergency Response Commission (Santa Fe)	(505) 476-9600
	24 HR	(505) 827-9126
	National Emergency Response Center	(800) 424-8802
	National Pollution Control Center: Direct	(703) 872-6000
	For Oil Spills	(800) 280-7118
	Emergency Services	<u> </u>
	Wild Well Control	(281) 784-4700
	Cudd Pressure Control (915) 699- 0139	(915) 563-3356
	Halliburton	(575) 746-2757
	B. J. Services	(575) 746-3569
Give	Native Air – Emergency Helicopter – Hobbs	(575) 392-6429
GPS	Flight For Life - Lubbock, TX	(806) 743-9911
position:		(806) 747-8923
	Med Flight Air Amb - Albuquerque, NM	(575) 842-4433
	Lifeguard Air Med Svc. Albuquerque, NM	(800) 222-1222
	Poison Control (24/7)	(575) 272-3115
	Oil & Gas Pipeline 24 Hour Service	(800) 364-4366
	NOAA – Website - www.nhc.noaa.gov	

Prepared in conjunction with Dave Small





Devon Energy
Project: Lea County, NM (NAD-83)
Site: Gaucho Unit
Well: 59H
Wellbore: OH
Design: Plan #1





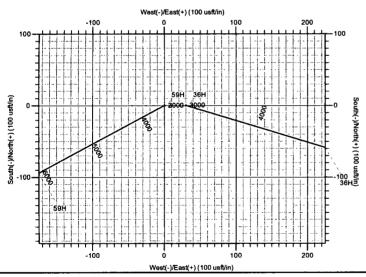
PROJECT DETAILS: Lea County, NM (NAD-83) Geodetic System: US State Plane 1983 Datum: North American Datum 1983 Ellipsoid: GRS 1980 Zone: New Mexico Eastern Zone

DESIGN TARGET DETAILS

Name PBHL (Gaucho 59H) SHL (Gaucho 59H)	TVD 11335.00 0.00	+N/-S 4597.75 0.00	+E/-W -502.52 0.00	Northing 499012.05 494414.30			Longitude 103° 29' 20.7854 W 103° 29' 15.3501 W
---	-------------------------	--------------------------	--------------------------	------------------------------------	--	--	---

SECTION DETAILS

MD	Inc	Azi	TVD	+N/-S	+E/-W	Dieg	TFace	VSect	Annotation
0.00	0.00	0.00	0.00	0.00	0.00	0.00	0.00	0.00	
3500.00	0.00	0.00	3500.00	0.00	0.00	0.00	0.00	0.00	
3723.93	4.48	241.63	3723.70	-4.16	-7.70	2.00	241.63	-3.30	
10238.47	4.48	241.63	10218.35	-245.84	-455.30	0.00	0.00	-194.92	
10462.40	0.00	0.00	10442.05	-250.00	-463.00	2.00	180.00	-198.22	
10762.40	0.00	0.00	10742.05	-250.00	-463.00	0.00	0.00	-198.22	
11659.72	89.73	359.53	11315.00	320.26	-467.65	10.00	359.53	369.17	
15937.40	89.73	359.53	11335.00	4597.75	-502.52	0.00	0.00	4625.13	



West(-)/East(+) (1500 usft/in) -1500 1500 South(-)/North(+) (1500 usft/in) -1500 West(-)/East(+) (1500 usft/in)

LEAM
Drilling Services

LEAM DRILLING SYSTEMS LLC 2010 East Davis, Conroe, Texas 77301 Phone: 936/756-7577, Fax: 936/756-7595

Plan: Plan #1 (59H/OH) Gaucho Unit Date: 12:48, March 08 2018

Devon Energy

Lea County, NM (NAD-83) Gaucho Unit 59H

OH

Plan: Plan #1

Standard Planning Report

08 March, 2018

Planning Report

Database:

EDM 5000.1 Multi User Db

Devon Energy

Company: Project:

Lea County, NM (NAD-83)

Site:

Gaucho Unit

Wellbore:

Design:

Well:

59H ОН Plan #1 Local Co-ordinate Reference:

TVD Reference: MD Reference:

Well 59H

3421.5' GE + 24' KB @ 3445.50usft 3421.5' GE + 24' KB @ 3445.50usft

North Reference: Grid Survey Calculation Method:

Minimum Curvature

Project Lea County, NM (NAD-83)

Map System: Geo Datum:

US State Plane 1983

North American Datum 1983 New Mexico Eastern Zone

System Datum:

Mean Sea Level

Site Gaucho Unit

Site Position: From:

Well Position

Map Zone:

Мар

Northing: Easting:

504,450.40 usft 799,049.77 usft

Latitude: Longitude: 32° 23' 2.5390 N

Position Uncertainty:

Slot Radius:

13-3/16 "

Grid Convergence:

103° 29' 54.5480 W

0.45°

Well 59H

+N/-S +E/-W -10,036.10 usft 3,440,79 usft

0.00 usft

Northing: Easting:

494,414.30 usft 802,490,56 usft Latitude: Longitude:

32° 21' 22,9668 N 103° 29' 15,3501 W

Position Uncertainty

0.00 usft

Wellhead Elevation:

0.00 usft

Ground Level:

3,421.50 usft

Wellbore	OH.		<u> </u>		
Magnetics	Model Name	Sample Date	Declination (°)	Dip Angle (°)	Field Strength (nT)
	HDGM	3/5/2018	6.78	60.18	48,147

_	Plan #1					
Audit Notes:	or management the second second second	enters of Provider and American American American State of the American Ame	and the proof of the control of the transfer of the control of the	as new 1 years and an arm offensells on the authorities offensellerone Member	indra sentrationementitionitiinin (km. 1 m. urbacilda en en excelle esteracilda	the contraction of the contracti
Version:		Phase:	PLAN	Tie On Depth:	0.00	
Vertical Section:		Depth From (TVD)	+N/-\$	+E/-W	Direction	
		(usft)	(usft)	(usft)	(°)	
		0,00	0,00	0,00	353,76	

easured Depth	Inclination	Azimuth	Vertical Depth	+N/-S	+E/-W	Dogleg Rate	Build Rate	Turn Rate	TFO	
(usft)	(°)	(°)	(usft)	(usft)	(usft)	(°/100usft)	(°/100usft)	(°/100usft)	(°)	Target
0.00	0.00	0.00	0.00	0,00	0.00	0,00	0.00	0.00	0.00	
3,500,00	0.00	0.00	3,500.00	0.00	0.00	0.00	0.00	0.00	0.00	
3,723,93	4.48	241.63	3,723.70	-4 .16	-7.70	2.00	2.00	0.00	241.63	
10,238,47	4.48	241.63	10,218.35	-245.84	-455.30	0.00	0.00	0.00	0.00	
10,462.40	0.00	0.00	10,442.05	-250.00	-463.00	2.00	-2.00	0.00	180.00	
10,762.40	0.00	0.00	10,742.05	-250.00	-463.00	0.00	0.00	0.00	0.00	
11,659.72	89.73	359,53	11,315,00	320,26	-467.65	10.00	10.00	-0.05	359,53	
15.937.40	89.73	359.53	11,335,00	4.597.75	-502.52	0.00	0.00	0.00	0.00	PBHL (Gaucho



Planning Report

Database:

EDM 5000.1 Multi User Db

Company:

Devon Energy

Project:

Lea County, NM (NAD-83)

Site:

Gaucho Unit

Well: Wellbore: 59H

vveiibore: Design: OH Plan #1 •

Local Co-ordinate Reference:

TVD Reference:

MD Reference:

Survey Calculation Method:

Well 59H

3421.5' GE + 24' KB @ 3445.50usft

3421.5' GE + 24' KB @ 3445.50usft

Grid

Minimum Curvature

1			
1	Planne		
1	riailite	5U 3	urvev

Measured Depth (usft)	Inclination (°)	Azimuth (°)	Vertical Depth (usft)	+N/-S (usft)	+E/- W (usft)	Vertical Section (usft)	Dogleg Rate (°/100usft)	Build Rate (°/100usft)	Turn Rate (°/100usft)
0.00	0.00	0.00	0.00	0.00	0.00	0.00	0.00	0.00	0.0
SHL (Gauch	o 59H)								
100.00	0.00	0.00	100.00	0.00	0.00	0.00	0.00	0.00	0.0
200.00	0.00	0.00	200.00	0.00	0.00	0.00	0.00	0.00	0.0
300.00	0.00	0.00	300.00	0.00	0.00	0,00	0.00	0.00	0.0
400.00	0.00	0.00	400.00	0.00	0.00	0.00	0.00	0.00	0,0
500.00	0.00	0.00	500.00	0.00	0.00	0,00	0.00	0.00	0.0
600.00	0.00	0.00	600.00	0.00	0.00	0.00	0.00	0.00	0.0
700.00	0.00	0.00	700.00	0.00	0.00	0.00	0.00	0.00	0.0
800.00	0.00	0.00	800.00	0.00	0.00	0.00	0.00	0.00	0.00
900.00	0.00	0.00	900.00	0.00	0.00	0.00	0.00	0.00	0.0
1,000.00	0.00	0.00	1,000,00	0.00	0.00	0.00	0.00	0.00	0.0
1,100.00	0.00	0.00	1,100.00	0.00	0.00	0.00	0.00	0.00	0.00
1,200.00	0.00	0.00	1,200.00	0.00	0.00	0.00	0.00	0.00	0.00
1,300.00	0.00	0.00	1,300.00	0.00	0.00	0.00	0.00	0.00	0.0
1,400.00	0.00	0.00	1,400.00	0.00	0.00	0.00	0.00	0.00	0.00
1,500.00	0.00	0.00	1,500.00	0.00	0.00	0.00	0.00	0.00	0.00
1,600.00	0.00	0.00	1,600.00	0.00	0.00	0.00	0.00	0.00	0.00
1,700.00	0.00	0.00	1,700.00	0.00	0.00	0.00	0.00	0.00	0.00
1,800.00	0.00	0.00	1,800.00	0.00	0.00	0.00	0.00	0.00	0.0
1,900.00	0.00	0.00	1,900.00	0.00	0.00	0.00	0.00	0.00	0.00
2,000.00	0.00	0.00	2,000,00	0.00	0.00	0,00	0.00		
2,000.00	0.00	0.00	2,000.00	0.00	0.00	0.00	0.00	0.00 0.00	0.00
2,100.00	0.00	0.00	2,100.00	0.00	0.00	0.00	0.00	0.00	0.00
2,200.00	0.00	0.00	2,300.00	0.00	0.00	0.00	0.00	0.00	0.00
2,400.00	0.00	0.00	2,400.00	0.00	0.00	0.00	0.00	0.00	0.00
•			•						
2,500.00 2,600.00	0.00 0.00	0.00 0.00	2,500.00 2,600.00	0.00 0.00	0.00 0.00	0.00 0.00	0.00 0.00	0.00 0.00	0.00
2,700.00	0.00	0.00	2,700.00	0.00	0.00	0.00	0.00	0.00	0.00
2,800.00	0.00	0.00	2,800.00	0.00	0.00	0.00	0.00	0.00	0.00
2,900.00	0.00	0.00	2,900.00	0.00	0.00	0.00	0.00	0.00	0.00
			•						
3,000.00	0.00	0.00	3,000.00	0.00	0.00	0.00	0.00	0.00	0.00
3,100.00	0.00	0.00	3,100.00	0.00	0.00	0.00	0.00	0.00	0.00
3,200.00	0.00	0.00	3,200.00	0.00	0.00	0,00	0.00	0.00	0.00
3,300.00	0.00 0.00	0.00	3,300.00	0.00	0.00	0.00	0.00	0.00	0.00
3,400.00		0.00	3,400.00	0.00	0.00	0.00	0.00	0.00	0.00
3,500.00	0.00	0.00	3,500.00	0.00	0.00	0.00	0.00	0.00	0.00
3,600.00	2.00	241.63	3,599.98	-0.83	-1.54	-0.66	2.00	2.00	0.00
3,700.00	4.00	241.63	3,699.84	-3.32	-6.14	-2.63	2.00	2.00	0.00
3,723.93 3.800.00	4.48 4.48	241.63 241.63	3,723.70 3,799.54	-4.16 -6.98	-7.70 -12.92	-3.30 -5.53	2.00 0.00	2.00 0.00	0.00
•									
3,900.00	4.48	241.63	3,899.23	-10.69	-19.79	-8,47	0.00	0.00	0.00
4,000.00	4.48	241.63	3,998.93	-14.40	-26.67	-11.42	0.00	0.00	0.00
4,100.00	4.48	241.63	4,098.62	-18.11	-33.54	-14.36	0.00	0.00	0.00
4,200.00	4.48	241.63	4,198.32	-21.82	-40.41	-17.30	0.00	0.00	0.00
4,300.00	4.48	241.63	4,298.01	-25.53	-4 7.28	-20,24	0.00	0.00	0.00
4,400.00	4.48	241.63	4,397.71	-29.24	-54.15	-23.18	0.00	0.00	0.00
4,500.00	4.48	241,63	4,497.40	-32.95	-61.02	-26,12	0.00	0.00	0.00
4,600.00	4.48	241.63	4,597.10	-36.66	-67.89	-29.06	0.00	0.00	0.00
4,700.00	4.48	241.63	4,696.79	-4 0.37	- 74.76	-32.01	0.00	0.00	0.00
4,800.00	4.48	241.63	4,796.49	-44.08	- 81.63	-34.95	0.00	0.00	0.00
4,900.00	4.48	241.63	4,896.18	-47.79	-88.50	-37.89	0.00	0.00	0.00
5,000.00	4,48	241.63	4,995.88	-51.50	-95.37	-40.83	0.00	0.00	0.00
5,100.00	4.48	241.63	5,095.57	-55.21	-102.25	-43.77	0.00	0.00	0.00

Planning Report

Database:

EDM 5000.1 Multi User Db

Company:

Devon Energy Lea County, NM (NAD-83)

Project: Site:

Gaucho Unit

Well Wellbore:

Design:

59H OH

Plan #1

Local Co-ordinate Reference:

Survey Calculation Method:

TVD Reference: MD Reference:

North Reference:

Well 59H

3421.5' GE + 24' KB @ 3445.50usft 3421,5' GE + 24' KB @ 3445,50usft

Grid

Minimum Curvature

Planned Survey

Measured Vertical Vertical Dogleg Build Turn Depth Inclination Azimuth Depth +N/-S +E/-W Section Rate Rate Rate (usft) (usft) (usft) (°/100usft) (°/100usft) (°/100usft) (°) (usft) (usft) (°) 5.200.00 241.63 5 195 27 4.48 -58 92 -109.12 -46.71 0.00 0.00 0.00 5,300.00 4.48 241.63 5.294.96 -62.63 -115.99 -49.66 0.00 0.00 0.00 5,400,00 4,48 241.63 5,394.65 -66.34 -122,86 -52,60 0,00 0,00 0.00 5,500,00 4.48 241.63 5.494.35 -70.05 -129.73 -55 54 0.00 0.00 0.00 5.600.00 4 48 241.63 5.594.04 -73,76 -136.60 -58.48 0.00 0.00 0.00 5,700.00 4.48 241.63 5,693.74 -77.47 -143.47 -61.42 0.00 0.00 0.00 5,800.00 4.48 241.63 5,793,43 -81,18 -150.34 -64.360.00 0.00 0.00 5,900.00 4.48 241,63 5 893 13 -84.89 -157.21 -67.30 0.00 0.00 0,00 6 000 00 4 48 241 63 5 992 82 -88.60 -164.08 -70.25 0.00 0.00 0.00 6,100.00 4.48 241.63 6,092.52 -92.31 -170.95 -73.19 0.00 0.00 0.00 6,200.00 4.48 241.63 6,192.21 -96.02 -177.82 -76.13 0.00 0.00 0.00 6.300.00 241.63 4.48 6.291.91 -99.73 -184.70-79.07 0.00 0.00 0.00 6,400,00 4.48 241,63 6,391,60 -103.44 -191.57 -82.01 0.00 0.00 0.00 6.500.00 4 48 241.63 6.491.30 -107.15-198.44-84.95 0.00 0.00 0.00 6,600.00 4.48 241.63 6,590.99 -110.86 -205,31 -87.89 0.00 0.00 0.00 6,700.00 4.48 241.63 6,690.69 -114,57 -90.84 0.00 0.00 -212.18 0.00 6.800.00 4.48 241.63 6.790.38 -118.28-219.05 -93.78 0.00 0.00 0.00 6 900 00 4.48 241 63 6.890.07 -121 99 -225.92 -96 72 0.00 0.00 0.00 7.000.00 4.48 241.63 6,989.77 -125.70 -232.79 -99.66 0.00 0.00 0.00 7,100.00 4.48 241.63 7.089.46 -129.41 -239.66 -102.60 0.00 0.00 0.00 7 200 00 4 48 241 63 7 189 16 -133 12 -246 53 -105 54 0.00 0.00 0.00 7,300.00 4.48 241.63 7.288.85 -136.83 -253.40 -108.49 0.00 0.00 0.00 -111.43 7 400 00 4 48 241 63 7 388 55 -140 54 -260,28 0.00 0.00 0.00 7,500.00 4.48 241.63 7,488.24 -144.25 -267.15 -114.37 0.00 0.00 0.00 7,600.00 4.48 241.63 7,587,94 -147.96 -274,02 -117,31 0,00 0,00 0,00 7.700.00 4.48 241.63 7 687 63 -151 67 -280.89 -120.250.00 0.00 0.00 7,800.00 4.48 241.63 7,787.33 -155.38 -123.19 0.00 0.00 0.00 -287.76 7,900,00 0.00 0.00 4.48 241.63 7,887.02 -159.09 -294.63 -126,13 0.00 8,000.00 4.48 241.63 7,986.72 -162.80 -301.50 -129.08 0.00 0.00 0.00 8,100.00 4.48 241.63 8 086 41 -166.51 -308 37 -132 02 0.00 0.00 0.00 8,200.00 4,48 241.63 8,186.11 -170.22 -315,24 -134,96 0.00 0.00 0.00 8,300.00 4.48 241.63 8,285.80 -173.93 -322,11 -137.90 0.00 0.00 0.00 8,400,00 4.48 241,63 8,385,49 -177.64 -328.98 -140.84 0.00 0.00 0.00 8,500.00 4.48 241,63 8,485,19 -181.35 -335.86 -143.78 0,00 0.00 0.00 8 600 00 4.48 241.63 8 584 88 -185 06 -34273-146 72 0.00 0.00 0.00 8,700,00 4.48 241.63 8,684.58 -188.77 -349.60 -149,67 0.00 0.00 0.00 8,800.00 4.48 241.63 8.784.27 -192.48 -356.47 -152.61 0.00 0.00 0.00 8,900.00 4.48 241.63 8,883.97 -196.19 -363.34 -155.55 0.00 0.00 0.00 9.000.00 4.48 241.63 8,983.66 -199.90 -370.21 -158.49 0.00 0.00 0.00 9.100.00 4.48 241.63 9.083.36 -203.61 -377.08 -161.43 0.00 0.00 0.00 9,200.00 4.48 241.63 9.183.05 -207.32 -383.95 -164.37 0.00 0.00 0.00 9,300,00 4.48 241.63 9.282.75 -211.03 -390.82 -167.31 0.00 0.00 0.00 0.00 9,400.00 4.48 241.63 9,382.44 -214.74 -397.69 -170.26 0.00 0.00 9,500.00 4.48 241.63 9,482,14 -218,45 -404.56 -173,20 0,00 0,00 0.00 9 600 00 4 48 -222.16 -411.43 -176.14 0.00 0.00 0.00 241.63 9.581.83 9,700.00 4.48 241.63 9,681,53 -225.87 -418.31 -179.08 0.00 0.00 0.00 9,800.00 4.48 241.63 9.781,22 -229,58 -425.18 -182.02 0.00 0.00 0.00 9,900.00 4.48 241.63 9,880.91 -233.29 -432.05 -184.96 0.00 0.00 0.00 10,000,00 4.48 241.63 9 980 61 -237.00 -438.92 -187 91 0.00 0.00 0.00 10,100,00 4.48 241,63 10,080,30 -240,71 -445.79 -190,85 0.00 0,00 0.00 10,200.00 -452,66 0.00 4.48 241.63 10.180.00 -244.42 -193.79 0.00 0.00 10.238.47 4.48 241.63 10,218.35 -245.84 -455.30 -194.92 0.00 0.00 0.00 10 300 00 3 25 241.63 10.279.74 -247.81 -458.95 -196.48 2.00 -2.00 0.00 -462.40 -197,96 10.400.00 1.25 241.63 10,379.66 -249.68 2.00 -2.00 0.00



Planning Report

Database:

EDM 5000.1 Multi User Db

Company: Project:

Devon Energy

Site:

, Lea County, NM (NAD-83) Gaucho Unit

Well:

59H

Wellbore: Design:

ОН Plan #1

CONTROL OF THE PROPERTY OF THE Local Co-ordinate Reference:

TVD Reference:

MD Reference:

North Reference: Survey Calculation Method: Well 59H

3421.5' GE + 24' KB @ 3445.50usft 3421.5' GE + 24' KB @ 3445.50usft

Grid

Minimum Curvature

Planned Survey

Measured Depth	Inclination	Azimuth	Vertical Depth	+N/-S	+E/-W	Vertical Section	Dogleg Rate	Build Rate	Turn Rate
(usft)	(°)	(°)	(usft)	(usft)	(usft)	(usft)	(°/100usft)	(°/100usft)	(°/100usft)
10,462.40	0.00	0.00	10,442.05	-250.00	-463.00	-198.22	2.00	-2.00	0.00
10,500.00	0.00	0.00	10,479.65	-250.00	-463.00	-198.22	0.00	0.00	0.00
10,600.00	0.00	0.00	10,579.65	-250.00	-463.00	-198.22	0.00	0.00	0.00
10,700.00	0.00	0.00	10,679.65	-250.00	-463,00	-198.22	0.00	0.00	0.00
10,762.40	0.00	0.00	10,742.05	-250.00	-463.00	-198.22	0.00	0.00	0.00
10,800.00	3.76	359.53	10,779.63	-248.77	-463.01	-196.99	10.00	10.00	0.00
10,850.00	8.76	359.53	10,829.31	-243.32	-463.05	-191.56	10.00	10.00	0.00
10,900.00	13.76	359.53	10,878.33	-233.56	-4 63.13	-181.85	10.00	10.00	0.00
10,950,00	18.76	359.53	10,926,32	-219.56	-463.25	-167.93	10.00	10,00	0.00
11,000.00	23.76	359.53	10,972.90	-201.44	-463.40	-149.90	10.00	10.00	0.00
11,050.00	28.76	359.53	11,017.73	-179.32	-463.58	-127.89	10.00	10.00	0.00
11,100.00	33.76	359.53	11,060.45	-153.39	-463.79	-102.09	10.00	10.00	0.00
11,150.00	38.76	359.53	11,100.76	-123.82	-4 64.03	- 72.67	10.00	10.00	0.00
11,200.00	43.76	359.53	11,138.33	-90.86	-464.30	-39.88	10.00	10.00	0.00
11,250.00	48.76	359.53	11,172.89	-54.75	-464.59	-3.95	10.00	10.00	0.00
11,300.00	53.76	359.53	11,204.17	-15.76	-464.91	34.84	10.00	10.00	0.00
11,350.00	58.76	359.53	11,231.93	25.80	-465.25	76.20	10.00	10.00	0.00
11,400.00	63.76	359.53	11,255.97	69.63	-465.61	119.80	10.00	10.00	0.00
11,450.00	68.76	359.53	11,276,09	115.38	-465.98	165.33	10.00	10.00	0.00
11,500.00	73.76	359.53	11,292,15	162,71	-466,36	212.42	10.00	10.00	0.00
11,550.00	78.76	359.53	11,304.02	211.27	-466.76	260.73	10.00	10.00	0.00
11,600,00	83.76	359.53	11,311.61	260.67	-467.16	309.88	10.00	10.00	0.00
11,650.00	88.76	359.53	11,314.87	310.54	-4 67.57	359.51	10.00	10.00	0.00
11,659.72	89.73	359.53	11,315.00	320.26	-467.65	369.17	10.00	10.00	0.00
11,700.00	89.73	359.53	11,315.19	360.54	-467.98	409.25	0.00	0.00	0.00
11,800.00	89.73	359.53	11,315.66	460.54	-468.79	508.74	0.00	0.00	0.00
11,900.00	89.73	359.53	11,316.13	560.53	-469.61	608.24	0.00	0.00	0.00
12,000.00	89.73	359.53	11,316.59	660.53	-470.42	707.73	0.00	0.00	0.00
12,100.00	89.73	359.53	11,317.06	760.52	-471,24	807.22	0.00	0.00	0.00
12,200.00	89.73	359.53	11,317.53	860.52	-472.05	906.71	0.00	0.00	0.00
12,300.00	89.73	359.53	11,318.00	960.51	-4 72.87	1,006.20	0.00	0.00	0.00
12,400.00	89.73	359.53	11,318.46	1,060.51	-4 73.68	1,105.70	0.00	0.00	0.00
12,500.00	89.73	359.53	11,318.93	1,160.50	-474.50	1,205.19	0.00	0.00	0.00
12,600,00	89.73	359,53	11,319,40	1,260,50	-475,31	1,304.68	0.00	0.00	0.00
12,700.00	89.73	359.53	11,319,87	1,360.50	-4 76.13	1,404.17	0.00	0.00	0.00
12,800.00	89.73	359.53	11,320.33	1,460.49	-476.94	1,503.67	0.00	0.00	0.00
12,900.00	89.73	359.53	11,320.80	1,560.49	-4 77.76	1,603.16	0.00	0.00	0.00
13,000.00	89.73	359.53	11,321.27	1,660.48	-478.57	1,702.65	0.00	0.00	0.00
13,100.00	89.73	359.53	11,321.74	1,760.48	-479.39	1,802.14	0.00	0.00	0.00
13,200.00	89.73	359.53	11,322.20	1,860.47	-480.21	1,901.63	0.00	0.00	0.00
13,300.00	89.73	359.53	11,322.67	1,960.47	-481.02	2,001.13	0.00	0.00	0.00
13,400.00	89.73	359.53	11,323.14	2,060.47	-481.84	2,100.62	0.00	0.00	0.00
13,500.00	89.73	359.53	11,323.61	2,160.46	-482.65	2,200.11	0.00	0.00	0.00
13,600.00	89.73	359.53	11,324,07	2,260.46	-483.47	2,299.60	0.00	0.00	0.00
13,700.00	89.73	359.53	11,324.54	2,360.45	-484.28	2,399.10	0.00	0.00	0.00
13,800,00	89.73	359,53	11,325.01	2,460.45	-485.10	2,498.59	0.00	0.00	0.00
13,900.00	89.73	359.53	11,325.48	2,560.44	-485.91	2,598.08	0.00	0.00	0.00
14,000.00	89.73	359.53	11,325.94	2,660.44	-486.73	2,697.57	0.00	0.00	0.00
14,100,00	89.73	359.53	11,326,41	2,760.43	-487.54	2,797.06	0.00	0.00	0.00
14,200.00	89.73	359.53	11,326.88	2,860.43	-488.36	2,896.56	0.00	0.00	0.00
14,300.00	89.73	359.53	11,327.35	2,960.43	-489.17	2,996.05	0.00	0.00	0.00
14,400.00	89.73	359.53	11,327.81	3,060.42	-489.99	3,095.54	0.00	0.00	0.00
14,500.00	89.73	359.53	11,328.28	3,160.42	-490.80	3,195.03	0.00	0.00	0.00
			,	-,		-,	0.00	0,00	0.00

Planning Report

Database:

EDM 5000.1 Multi User Db

Devon Energy Company: Project:

Lea County, NM (NAD-83)

Site:

Gaucho Unit

Well: 59H

Wellbore: ОН Design: Plan #1 Local Co-ordinate Reference:

Survey Calculation Method:

TVD Reference: MD Reference:

North Reference:

Well 59H

3421.5' GE + 24' KB @ 3445.50usft 3421,5' GE + 24' KB @ 3445,50usft

Minimum Curvature

ΡI	an	ne	d S	ur	vev

Measured			Vertical			Vertical	Dogleg	Build	Turn
Depth (usft)	inclination (°)	Azimuth (°)	Depth (usft)	+N/-S (usft)	+E/-W (usft)	Section (usft)	Rate (°/100usft)	Rate (°/100usft)	Rate (°/100usft)
14,700.00	89.73	359.53	11,329.22	3,360.41	-492.43	3,394.02	0.00	0.00	0.00
14,800.00	89.73	359.53	11,329.68	3,460.40	-493.25	3,493.51	0.00	0.00	0.00
14,900.00	89.73	359.53	11,330,15	3,560.40	-494.06	3,593.00	0.00	0.00	0.00
15,000.00	89.73	359.53	11,330.62	3,660.39	-494.88	3,692.49	0.00	0.00	0.00
15,100.00	89.73	359.53	11,331.09	3,760.39	-495.69	3,791.99	0.00	0.00	0.00
15,200.00	89.73	359.53	11,331.55	3,860.39	-496.51	3,891.48	0.00	0.00	0.00
15,300.00	89.73	359.53	11,332.02	3,960.38	-497.32	3,990,97	0.00	0.00	0.00
15,400.00	89.73	359,53	11,332,49	4,060.38	-498,14	4,090.46	0.00	0.00	0.00
15,500.00	89.73	359,53	11,332.96	4,160.37	-498 , 9 5	4,189.95	0.00	0.00	0.00
15,600.00	89.73	359.53	11,333.42	4,260.37	-499.77	4,289.45	0.00	0.00	0.00
15,700.00	89.73	359.53	11,333.89	4,360.36	-500,58	4,388.94	0.00	0.00	0.00
15,800.00	89.73	359.53	11,334,36	4,460.36	-501.40	4,488.43	0.00	0.00	0.00
15,900,00	89.73	359,53	11,334.83	4,560.35	-502.22	4,587.92	0.00	0.00	0.00
15,937,40	89,73	359,53	11,335,00	4,597.75	-502,52	4,625.13	0.00	0.00	0.00

Design Townsto			-		·				
Design Targets								•	
Target Name - hit/miss target - Shape	Dip Angle (°)	Dip Dir. (°)	TVD (usft)	+N/-S (usft)	+E/-W (usft)	Northing (usft)	Easting (usft)	Latitude	Longitude
SHL (Gaucho 59H) - plan hits target cente - Point	0.00 er	0.00	0.00	0.00	0.00	494,414.30	802,490.56	32° 21' 22.9668 N	103° 29' 15.3501 W
PBHL (Gaucho \$9H) - plan hits target cento - Point	0.00 er	0.00	11,335.00	4,597.75	-502.52	499,012.05	801,988.04	32° 22' 8.4997 N	103° 29' 20,7854 W

Devon Energy

Lea County, NM (NAD-83) Gaucho Unit 59H

OH Plan #1

Anticollision Report

08 March, 2018

Anticollision Report

Company: Devon Energy Local Co-ordinate Reference: Well 59H

 Project:
 Lea County, NM (NAD-83)
 TVD Reference:
 3421.5' GE + 24' KB @ 3445.50usft

 Reference Site:
 Gaucho Unit
 MD Reference:
 3421.5' GE + 24' KB @ 3445.50usft

 Site Error:
 0.00 usft
 North Reference:
 Grid

 Reference Well:
 59H
 Survey Calculation Method:
 Minimum Curvature

 Well Error:
 0.00 usft
 Output errors are at
 2.00 sigma

 Reference Wellbore
 OH
 Database:
 EDM 5000.1 Multi User Db

Reference Design: Plan #1 Offset TVD Reference: Offset Datum

Reference Plan #1

Filter type: NO GLOBAL FILTER: Using user defined selection & filtering criteria

Interpolation Method: MD Interval 100.00usft Error Model: ISCWSA

 Depth Range:
 Unlimited
 Scan Method:
 Closest Approach 3D

 Results Limited by:
 Maximum center-center distance of 2,000.00 usft
 Error Surface:
 Elliptical Conic

Warning Levels Evaluated at: 2.00 Sigma Casing Method: Not applied

Survey Tool Program Date 3/8/2018 From To Survey (Wellbore) (usft) **Tool Name** (usft) Description 0,00 LEAM MWD+HDGM MWD+HDGM 10,857.60 Plan #1 (OH) 10,857.60 15,937.40 Plan #1 (OH) MWD+IFR1 OWSG MWD + IFR1

	Reference	Offset	Dista	nce		
Site Name Offset Well - Wellbore - Design	Measured Depth (usft)	Measured Depth (usft)	Between Centres (usft)	Between Ellipses (usft)	Separation Factor	Warning
Gaucho Unit			,		•	
152H - OH - Plan #1	9,785.06	9,894.52	513.20	464.28	10.492	CC, ES, SF
153H - OH - Plan #1	9,997.79	9,900.00	1,580.15	1,536.28	36.025	CC
153H - OH - Plan #1	10,000.00	9,900,00	1,580.15	1,536.28	36.023	ES
153H - OH - Plan #1	15,937.40	14,587.78	1,803.07	1,708.54	19.073	SF
20H - OH - OH						Out of range
20Y - OH - OH						Out of range
24H - OH - Plan #1	15,937.35	15,982.95	906.69	774.33	6.850	cc
24H - OH - Plan #1	15,937.40	15,982.95	906.69	774.33	6.850	ES, SF
36H - OH - Plan #1	2,916.63	2,916.73	29,98	17.15	2,336	CC
36H - OH - Plan #1	3,000.00	3,000,00	29,98	16.77	2.270	ES, SF
37H - OH - Plan #1						Out of range
89H - OH - Plan #1	2,413.41	2,422,31	1,977.49	1,966.90	186,726	CC
89H - OH - Plan #1	2,500.00	2,500.00	1,977.51	1,966.55	180.438	ES
89H - OH - Plan #1	2,900.00	2,744.56	1,994.39	1,982.09	162,088	SF
Gaucho Unit Offsets						
(2000)266 (2006) (2006) (2006)	431800370	AL DELICE D	\$22,000		water	166611.000.000.00
Gaucho Unit 2Y - OH - OH	12,647.40	11,306,87	1,828,63	1,799,19	62,103	CC, ES
Gaucho Unit 2Y - OH - OH	13,100.00	11,308,27	1,883.81	1,852,22	59.634	SF

Offset Des Survey Progr	-	Gaucho		2H - OH - P WD+IFR1	lan #1					•		• '	Offset Site Error: Offset Well Error:	0.00 us
Refer	ence	Offse	et	Semi Major	Axis				Dista	nce				
Measured Depth (usft)	Vertical Depth (usft)	Measured Depth (usft)	Vertical Depth (usft)	Reference (usft)	Offset (usft)	Highside Toolface (°)	Offset Wellbore +N/-S (usft)	+E/-W (usft)	Between Centres (usft)	Between Ellipses (usft)	Minimum Separation (usft)	Separation Factor	. Warning	
3,200,00	3,200,00	3,463.92	3,456,37	7.05	7.62	-87.48	86.89	-1,978.00	1,995.24	1,980.68	14.56	137.065		
3,300.00	3,300.00	3,686,86	3,676,23	7.28	8,13	-87.12	97.72	-1,943,06	1,979,78	1,964,68	15,11	131,066		
3,400,00	3,400,00	3,828.16	3,814.61	7.50	8.48	-87.03	99.35	-1,914.58	1,959.49	1,943.93	15.55	125.972		
3,500,00	3,500,00	3,925,98	3,910,31	7,73	8,74	-86,98	100,01	-1,894,30	1,938.82	1,922,83	15,99	121,273		
3,600,00	3,599,98	4,023,46	4,005.67	7.93	9.01	31.71	100.66	-1,874.08	1,916,69	1,900,29	16,40	116.857		
3,700.00	3,699.84	4,120,18	4,100.28	8.12	9.29	32,12	101.31	-1,854.03	1,891.69	1,874.89	16.80	112.603		
3,800,00	3,799.54	4,216,28	4,194,29	8.31	9.58	32,38	101.96	-1,834,11	1,864,67	1,847,47	17.20	108,417		
3,900.00	3,899.23	4,312,36	4,288.28	8.50	9.87	32.57	102,60	-1,814,19	1,837.59	1,819.99	17,60	104,409		

Anticollision Report

Company: Project: **Devon Energy**

Lea County, NM (NAD-83)

Gaucho Unit

Reference Site: Site Error: Reference Well:

0.00 usft

Well Error: 0.00 usft
Reference Wellbore OH

Reference Wellbore OH
Reference Design: Plan #1

Local Co-ordinate Reference:

TVD Reference: MD Reference: Well 59H

Grid

3421.5' GE + 24' KB @ 3445.50usft 3421.5' GE + 24' KB @ 3445.50usft

North Reference:

.....

Survey Calculation Method:

Output errors are at

Minimum Curvature 2.00 sigma

Database:

EDM 5000.1 Multi User Db

Offset TVD Reference:

Offset Datum

Offset De	-			2H - OH - F	lan #1					-			Offset Site Error:	0.00 us
urvey Prog	•	EAM MWD+HD			Aula				Dista	ance			Offset Well Error:	0.00 us
Refe	rence Vertical	Offs Measured	et Vertical	Semi Major Reference	Axis Offset	Highside	Offset Wellbor	re Centre	Between	Between	Minimum	Separation	Mannie -	
Depth (usft)	Depth (usft)	Depth (usft)	Depth (usft)	(usft)	(usft)	Toolface (°)	+N/-S (usft)	+E/-W (usft)	Centres (usft)	Ellipses (usft)	Separation (usft)	Factor	Warning	
4,000.00	3,998,93	4,408.43	4,382.26	8,70	10.17	32,77	103.25	-1,794,27	1,810.53	1,792.52	18,01	100,552		
4,100.00		4,504.51	4,476.25	8.90	10.48	32.97	103.89	-1,774.34	1,783.48	1,765.07	18.42	96.841		
4,200.00		4,600.59	4,570.24	9,10	10.79	33,18	104.54	-1,754,42	1,756.46	1,737.63	18.83	93.270		
4,300.00		4,696.66	4,664.22	9.31	11.11	33.40	105.19	-1,734.50	1,729.47	1,710.22	19.25	89.834		
4,400.00		4,792.74	4,758.21	9.51	11.43	33,62	105.83	-1,714.58	1,702.49	1,682.82	19.68	86.528		
4,500.00		4,888.81	4,852.20	9.72	11.76	33.85	106.48	-1,694.66	1,675.55	1,655.44	20.10	83.346		
.,			.,											
4,600.00		4,984.89	4,946.18	9.94	12.09	34.09	107.12	-1,674.74	1,648.62	1,628.09	20.54	80.283		
4,700.00		5,080.97	5,040,17	10,15	12.43	34.34	107.77	-1,654.82	1,621.73	1,600.76	20.97	77.334		
4,800.00		5,177.04	5,134.15	10.37	12.77	34.59	108.42	-1,634.90	1,594.86	1,573.46	21.41	74.493		
4,900.00		5,273.12	5,228.14	10.59	13.11	34.85	109,06	-1,614,98	1,568.03	1,546.18	21,85	71.757		
5,000.00	4,995.88	5,369.20	5,322.13	10.81	13.45	35.13	109.71	-1,595.06	1,541.23	1,518.93	22.30	69.121		
5,100.00	5,095.57	5,465.27	5,416.11	11.03	13.80	35.41	110.35	-1,575.14	1,514.46	1,491.71	22.75	66.580		
5,200.00		5,561.35	5,510.10	11.26	14.15	35,70	111.00	-1,555.22	1,487.72	1,464.52	23.20	64,130		
5,300.00		5,657.43	5,604.09	11.48	14.50	36.00	111.64	-1,535.30	1,461.03	1,437.37	23.65	61.766		
5,400.00		5,753.50	5,698.07	11.71	14.86	36.32	112,29	-1,515.38	1,434,37	1,410,26	24.11	59,486		
5,500.00		5,849.58	5,792.06	11.94	15.22	36.64	112.94	-1,495.46	1,407.75	1,383.18	24.57	57.286	1	
2,230.00	-, .04.00	-,-,-,-,-	J,, JE.00	11.04	· OILL			.,,,,,,,,,	.,	.,	23,			
5,600.00	5,594.04	5,945.65	5,886.05	12.17	15.57	36.98	113.58	-1,475.54	1,381.18	1,356.14	25.04	55.161		
5,700.00	5,693,74	6,041.73	5,980.03	12.40	15,94	37.33	114.23	-1,455.62	1,354.66	1,329,15	25.51	53.109		
5,800.00	5,793.43	6,137.81	6,074.02	12.63	16.30	37.70	114.87	-1,435.70	1,328.18	1,302.20	25.98	51.126		
5,900.00	5,893.13	6,233,88	6,168.00	12.87	16.66	38.07	115.52	-1,415,78	1,301.76	1,275.30	26,45	49.210		
6,000.00	5,992.82	6,329.96	6,261.99	13.10	17.03	38.47	116.17	-1,395.86	1,275.39	1,248.46	26.93	47,358		
6,100.00	6,092.52	6,426.04	6,355.98	13.34	17.39	38.88	116.81	-1,375.94	1,249.08	1,221.67	27.41	45.567		
6,200.00	6,192.21	6,522.11	6,449.96	13.57	17.76	39.31	117.46	-1,356.02	1,222.84	1,194.94	27.90	43.834		
6,300.00	6,291.91	6,618.19	6,543.95	13.81	18.13	39.76	118.10	-1,336.09	1,196.66	1,168.27	28.39	42.157		
6,400.00	6,391,60	6,714.27	6,637,94	14.05	18.50	40.23	118,75	-1,316.17	1,170.56	1,141.68	28.88	40.534		
6,500.00	6,491.30	6,810.34	6,731.92	14.29	18.87	40.72	119.40	-1,296.25	1,144.53	1,115.15	29.38	38.962		
6,600.00	6,590,99	6,906.42	6,825.91	14.53	19.24	41,23	120.04	-1,276.33	1,118.58	1,088.70	29.88	37.440		
6,700.00	6,690.69	7,002.49	6,919.89	14.77	19.62	41.76	120.69	-1,256,41	1,092.72	1,062.34	30,38	35,966		
6,800.00	6,790.38	7,098.57	7,013.88	15.01	19.99	42.32	121,33	-1,236.49	1,066.96	1,036.06	30.89	34.537		
6,900.00		7,194.65	7,107.87	15.25	20,36	42,91	121.98	-1,216.57	1,041.29	1,009.89	31.41	33.153		
7,000.00		7,290.72	7,201.85	15.49	20.74	43.53	122.63	-1,196.65	1,015.74	983.81	31.93	31.811		
7,100.00		7,386,80	7,295.84	15.73	21.12	44.18	123,27	-1,176,73	990.30	957.85	32.46	30.510		
7,200.00	7,189.16	7,482.88	7,389,83	15.98	21.49	44.86	123.92	-1,156.81	965.00	932.00	32.99	29.249		
7,300.00	7,288.85	7,578.95	7,483.81	16.22	21.87	45.58	124.56	-1,136.89	939.82	906.29	33.53	28.026		
7,400.00		7,675.03	7,577.80	16.47	22,25	46.34	125.21	-1,116,97	914.80	880.71	34,08	26.840		
7,500.00	7,488.24	7,771.11	7,671.78	16.71	22.63	47.14	125.85	-1,097.05	889.94	855.29	34,64	25.690		
7,600.00	7,587,94	7,867.18	7,765.77	16.96	23.01	47.98	126.50	-1,077.13	865.25	830.04	35.21	24.575		
7,700.00		7,963.26	7,859.76	17.20	23.39	48.88	127.15	-1,057.21	840.75	804.96	35.79	23.494		
7,800.00	7,787.33	8,059.33	7,859.76	17.45	23.77	49.82	127.13	-1,037.21	816.46	780.08	36.37	22,446		
7,900.00	7,887.02	8,155.41	8,047.73	17.43	24.15	50.82	128.44	-1,037.29	792.39	755.42	36.98	21.430		
8,000.00	7,986.72	8,251.49	8,141.72	17.94	24.13	51.89	129.08	-997.45	768.57	730.98	37.59	20.446		
5,550.00	1,500.12	U,4-U1.73	0,141.72	11.54	24.00	51.05	125.00	-551.75	700.57	. 55.56	31,35	20.770		
8,100.00	8,086,41	8,347.56	8,235,70	18.19	24.91	53.01	129.73	-977.53	745.03	706.81	38.22	19,494		
8,200.00		8,443.64	8,329.69	18.44	25.29	54.21	130.38	-957.61	721.78	682.92	38.86	18.572		
8,300.00	•	8,539.72	8,423.68	18.68	25.68	55.49	131.02	-937.69	698.86	659.33	39.53	17.681		
8,400.00		8,635.79	8,517.66	18.93	26,06	56.85	131.67	-917.77	676.30	636,09	40.21	16,820		
8,500.00		8,731.87	8,611.65	19.18	26.44	58.31	132.31	-897.84	654.14	613.22	40.91	15.989		
8,600.00	8,584.88	8,827.95	8,705,63	19.43	26.83	59.86	132.96	-877.92	632.41	590.78	41,64	15,188		
8,700.00	8,684.58	8,924.02	8,799.62	19.68	27.21	61.51	133.61	-858.00	611.18	568.79	42.39	14.418		
8,800.00	8,784.27	9,014.09	8,887.78	19.93	27.55	63.15	134,20	-839.55	590.70	547.53	43.17	13,683		
8,900.00	8,883.97	9,100.00	8,972.27	20.18	27.79	64.69	134.71	-824.05	572.67	528.75	43,93	13.037		
9,000.00	8,983.66	9,181.62	9,052.94	20.43	28.01	66.07	135.11	-811.68	557.40	512.74	44.66	12.482		
9,100.00	9,083,36	9,267.03	9,137.71	20.68	28,21	67.41	135.45	-801.19	544.83	499,49	45.34	12.017		

Anticollision Report

Company:

Project:

Lea County, NM (NAD-83)

Reference Site:

Gaucho Unit

Site Error: Reference Well: 0.00 usft 59H

Plan #1

Well Error: Reference Wellbore Reference Design:

0.00 usft ОН

Devon Energy

Local Co-ordinate Reference:

Well 59H

TVD Reference: MD Reference:

3421.5' GE + 24' KB @ 3445.50usft 3421.5' GE + 24' KB @ 3445.50usft

North Reference:

Survey Calculation Method:

Grid Minimum Curvature

Output errors are at

. 2.00 sigma

Database:

EDM 5000.1 Multi User Db

Offset TVD Reference: Offset Datum

Offset De				2H - OH - P	lan #1								Offset Site Error:	0,00 usft
Survey Prog	-	EAM MWD+HD							. , ,				Offset Well Error:	0.00 usft
	rence	Offs		Semi Major					Dist					
Measured Depth (usft)	Vertical Depth (usft)	Measured Depth (usft)	Vertical Depth (usft)	Reference (usft)	Offset (usft)	Highside Toolface (°)	Offset Wellbor +N/-S (usft)	re Centre +E/-W (usft)	Between Centres (usft)	Between Ellipses (usft)	Minimum Separation (usft)	Separation Factor	Warning	
		9,353,38	9.223.67	20,93	28,39	68.64	135,71	-793,17	534.88	488,90	45,97	11,634		
9,200.00 9,300.00		9,333,36	9,310,62	21.18	28,55	69,73	135,71	-787,70	527,44	480,89	46.56	11.329		
9,400.00		9,528,26	9,398,33	21.18	28.69	70,65	135,98	-784,86	522,44	475,35	47.08	11,096	•	
9,500,00		9,621,57	9,491,64	21.68	28,82	71.44	135,99	-784,45	519.56	471.97	47.58	10.919		
9,600.00		9,721,26	9,591,33	21.93	28.98	72,25	135,99	-784.45	517,12	469,02	48,10	10,751		
9,700.00		9,820.96	9,691.03	22.18	29.12	73.08	135,99	-784.45	514.78	466.18	48,60	10,591		
9,785.06	9,766.33	9,894.52	9,764.59	22.40	29.16	73.71	136.26	-784.45	513.20	464.28	48,92	10,492 CO	: FS SF	
9,800.00		9,900.00	9,770,06	22,44	29,16	73,77	136,45	-784,45	513,31	464,38	48,92	10,492	, = -,	
9,900.00		9,963.31	9,833,06	22,69	29.16	74.76	142,48	-784,49	518,37	469,32	49.05	10.568		
10,000,00	9,980,61	10,020,79	9,889,36	22.94	29,17	76,09	153,94	-784,56	531.46	482.49	48,97	10,853		
10,100.00	10,080,30	10,075,06	9,941.21	23,19	29,18	77,65	169,88	-784,65	552.71	504.04	48.67	11.355		
10,200.00	10,180,00	10,125,50	9,987,85	23,45	29,19	79.31	189.04	-784,77	582,10	533.94	48.16	12.087		
10,300,00		10,171.90	10,029,12	23,68	29,21	81,46	210,22	-784,89	619,43	572,00	47,43	13,061		
10,400.00		10,214.61	10,065.48	23.87	29.22	83,90	232.61	-785.03	664.42	617.93	46,49	14.291		
10,500,00	10,479,65	10,250,00	10,094,28	24.06	29.23	-32.63	253,17	-785.15	716.16	670.81	45,36	15,790	•	
10,600.00	10,579.65	10,300,00	10,132.68	24.25	29,25	-31,06	285,17	-785,34	773,74	729.00	44.74	17.294		
10,700.00	10,679,65	10,321.35	10,148,20	24,44	29.26	-30.39	299,83	-785,43	836,00	792.59	43.41	19,256		
10,800,00		10,350.00	10,168,14	24.63	29,28	-27.48	320,39	-785,55	901.99	859,57	42,42	21,263		
10,900.00		10,380.79	10,188.41	25.05	29.29	-23.54	343.57	-785.69	962.45	921.96	40.49	23.771		
11,000,00		10,400,00	10,200,41	25.07	29,30	-20.95	358,56	-785,78	1,014,42	975,55	38,87	26,101		
11,100.00	11,060.45	10,450.00	10,229.22	25.11	29.32	-18.88	399.41	-786.02	1,056,53	1,018.56	37.97	27.826		
11,200.00	11,138,33	10,479.16	10,244.34	25.17	29.33	-17.64	424.33	-786.17	1,088.73	1,052.15	36.58	29,766		
11,300,00		10,500,00	10,254,36	25.24	29.34	-16.89	442.61	-786,28	1,110.70	1,075,61	35.09	31,652		
11,400,00		10,550,00	10,275,65	25,31	29.37	-16.47	487.83	-786.55	1,121.45	1,087.13	34,32	32,679		
11,500.00	11,292,15	10,582,78	10,287.42	25,39	29,38	-16.47	518.42	-786.73	1,121.52	1,088,16	33,36	33,618		
11,600.00	11,311,61	10,617,40	10,297.94	25.46	29.39	-16,83	551.39	-786.93	1,110.70	1,078.05	32.65	34.023		
11,700.00	11,315.19	10,650,00	10,306.01	25,52	29,40	-17.28	582,98	-787.12	1,090,43	1,058,29	32,14	33.931		
11,800.00	11,315,66	10,700,00	10,314,86	25,59	29,41	-17.42	632,17	-787,41	1,073,16	1,041.14	32,02	33,519		
11,900.00	11,316.13	10,722.61	10,317.45	25.69	29.42	-17.46	654.63	-787.54	1,061,30	1,029.41	31.89	33,284		
12,000,00	11,316,59	10,758,75	10,319,74	25.82	29,42	-17,49	690,69	-787,76	1,055,63	1,023,49	32,15	32,838		
12,100.00	11,317.06	10,836.98	10,320.67	26.01	29.43	-17.49	768.91	-788.22	1,054.69	1,022,04	32,65	32.303		
12,200.00	11,317,53	10,936,98	10,321,69	26.26	29,45	-17,48	868,90	-788,82	1,054.09	1,020,86	33,24	31,714		
12,300,00	11,318,00	11,036,97	10,322,71	26,58	29,46	-17.48	968,89	-789.42	1,053,50	1,019,61	33,89	31.085		
12,400,00	11,318,46	11,136.97	10,323,74	26.96	29.48	-17.48	1,068.88	-790.01	1,052.90	1,018,29	34,61	30.423		
12,500,00	11,318,93	11,236,97	10,324,76	27,39	29,49	-17.48	1,168.87	-790,61	1,052,31	1,016,92	35,39	29,738		
12,600.00	11,319,40	11,336,97	10,325.78	27.85	29.51	-17.47	1,268.87	-791.21	1,051.72	1,015,50	36.22	29.037		
12,700.00	11,319.87	11,436.97	10,326,80	28,35	29,53	-17.47	1,368,86	-791.80	1,051,12	1,014.02	37,10	28,329		
12,800.00	11,320,33	11,536.96	10,327,82	28.87	29.56	-17.47	1,468,85	-792,40	1,050.53	1,012.49	38.04	27.619		
12,900.00	11,320,80	11,636.96	10,328,84	29,42	29.59	-17.47	1,568.84	-792.99	1,049.93	1,010,92	39,01	26.912		
13,000.00	11,321,27	11,736,96	10,329,86	29,99	29.62	-17.47	1,668,83	-793.59	1,049,34	1,009,31	40,03	26,212		
13,100.00	11,321.74	11,836.96	10,330.89	30.59	29.66	-17.46	1,768.82	-794.19	1,048.74	1,007.66	41.09	25,524		
13,200.00	11,322,20	11,936,96	10,331,91	31,20	29,71	-17.46	1,868,81	-794.78	1,048,15	1,005,97	42,18	24,850		
13,300,00	11,322,67	12,036,96	10,332,93	31,83	29,79	-17,46	1,968,80	-795,38	1,047,56	1,004.25	43,30	24.191		
13,400,00	11,323,14	12,136.95	10,333.95	32.48	29.93	-17.46	2,068.80	-795.98	1,046.96	1,002,50	44,46	23.550		
13,500,00	11,323,61	12,236,95	10,334,97	33,15	30,23	-17.45	2,168.79	-796,57	1,046.37	1,000,73	45,64	22.928		
13,600,00	11,324,07	12,336,95	10,335,99	33,83	30,70	-17,45	2,268,78	-797.17	1,045,77	998.93	46.84	22.325		1
13,700.00	11,324,54	12,436,95	10,337.02	34.52	31,29	-17,45	2,368,77	-797.76	1,045.18	997,11	48,07	21.741		
13,800.00		12,536.95	10,338.04	35.23	31.92	-17.45	2,468.76	-798.36	1,044.58	995.26	49.32	21.178		
13,900.00		12,636,94	10,339,06	35,95	32.59	-17,44	2,568,75	-798,96	1,043,99	993,39	50,60	20.634		
14,000.00		12,736.94	10,340.08	36.68	33.28	-17.44	2,668.74	-799,55	1,043.40	991,51	51,89	20,109		
14,100.00		12,836.94	10,341.10	37.42	33.98	-17.44	2,768.73	-800.15	1,042.80	989.61	53.19	19.604		
14 200 00	11 326 99	12 026 04	10 342 12	20 17	34 70	-17.44	2 000 72	_900.75	1 042 24	097 60	6.4 F.2	10 117		
14,200,00	11,326,88	12,936.94	10,342,12	38,17	34,70	-17.44	2,868,73	-800,75	1,042,21	987,69	54.52	19,117		

Anticollision Report

Company: Project:

Devon Energy

Lea County, NM (NAD-83)

Gaucho Unit

Reference Site: 0.00 usft Site Error: Reference Well: 59H

Well Error: 0.00 usft Reference Wellbore

ОН Reference Design: Plan #1 Local Co-ordinate Reference:

TVD Reference:

MD Reference:

Database:

North Reference:

Well 59H

3421.5' GE + 24' KB @ 3445.50usft 3421.5' GE + 24' KB @ 3445.50usft

Grid

Survey Calculation Method:

Output errors are at

Offset TVD Reference:

Minimum Curvature

2.00 sigma

EDM 5000.1 Multi User Db

Offset Datum

Offset De	•	Gaucho		2H - OH - F WD+IFR1	lan #1								Offset Site Error: Offset Well Error:	0.00 us
Refer	ence	Offs	et .	Semi Major	Axis				Dista	ınce				
Measured Depth (usft)	Vertical Depth (usft)	Measured Depth (usft)	Vertical Depth (usft)	Reference (usft)	Offset (usft)	Highside Toolface (°)	Offset Wellbor +N/-S (usft)	re Centre +E/-W (usft)	Between Centres (usft)	Between Ellipses (usft)	Minimum Separation (usft)	Separation Factor	Warning	
14,300.00	11,327.35	13,036,94	10,343,15	38,94	35.44	-17.44	2,968.72	-801,34	1,041.61	985.76	55.85	18,649		
14,400.00	11,327.81	13,136.94	10,344.17	39.71	36.18	-17.43	3,068.71	-801.94	1,041.02	983.81	57.21	18,198		
14,500.00	11,328.28	13,236,93	10,345.19	40.49	36.94	-17.43	3,168,70	-802.53	1,040.42	981,86	58.57	17.764		
14,600.00	11,328.75	13,336.93	10,346.21	41.28	37.71	-17.43	3,268.69	-803.13	1,039.83	979.89	59.95	17.346		
14,700.00	11,329,22	13,436.93	10,347,23	42.07	38.48	-17.43	3,368.68	-803.73	1,039.24	977.90	61.33	16.944		
14,800.00	11,329.68	13,536.93	10,348.25	42.88	39.27	-17.42	3,468.67	-804.32	1,038.64	975.91	62.73	16.557		
14,900.00	11,330.15	13,636.93	10,349.27	43.69	40.06	-17.42	3,568.66	-804.92	1,038.05	973.91	64.14	16.185		
15,000.00	11,330.62	13,736.93	10,350.30	44.50	40.86	-17,42	3,668.65	-805,52	1,037.45	971.90	65,55	15.826		
15,100.00	11,331.09	13,836.92	10,351.32	45.32	41.67	-17.42	3,768.65	-806.11	1,036.86	969.88	66.98	15.481		
15,200.00	11,331.55	13,936.92	10,352,34	46.15	42.48	-17.41	3,868.64	-806.71	1,036.27	967.86	68,41	15,148		
15,300.00	11,332.02	14,036.92	10,353.36	46.99	43.30	-17.41	3,968.63	-807.30	1,035.67	965.82	69.85	14.827		
15,400.00	11,332.49	14,136.92	10,354.38	47.82	44.13	-17.41	4,068.62	-807.90	1,035.08	963.78	71.30	14.518		
15,500.00	11,332.96	14,236.92	10,355.40	48.67	44,96	-17.41	4,168.61	-808.50	1,034.48	961.73	72.75	14.220		
15,600.00	11,333.42	14,336.91	10,356.43	49.52	45.80	-17.40	4,268.60	-809.09	1,033.89	959.68	74.21	13.932		
15,700.00	11,333.89	14,436.91	10,357.45	50.37	46,65	-17.40	4,368.59	-809.69	1,033.29	957.62	75.68	13,654		
15,800.00	11,334.36	14,536.91	10,358.47	51.22	47.49	-17.40	4,468.58	-810.29	1,032.70	955.55	77.15	13.386		
15,900.00	11,334.83	14,636.91	10,359.49	52.09	48.35	-17.40	4,568.58	-810.88	1,032.11	953.48	78.62	13.127		
15,937.40	11,335.00	14,674.31	10,359.87	52,41	48.67	-17.40	4,605.97	-811.11	1,031.88	952.71	79.18	13,033		

Anticollision Report

Company:

Devon Energy

Project:

Lea County, NM (NAD-83)

Reference Site: Site Error: Reference Well: Gaucho Unit 0.00 usft 59H

Well Error: Reference Wellbore

Reference Design:

0.00 usft ОН

Plan #1

Local Co-ordinate Reference:

TVD Reference: MD Reference:

Well 59H

3421.5' GE + 24' KB @ 3445.50usft 3421.5' GE + 24' KB @ 3445.50usft

North Reference: Grid

Survey Calculation Method:

Minimum Curvature

Output errors are at

2.00 sigma

Database:

EDM 5000,1 Multi User Db

Offset TVD Reference:

Offset Datum

urvey Prog		EAM MWD+HD											Offset Well Error:	0.00 u
Refer		Offse		Semi Major					Dista					
leasured Depth (usft)	Vertical Depth (usft)	Measured Depth (usft)	Vertical Depth (usft)	Reference (usft)	Offset (usft)	Highside Toofface (°)	Offset Wellbon	+E/-W	Between Centres (usft)	Between Ellipses (usft)	Minimum Separation (usft)	Separation Factor	Warning	
							(usft)	(usft)						
3,700.00	3,699,84	3,771,99	3,769,77 3,868,68	8,12 8.31	8.36	30,00 30,28	49.16	-2,000.18 -1,007.06	1,995,63	1,979,19	16.45 16.86	121.334		
3,800,00	3,799,54 3,899,23	3,871,09 3,970,18	3,868,68	8.31 8.50	8.59 8.82	30,28 30,55	54.45 59.74	-1,997.06 -1,993.93	1,985,97 1,976,26	1,969.11 1,958,99	17,28	117.784 114,389		
4,000.00	3,998.93	4,069.26	4,066.47	8.70	9,06	30,83	65.04	-1,993.93	1,966,60	1,948.91	17.20	111,135		
4,000.00	4,098,62	4,168,35	4,165.37	8.90	9.29	31,10	70,33	-1,987,69	1,956.98	1,938.87	18.12	108,017		
4,200,00	4,198.32	4,267,44	4,264,27	9.10	9.52	31.38	75,62	-1,984.57	1,947.41	1,928.87	18.54	105.026		
1,200,00	1,100,00	,,20,,,,	1,20 7,21	••			,5,5=	1,00 1101	,,,,,,,,,	,,,,,,,,,,,,,,,,,,,,,,,,,,,,,,,,,,,,,,,				
4,300.00	4,298.01	4,366.53	4,363.17	9.31	9.75	31,66	80.91	-1,981.45	1,937,89	1,918.92	18.97	102.158		
4,400.00	4,397,71	4,443,80	4,440,34	9.51	9,90	31,86	84.28	-1,979.46	1,928,93	1,909,61	19,32	99,833		
4,500.00	4,497.40	4,519.99	4,516.50	9.72	10.04	32.00	85.85	-1,978.53	1,921.21	1,901.55	19,66	97.725		
4,600.00	4,597,10	4,610,39	4,606.90	9,94	10.21	32,12	85,99	-1,978,45	1,914,49	1,894.46	20.04	95.556		
4,700.00	4,696.79	4,710.08	4,706.59	10,15	10.43	32.24	85,99	-1,978.45	1,907,88	1,887.42	20,46	93.248		
4,800.00	4,796.49	4,809.78	4,806.29	10.37	10,65	32,37	85,99	-1,978,45	1,901.27	1,880.38	20.89	91.026		
4,900.00	4,896,18	4,909,47	4,905,98	10,59	10.87	32,50	85,99	-1,978,45	1,894,68	1,873,36	21,32	88,886		
5,000.00	4,995.88	5,009.16	5,005.68	10.81	11.09	32.62	85.99	-1,978.45	1,888.09	1,866.34	21.75	86,825		
5,100,00	5,095,57	5,108,86	5,105,37	11.03	11,31	32,75	85,99	-1,978,45	1,881.51	1,859,33	22.18	84,838		
5,200.00	5,195.27	5,208.55	5,205.07	11.26	11.53	32.88	85.99	-1,978.45	1,874.94	1,852.33	22.61	82.923		
5,300.00	5,294,96	5,308,25	5,304.76	11,48	11.75	33.01	85,99	-1,978.45	1,868,38	1,845.34	23.05	81.074		
5,400,00	5,394,65	5,407,94	5,404,45	11,71	11,97	33,14	85.99	-1,978.45	1,861.83	1,838,35	23,48	79,290		
5,500.00	5,494,35	5,507,64	5,504,15	11,94	12,19	33.27	85,99	-1,978.45	1,855.29	1,831.38	23.92	77,568		
5,600.00	5,594.04	5,607,33	5,603,84	12,17	12.41	33,40	85,99	-1,978,45	1,848,77	1,824.41	24,36	75,904		
5,700,00	5,693,74	5,707.03	5,703.54	12.40	12.63	33.54	85.99	-1,978.45	1,842.25	1,817.45	24.80	74.296		
5,800.00	5,793.43	5,806.72	5,803.23	12.63	12.86	33.67	85.99	-1,978.45	1,835.74	1,810.50	25.24	72.741		
5,900.00	5,893,13	5,906,42	5,902,93	12,87	13.08	33,81	85,99	-1,978.45	1,829,24	1,803,56	25,68	71,237		
6,000.00	5,992.82	6,006,11	6,002,62	13,10	13.30	33,94	85.99	-1,978.45	1,822.75	1,796.63	26.12	69,781		
6,100,00	6,092,52	6,105,81	6,102,32	13,34	13,52	34,08	85,99	-1,978.45	1,816.27	1,789.70	26,56	68,372		
6,200,00	6,192,21	6,205.50	6,202.01	13.57	13.74	34.22	85.99	-1,978.45	1,809.80	1,782.79	27.01	67.007		
6,300.00	6,291.91	6,305,20	6,301.71	13.81	13.96	34,36	85.99	-1,978,45	1,803,34	1,775.89	27.45	65,685	·	
6,400.00	6,391,60	6,404.89	6,401,40	14.05	14.19	34,50	85,99	-1,978.45	1,796,90	1,769.00	27,90	64,403		
6,500.00	6,491.30	6,504.58	6,501.10	14.29	14.41	34.64	85.99	-1,978.45	1,790.46	1,762.11	28,35	63,161		
6,600,00	6,590,99	6,604,28	6,600,79	14.53	14.63	34.78	85,99	-1,978.45	1,784,03	1,755.24	28.80	61,955		
6,700.00	6,690.69	6,703.97	6,700.49	14.77	14.85	34.93	85.99	-1,978.45	1,777.62	1,748,38	29,24	60.785		
6,800,00	6,790,38	6,803,67	6,800,18	15,01	15,07	35,07	85,99	-1,978,45	1,771,22	1,741,52	29.69	59,650		
6,900,00	6,890,07	6,903,36	6,899,87	15,25	15,30	35,22	85,99	-1,978,45	1,764.83	1,734.68	30.14	58.547		
7,000.00	6,989.77	7,003.06	6,999.57	15.49	15.52	35.36	85,99	-1,978,45	1,758,45	1,727,85	30.59	57.476		
7,100,00	7,089.46	7,102,75	7,099,26	15,73	15.74	35,51	85,99	-1,978,45	1,752.08	1,721,03	31,05	56,435		
7,200.00	7,189.16	7,202.45	7,198.96	15,98	15,96	35,66	85,99	-1,978,45	1,745.72	1,714.22	31.50	55.423		
7,300.00	7,288,85	7,302,14	7,298,65	16,22	16,19	35,81	85,99	-1,978,45	1,739,38	1,707,43	31,95	54,439		
7,400.00	7,388.55	7,302.14	7,398.35	16,47	16.41	35,96	85,99	-1,978,45	1,733,04	1,700.64	32.40	53.482		
7,500.00	7,488.24	7,501.53	7,498.04	16,71	16.63	36,11	85,99	-1,978,45	1,726.72	1,693.86	32.86	52.551		
7,600.00	7,587,94	7,601.23	7,597.74	16,96	16.85	36.27	85.99	-1,978.45	1,720.41	1,687.10	33,31	51,645		
7,700,00	7,687,63	7,700,92	7,697,43	17.20	17.08	36.42	85.99	-1,978.45	1,714.12	1,680,35	33.77	50.762		
7,800,00	7,787,33	7,800,62	7,797,13	17.45	17,30	36,58	85,99	-1,978.45	1,707.83	1,673.61	34.22	49,903		
7,900.00	7,887.02	7,900.31	7,896.82	17.69	17.52	36.73	85.99	-1,978.45	1,701.56	1,666,88	34.68	49.066		
8,000,00	7,986,72	8,000,00	7,996,52	17,94	17.74	36,89	85,99	-1,978.45	1,695.30	1,660,17	35,14	48,250		
8,100,00	8,086,41	8,099,70	8,096.21	18.19	17.97	37.05	85.99	-1,978.45	1,689,06	1,653,46	35,59	47,454		
8,200,00	8,186,11	8,199,39	8,195,91	18,44	18,19	37.21	85.99	-1,978,45	1,682,83	1,646.77	36.05	46,679		
8,300,00	8,285,80	8,299,09	8,295,60	18.68	18,41	37.37	85.99	-1,978,45	1,676,61	1,640,10	36,51	45,923		
8,400.00	8,385.49	8,398.78	8,395.29	18.93	18.63	37.53	85,99	-1,978.45	1,670,40	1,633.43	36.97	45,185		
8,500,00	8,485.19	8,498,48	8,494,99	19.18	18,86	37.70	85,99	-1,978,45	1,664,21	1,626,78	37,43	44,465		
8,600,00	8,584,88	8,598,17	8,594,68	19,43	19,08	37.86	85,99	-1,978,45	1,658,03	1,620.14	37.89	43.763		
8,700.00	8,684,58	8,697.87	8,694.38	19.68	19.30	38.03	85.99	-1,978.45	1,651.86	1,613,52	38,35	43.077		

Anticollision Report

Company:

Project:

Devon Energy

Lea County, NM (NAD-83)

Gaucho Unit

Reference Site: Site Error: Reference Well:

0.00 usft 59H

Well Error: Reference Wellbore Reference Design:

ОН

0.00 usft Plan #1

Local Co-ordinate Reference:

TVD Reference: MD Reference:

Well 59H

Grid

3421.5' GE + 24' KB @ 3445.50usft 3421.5' GE + 24' KB @ 3445.50usft

North Reference:

Survey Calculation Method:

Minimum Curvature

Output errors are at

2.00 sigma

Database:

EDM 5000.1 Multi User Db

Offset TVD Reference: Offset Datum

Offset De	_			3H - OH - P	lan #1								Offset Site Error:	0.00 usft
Survey Prog		3H+GWM MA3			Avie				Dista	ince			Offset Well Error:	0.00 usft
Refer	ence Vertical	Offs Measured	et Vertical	Semi Major Reference	AXIS Offset	Highside	Offset Wellbore	Centre	Between	nce Between	Minimum	Separation	Warning	
Depth (usft)	Depth (usft)	Depth (usft)	Depth (usft)	(usft)	(usft)	Toolface (°)	+N/-S (usft)	+E/-W (usft)	Centres (usft)	Ellipses (usft)	Separation (usft)	Factor	vearrung	
8,900.00	8,883,97	8,897.26	8,893,77	20,18	19.75	38.36	85.99	-1,978.45	1,639,58	1,600.31	39.27	41,753		
9,000.00	8,983.66	8,996.95	8,993.46	20.43	19.97	38.53	85.99	-1,978.45	1,633.45	1,593.72	39.73	41.114		
9,100.00	9,083.36	9,096.65	9,093.16	20.68	20.20	38.70	85.99	-1,978.45	1,627.34	1,587.15	40.19	40.489		
9,200.00	9,183.05	9,196.34	9,192.85	20.93	20.42	38.88	85.99	-1,978.45	1,621.25	1,580.60	40.65	39.879		
9,300.00	9,282.75	9,296.04	9,292.55	21.18	20,64	39.05	85.99	-1,978.45	1,615,17	1,574.06	41.12	39,282		
9,400.00	9,382.44	9,395.73	9,392.24	21.43	20.86	39.22	85.99	-1,978.45	1,609.11	1,567.53	41.58	38.699		
9,500.00	9,482.14	9,495.42	9,491.94	21.68	21.09	39.40	85.99	-1,978.45	1,603.06	1,561.02	42.04	38.128		
9,600,00	9,581.83	9,595.12	9,591,63	21,93	21.31	39.58	85.99	-1,978.45	1,597.03	1,554.52	42,51	37.570		
9,700.00	9,681.53	9,694.81	9,691.33	22.18	21.53	39.76	85.99	-1,978.45	1,591.01	1,548.04	42.97	37.024		
9,800.00	9,781.22	9,778,58	9,775.08	22.44	21.69	39.93	86.68	-1,978,45	1,585.23	1,541.85	43.37	36.549		
9,900.00	9,880.91	9,850.00	9,846.01	22.69	21.73	40.34	94.60	-1,978.50	1,581.46	1,537.82	43.64	36.236		
9,997.79	9,978.41	9,900.00	9,894.82	22.93	21.73	40.81	105.37	-1,978.57	1,580.15	1,536.28	43.86	36.025 CC		
10,000.00	9,980.61	9,900.00	9,894.82	22,94	21.73	40.81	105.37	-1,978.57	1,580.15	1,536.28	43.87	36.023 ES		
10,100.00	10,080.30	9,950.00	9,942.51	23.19	21.74	41.43	120.36	-1,978.66	1,581.72	1,537.66	44.06	35.898		
10,200.00	10,180.00	10,000.00	9,988.71	23.45	21.76	42.19	139,44	-1,978.77	1,586.44	1,542,21	44.23	35.868		
10,300.00	10,279.74	10,050.00	10,033.06	23.68	21.78	43.16	162.48	-1,978.91	1,595,11	1,550.76	44.35	35.964		
10,400.00	10,379.66	10,100.00	10,075.25	23.87	21.80	44.34	189.29	-1,979.07	1,609.87	1,565.47	44.41	36.251		
10,500.00	10,479.65	10,150.00	10,114.93	24.06	21,83	-72.79	219.68	-1,979,25	1,630.91	1,586,48	44.44	36.702		
10,600.00	10,579.65	10,175.96	10,134.45	24.25	21.84	-72.20	236.79	-1,979.35	1,656.30	1,611.97	44.33	37.364		
10,700.00	10,679.65	10,200,00	10,151,81	24.44	21.85	-71.64	253,41	-1,979.45	1,685,85	1,641.69	44.16	38.173		
10,800.00	10,779.63	10,250.00	10,185.62	24.63	21.88	-68.69	290.23	-1,979.67	1,719.12	1,675.02	44.09	38.989		
10,900.00	10,878.33	10,267.43	10,196.63	25.05	21.90	-65.21	303.74	-1,979.75	1,751.28	1,707.62	43.67	40.105		
11,000.00	10,972,90	10,300.00	10,216.08	25.07	21.92	-61.93	329,86	-1,979,91	1,780,39	1,737,13	43,26	41.158		
11,100.00	11,060.45	10,332.25	10,233.85	25.11	21.94	-59.26	356.76	-1,980.07	1,805.25	1,762.38	42.87	42.114		
11,200,00	11,138,33	10,366,14	10,250.87	25.17	21.96	-57.21	386.07	-1,980.24	1,825.00	1,782.47	42.53	42.910		
11,300.00	11,204.17	10,400.00	10,266.10	25.24	21.99	-55.81	416.30	-1,980.42	1,839.00	1,796.73	42.27	43.503		
11,400.00	11,255.97	10,450.00	10,285.28	25.31	22,04	-55.00	462.46	-1,980,70	1,846.94	1,804.75	42.19	43.775		
11,500.00	11,292.15	10,470.53	10,291,97	25,39	22,07	-54.90	481.87	-1,980.82	1,848.10	1,805.99	42.11	43.888		
11,600.00	11,311.61	10,500.00	10,300.35	25.46	22.11	-55.38	510.12	-1,980.98	1,842.95	1,800.74	42.21	43.661		
11,700.00	11,315.19	10,550.00	10,311,22	25.52	22.20	-56.13	558.91	-1,981.28	1,832.25	1,789.74	42.52	43.095		
11,800.00	11,315.66	10,575.68	10,315.13	25.59	22.25	-56.23	584.28	-1,981.43	1,823.22	1,780.41	42.81	42.588		
11,900,00	11,316,13	10,600.00	10,317.79	25.69	22.30	-56.29	608.46	-1,981.57	1,817.88	1,774.73	43,15	42.129		
12,000.00	11,316.59	10,650.41	10,320.03	25.82	22.41	-56,34	658,80	-1,981,87	1,815,83	1,772.25	43,58	41.664		
12,100.00	11,317.06	10,750.41	10,320.76	26.01	22.66	-56.34	758.79	-1,982.47	1,815.51	1,771.36	44.15	41.122		
12,200,00	11,317,53	10,850.41	10,321.48	26.26	22.95	-56.35	858.79	-1,983.07	1,815.18	1,770.40	44.78	40.535		
12,300.00	11,318.00	10,950.41	10,322.21	26.58	23.27	-56.35	958.78	-1,983.67	1,814.86	1,769.38	45.48	39.907		
12,400.00	11,318.46	11,050.41	10,322.93	26.96	23.63	-56,35	1,058.78	-1,984.26	1,814.54	1,768.30	46.24	39.244		
12,500.00	11,318.93	11,150.40	10,323.66	27.39	24.03	-56.36	1,158.77	-1,984.86	1,814.21	1,767.15	47.06	38.554		
12,600.00	11,319.40	11,250.40	10,324.38	27.85	24.45	-56.36	1,258.77	-1,985.46	1,813.89	1,765.96	47.93	37.843		
12,700.00	11,319.87	11,350.40	10,325.11	28.35	24.91	-56.36	1,358.76	-1,986.06	1,813.56	1,764.70	48.86	37.116		
12,800.00	11,320.33	11,450.40	10,325.84	28.87	25.39	-56.37	1,458.76	-1,986.65	1,813.24	1,763.40	49.84	36.380		
12,900.00	11,320,80	11,550.40	10,326.56	29.42	25.91	-56.37	1,558.75	-1,987.25	1,812.92	1,762,05	50.87	35.640		
13,000.00	11,321.27	11,650.40	10,327.29	29.99	26.44	-56.37	1,658.75	-1,987.85	1,812.59	1,760.65	51.94	34.898		
13,100.00	11,321.74	11,750.40	10,328.01	30.59	27.01	-56.37	1,758.74	-1,988.45	1,812.27	1,759.21	53.05	34.159		
13,200.00	11,322.20	11,850.40	10,328.74	31,20	27.59	-56.38	1,858.74	-1,989.04	1,811.94	1,757.74	54,21	33,427		
13,300.00	11,322.67	11,950.40	10,329.46	31.83	28.19	-56.38	1,958.73	-1,989.64	1,811.62	1,756.22	55.40	32.703		
13,400.00	11,323,14	12,050,40	10,330.19	32.48	28.82	-56,38	2,058.73	-1,990.24	1,811.29	1,754.67	56.62	31.990		
13,500.00	11,323.61	12,150.40	10,330.91	33.15	29.46	-56.39	2,158.72	-1,990.84	1,810.97	1,753.09	57.88	31.290		
13,600.00	11,324.07	12,250,40	10,331,64	33,83	30,13	-56,39	2,258,72	-1,991.43	1,810.65	1,751.48	59.16	30.604		
13,700.00	11,324,54	12,350,40	10,332.37	34.52	30,80	-56.39	2,358.71	-1,992.03	1,810.32	1,749,84	60,48	29,933		
13,800.00	11,325.01	12,450.40	10,333.09	35.23	31.50	-56.40	2,458.71	-1,992.63	1,810.00	1,748.18	61.82	29.278		
13,900.00	11,325.48	12,550.40	10,333.82	35.95	32.20	-56.40	2,558.70	-1,993.23	1,809.67	1,746.49	63.19	28.640		

Anticollision Report

Company:

Devon Energy

Project:

Lea County, NM (NAD-83)

Reference Site: Site Error:

Gaucho Unit 0.00 usft

Reference Well: 59H 0.00 usft Well Error: Reference Wellbore

Reference Design:

ОН Plan #1

TVD Reference:

Local Co-ordinate Reference:

Well 59H

3421.5' GE + 24' KB @ 3445,50usft 3421.5' GE + 24' KB @ 3445.50usft

MD Reference:

North Reference:

Minimum Curvature

Survey Calculation Method:

2.00 sigma

Output errors are at Database:

EDM 5000.1 Multi User Db

Offset TVD Reference:

Offset Datum

Offset De: Survey Progi	_	Gaucho	-	3H - OH - P	lan #1	-		**					Offset Site Error:	0.00 us
urvey Progr Refer		Offs		Semi Major	Axis				Dista	ince			Offset Well Error:	0,00 us
Measured Depth (usft)	Vertical Depth (usft)	Measured Depth (usft)	Vertical Depth (usft)	Reference (usft)	Offset (usft)	Highside Toolface (°)	Offset Wellbor	+E/-W	Between Centres (usft)	Between Ellipses (usft)	Minimum Separation (usft)	Separation Factor	Warning	
							(usft)	(usft)						
14,000,00	11,325,94	12,650,40	10,334,54	36.68	32,92	-56.40	2,658,70	-1,993.82	1,809,35	1,744,77	64.58	28.019		
14,100,00	11,326.41	12,750.40	10,335.27	37.42	33,66	-56.40	2,758.69	-1,994.42	1,809.03	1,743,04	65.99	27,414		
14,200.00	11,326.88	12,850,39	10,335.99	38.17	34,40	-56,41	2,858.69	-1,995.02	1,808,70	1,741.28	67,42	26,827		
14,300.00	11,327.35	12,950.39	10,336.72	38.94	35.16	-56.41	2,958,68	-1,995.62	1,808,38	1,739.51	68.87	26,258		
14,400,00	11,327.81	13,050,39	10,337.44	39,71	35.92	-56,41	3,058,68	-1,996,21	1,808,05	1,737,72	70.34	25,705		
14,500,00	11,328.28	13,150.39	10,338,17	40.49	36.70	-56.42	3,158.67	-1,996.81	1,807.73	1,735.91	71.82	25.169		
14,600,00	11,328,75	13,250.39	10,338,89	41,28	37.48	-56.42	3,258.67	-1,997.41	1,807.41	1,734.08	73.33	24.649		
14,700,00	11,329,22	13,350,39	10,339,62	42.07	38,27	-56.42	3,358.66	-1,998,01	1,807,08	1,732,24	74.84	24,145		
14,800.00	11,329,68	13,450.39	10,340,35	42.88	39.07	-56,43	3,458.66	-1,998.60	1,806,76	1,730.39	76.37	23,658		
14,900,00	11,330,15	13,550.39	10,341,07	43.69	39,88	-56.43	3,558.65	-1,999,20	1,806,43	1,728,52	77.91	23,185		
15,000.00	11,330.62	13,650,39	10,341.80	44,50	40.70	-56,43	3,658,65	-1,999.80	1,806,11	1,726.64	79.47	22,727		
15,100,00	11,331.09	13,750,39	10,342.52	45.32	41.52	-56.43	3,758,64	-2.000,40	1,805,79	1.724.75	81,04	22,284		
15,200,00	11,331,55	13,850,39	10,343,25	46.15	42,35	-56.44	3,858,64	-2.000.99	1,805,46	1,722,85	82.61	21,854		
15.300.00	11,332,02	13,950.39	10,343,97	46,99	43,18	-56.44	3,958,63	-2,001.59	1,805,14	1,720.94	84,20	21,438		
15,400,00	11,332,49	14,050,39	10,344.70	47,82	44.02	-56,44	4,058,63	-2,002,19	1,804,81	1,719,01	85,80	21,035		
15,500.00	11,332,96	14,150,39	10,345.42	48.67	44.86	-56,45	4,158,62	-2,002.79	1,804.49	1,717.08	87.41	20.644		
15,600.00	11,333.42	14,250,39	10,346.15	49.52	45.71	-56,45	4,258.62	-2,003,39	1,804.17	1,715.14	89,02	20.266		
15,700,00	11,333,89	14,350,39	10,346,88	50.37	46.57	-56.45	4,358,61	-2,003.98	1,803,84	1,713,19	90,65	19,899		
15,800.00	11,334,36	14,450.39	10,347.60	51.22	47.42	-56.46	4,458,61	-2,004.58	1,803,52	1,711.24	92,28	19,544		
15,900.00	11,334,83	14,550,39	10,348,33	52,09	48,29	-56.46	4,558,60	-2,005,18	1,803,19	1,709.28	93,92	19,199		
15,937,40	11,335.00	14,587.78	10,348,60	52.41	48,61	-56.46	4,596.00	-2,005,40	1,803.07	1,708.54	94,53	19.073 SF		

Anticollision Report

Company: Devon Energy

Project: Lea County, NM (NAD-83)

Reference Site: Gaucho Unit Site Error: 0.00 usft Reference Well: 59H

Well Error: 0.00 usft
Reference Wellbore OH

Reference Wellbore OH
Reference Design: Plan #1

Local Co-ordinate Reference:

 TVD Reference:
 3421.5' GE + 24' KB @ 3445.50usft

 MD Reference:
 3421.5' GE + 24' KB @ 3445.50usft

North Reference: Grid

Survey Calculation Method:

Output errors are at

Offset TVD Reference:

Database:

Minimum Curvature

2.00 sigma

EDM 5000.1 Multi User Db

Offset Datum

Well 59H

Offset De	sign	Gaucho	Unit - 24	H - OH - PI	an #1			•					Offset Site Error:	0.00 usft
Survey Prog	-	EAM MWD+HD)GM			•	-						Offset Well Error:	0.00 usft
Refer		Offs		Semi Major					Dist					
Measured Depth (usft)	Vertical Depth (usft)	Measured Depth (usft)	Vertical Depth (usft)	Reference (usft)	Offset (usft)	Highside Toolface (°)	Offset Wellbor +N/-S (usft)	e Centre +E/-W (usft)	Between Centres (usft)	Between Ellipses (usft)	Minimum Separation (usft)	Separation Factor	Warning	
0.00	0.00	12.50	12.50	0.00	0.01	-90.41	-14,01	-1,947.44	1,947.49					
100.00	100.00	112.50	112.50	0.09	0.11	-90.41	-14.01	-1,947.44	1,947.49	1,947.29	0.20	9,790.410		
200,00	200.00	212.50	212.50	0.31	0.34	-90.41	-14.01	-1,947.44	1,947,49	1,946,84	0.65	3,003.300		
300.00	300.00	312.50	312.50	0.53	0.56	-90.41	-14.01	-1,947.44	1,947.49	1,946.39	1.10	1,773.699		
400,00	400.00	412.50	412.50	0.76	0.79	-90.41	-14.01	-1,947.44	1,947.49	1,945.94	1.55	1,258,464		
500.00	500.00	512.50	512.50	0.98	1.01	-90.41	-14.01	-1,947.44	1,947.49	1,945.49	2.00	975.185		
600,00	600.00	612.50	612.50	1.21	1.24	-90.41	-14.01	-1,947.44	1,947.49	1,945.04	2.45	796.006		
700.00	700.00	712.50	712.50	1.43	1,46	-90.41	-14.01	-1,947.44	1,947.49	1,944.59	2.90	672.450		
800.00	800.00	812.50	812.50	1.66	1.69	-90.41	-14.01	-1,947.44	1,947.49	1,944.14	3.35	582.098		
900.00	900.00	912.50	912.50	1.88	1.91	-90.41	-14.01	-1,947,44	1,947.49	1,943.70	3.80	513.149		
1,000.00	1,000.00	1,012.50	1,012.50	2,11	2.14	-90.41	-14.01	-1,947.44	1,947.49	1,943.25	4.24	458.804		
1,100.00	1,100.00	1,112.50	1,112.50	2.33	2.36	-90.41	-14.01	-1.947.44	1,947.49	1,942.80	4.69	414.868		
1,200.00	1,200.00	1,212.50	1,212.50	2,56	2.59	-90.41	-14.01	-1,947.44	1,947.49	1,942.35	5.14	378.611		
1,300.00	1,300.00	1,312.50	1,312.50	2.78	2.81	-90.41	-14.01	-1,947.44	1,947.49	1,941.90	5.59	348.183		
1,400.00	1,400.00	1,412.50	1,412.50	3.01	3.04	-90.41	-14,01	-1,947.44	1,947.49	1,941.45	6.04	322.281		
1,500.00	1,500.00	1,512.50	1,512.50	3,23	3.26	-90.41	-14.01	-1,947.44	1,947.49	1,941.00	6.49	299,966		
1,600.00	1,600.00	1,612.50	1,612.50	3.46	3.48	-90.41	-14.01	-1,947.44	1,947.49	1,940.55	6.94	280.541		
1,700.00	1,700.00	1,712.50	1,712,50	3,68	3,71	-90.41	-14.01	-1,947.44	1,947.49	1,940.10	7.39	263,479		
1,800.00	1,800.00	1,812.50	1,812.50	3.91	3.93	-90.41	-14.01	-1,947.44	1,947.49	1,939.65	7.84	248.374		
1,900,00	1,900.00	1,912.50	1,912.50	4.13	4.16	-90.41	-14.01	-1,947,44	1,947.49	1,939.20	8.29	234,906		
2,000,00	2,000.00	2,012.50	2,012.50	4,36	4.38	-90.41	-14.01	-1,947.44	1,947.49	1,938.75	8.74	222.824		
2,100.00	2,100.00	2.112.50	2,112.50	4.58	4.61	-90.41	-14.01	-1,947.44	1,947.49	1,938.30	9.19	211.924		
2,200.00	2,200.00	2,212.50	2,212.50	4.81	4.83	-90.41	-14.01	-1,947,44	1,947.49	1,937,85	9,64	202.041		
2,300.00	2,300.00	2,312.50	2,312.50	5.03	5.06	-90.41	-14.01	-1,947,44	1,947.49	1,937.40	10.09	193.038		
2,400,00	2,400.00	2,412.50	2,412.50	5,26	5.28	-90.41	-14.01	-1,947.44	1,947.49	1,936,95	10,54	184,804		
2,500.00	2,500.00	2,512.50	2,512.50	5.48	5.51	-90.41	-14.01	-1,947.44	1,947.49	1,936.50	10.99	177.243		
2,600.00	2,600.00	2,612,50	2,612.50	5.70	5.73	-90.41	-14.01	-1,947.44	1,947.49	1,936.05	11.44	170.277		
2,700,00	2,700.00	2,712.50	2,712.50	5,93	5.96	-90.41	-14.01	-1,947.44	1,947.49	1,935,60	11,89	163.837		
2,800.00	2,800.00	2,812.50	2,812.50	6.15	6.18	-90.41	-14.01	-1,947.44	1,947.49	1,935.15	12.34	157.867		
2,900,00	2,900.00	2,912,50	2,912.50	6.38	6.41	-90.41	-14.01	-1,947.44	1,947.49	1,934,70	12.79	152.316		
3,000.00	3,000.00	3,012.50	3,012.50	6.60	6.63	-90.41	-14.01	-1,947.44	1,947.49	1,934.26	13.24	147.143		
3,100.00	3,100.00	3,112,50	3,112.50	6.83	6.86	-90.41	-14.01	-1,947.44	1,947.49	1,933.81	13,68	142,310		
3,200,00	3,200.00	3,212,50	3,212.50	7,05	7.08	-90.41	-14.01	-1,947.44	1,947.49	1,933.36	14.13	137.784		
3,300.00	3,300.00	3,312.50	3,312.50	7.28	7.31	-90.41	-14.01	-1,947.44	1,947.49	1,932.91	14.58	133.537		
3,400.00	3,400.00	3,412,50	3,412.50	7.50	7.53	-90.41	-14.01	-1,947,44	1,947.49	1,932.46	15.03	129.544		
3,500.00	3,500.00	3,512.50	3,512.50	7.73	7.76	-90.41	-14.01	-1,947.44	1,947.49	1,932.01	15.48	125.782		
3,600,00	3,599,98	3,612,48	3,612.48	7,93	7.98	27.99	-14.01	-1,947.44	1,945.95	1,930.04	15.91	122,304		
3,700.00	3,699.84	3,712.34	3,712.34	8.12	8.20	28.11	-14.01	-1,947.44	1,941.33	1,925.01	16.32	118.965		
3,800.00	3,799.54	3,812.04	3,812.04	8.31	8.43	28.23	-14.01	-1,947.44	1,934.53	1,917.80	16.73	115.646		
3,900.00	3,899.23	3,911.73	3,911.73	8.50	8.65	28.34	-14.01	-1,947.44	1,927.65	1,910.51	17.14	112.469		
4,000.00	3,998.93	4,028.06	4,028.06	8.70	8.91	28.47	-14.07	-1,947.32	1,920.73	1,903.14	17.58	109.233		
4,100,00	4,098,62	4,271.02	4,270.62	8,90	9.38	28.56	-20.00	-1,936.12	1,909.25	1,891.08	18,18	105,046		
4,200.00	4,198.32	4,387.03	4,386.00	9.10	9.60	28.52	-25.61	-1,925.52	1,893.24	1,874.66	18.57	101.948		
4,300.00	4,298.01	4,485.72	4,484.15	9.31	9.80	28.49	-30.44	-1,916.39	1,877.16	1,858.21	18.95	99.047		
4,400.00	4,397,71	4,584,41	4,582.30	9,51	10.00	28.45	-35.27	-1,907.25	1,861.09	1,841.75	19.34	96,235		
4,500.00	4,497,40	4,683,11	4,680.45	9.72	10.20	28.42	-40.10	-1,898.12	1,845.02	1,825.29	19.73	93.515		
4,600.00	4,597.10	4,781.80	4,778.61	9,94	10,41	28.38	-44.93	-1,888,99	1,828.95	1,808.82	20.12	90.881		
4,700.00	4,696.79	4,880,49	4,876.76	10,15	10.62	28.34	-49.76	-1,879.86	1,812.88	1,792.35	20.52	88.333		
4,800.00	4,796,49	4,979.19	4,974.91	10.37	10.83	28.30	-54.59	-1,870,73	1,796.81	1,775.88	20.93	85,867		
4,900.00	4,896,18	5,077.88	5,073.06	10,59	11.05	28.26	-59.42	-1,861.60	1,780.74	1,759.41	21.33	83.481		
5,000.00	4,995.88	5,176.57	5,171.21	10.81	11.27	28.22	-64.25	-1,852.47	1,764.67	1,742.93	21.74	81.171		
5,100.00	5,095,57	5,275,26	5,269.36	11.03	11,49	28.18	-69.08	-1,843,34	1,748,60	1,726.45	22.15	78.936		
	7,700,01	5,2,5,2,5	5,250.00	11,00	.1,75		-00.00	.,545,54	.,. 40,00	.,,20,40	22,10	. 5.555		

Anticollision Report

Company: **Devon Energy**

Project: Lea County, NM (NAD-83)

Reference Site:

Gaucho Unit

0.00 usft Site Error: Reference Well: 59H

Well Error: Reference Wellbore Plan #1

Reference Design:

0,00 usft ОН

Local Co-ordinate Reference:

TVD Reference: MD Reference:

Well 59H

3421.5' GE + 24' KB @ 3445.50usft 3421.5' GE + 24' KB @ 3445.50usft

Grid North Reference:

Survey Calculation Method:

Minimum Curvature 2.00 sigma

Output errors are at

EDM 5000.1 Multi User Db Database:

Offset Datum Offset TVD Reference:

Offset De	sign	Gaucho	Unit - 24	H - OH - Pla	an #1								Offset Site Error:	0,00 usft	1
Survey Progr		EAM MWD+HD									-		Offset Well Error:	0.00 usft	
Refer		Offse		Semi Major		Highelds	Office Marine	n Cambr-	Dist		Minimum	Onnertic-			
Measured Depth (usft)	Vertical Depth (usft)	Measured Depth (usft)	Vertical Depth (usft)	Reference (usft)	Offset (usft)	Highside Toolface (°)	Offset Wellbor +N/-S (usft)	+E/-W (usft)	Between Centres (usft)	Between Ellipses (usft)	Minimum Separation (usft)	Separation Factor	Warning		
5,200,00	5,195,27	5,373,96	5,367,51	11,26	11,72	28,14	-73.91	-1,834,21	1,732,54	1,709.97	22,57	76,773			
5,300.00	5,294.96	5,472.65	5,465.66	11.48	11.95	28.09	-78.74	-1,825.08	1,716.47	1,693.49	22.98	74.679			
5,400.00	5,394,65	5,571,34	5,563,81	11,71	12.17	28,05	-83.57	-1,815,95	1,700.41	1,677.00	23,40	72,652			1
5,500.00	5,494,35	5,670,04	5,661.96	11,94	12,41	28,01	-88.40	-1,806,81	1,684.34	1,660,52	23,83	70.689			
5,600,00	5,594.04	5,768,73	5,760,11	12,17	12,64	27.96	-93,23	-1,797,68	1,668,28	1,644.03	24,25	68,788			
5,700.00	5,693.74	5,867.42	5,858.27	12.40	12.87	27.92	-98.06	-1,788.55	1,652.22	1,627.54	24.68	66.947			
5,800,00	5,793,43 5,893,13	5,966.12 6,064.81	5,956.42	12.63	13.11 13.35	27.87	-102.89 -107.72	-1,779,42 -1,770,29	1,636,16 1,620,10	1,611.05	25.11	65.162 63.433			
5,900.00 6,000.00	5,992.82	6,163,50	6,054,57 6,152,72	12,87 13,10	13,59	27.82 27.77	-112.55	-1,770,29	1,604,04	1,594.56 1,578.07	25.54 25.97	61,756			
6,100.00	6,092.52	6,262,19	6,250,87	13,10	13,83	27.72	-117.38	-1,752.03	1,587.99	1,561.58	26.41	60,131			
6,200.00	6,192.21	6,360.89	6,349.02	13.57	14.08	27.67	-122.21	-1,742.90	1,571.93	1,545.09	26.85	58,554			
6,300,00	6,291,91	6,459,58	6,447.17	13,81	14,32	27.62	-127.04	-1,733.77	1,555.88	1,528.59	27.28	57,025			
6,400,00	6,391,60	6,558,27		13.81	14.57	27.62 27.57			1,539.82		27.72	57.025 55.540			
6,500.00	6,491,30	6,656,97	6,545,32 6,643,47	14.03	14.81	27.51	-131,87 -136,70	-1,724.64 -1,715,51	1,523.77	1,512.10 1,495.61	28.17	54,100			
6,600,00	6,590,99	6,755,66	6,741,62	14.53	15,06	27.46	-141.53	-1,715,31	1,507.72	1,479,11	28.61	52,701			١
6,700.00	6,690.69	6,854.35	6,839,77	14.77	15.31	27.40	-146,36	-1,697,24	1,491.67	1,462.62	29.05	51.342			
6,800.00	6,790.38	6,953.05	6,937.93	15.01	15.56	27.34	-151,19	-1,688.11	1,475.62	1,446.12	29.50	50.022			
6,900.00	6,890,07	7,051,74	7,036,08	15,25	15,81	27,29	-156,02	-1,678,98	1,459,58	1,429,63	29,95	48.739			
7,000,00	6,989.77	7,150.43	7,134.23	15.49	16.06	27.22	-160.85	-1,669.85	1,443.53	1,413.14	30,40	47,492			
7,100,00	7,089,46	7,249,12	7,232,38	15,73	16,32	27,16	-165,68	-1,660,72	1,427,49	1,396.65	30.84	46.280			
7,200.00	7,189.16	7,347.82	7,330.53	15.98	16.57	27.10	-170.51	-1,651.59	1,411.45	1,380,15	31,30	45.101			
7,300,00	7,288,85	7,446.51	7,428,68	16.22	16.83	27.04	-175.34	-1,642,46	1,395.41	1,363.66	31.75	43,954			
7,400.00	7,388,55	7,545,20	7,526.83	16.47	17.08	26.97	-180.17	-1,633,33	1,379.37	1,347,17	32.20	42,838			
7,500,00	7,488.24	7,643,90	7,624,98	16,71	17,34	26,90	-185.01	-1,624.20	1,363,34	1,330,68	32.65	41.751			
7,600,00	7,587.94	7,742,59	7,723.13	16,96	17,60	26,83	-189.84	-1,615,07	1,347.30	1,314,19	33,11	40,693			
7,700.00	7,687.63	7,841.28	7,821.28	17.20	17.85	26.76	-194.67	-1,605.94	1,331.27	1,297.70	33,56	39,663			
7,800.00	7,787,33	7,939.98	7,919.43	17.45	18,11	26,69	-199,50	-1,596,80	1,315,24	1,281,22	34.02	38,659			
7,900,00	7,887.02	8,038,67	8,017,59	17.69	18,37	26,62	-204,33	-1,587,67	1,299,21	1,264.73	34.48	37,681			
8,000,00	7,986.72	8,137.36	8,115,74	17,94	18.63	26,54	-209,16	-1,578,54	1,283,18	1,248.25	34.94	36.728			i
8,100,00	8,086,41	8,236.05	8,213,89	18,19	18,89	26.46	-213,99	-1,569,41	1,267,16	1,231.76	35,40	35,798			
8,200.00	8,186.11	8,334.75	8,312.04	18.44	19.15	26.38	-218.82	-1,560.28	1,251.14	1,215.28	35.86	34.892			
8,300.00	8,285,80	8,433,44	8,410,19	18.68	19,41	26,30	-223,65	-1,551,15	1,235,12	1,198,80	36,32	34.008			ļ
8,400.00	8,385.49	8,532.13	8,508,34	18.93	19.68	26.22	-228,48	-1,542.02	1,219.10	1,182.32	36,78	33,146			,
8,500.00	8,485.19	8,630.83	8,606.49	19.18	19.94	26.13	-233.31	-1,532.89	1,203.09	1,165.85	37.24	32.304			
8,600,00	8,584.88	8,729,52	8,704.64	19,43	20,20	26,04	-238,14	-1,523,76	1,187,08	1,149.37	37.71	31,483			
8,700.00	8,684.58	8,828.21	8,802.79	19.68	20.46	25.95	-242.97	-1,514.63	1,171.07	1,132.90	38.17	30.681			
8,800,00	8,784.27	8,926,91	8,900.94	19.93	20.73	25.86	-247.80	-1,505,50	1,155.07	1,116,43	38,63	29,897			
8,900,00	8,883.97	9,025,60	8,999,09	20.18	20.99	25.76	-252,63 -257,46	-1,496.36 -1,497.33	1,139.06	1,099.96	39.10 39.57	29,132			
9,000.00	8,983,66 9,083,36	9,124,29 9,222,98	9,097,25 9,195,40	20.43	21.26	25.66 25.66	-257.46 -262.29	-1,487.23 -1,478,10	1,123.06 1,107.07	1,083.50 1,067.04	39,57 40,03	28.385 27.654			
9,100.00	9,183.05	9,321.68	9,195.40	20.68 20.93	21.52 21.79	25.56 25.45	-262.29 -267.12	-1,478.10 -1,468.97	1,091.08	1,050.58	40.50	26.940			
9,300.00	9,282,75	9,420.37	9,391,70	21.18	22.05	25.35	-271.95	-1,459,84	1,075.09	1,034,12	40,97	26,242			
9,400.00	9,382.44	9,519.06	9,489,85	21.43	22.32	25.23	-276.78	-1,450,71	1,059,10	1,017.67	41.44	25,560			
9,500.00	9,482.14	9,617.76	9,588.00	21.68	22.59	25.12	-281.61	-1,441.58	1,043.12	1,001.22	41.91	24.892			1
9,600.00	9,581,83	9,716.45	9,686,15	21.93	22,85	25.00	-286,44	-1,432,45	1,027.15	984,77	42,38	24,239			
9,700.00	9,681.53	9,815,14	9,784,30	22.18	23,12	24,88	-291,27	-1,423.32	1,011,18	968.33	42.85	23.600			
9,800,00	9,781,22	9,913.84	9,882,45	22.44	23,39	24.75	-296,10	-1,414,19	995,21	951,89	43.32	22.975			
9,900.00	9,880.91	10,012,53	9,980.60	22.69	23.65	24.62	-300.93	-1,405.06	979.25	935.46	43,79	22,363	•		
10,000,00	9,980,61	10,111,22	10,078,75	22,94	23,92	24,49	-305.76	-1,395,92	963,29	919.03	44,26	21,764			
10,100,00	10,080,30	10,200,00	10,167.09	23,19	24,15	24,38	-309.90	-1,388,10	947.76	903.04	44.72	21,191			
10,200.00	10,180.00	10,274.26	10,241.14	23.45	24.30	24.35	-312.48	-1,383.22	934.31	889,16	45,15	20.693			
10,300,00	10,279,74	10,352,25	10,319.04	23,68	24.45	24.32	-314,23	-1,379.92	923,75	878,20	45.55	20,281			ل



Anticollision Report

Company: **Devon Energy**

Project: Lea County, NM (NAD-83)

Reference Site: Gaucho Unit 0.00 usft Site Error: 59H Reference Well: Well Error:

Reference Design:

0.00 usft Reference Wellbore ОН

Plan #1

Local Co-ordinate Reference:

Well 59H TVD Reference:

' 3421.5' GE + 24' KB @ 3445.50usft 3421.5' GE + 24' KB @ 3445.50usft MD Reference:

North Reference: Grid

Survey Calculation Method: Minimum Curvature

Output errors are at 2.00 sigma

EDM 5000.1 Multi User Db Database:

Offset TVD Reference: Offset Datum

Offset De Survey Prog	_	Gaucho : EAM MWD+HI		H - OH - Pl	an#1		•		-			•	Offset Site Error: Offset Well Error:	0.00 us 0.00 us
Refer		Offs		Semi Major	Axis				Dista	ance			ansar Hell Clini:	U.UV U3
Measured Depth	Vertical Depth	Measured Depth	Vertical Depth	Reference	Offset	Highside Toolface	Offset Wellbor		Between Centres	Between Ellipses	Minimum Separation	Separation Factor	Warning	
(usft)	(usft)	(usft)	(usft)	(usft)	(usft)	(°)	+N/-S (usft)	+E/-W (usft)	(usft)	(usft)	(usft)	, actor		
10,400.00	10,379.66	10,430.71	10,397.48	23,87	24.60	24.30	-314,98	-1,378.50	918.44	872.54	45.90	20.012		
10,496.39	10,476.04	10,521.77	10,488.54	24.05	24.77	24.32	-315.01	-1,378.44	917.37	871.11	46.26	19.831		
10,500.00	10,479.65	10,525,38	10,492.15	24.06	24.77	-94.06	-315.01	-1,378,44	917.75	871.47	46.27	19.833		
10,600.00	10,579.65	10,625.38	10,592.15	24.25	24.96	-94.06	-315.01	-1,378.44	917.75	871.07	46.67	19.663		
10,700.00	10,679.65	10,725,38	10,692.15	24,44	25,15	-94.06	-315,01	-1,378.44	917,75	870.67	47.07	19.496		
10,800.00	10,779.63	10,833.67	10,800.15	24.63	25.35	-93.32	-308.95	-1,378.48	917.48	870.01	47.46	19.330		
10,900.00	10,878.33	10.943.02	10,906.18	25.05	25.49	-92.77	-282.89	-1,378.63	916.95	869.23	47.72	19,214		
11,000.00	10,972.90	11,050.26	11,003,51	25.07	25.59	-92.14	-238.26	-1,378,90	916.42	868,60	47.82	19.166		
11,100.00	11,060.45	11,155.23	11,089.11	25.11	25.63	-91.44	-177.76	-1,379.26	915.94	868.03	47.91	19.118		
11,200.00	11,138.33	11,257,90	11,160.82	25.17	25,65	-90.71	-104.47	-1,379.69	915.55	867.52	48.04	19,060		
11,300.00	11,204.17	11,358.34	11,217.22	25.24	25.64	-89.96	-21.52	-1,380.19	915.30	867.07	48.22	18.980		
			4					4 000 70	0.5.40		40.40	40.070		
11,400.00	11,255.97	11,456.66	11,257.60	25.31	25.63	-89.23	68.00	-1,380.72	915.18	866.69	48.49	18.873		
11,435.29	11,270,58	11,490.88	11,267.97	25.34	25.62	-88.97	100.60	-1,380.92	915.17	866.56	48.61	18.826		
11,500.00	11,292.15	11,553.05	11,281.77	25.39	25.63	-88.52	161.18	-1,381.28	915.20	866.35	48.85	18.736		
11,600,00	11,311.61	11,647.70	11,289.99	25.46	25.73	-87.86	255,37	-1,381,84	915.33	866.04	49.29	18.570		
11,700.00	11,315.19	11,747.47	11,290.11	25.52	26.03	-87.65	355.14	-1,382.43	915.24	865.35	49.89	18.346		
11,800.00	11,315.66	11,847.47	11,290.23	25.59	26.50	-87.62	455.13	-1,383.03	915.04	864.42	50.62	18.077		
11,900.00	11,316.13	11,947,47	11,290.34	25,69	27.09	-87.60	555,13	-1,383,62	914.83	863,36	51,47	17.773		
12,000.00	11,316.59	12,047.47	11,290.46	25.82	27.77	-87.58	655.13	-1,384.22	914.63	862.18	52.45	17.438		
12,100.00	11,317.06	12,147,47	11,290.57	26,01	28.52	-87.56	755,13	-1,384.81	914.42	860.88	53.54	17.079		
12,200.00	11,317.53	12,247.47	11,290.69	26.26	29.35	-87.53	855.12	-1,385.41	914.22	859.48	54.74	16.702		
12,300.00	11,318.00	12,347,46	11,290.80	26.58	30.25	-87.51	955.12	-1,386.01	914.02	857.98	56.03	16.313		
12,400.00	11,318.46	12,447.46	11,290.92	26.96	31.20	-87.49	1,055.12	-1,386.60	913.81	856,40	57.41	15,916		
12,500.00	11,318.93	12,547.46	11,291.03	27.39	32.20	-87.47	1,155.12	-1,387.20	913.61	854.72	58.88	15.516		
12,600.00	11,319.40	12,647,46	11,291.15	27,85	33.26	-87.44	1,255.11	-1,387,79	913.40	852,98	60,43	15.116		
12,700.00	11,319.87	12,747.46	11,291.27	28.35	34.36	-87.42	1,355.11	-1,388.39	913.20	851.16	62.04	14.718		
12,800.00	11,320.33	12,847.46	11,291.38	28.87	35.50	-87.40	1,455.11	-1,388.98	913.00	849.27	63.73	14.327		
12,900.00	11,320.80	12,947.46	11,291,50	29.42	36,68	-87.37	1,555.10	-1,389,58	912.79	847.33	65.47	13.943		
13,000.00	11,321.27	13,047.46	11,291.61	29.99	37.89	-87.35	1,655.10	-1,390.18	912.59	845.33	67.26	13.567		
13,100.00	11,321.74	13,147.46	11,291.73	30.59	39.13	-87,33	1,755.10	-1,390,77	912.39	843.27	69.11	13,201		
13,200.00	11,322.20	13,247.46	11,291.84	31.20	40.40	-87.31	1,855.10	-1,391.37	912.18	841.18	71.01	12.846		
13,300.00	11,322,67	13,347.46	11,291.96	31,83	41.70	-87.28	1,955.09	-1,391.96	911.98	839.04	72.94	12,502		
13,400,00	11,323.14	13,447.46	11,292.07	32.48	43.02	-87.26	2,055.09	-1,392.56	911.78	836,86	74.92	12.170		
13,500.00	11,323.61	13,547.45	11,292.19	33.15	44.35	-87.24	2,155.09	-1,393.15	911.58	834.64	76.93	11.849		
13,600.00	11,324.07	13,647,45	11,292.30	33,83	45.71	-87.22	2,255.09	-1,393.75	911.37	832.39	78.98	11,539		
13,700.00	11,324.54	13,747.45	11,292.42	34.52	47.09	-87.19	2,355.08	-1,394.34	911.17	830.11	81.06	11.241		
13,800,00	11,325,01	13,847.45	11,292,53	35.23	48.48	-87.17	2,455.08	-1,394.94	910.97	827.80	83,17	10.953		
13,900.00	11,325.48	13,947.45	11,292.65	35.95	49.89	-87.15	2,555.08	-1,395.54	910.77	825.47	85.30	10.677		
14,000.00	11,325.94	14,047.45	11,292.77	36.68	51.31	-87.12	2,655.07	-1,396.13	910.57	823.11	87.46	10.411		
14,100.00	11,326.41	14,147,45	11,292.88	37.42	52.75	-87.10	2,755.07	-1,396.73	910.37	820.72	89.64	10.156		
14,200.00	11,326.88	14,247.45	11,293.00	38.17	54.19	-87.08	2,855.07	-1,397.32	910.16	818.32	91.84	9.910		
14,300.00	11.327.35	14,347.45	11.293.11	38,94	55.65	-87.06	2,955,07	-1,397.92	909.96	815,90	94.07	9.674		
14,400.00	11,327.81	14,447.45		39.71	57.11	-87.03	3,055.06	-1,398.51	909.76	813.45	96.31	9.446		
14,500.00	11,328.28	14,547.45	11,293.34	40.49	58.59	-87.01	3,155.06	-1,399.11	909.56	810.99	98.57	9.228		
14,600,00	11,328.75	14,647.45	11,293.46	41.28	60.07	-86.99	3,255.06	-1,399.71	909.36	808.52	100.84	9.018		
14,700.00	11,329.22	14,747.44	11,293.57	42.07	61.56	-86.96	3,355.06	-1,400.30	909.16	806.03	103.13	8.816		
14,800.00	11,329.68	14,847,44	11,293.69	42.88	63.06	-86.94	3,455.05	-1,400.90	908.96	803,52	105.43	8.621		
14,900.00	11,330.15	14,947.44	11,293.80	43.69	64.57	-86.92	3,555.05	-1,401.49	908.76	801.01	107.75	8.434		
15,000.00	11,330.62	15,047.44	11,293.92	44,50	66.08	-86.90	3,655,05	-1,402.09	908.56	798,48	110.08	8.253		
15,100.00	11,331.09	15,147.44	11,294.04	45.32	67.59	-86.87	3,755.04	-1,402.68	908.36	795,94	112.42	8.080		
15,200.00	11,331.55	15,247.44	11,294.15	46.15	69.12	-86.85	3,855.04	-1,403,28	908.16	793.38	114.77	7.913		
15,300.00	11,332.02	15,347.44	11 204 27	46.99	70.65	-86.83	3,955.04	-1,403.87	907.96	790.82	117 44	7 764		
2,000.00	11,002.02	10,047,44	11,234,27	40.55	, 0,63	-00,03	5,500.04	-1,703,07	96,106	190.02	117.14	7.751		

Anticollision Report

Company: Devon Energy

Project: Lea County, NM (NAD-83)

Reference Site: Gaucho Unit Site Error: 0.00 usft Reference Well: 59H

Well Error: 0.00 usft
Reference Wellbore OH

Reference Design: Plan #1

Local Co-ordinate Reference:

 TVD Reference:
 3421.5' GE + 24' KB @ 3445.50usft

 MD Reference:
 3421.5' GE + 24' KB @ 3445.50usft

Well 59H

North Reference: Grid

Survey Calculation Method: Minimum Curvature

Output errors are at 2.00 sigma

Database: EDM 5000.1 Multi User Db

Offset TVD Reference: Offset Datum

Offset Des	_	Gaucho		H - OH - Pla	an #1				,				Offset Site Error:	0,00 ust
Refere	ence	Offse	et	Semi Major	Axis				Dista	ince				
Measured Depth (usft)	Vertical Depth (usft)	Measured Depth (usft)	Vertical Depth (usft)	Reference (usft)	Offset (usft)	Highside Toolface (°)	Offset Wellbor +N/-S (usft)	e Centre +E/-W (usft)	Between Centres (usft)	Between Ellipses (usft)	Minimum Separation (usft)	Separation Factor	Warning	
15,400,00	11,332,49	15,447,44	11,294.38	47.82	72.18	-86.80	4,055.04	-1,404,47	907,76	788,25	119,51	7,596		
15,500.00	11,332.96	15,547,44	11,294,50	48,67	73.72	-86.78	4,155,03	-1,405.07	907.56	785.67	121.89	7,446		
15,600,00	11,333.42	15,647,44	11,294,61	49,52	75,26	-86,76	4,255.03	-1,405,66	907.36	783.08	124,28	7,301		
15,700.00	11,333,89	15,747,44	11,294.73	50.37	76.80	-86.73	4,355.03	-1,406.26	907.16	780.48	126.68	7.161		
15,800,00	11,334.36	15,847,43	11,294.84	51,22	78,35	-86.71	4,455.03	-1,406.85	906.96	777.88	129.08	7.026		
15,900.00	11,334.83	15,947.43	11,294.96	52.09	79.91	-86,69	4,555.02	-1,407.45	906,76	775.27	131.50	6.896		
15,937.35	11,335.00	15,982.95	11,295.00	52,41	80.46	-86.68	4,590.54	-1,407.66	906.69	774.33	132.36	6.850 CC		
15,937,40	11,335,00	15,982,95	11,295,00	52,41	80,46	-86,68	4,590,54	-1,407,66	906,69	774,33	132,36	6.850 ES.	SF	

Anticollision Report

Company:

Devon Energy

Local Co-ordinate Reference:

Well 59H

Project:

Lea County, NM (NAD-83)

TVD Reference:

3421.5' GE + 24' KB @ 3445.50usft

Reference Site:

Gaucho Unit

MD Reference: North Reference: 3421.5' GE + 24' KB @ 3445.50usft Grid

Site Error: Reference Well: 0.00 usft 59H

Survey Calculation Method:

Minimum Curvature

Well Error: Reference Wellbore . 0.00 usft

Output errors are at

2.00 sigma

Reference Design:

ОН Plan #1

Database:

EDM 5000.1 Multi User Db

Offset TVD Reference:

Offset Datum

Offset De	_			SH - OH - PI	an #1		~						Offset Site Error:	0.00 usft
Survey Prog		EAM MWD+HD					_				•		Offset Well Error:	0.00 usft
Refer		Offs		Semi Major					Dista					
Measured Depth (usft)	Vertical Depth (usft)	Measured Depth (usft)	Vertical Depth (usft)	Reference (usft)	Offset (usft)	Highside Toolface (°)	Offset Wellbon +N/-S (usft)	e Centre +E/-W (usft)	Between Centres (usft)	Between Ellipses (usft)	Minimum Separation (usft)	Separation Factor	Warning	
0.00 100.00	0.00 100.00	0.10 100.10	0.10 100.10	0.00 0.09	0.00 0.09	89.62 89.62	0.20 0.20	29.98 29.98	29.98 29.98	29.81	0.17	175,277		
200.00	200.00	200.10	200.10	0.03	0.03	89.62	0.20	29.98	29.98	29.36	0.17	48.311		
300.00	300.00	300.10	300.10	0.53	0.54	89.62	0.20	29.98	29.98	28.91	1.07	28.016		
400,00	400.00	400,10	400.10	0.76	0.76	89.62	0.20	29,98	29.98	28.46	1.52	19.729		
500.00	500.00	500.10	500.10	0.98	0.98	89.62	0.20	29.98	29.98	28.01	1.97	15.225		
600.00	600.00	600.10	600.10	1.21	1.21	89.62	0.20	29.98	29.98	27.56	2.42	12.395		
700,00	700,00	700.10	700,10	1.43	1.43	89.62	0,20	29,98	29,98	27.11	2.87	10.453		
800.00	800.00	800.10	800.10	1.66	1.66	89.62	0.20	29.98	29.98	26.66	3.32	9.036		
900.00	900,00	900.10	900.10	1.88	1.88	89.62	0.20	29.98	29.98	26.21	3.77	7.958		
1,000.00	1,000.00	1,000.10	1,000.10	2.11	2.11	89.62	0.20	29.98	29.98	25.76	4.22	7.110		
1,100.00	1,100.00	1,100.10	1,100.10	2.33	2.33	89.62	0.20	29.98	29.98	25.31	4.67	6.425		
1,200.00	1,200.00	1,200.10	1,200.10	2.56	2.56	89.62	0.20	29.98	29.98	24.86	5.12	5,860		
1,300.00	1,300.00	1,300.10	1,300.10	2.78	2.78	89.62	0.20	29.98	29.98	24.42	5.57	5.387		
1,400,00	1,400,00	1,400,10	1,400,10	3,01	3,01	89,62	0.20	29.98	29.98	23.97	6.01	4,984		
1,500.00	1,500.00	1,500.10	1,500.10	3.23	3.23	89.62	0.20	29.98	29.98	23.52	6.46	4.638		
4 000 00	1.600.00	4 000 40	4 000 40	5.40	0.40	***	2.00	20.00	20.00	20.03				
1,600.00	1,700.00	1,600.10	1,600.10	3.46	3.46	89.62	0.20	29.98	29.98	23.07	6.91	4.336		
1,700,00 1,800.00	1,800.00	1,700.10 1,800.10	1,700.10 1,800.10	3.68 3.91	3.68 3.91	89.62 89.62	0.20 0.20	29.98 29.98	29,98 29,98	22.62 22.17	7.36 7.81	4.071		
1,900.00	1,900.00	1,900.10	1,900.10	4.13	4.13	89.62	0.20	29.98	29.98	21.72	8.26	3.837 3.628		
2,000.00	2,000.00	2,000.10	2,000.10	4.36	4.36	89.62	0.20	29.98	29.98	21.72	8.71	3.441		
2,000.00	2,000.00	2,000.10	2,000.10	4.00	4.00	55.52	0.20	20.00	25.50	21.21	0.71	0.441		
2,100.00	2,100.00	2,100.10	2,100.10	4.58	4.58	89.62	0.20	29.98	29.98	20.82	9.16	3.272		
2,200.00	2,200.00	2,200.10	2,200.10	4.81	4.81	89.62	0.20	29.98	29.98	20,37	9,61	3,119		
2,300,00	2,300.00	2,300.10	2,300.10	5.03	5.03	89.62	0.20	29.98	29.98	19.92	10.06	2.980		
2,400,00	2,400.00	2,400.10	2,400.10	5.26	5.26	89.62	0.20	29.98	29.98	19.47	10.51	2,853		
2,500.00	2,500.00	2,500.10	2,500.10	5.48	5.48	89.62	0.20	29.98	29.98	19.02	10.96	2.736		
2,600.00	2,600.00	2,600.10	2,600.10	5.70	5.70	89.62	0.20	29.98	29.98	18.57	11,41	2,628		
2,700.00	2,700.00	2,700.10	2,700.10	5.93	5.93	89.62	0,20	29,98	29.98	18.12	11.86	2.528		
2,800.00	2,800.00	2,800.10	2,800.10	6.15	6.15	89.62	0.20	29.98	29.98	17.67	12.31	2.436		
2,900.00	2,900.00	2,900.10	2,900.10	6.38	6.38	89.62	0.20	29.98	29.98	17.22	12.76	2.350		
2,916.63	2,916.63	2,916.73	2,916.73	6.42	6,42	89.62	0.20	29.98	29.98	17.15	12.83	2.336 CC		
3,000.00	3,000.00	3,000,00	3,000,00	6,60	6,60	89.62	0.20	29,98	29.98	16.77	13.21	2.270 ES	, SF	
3,100.00	3,100.00	3,099.07	3,099.05	6.83	6.81	90.54	-0.30	31.62	31.64	18.01	13,63	2.321		
3,200.00	3,200.00	3,197.80	3,197.65	7.05	7.00	92.78	-1.78	36.51	36.64	22.62	14.02	2.614		
3,300.00	3,300.00	3,296.07	3,295.54	7.28	7.19	95.41	-4.22 7.54	44.61	45.04	30.65	14.39	3,130		
3,400.00	3,400.00	3,394.52	3,393.32	7.50	7.39	97.73	-7.54	55.59	56.51	41.73	14.78	3.824		
3,500.00	3,500.00	3,493.78	3,491.85	7.73	7.60	99,33	-11.03	67.13	68,53	53,34	15.19	4.510		
3,600.00	3,599.98	3,592.87	3,590.21	7.93	7.82	-141.78	-14.51	78.65	81.94	66.35	15.59	5.255		
3,700.00	3,699.84	3,691.54	3,688.15	8.12	8.04	-142.61	-17.98	90.12	98.08	82.10	15.98	6.139		
3,800.00	3,799.54	3,789,85	3,785,73	8.31	8.26	-144.04	-21.43	101.54	116.21	99.85	16,36	7,103		
3,900.00	3,899.23	3,888.14	3,883.29	8.50	8.49	-145.14	-24.89	112.96	134.48	117.73	16.75	8.029		
4,000.00	3,998.93	3,986,43	3,980,85	8.70	8.72	-145.98	-28.34	124.39	152.78	135.64	17.14	8.912		
4,100.00	4,098.62	4,084.72	4,078.41	8.90	8.96	-146.64	-31.79	135.81	171.11	153.57	17.54	9.756		
4,200.00	4,198.32	4,183.01	4,175.97	9.10	9.20	-147.17	-35.25	147.23	189.46	171.52	17.94	10.560		
4,300.00	4,298.01	4,281.29	4,273.53	9.31	9.44	-147.61	-38,70	158,66	207.82	189.47	18.35	11.327		
4,400.00	4,397.71	4,379.58	4,371.10	9,51	9.69	-147.98	-42.15	170.08	226.19	207.43	18.75	12.060		
4,500.00	4,497.40	4,477.87	4,468.66	9.72	9,93	-148.29	-45.61	181.51	244.56	225.40	19,17	12.760		
4,600.00	4,597.10	4,576.16	4,566.22	9.94	10.18	-148.56	-49.06	192.93	262.95	243.36	19.58	13.428		
4,700.00	4,696.79	4,674.45	4,663.78	10,15	10.44	-148.79	-52.51	204,35	281,33	261.33	20.00	14.067		
4,800.00	4,796.49	4,772.74	4,761.34	10.37	10.69	-148.99	-55.97	215.78	299.72	279,30	20.42	14.677		
4,900.00	4,896.18	4,871.03	4,858.90	10.59	10.95	-149.17	-59.42	227.20	318.12	297.28	20.84	15.262		
5,000.00	4,995.88	4,969.32	4,956.47	10.81	11.21	-149.34	-62.87	238.62	336.52	315.25	21.27	15.821		

Anticollision Report

Company: **Devon Energy**

Lea County, NM (NAD-83) Project:

Reference Site: Gaucho Unit 0.00 usft Site Error: 59H Reference Well:

Well Error: 0.00 usft

Reference Wellbore ОН Reference Design: Plan #1 Local Co-ordinate Reference:

Well 59H TVD Reference: 3421.5' GE + 24' KB @ 3445.50usft MD Reference: 3421.5' GE + 24' KB @ 3445.50usft

Minimum Curvature

EDM 5000.1 Multi User Db

2.00 sigma

Grid North Reference:

Survey Calculation Method:

Output errors are at

Database:

Offset TVD Reference: Offset Datum

Offset De	esign	Gaucho	Unit - 36	H - OH - PI	an #1						-		Offset Site Error:	0.00 usft
Survey Prog		EAM MWD+HD				·							Offset Well Error:	0,00 usft
Refer		Offs		Semi Major				<u>.</u> .	Dista					
Measured Depth (usft)	Vertical Depth (usft)	Measured Depth (usft)	Vertical Depth (usft)	Reference (usft)	Offset (usft)	Highside Toofface (°)	Offset Wellbore +N/-S (usft)	· Centre +E/-W (usft)	Between Centres (usft)	Between Ellipses (usft)	Minimum Separation (usft)	Separation Factor	Warning	
	5,095,57	5,067,61	5,054.03	11.03	11,47	-149,48	-66.33	250.05	354.92	333,22		16,357		m -1 . P.W
5,100.00 5,200.00	5,195,27	5,067.81	5,054.03	11.26	11.47	-149.46 -149.61	-69.78	261.47	373.32	351.19	21.70 22.13	16,870		
5,300.00	5,294.96	5,264.18	5,249,15	11.48	12,00	-149,73	-73,23	272.89	391,72	369.16	22,56	17,362		
5,400.00	5,394,65	5,362.47	5,346.71	11.71	12.26	-149,84	-76.69	284,32	410,13	387,13	23.00	17,835		
5,500.00	5,494,35	5,460,76	5,444.27	11.94	12,53	-149,93	-80.14	295,74	428.54	405,10	23,43	18,288		
5,600.00	5,594.04	5,559.05	5,541.84	12.17	12.80	-150.02	-83,59	307.16	446.94	423.07	23,87	18.724		
5,700.00	5,693.74	5,657.34	5,639.40	12.40	13.06	-150.11	-87.05	318.59	465.35	441.04	24.31	19.143		
5,800.00	5,793.43	5,755.63	5,736,96	12.63	13.33	-150,18	-90.50	330,01	483.76	459.01	24.75	19,545		
5,900.00	5,893.13	5,853.92	5,834.52	12.87	13.61	-150.25	-93.95	341.43	502.17	476.98	25.19	19.932		
6,000.00	5,992.82	5,952,20	5,932.08	13,10	13,88	-150.32	-97.41	352.86	520.58	494.95	25,64	20,305		
6,100.00	6,092.52	6,050.49	6,029.64	13.34	14.15	-150.38	-100.86	364.28	538.99	512.91	26.08	20,664		
6,200.00	6,192.21	6,148.78	6,127.21	13,57	14.43	-150.44	-104.31	375.70	557.41	530.88	26.53	21,010		
6,300.00	6,291,91	6,247,07	6,224.77	13,81	14,70	-150,49	-107.76	387,13	575,82	548,84	26.98	21.344		
6,400.00	6,391.60	6,345.36	6,322,33	14.05	14.98	-150.54	-111.22	398.55	594.23	566.81	27.43	21.666		
6,500,00	6,491,30	6,443,65	6,419,89	14.29	15,25	-150.59	-114.67	409.97	612,65	584,77	27,88	21.976		
6,600,00	6,590.99	6,541,94	6,517,45	14,53	15,53	-150.64	-118,12	421.40	631.06	602,73	28.33	22,276		
6,700.00	6,690.69	6,640.23	6,615.01	14.77	15.81	-150,68	-121,58	432,82	649,47	620,69	28.78	22,566		
6,800,00	6,790.38	6,738,52	6,712,58	15,01	16,09	-150,72	-125,03	444.25	667,89	638,65	29,23	22,846		
6,900.00	6,890.07	6,836,80	6,810.14	15.25	16.36	-150.76	-128.48	455.67	686.30	656,62	29.69	23.117		
7,000,00	6,989.77	6,935,09	6,907,70	15.49	16.64	-150,79	-131.94	467,09	704.72	674.58	30,14	23,379		
7,100.00	7,089.46	7,033.38	7,005.26	15.73	16.92	-150.82	-135,39	478.52	723.13	692.53	30.60	23.632		
7,200.00	7,189.16	7,131.67	7,102.82	15.98	17.20	-150.86	-138.84	489.94	741.55	710.49	31.06	23,877		
7,300,00	7,288,85	7,229,96	7,200,38	16,22	17,49	-150.89	-142.30	501,36	759,97	728,45	31,51	24,115		
7,400,00	7,388.55	7,328.25	7,297.95	16,47	17.77	-150.92	-145.75	512.79	778,38	746.41	31,97	24.345		
7,500,00	7,488,24	7,426,54	7,395,51	16.71	18.05	-150,94	-149,20	524,21	796,80	764.37	32,43	24,569		
7,600.00	7,587.94	7,524.83	7,493.07	16.96	18.33	-150.97	-152.66	535,63	815.21	782.32	32.89	24.785		
7,700,00	7,687,63	7,623,12	7,590,63	17.20	18,61	-151,00	-156,11	547.06	833,63	800,28	33,35	24,995		
7,800.00	7,787.33	7,721.40	7,688.19	17.45	18.90	-151.02	-159.56	558.48	852.05	818.23	33,81	25,199		
7,900.00	7,887.02	7,819.69	7,785.75	17.69	19.18	-151.04	-163,02	569.90	870.46	836.19	34,27	25,397		
8,000.00	7,986.72	7,917.98	7,883.32	17.94	19.47	-151.07	-166.47	581.33	888.88	854.14	34,74	25,589		
8,100.00	8,086.41	8,016.27	7,980.88	18.19	19.75	-151.09	-169.92	592.75	907.30	872.10	35,20	25,776		
8,200.00	8,186.11	8,114,56	8,078,44	18,44	20.03	-151,11	-173,38	604,17	925,72	890,05	35.66	25,957		
8,300,00	8,285,80	8,212.85	8,176.00	18,68	20,32	-151.13	-176.83	615.60	944.13	908.01	36.13	26.133		
8,400,00	8,385.49	8,311.14	8,273,56	18,93	20,60	-151.15	-180,28	627.02	962,55	925,96	36,59	26,305		
8,500,00	8,485,19	8,409.43	8,371.12	19,18	20,89	-151.17	-183.74	638.44	980,97	943,91	37,06	26,472		
8,600,00	8,584,88	8,507.72	8,468,69	19,43	21,18	-151,18	-187,19	649,87	999,39	961,86	37.52	26.634		
8,700,00	8,684,58	8,606,00	8,566,25	19,68	21,46	-151,20	-190,64	661,29	1,017,80	979,81	37.99	26.792		
8,800,00	8,784.27	8,704.29	8,663.81	19.93	21.75	-151.22	-194.10	672.71	1,036,22	997,77	38,46	26.946		
8,900,00	8,883.97	8,802.58	8,761.37	20.18	22.03	-151.23	-197.55	684.14	1,054.64	1,015.72	38,92	27,096		
9,000,00	8,983,66	8,900,87	8,858,93	20.43	22.32	-151.25	-201.00	695.56	1,073,06	1,033,67	39,39	27,242		
9,100.00	9,083.36	8,999.16	8,956.49	20.68	22.61	-151.26	-204.46	706.99	1,091.48	1,051.62	39.86	27.384		
9,200.00	9,183.05	9,097.45	9,054.06	20.93	22,90	-151,28	-207.91	718.41	1,109.89	1,069.57	40,33	27.523		
9,300.00	9,282.75	9,195.74	9,151.62	21.18	23.18	-151.29	-211.36	729.83	1,128.31	1,087.52	40,80	27.658		
9,400.00	9,382.44	9,294.03	9,249,18	21.43	23.47	-151.30	-214.82	741.26	1,146.73	1,105.47	41.26	27.790		
9,500,00	9,482.14	9,392,32	9,346,74	21.68	23.76	-151.32	-218.27	752.68	1,165,15	1,123,41	41,73	27,919		
9,600,00	9,581,83	9,490,60	9,444.30	21.93	24.05	-151.33	-221.72	764.10	1,183,57	1,141,36	42.20	28.044		
9,700.00	9,681.53	9,588,89	9,541,86	22.18	24.33	-151,34	-225.18	775,53	1,201,99	1,159.31	42.67	28.167		
9,800.00	9,781.22	9,687,18	9,639.43	22.44	24.62	-151.35	-228.63	786.95	1,220.40	1,177.26	43.14	28,286		
9,900.00	9,880.91	9,785,47	9,736,99	22,69	24.91	-151,36	-232.08	798,37	1,238,82	1,195,21	43,62	28,403		
10,000.00	9,980,61	9,883,76	9,834,55	22,94	25,20 25,49	-151,38 -151,39	-235,54 -238,99	809,80 821.22	1,257,24 1,275.66	1,213,15	44.09 44.56	28.517 28.629		
	10,080.30	9,982.05	9,932.11	23.19		-151.39	-238.99	821.22		1,231.10	44,56			
10,200,00	10,180,00	10,080,34	10,029.67	23,45	25.78	-151,40	-242.44	832.64	1,294.08	1,249,05	45,03	28,738		

Anticollision Report

Company: **Devon Energy**

Project: Lea County, NM (NAD-83)

Reference Site: Gaucho Unit Site Error: 0.00 usft 59H Reference Well:

Well Error: 0.00 usft

Reference Wellbore ОН Reference Design: Plan #1 Local Co-ordinate Reference: Well 59H

TVD Reference: 3421.5' GE + 24' KB @ 3445.50usft 3421.5' GE + 24' KB @ 3445.50usft MD Reference:

Grid North Reference:

Survey Calculation Method: Minimum Curvature

Output errors are at 2.00 sigma

EDM 5000.1 Multi User Db Database:

Offset Datum Offset TVD Reference:

Offset De				H - OH - Pl	an #1	* *							Offset Site Error:	0.00 usi
Survey Prog Refer	•	EAM MWD+HE Offs		Sami Maine	Avie				Dista	ance			Offset Well Error:	0.00 us
Measured	vertical	Measured	et Vertical	Semi Major Reference	Offset	Highside	Offset Wellbor	e Centre	Between	Between	Minimum	Separation	Warning	
Depth (usft)	Depth (usft)	Depth (usft)	Depth (usft)	(usft)	(usft)	Toolface (°)	+N/-S (usft)	+E/-W (usft)	Centres (usft)	Ellipses (usft)	Separation (usft)	Factor	vuining	
10,300.00	10,279.74	10,228,30	10,176.78	23.68	26,15	-151.51	-247.00	847,71	1,310.72	1,265.06	45.67	28.703		
10,400.00	10,379.66	10,406.06	10,354.29	23.87	26.48	-151.62	-249.63	856.42	1,319.07	1,272.83	46.24	28.526		
10,500.00	10,479.65	10,531.54	10,479.75	24.06	26.70	89.99	-249.80	856,98	1,319.98	1,273.31	46.67	28.284		
10,600.00	10,579.65	10,631.54	10,579.75	24.25	26.87	89.99	-249.80	856.98	1,319.98	1,272.92	47.06	28.047		
10,700.00	10,679,65	10,731.54	10,679.75	24,44	27.05	89.99	-249.80	856.98	1,319,98	1,272.52	47.46	27.814		
10,800.00	10,779.63	10,832.61	10,780.66	24.63	27.22	90.34	-245.68	856.95	1,319.96	1,272.12	47.84	27.589		
									4 4 4 5 4 4	4 074 04		07.400		
10,900.00		10,933.34	10,879.10	25.05	27.36	90.10	-224.92	856.78	1,319.94	1,271.81	48.13	27.426		
10,945,67	10,922.21	10,979.02	10,922.22	25.06	27.41	89.99	-209.88	856,65	1,319.94	1,271.75	48.19	27.392		
11,000.00	10,972.90	11,033.10	10,971.51	25.07	27.46	89.86	-187.70	856.47	1,319.94	1,271.69 1,271.59	48.25	27.355 27.289		
11,100.00		11,131,91	11,055.34	25.11 25.17	27.52 27.56	89.62 89.40	-135.60 -70.53	856.04 855.51	1,319.96 1,320.00	1,271.59	48.37 48.51	27.209		
11,200.00	11,130.33	11,229.85	11,128.37	25.17	27.56	89.40	-70.55	000.01	1,520.00	1,271.50	40.51	27.210		
11,300.00	11,204.17	11,326.98	11,188.82	25.24	27.58	89.19	5.34	854.89	1,320.06	1,271.37	48.69	27.111		
11,400,00	11,255.97	11,423.41	11,235,32	25.31	27,59	89.01	89.69	854.20	1,320.12	1,271.17	48.95	26.968		
11,500.00	11,292.15	11,519.25	11,266.88	25.39	27.63	88.86	180.06	853.46	1,320.18	1,270.87	49.31	26.773		
11,600.00	11,311.61	11,614.62	11,282.92	25.46	27.71	88.75	273.96	852,69	1,320.24	1,270.46	49.77	26.524		
11,700.00	11,315.19	11,712.42	11,285.64	25.52	27.88	88.71	371.69	851.89	1,320.25	1,269.89	50.36	26.218		
11 800 00	11 315 60	11 012 42	11 200 01	25.59	28.18	88.74	471.68	851.07	1,320.23	1,269.15	51.07	25.849		
11,800.00 11,900.00	11,315.66 11,316.13	11,812.42 11,912.42	11,286.81 11,287,97	25.59 25.69	28.18 28.61	88.74 88.77	471.68 571.67	850.25	1,320.23	1,268.29	51.07	25.429		
12,000.00	11,316.13	12,012.42	11,287,57	25.82	29.17	88.80	671.66	849.43	1,320.21	1,267.31	52.88	24.966		
12,100.00		12,012.42	11,289.14	26.01	29.17	88.83	771.64	848.62	1,320.17	1,266,22	53,96	24.468		
12,100.00		12,112.41	11,290.30	26.26	30.58	88.86	871.63	847.80	1,320.16	1,265.02	55.14	23.943		
,_55.56	,5 // 100	14,414.71	,201.71	20.20	50.00	20.00	٠,		.,	.,		_5.5.5		
12,300.00	11,318.00	12,312.41	11,292.63	26.58	31.40	88.89	971.62	846.98	1,320.14	1,263.72	56.42	23.400		
12,400.00	11,318.46	12,412.41	11,293.80	26,96	32.30	88,93	1,071,61	846,16	1,320.12	1,262,34	57.79	22.845		
12,500.00	11,318.93	12,512.40	11,294.96	27.39	33.25	88.96	1,171.59	845.34	1,320.11	1,260.86	59.24	22.284		
12,600.00	11,319.40	12,612.40	11,296.13	27.85	34.26	88.99	1,271,58	844.52	1,320.09	1,259.32	60.77	21.722		
12,700.00	11,319.87	12,712.40	11,297.29	28.35	35.32	89.02	1,371.57	843.70	1,320.07	1,257.70	62.38	21.163		
12,800.00	11,320.33	12,812.40	11,298.46	28.87	36,42	89.05	1,471.56	842.88	1,320.06	1,256.01	64.05	20,611		
12,900.00	11,320,80	12,912.39	11,299,62	29,42	37,56	89,08	1,571.54	842,07	1,320.04	1,254.27	65.78	20.068		
13,000.00	11,321.27	13,012.39	11,300.79	29.99	38.73	89.11	1,671.53	841.25	1,320.03	1,252.46	67.56	19.538		
13,100.00	11,321.74	13,112.39	11,301.95	30.59	39,94	89.14	1,771.52	840.43	1,320,01	1,250.61	69.40	19,020		
13,200.00	11,322.20	13,212.39	11,303.12	31.20	41.18	89.17	1,871.51	839.61	1,320.00	1,248.71	71.29	18.517		
13,300.00	11,322.67	13,312.38	11,304.28	31.83	42,45	89.20	1,971.49	838,79	1,319.99	1,246.77	73.22	18.029		
13,400.00		13,412.38	11,304.28	32.48	43,74	89.23	2,071.48	837.97	1,319.97	1,244.79	75.18	17,556		
13,500.00		13,512.38	11,306.61	33.15	45.05	89.26	2,171.47	837.15	1,319.96	1,242.77	77.19	17.100		
13,600,00		13,612.38	11,307.78	33,83	46.38	89.29	2,271.45	836.33	1,319,95	1,240.72	79.23	16,659		
13,700.00		13,712.37	11,308.94	34.52	47.73	89.32	2,371.44	835.52	1,319.94	1,238.63	81.30	16.235		
42 800 00	44 205 04	40.640.07	44 949 44	25.00	40.40	90.05	0.474.40	00470	1 240 00	1,236,52	00.44	45 005		
13,800.00	11,325,01	13,812,37	11,310,11	35.23	49.10	89.35	2,471,43	834.70	1,319.92		83.41	15.825		
13,900.00		13,912.37	11,311.27	35.95	50.49	89.38	2,571.42	833.88	1,319.91	1,234.38	85.53	15.431		
14,000.00		14,012.37	11,312.44	36.68	51.89	89.41	2,671.40	833.06	1,319.90	1,232.21 1,230.03	87.69	15.052		
14,100.00	11,326.41 11,326.88	14,112.37 14,212.36	11,313.60 11,314.77	37.42 38.17	53,30 54.73	89.44 89.47	2,771.39 2,871.38	832.24 831.42	1,319.89 1,319.88	1,230,03	89.87 92.06	14.687 14.336		
14,200.00	11,320.00	14,212.36	11,314,77	30.17	54./3	09.47	2,071.30	031.42	1,315.00	1,221.02	52.00	;4,330		
14,300.00	11,327.35	14,312.36	11,315.93	38,94	56.17	89.50	2,971.37	830.60	1,319.87	1,225.59	94.28	13,999	•	
	11,327.81		11,317.10	39.71	57.61	89.53	3,071.35	829.78	1,319.86	1,223.34	96.52	13.674		
14,500.00		14,512.36	11,318.26	40.49	59.07	89.56	3,171.34	828.97	1,319.85	1,221.07	98.78	13.362		
14,600.00		14,612.35	11,319,43	41,28	60.54	89.59	3,271.33	828.15	1,319.84	1,218.79	101.05	13.061		
14,700.00	11,329.22	14,712.35	11,320.59	42.07	62.02	89.62	3,371.32	827.33	1,319.83	1,216.49	103.34	12.772		
14,800.00	11,329.68	14,812,35	11,321.76	42.88	63.50	89.65	3,471.30	826.51	1,319.83	1,214,18	105.64	12,493		
14,900.00	11,330.15	14,912,35	11,321.76	43.69	64.99	89.68	3,571.29	825.69	1,319.82	1,211.86	107.96	12.225		
15,000.00		15,012.34	11,324.09	44.50	66.49	89.71	3,671.28	824.87	1,319.81	1,209,52	110.29	11.967		
15,100.00		15,112.34	11,325.25	45,32	67.99	89.74	3,771.27	824.05	1,319.80	1,207.18	112.63	11.718		
15,200.00		15,212.34	11,326.42	46.15	69.50	89.77	3,871.25	823.23	1,319.80	1,204.82	114.98	11.478		
15,300.00	11,332.02	15,312.34	11,327.58	46.99	71.02	89.80	3,971,24	822.42	1,319.79	1,202.45	117.34	11.247		

Anticollision Report

Company: Devon Energy

Project: Lea County, NM (NAD-83)

Reference Site: Site Error:

Gaucho Unit

0.00 usft

Reference Well: 59H Well Error: 0.00 usft

Reference Wellbore OH
Reference Design: Plan #1

Local Co-ordinate Reference:

TVD Reference:
MD Reference:

: Well 59H 3421,5' GE

3421.5' GE + 24' KB @ 3445.50usft 3421.5' GE + 24' KB @ 3445.50usft

North Reference: Grid

Survey Calculation Method:

Minimum Curvature

Output errors are at 2.

2.00 sigma

Database: EDM 5000.1 Multi User Db

Offset TVD Reference: Offset Datum

Offset Des	•	Gaucho		H - OH - Pla	an #1								Offset Site Error: Offset Well Error:	0.00 usft 0.00 usft
Refere	ence	Offse	et	Semi Major	Axis				Dista	ınce				
Measured Depth (usft)	Vertical Depth (usft)	Measured Depth (usft)	Vertical Depth (usft)	Reference (usft)	Offset (usft)	Highside Toolface (°)	Offset Wellborn +N/-S (usft)	+E/-W (usft)	Between Centres (usft)	Between Ellipses (usft)	Minimum Separation (usft)	Separation Factor	Warning	
15,400,00	11,332,49	15,412,33	11,328.75	47.82	72,54	89,83	4,071.23	821.60	1,319,79	1,200,07	119,72	11.024	a demonstrative of the second	
15,500.00	11,332.96	15,512.33	11,329,91	48.67	74.07	89,86	4,171.22	820.78	1,319,78	1,197.68	122.10	10.809		
15,600.00	11,333,42	15,612,33	11,331,08	49.52	75.60	89.89	4,271,20	819,96	1,319.78	1,195.29	124.49	10,602		
15,700,00	11,333,89	15,712.33	11,332.24	50.37	77.14	89.92	4,371,19	819.14	1,319.77	1,192.88	126.89	10,401		
15,800,00	11,334,36	15,812,32	11,333,40	51,22	78.68	89.95	4,471,18	818,32	1,319,77	1,190,47	129,29	10,208		
15,900.00	11,334.83	15,912,32	11,334,57	52.09	80.22	89.98	4,571.17	817.50	1,319,76	1,188.05	131.71	10.020		
15,926.72	11,334,95	15,939.04	11,334.88	52.32	80.63	89.99	4,597,89	817,28	1,319.76	1,187,41	132,35	9.971		
15,937.40	11,335.00	15,949,27	11,335,00	52,41	80,79	90.00	4,608,11	817,20	1,319,76	1,187,15	132,61	9,952		

Anticollision Report

Company:

Devon Energy

Project: Reference Site:

Lea County, NM (NAD-83)

Site Error: Reference Well:

Gaucho Unit 0.00 usft 59H

Well Error: Reference Wellbore ОН

Reference Design:

0.00 usft

Plan #1

Local Co-ordinate Reference:

TVD Reference:

MD Reference:

Well 59H

3421.5' GE + 24' KB @ 3445.50usft 3421.5' GE + 24' KB @ 3445,50usft

Grid North Reference:

Survey Calculation Method:

Minimum Curvature

Output errors are at

2.00 sigma

Database:

EDM 5000.1 Multi User Db

Offset TVD Reference:

Uffset	Datum	

Refere	ram: 0-LE ence	Offse	et	Semi Major	Axis				Dista	ince			Offset Well Error:	
Vicasured Depth (usft)	Vertical Depth (usft)	Measured Depth (usft)	Vertical Depth (usft)	Reference (usft)	Offset (usft)	Highside Toolface (°)	Offset Wellbor +N/-S (usft)	e Centre +E/-W (usft)	Between Centres (usft)	Between Ellipses (usft)	Minimum Separation (usft)	Separation Factor	Warning	
0,00	0,00	8.90	8.90	0.00	0.01	-90.41	-14.01	-1,977.44	1,977.49					
100.00	100.00	108.90	108.90	0.09	0.11	-90.41	-14.01	-1,977.44	1,977.49	1,977.30	0.19	N/A		
200.00	200.00	208.90	208.90	0.31	0.33	-90.41	-14.01	-1,977.44	1,977.49	1,976,85	0,64	3,088,097		
300.00	300.00	308.90	308.90	0.53	0.55	-90.41	-14.01	-1,977.44	1,977.49	1,976.40	1.09	1,814.393		
400.00	400.00	408.90	408.90	0.76	0.78	-90.41	-14,01	-1,977.44	1,977.49	1,975.95	1.54	1,284.566		
500.00	500.00	508.90	508.90	0.98	1.00	-90.41	-14.01	-1,977.44	1,977.49	1,975.50	1.99	994.236		
600.00	600.00	608.90	608.90	1.21	1.23	-90.41	-14.01	-1,977.44	1,977.49	1,975.05	2.44	810.949		
700.00	700.00	708,90	708.90	1,43	1.45	-90.41	-14.01	-1,977.44	1,977.49	1,974.60	2.89	684.722		
800.00	800.00	808.90	808.90	1.66	1.68	-90.41	-14.01	-1,977.44	1,977.49	1,974.15	3.34	592.497	•	
900,00	900,00	908.90	908.90	1.88	1.90	-90.41	-14.01	-1,977.44	1,977.49	1,973.70	3.79	522,167		
1,000.00	1,000.00	1,008.90	1,008.90	2.11	2.13	-90.41	-14.01	-1,977.44	1,977.49	1,973.25	4.24	466.762		
1,100.00	1,100.00	1,108.90	1,108.90	2.33	2.35	-90.41	-14.01	-1,977.44	1,977.49	1,972.80	4.69	421.986		
1,200.00	1,200.00	1,208.90	1,208.90	2.56	2.58	-90.41	-14.01	-1,977.44	1,977.49	1,972.35	5.14	385.049		
1,300.00	1,300.00	1,308.90	1,308.90	2.78	2.80	-90.41	-14.01	-1,977.44	1,977.49	1,971.90	5.59	354.058		
1,400.00	1,400.00	1,408,90	1,408.90	3.01	3.03	-90.41	-14.01	-1,977.44	1,977.49	1,971.45	6.03	327.684		
1,500.00	1,500.00	1,508.90	1,508.90	3.23	3.25	-90.41	-14.01	-1,977.44	1,977.49	1,971.01	6.48	304.967		
1,600.00	1,600.00	1,608.90	1,608.90	3.46	3.48	-90.41	-14.01	-1,977.44	1,977.49	1,970.56	6.93	285.195		
1,700.00	1,700.00	1,708.90	1,708.90	3.68	3.70	-90.41	-14.01	-1,977.44	1,977.49	1,970.11	7.38	267.831		
1,800.00	1,800.00	1,808.90	1,808.90	3.91	3.93	-90.41	-14.01	-1,977.44	1,977.49	1,969.66	7.83	252.460		
1,900.00	1,900.00	1,908,90	1,908,90	4,13	4.15	-90.41	-14.01	-1,977.44	1,977,49	1,969,21	8,28	238,758		
2,000.00	2,000.00	2,008.90	2,008.90	4.36	4.38	-90.41	-14.01	-1,977.44	1,977.49	1,968.76	8.73	226.466		
2,100.00	2,100.00	2,108.90	2,108.90	4.58	4.60	-90.41	-14.01	-1,977.44	1,977.49	1,968.31	9.18	215.378		
2,200.00	2,200.00	2,208.90	2,208.90	4.81	4.83	-90.41	-14.01	-1,977.44	1,977.49	1,967.86	9.63	205.325		
2,300.00	2,300.00	2,308.90	2,308.90	5.03	5.05	-90.41	-14.01	-1,977.44	1,977.49	1,967.41	10.08	196.169		
2,400.00	2,400.00	2,408.90	2,408.90	5,26	5.28	-90.41	-14.01	-1,977.44	1,977.49	1,966.96	10.53	187.795		
2,413.41	2,413.41	2,422.31	2,422.31	5.29	5.31	-90.41	-14.01	-1,977.44	1,977.49	1,966.90	10.59	186.726 CC		
2,500.00	2,500.00	2,500.00	2,500.00	5.48	5.48	-90.41	-14.01	-1,977.44	1,977.51	1,966.55	10.96	180.438 ES		
2,600,00	2,600,00	2,565.28	2,565.27	5.70	5.62	-90.41	-14,20	-1,978.16	1,978.69	1,967.37	11.32	174.844		
2,700.00	2,700.00	2,625.17	2,625.13	5.93	5.74	-90.43	-14.72	-1,980.08	1,981.91	1,970.25	11.65	170,054		
2,800,00	2,800.00	2,700.00	2,699.84	6.15	5.88	-90.46	-15.82	-1,984,18	1,987.24	1,975.22	12.01	165.400		
2,900.00	2,900.00	2,744.56	2,744.26	6.38	5.97	-90.48	-16.72	-1,987.52	1,994.39	1,982.09	12.30	162.088 SF		

Anticollision Report

Company: **Devon Energy**

Local Co-ordinate Reference: Project: Lea County, NM (NAD-83) TVD Reference:

3421,5' GE + 24' KB @ 3445,50usft 3421.5' GE + 24' KB @ 3445.50usft

Well 59H

Reference Site: Gaucho Unit MD Reference: Site Error: 0,00 usft Grid North Reference:

59H Reference Well: Minimum Curvature Survey Calculation Method: Well Error: 0.00 usft 2.00 sigma Output errors are at

Reference Wellbore ОН Database: EDM 5000.1 Multi User Db

Reference Design: Plan #1 Offset TVD Reference: Offset Datum

Offset De	sign	Gaucho	Unit Offs	ets - Gauch	no Unit 1	- OH - OH							Offset Site Error:	0,00 us
urvey Prog	•	INC-ONLY			-						•		Offset Well Error:	0,00 us
Refer	ence	Offs	et	Semi Major	Axis				Dista	ince				
fleasured Depth (usft)	Vertical Depth (usft)	Measured Depth (usft)	Vertical Depth (usft)	Reference (usft)	Offset (usft)	Highside Toofface (°)	Offset Wellbor +N/-S (usft)	e Centre +E/-W (usft)	Between Centres (usft)	Between Ellipses (usft)	Minimum Separation (usft)	Separation Factor	Warning	
12,700.00	11,319,87	11,357,43	11,354.37	28,35	258.02	80.36	3,277.55	-439.02	1,917.41	1,633.68	283,73	6,758		
12,800.00	11,320.33	11,357,90	11,354.83	28.87	258.03	80.85	3,277,55	-439.02	1,817,45	1,533,66	283.80	6,404		
12,900,00	11,320,80	11,358,37	11,355,30	29,42	258,04	81.35	3,277,55	-439.02	1,717.50	1,433,64	283,86	6,050		
13,000.00	11,321,27	11,358,83	11,355,77	29.99	258.05	81.84	3,277.55	-439,02	1,617.55	1,333.62	283.93	5,697		
13,100,00	11,321,74	11,359,30	11,356,24	30,59	258,06	82,34	3,277,55	-439.02	1,517.61	1,233,61	284.00	5,344		
13,200.00	11,322,20	11,359.77	11,356.70	31.20	258.07	82.84	3,277.55	-439.02	1,417.67	1,133.61	284.07	4.991		
13,300,00	11,322.67	11,360.24	11,357.17	31.83	258.09	83.34	3,277.55	-439.02	1,317.75	1,033.61	284.14	4,638		
13,400,00	11,323,14	11,360,70	11,357,64	32.48	258,10	83.84	3,277.55	-439.02	1,217.84	933,63	284.21	4,285		
13,500.00	11,323.61	11,361.17	11,358.11	33.15	258,11	84.35	3,277.55	-439.02	1,117.94	833,65	284.29	3,932		
13,600,00	11,324,07	11,361,64	11,358,57	33,83	258,12	84.85	3,277.55	-439.02	1,018,06	733,70	284,37	3,580		
13,700.00	11,324.54	11,362.11	11,359.04	34.52	258.13	85.35	3,277.55	-439.02	918,21	633.77	284.45	3,228		
13,800,00	11,325.01	11,362.57	11,359.51	35.23	258.15	85.86	3,277,55	-439.02	818.40	533.87	284.53	2.876		
13,900,00	11,325.48	11,363,04	11,359,98	35,95	258,16	86.36	3,277.55	-439.02	718.64	434,02	284,62	2,525		
14,000.00	11,325.94	11,363,51	11,360,44	36.68	258.17	86.87	3,277,55	-439.02	618.95	334.23	284.72	2.174		
14,100.00	11,326,41	11,363,98	11,360,91	37,42	258.18	87.38	3,277,55	-439.02	519,39	234,55	284,83	1.823		
14,200.00	11,326.88	11,364.44	11,361,38	38,17	258,19	87.88	3,277.55	-439.02	420,03	135,04	284.98	1.474 Le	vel 3	
14,300.00	11,327,35	11,364,91	11,361,85	38.94	258,20	88,39	3,277,55	-439.02	321,07	35.85	285.22	1.126 Le	vel 2	
14,400,00	11,327,81	11,365,38	11,362,31	39,71	258,22	88,90	3,277,55	-439,02	223,03	-62,69	285.73	0,781 Le	vel 1	
14,500.00	11,328.28	11,365.85	11,362.78	40.49	258.23	89.41	3,277.55	-439.02	128.07	-159,50	287.57	0,445 Le	vel 1	
14,600,00	11,328,75	11,366,31	11,363,25	41,28	258,24	89,92	3,277,55	-439.02	55,32	-242.92	298.24	0.185 Le	vel 1	
14,616,71	11,328.83	11,366.39	11,363.33	41.41	258.24	90.00	3,277.55	-439.02	52.74	-246.91	299.64	0,176 Le	vel 1, CC, ES, SF	
14,700.00	11,329,22	11,366,78	11,363.72	42.07	258.25	90.42	3,277.55	-439.02	98.58	-192.10	290.68	0.339 Le	vel 1	
14,800,00	11,329,68	11,367,25	11,364,18	42,88	258,26	90,93	3,277,55	-439.02	190,73	-96.43	287,15	0,664 Le	vel 1	
14,900.00	11,330.15	11,367.72	11,364.65	43,69	258.27	91.44	3,277,55	-439,02	288,15	1.78	286.38	1.006 Le	vel 2	
15,000.00	11,330,62	11,368,18	11,365,12	44.50	258,29	91,95	3,277,55	-439,02	386,90	100.75	286,14	1,352 Le	vel 3	
15,100,00	11,331,09	11,368,65	11,365,59	45.32	258,30	92,45	3,277,55	-439,02	486,15	200.07	286.08	1,699		
15,200.00	11,331,55	11,369,12	11,366,05	46.15	258.31	92.96	3,277,55	-439.02	585.66	299,58	286,09	2.047		
15,300,00	11,332.02	11,369,59	11,366,52	46,99	258,32	93,47	3,277,55	-439.02	685,32	399,19	286.13	2.395		
15,400.00	11,332.49	11,370.05	11,366.99	47.82	258.33	93.97	3,277.55	-439.02	785.06	498,87	286.19	2.743		
15,500,00	11,332,96	11,370,52	11,367,46	48,67	258,34	94.48	3,277,55	-439,02	884,85	598.59	286,26	3.091		
15,600.00	11,333.42	11,404.00	11,400.90	49.52	259.19	125.47	3,277.55	-439.02	985,25	698.35	286.89	3.434		
15,700.00	11,333,89	11,404,00	11,400,90	50.37	259.19	125.47	3,277.55	-439.02	1,085.05	798.04	287.01	3,781		
15,800,00	11,334,36	11,404,00	11,400,90	51.22	259,19	125,47	3,277,55	-439.02	1,184,89	897.76	287.12	4.127		
15,900,00	11,334,83	11,404,00	11,400,90	52.09	259,19	125.47	3,277,55	-439,02	1,284,75	997.52	287,23	4.473		
15,937,40	11,335,00	11,404,00	11,400,90	52,41	259,19	125,47	3,277,55	-439,02	1,322.10	1,034.83	287,27	4,602		

Anticollision Report

Company:

Devon Energy

Project:

Lea County, NM (NAD-83)

Reference Site: Site Error: Reference Well:

0.00 usft

Well Error: Reference Wellbore Reference Design:

Plan #1

Gaucho Unit

59H

0.00 usft ОН

Local Co-ordinate Reference:

TVD Reference:

MD Reference:

North Reference:

Survey Calculation Method: Output errors are at

Database:

Well 59H

3421.5' GE + 24' KB @ 3445.50usft 3421.5' GE + 24' KB @ 3445.50usft

Grid

Appendix of the property of th

Minimum Curvature

2.00 sigma

EDM 5000.1 Multi User Db

Offset TVD Reference: Offset Datum

iurvey Progr Refer		VES GyroFlex Offs		Semi Major	Avie				Dista	nce.		•	Offset Well Error:	0.00 usft
Measured Depth (usft)	Vertical Depth (usft)	Measured Depth (usft)	Vertical Depth (usft)	Reference (usft)	Offset (usft)	Highside Toolface (°)	Offset Wellbor +N/-S (usft)	e Centre +E/-W (usft)	Between Centres (usft)	Between Ellipses (usft)	Minimum Separation (usft)	Separation Factor	Warning	
11,900,00	11,316,13	11,304.77	11,302.05	25.69	1,38	-89.12	1,293.12	-2,304.06	1,975,48	1,948.82	26,65	74.123		
12,000.00	11,316.59	11,305.04	11,302.32	25.82	1.38	-89.13	1,293.12	-2,304.06	1,939.85	1,912.95	26.90	72.113		
12,100,00	11,317.06	11,305.31	11,302.59	26.01	1,38	-89.14	1,293.12	-2,304,07	1,908,81	1,881.62	27.19	70.196		
12,200.00	11,317.53	11,305.59	11,302.86	26.26	1.38	-89.15	1,293.12	-2,304.07	1,882.57	1,855.04	27.53	68.388		
12,300.00	11,318,00	11,305.87	11,303.14	26,58	1.38	-89.15	1,293.12	-2,304.08	1,861.34	1,833.44	27.90	66.707		
12,400.00	11,318.46	11,306.15	11,303.43	26.96	1.38	-89.16	1,293.12	-2,304.08	1,845.29	1,816.98	28.31	65.173		
12,500.00	11,318.93	11,306.44	11,303.72	27.39	1.38	-89.17	1,293.12	-2,304.08	1,834.56	1,805.81	28.75	63.802		
12,600.00	11,319,40	11,306.73	11,304.01	27.85	1,38	-89.18	1,293.12	-2,304.09	1,829.25	1,800.03	29.22	62,609		
12,647.40	11,319.62	11,306.87	11,304.15	28.09	1.38	-89.19	1,293.12	-2,304.09	1,828.63	1,799.19	29.44	62.103 CC, E	S	
12,700.00	11,319.87	11,307.03	11,304,31	28.35	1,38	-89.19	1,293.12	-2,304.09	1,829.39	1,799,70	29,69	61,607		
12,800.00	11,320.33	11,307.33	11,304.61	28.87	1.38	-89.20	1,293.12	-2,304.10	1,834.99	1,804.81	30.18	60.805		
12,900.00	11,320.80	11,307.64	11,304.92	29.42	1.38	-89.21	1,293.12	-2,304.10	1,846.00	1,815.34	30.66	60.209		
13,000.00	11,321.27	11,307.95	11,305,23	29.99	1.38	-89,22	1,293.12	-2,304.10	1,862.32	1,831.18	31,13	59,819		
13,100.00	11,321.74	11,308.27	11,305.54	30.59	1.38	-89.23	1,293.12	-2,304.11	1,883.81	1,852.22	31.59	59.634 SF		
13,200.00	11,322,20	11,308,59	11,305.87	31.20	1.38	-89.24	1,293,11	-2,304.11	1,910.30	1,878,28	32.03	59,649		
13,300.00	11,322.67	11,308.91	11,306.19	31.83	1.38	-89.25	1,293.11	-2,304.12	1,941.59	1,909.16	32.44	59.858		
13.400.00	11.323.14	11,309,25	11,306.52	32.48	1.38	-89.26	1,293,11	-2,304.12	1,977.45	1,944.63	32.82	60.252		

Anticollision Report

Company:

Devon Energy

Project: Reference Site: Lea County, NM (NAD-83)

Site Error: Reference Well:

Reference Design:

Gaucho Unit 0.00 usft

Well Error: Reference Wellbore

59H 0.00 usft ОН

Plan #1

Local Co-ordinate Reference:

TVD Reference:

Well 59H 3421.5' GE + 24' KB @ 3445.50usft

3421.5' GE + 24' KB @ 3445.50usft

Grid

Survey Calculation Method:

Output errors are at

Minimum Curvature

2.00 sigma

Database:

MD Reference:

North Reference:

EDM 5000.1 Multi User Db

Offset TVD Reference:

Offset Datum

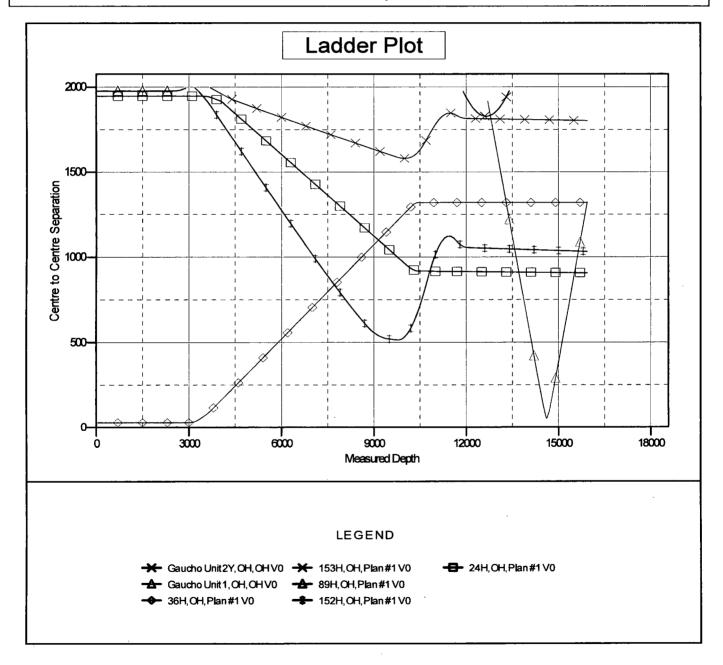
Reference Depths are relative to 3421.5' GE + 24' KB @ 3445.50usft

Offset Depths are relative to Offset Datum Central Meridian is 104° 19' 60.0000 W

Coordinates are relative to: 59H

Coordinate System is US State Plane 1983, New Mexico Eastern Zone

Grid Convergence at Surface is: 0,45°



Anticollision Report

Company:

Well Error:

Devon Energy

Project:

Lea County, NM (NAD-83)

Reference Site: Site Error:

Gaucho Unit

Reference Well:

0.00 usft 59H 0.00 usft

Reference Wellbore Reference Design:

ОН Plan #1 Local Co-ordinate Reference:

TVD Reference:

Well 59H

3421.5' GE + 24' KB @ 3445.50usft 3421.5' GE + 24' KB @ 3445.50usft

MD Reference: North Reference:

Survey Calculation Method:

Minimum Curvature

Output errors are at

2.00 sigma

Database:

EDM 5000,1 Multi User Db

Offset TVD Reference:

Offset Datum

Reference Depths are relative to 3421.5' GE + 24' KB @ 3445.50usft

Offset Depths are relative to Offset Datum

Coordinates are relative to: 59H

Coordinate System is US State Plane 1983, New Mexico Eastern Zone

Grid Convergence at Surface is: 0.45°

