										OBB ^E	oc	~18			
Inten		As Dril	led						4	OBA	2 N	Jp.	ED		
30-0) 25-450)40								c);	زمر	CEIN	.*		
1 .	rator Nai					1	perty N	lame	:		Ch			Well Number	
EO	G Reso	urces, Ind	3 .		Aud	daciou	S						722H		
						!									
Kick C	Off Point	(KOP)													
UL K	Section 19	Township 25S	Range 33E	Lot	Feet 2587		From N South	-	Feet 142						
Latitu 32.1	^{ide} 115941	2			Longitu -103.		5281						NAD 83		
First 1	Гаke Poin	nt (FTP)													
UL K	Section 19	Township 25S	Range 33E								From	ı E/W	County Lea		
Latitu			JOL		Longitu	Longitude -103.6133526							NAD 83		
	• • • • •														
Last T	ake Poin	t (LTP)													
UL N	Section 30	Township 25S	Range 33E	Lot	Feet 100	So	om N/S outh	Feet 203		From E West	-	Count Lea	T y		
32.0	^{ide} 094592	26			1 -	-103.6133627 NAD 83									
													- 		
Is this	well the	defining w	vell for the	e Horiz	ontal Sp	pacin	ıg Unit?	, [·	No]					
					_										
Is this	well an i	infill well?	l	Yes]										
	l is yes pl ng Unit.	ease provi	de API if a	availab	le, Oper	rator	Name :	and v	vell nı	umber	for [Definir	ng well fo	r Horizontal	
API#)25-450)46													
	rator Nar 3 Resou	ne: uces, Inc.					perty N			leral				Well Number 710H	
						Audacious 19 Federal									

KZ 06/29/2018

Form 3160-5 (June 2015)

UNITED STATES DEPARTMENT OF THE INTERIOR BUREAU OF LAND MANAGEMENT

FORM APPROVED
OMB NO. 1004-0137
Expires: January 31, 201

SUNDRY NOTICES AND REPORTS ON WELLS

Do not use this form for proposals to drill or to re-enter an abandoned well. Use form 3160-3 (APD) for such proposals.

6. If Indian, Allottee or Tribe Name

5. Lease Serial No.

NMNM110838

			283				
SUBMIT IN T	TRIPLICATE - Other ins	tructions of	SEP 07 2	718	7. If Unit or CA/Agreem	ent, Name and/or No.	
1. Type of Well			2EL	(ED	8. Well Name and No.	DEDAL COOL	
Oil Well Gas Well Oth	ner		cel	AFF	AUDACIOUS 19 FE	DERAL BUZH	
2. Name of Operator EOG RESOURCES INCORPO	Contact: ORATEDE-Mail: renee_jarra	ARECE!		9. API Well No. 30-025-45040-00-	-X1		
3a. Address		(include area code)	10. Field and Pool or Ex			
MIDLAND, TX 79702		Ph: 432-686 Fx: 432-686			RED HILL/S-BON	E SPRINGS	
4. Location of Well (Footage, Sec., T.	., R., M., or Survey Description)			11. County or Parish, Sta	nte	
Sec 19 T25S R33E NESW 21 32.114738 N Lat, 103.615196					LEA COUNTY, N	М	
12. CHECK THE AF	PPROPRIATE BOX(ES)	TO INDICAT	E NATURE C	F NOTICE,	REPORT, OR OTHE	ER DATA	
TYPE OF SUBMISSION			ТҮРЕ О	F ACTION			
Notice of Intent	☐ Acidize	☐ Deep	en	☐ Product	ion (Start/Resume)	Water Shut-Off	
_	☐ Alter Casing	☐ Hydr	aulic Fracturing	☐ Reclam	ation	☐ Well Integrity	
Subsequent Report	□ Casing Repair	□ New	Construction	☐ Recomp	olete	Other	
☐ Final Abandonment Notice	□ Change Plans	Plug	and Abandon	□ Tempor	arily Abandon	Change to Original A PD	
	Convert to Injection	Plug	Back	□ Water D	Disposal		
EOG Resources, Inc. requests TVD, BHL and well name/num Change BHL to: 100 FSL & 20 Change TVD to: 12609'. Uppe Change will Name/Number to:	nber. 030' FWL sesw-30-25S-3: er Wolfcamp target.	3E 2H.>	or this well to r	efiect a chan	ge in		
14. I hereby certify that the foregoing is							
	Electronic Submission # For EOG RESOL mitted to AFMSS for proc	IRCES INCORF	ORATED, sent	to the Hobbs	-		
Name (Printed/Typed) RENEE JA				ATORY AN			
Simple (Floatenia S			Data 00/07/0	040			
Signature (Electronic S			Date 08/27/2				
	THIS SPACE FO	OR FEDERA	L OR STATE	OFFICE U	SE		
Approved By ZOTA STEVENS _			TitlePETROLE	EFR	Date 09/06/2018		
Conditions of approval, if any, are attached certify that the applicant holds legal or equivalent would entitle the applicant to condu	itable title to those rights in the	not warrant or subject lease	Office Hobbs				

Title 18 U.S.C. Section 1001 and Title 43 U.S.C. Section 1212, make it a crime for any person knowingly and willfully to make to any department or agency of the United States any false, fictitious or fraudulent statements or representations as to any matter within its jurisdiction.

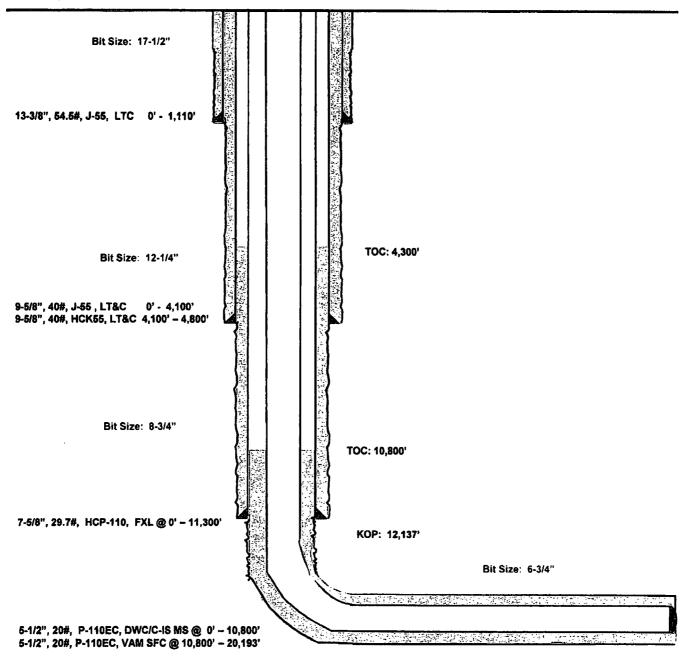


Audacious 19 Fed #722H Lea County, New Mexico

2150' FSL 1459' FWL Section 19 T-25-S, R-33-E

Proposed Wellbore Revised 7/27/18 API: 30-025-*****

KB: 3,487' GL: 3,462'



Lateral: 20,193' MD, 12,609' TVD Upper Most Perf: 2540' FSL & 2030' FWL Sec. 19 Lower Most Perf: 100' FSL & 2030' FWL Sec. 30 BH Location: 100' FSL & 2030' FWL

ation: 100' FSL & 2030' FW Section 30 T-25-S, R-33-E District I
1625 N. French Dr., Hobbs, NM 88240
Phone: (575) 393-6161 Fax: (575) 393-0720
District II
811 S. First St., Artesia, NM 88210
"home: (575) 748-1283 Fax: (575) 748-9720
istrict III
1000 Rio Brazos Road, Aztec, NM 87410
Phone: (505) 334-6178 Fax: (505) 334-6170
District IV
1220 S. St. Francis Dr., Sante Fe, NM 87505
Phone: (505) 476-3460 Fax: (505) 476-3462

State of New Mexico Energy, Minerals & Natural Resources Department OIL CONSERVATION DIVISION 1220 South St. Francis Dr. Santa Fe, NM 87505

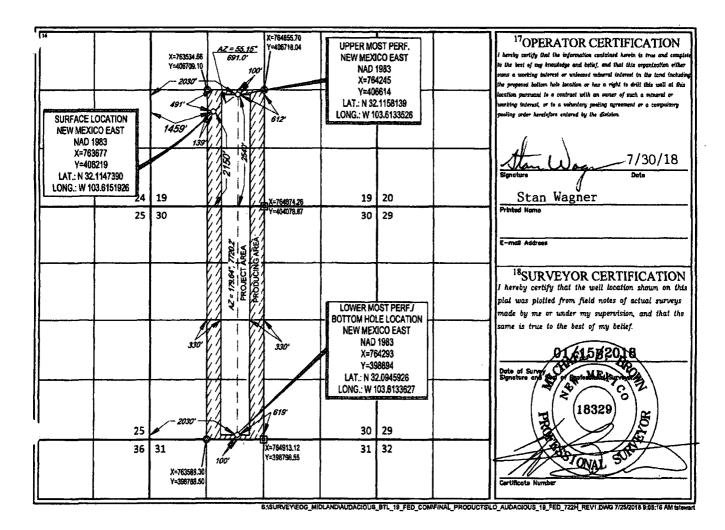
FORM C-102
Revised August 1, 2011
Submit one copy to appropriate
District Office

X AMENDED REPORT

WELL LOCATION AND ACREAGE DEDICATION PLAT

	API Number		98180	² Pool Code	WC-	-025 G-09 S2	^{Pool Name} 53309A; Upp	³ Pool Name 9A; Upper Wolfcamp					
⁴ Property C	ode			AUD	Property Na ACIOUS 19			1	Number 722H				
'ogrid i 7377	io.			EO	Operator Na		-	Elevation 3462'					
					¹⁰ Surface Loc	cation							
UL or lot no. K	Section 19	Township 25-S	Range 33-E	Lot Ida	Feet from the 2150'	North/South line SOUTH	Feet from the 1459'	East/West line WEST	County LEA				
UL or lot no.	Section	Township	Range	Lot Ida	Feet from the	North/South line	Feet from the	East/West line	Count				
N	30	25-S	33-E	-	100'	SOUTH	2030,	WEST	LEA				
Dedicated Acres 240.00	¹³ Joint or l	Infill 14Co	nsulidation Code	¹⁵ Order	· No.		, <u>, , , , , , , , , , , , , , , , , , </u>						

No allowable will be assigned to this completion until all interests have been consolidated or a non-standard unit has been approved by the division.



Inten		As Dril	led											
		5040												
													Well Number	
		urces, Ind	C.			1 .	-		Federal				722H	
		•												
Kick (Off Point	(KOP)				<u> </u>								
UL	Section	Township	Range	Lot	Feet	Т	From N	/S	Feet	Fron	n E/W	County		
K	19	25S	33E							1		Lea		
Latite	ude				Longitu	ıde						NAD		
	Take Poin							to.		1	- 5 /41			
UL K	Section 19	Township 25S	Range 33E	Lot	Feet 2540		From N. South	/5	Feet 2030	We	n E/W st	County		
Latitu	<u> </u>	<u> </u>	L		Longitu				ļ.:: <u></u>	1		NAD		
N 3	2.1158	139			W -1	03.6	1335	26				83		
UL N	Section 30	t (LTP) Township 25S	Range 33E	Lot	Feet 100	Sou	n N/S	Feet 203		E/W st	Count	у		
Latite N 3		926			-	Longitude NAD W -103.6133627 83								
N 32.0945926 W -103.6133627 83 Is this well the defining well for the Horizontal Spacing Unit? No														
Is this well an infill well? Yes														
	ng Unit.	ease provi	de API if :	availab	ele, Ope	rator N	Name a	ind v	vell numbe	r for I	Definir	ng well fo	r Horizontal	
)25-													
Ope	rator Nar	ne:				Prop	erty Na	ame:		Well Number				
		urces, Ind).			Auda	acious		708H					
						L							<u> </u>	

KZ 06/29/2018

<u>District I</u> 1625 N. French Dr., Hobbs, NM 88240 Phone: (575) 393-6161 Fax: (575) 393-0720 District II 811 S. First St., Artesia, NM 88210 Phone: (575) 748-1283 Fax: (575) 748-9720 District III 1000 Rio Bri 1000 Rio Brazos Rosd, Aztec, NM 87410 Phone: (505) 334-6178 Fax: (505) 334-6170 1220 S. St. Francis Dr., Sante Fe, NM 87505 Phone: (505) 476-3460 Fax: (505) 476-3462

Department
OIL CONSERVATION DIVISION
1220 South St. Francis Dr.
Sante Fe, NM 87505

ATION AND ACREAGE DEDICATION

Submit one copy to appropriate District Office

AMENDO

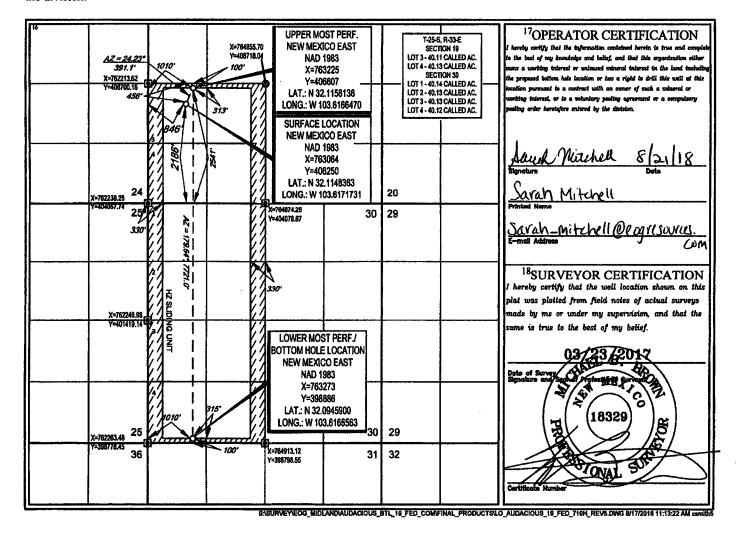
AMEN Energy, Minerals & Natural Resources

WELL LOCATION AND ACREAGE DEDICATION PLAT API Number 98180 G-09 \$253309A; Upper Wolfcamp 0-025-45646 Property Name Property Code 322220 **AUDACIOUS 19 FEDERAL** #710H Operator Name Elevation EOG RESOURCES, INC. 3463' ¹⁰Surface Location Feet from the North/South line East/West line Feet from the

Township UL or let no. Section Lot Idr Range 3 19 25-S 33-E 2186' SOUTH 846' WEST LEA

UL or lot no.	Section Township		Range	Lot Idn	Feet from the	North/South line	Feet from the	Enst/West line	County	
4	30	30 25-S 33-E		-	100'	SOUTH	1010'	WEST	LEA	
¹² Dedicated Acres 480.76	¹³ Joint or 1	afiil ¹⁴ Ci	enselidation Cod	o ^{IS} Orde	r No.			,		

No allowable will be assigned to this completion until all interests have been consolidated or a non-standard unit has been approved by the division.



Inten	t X	As Dril	led										
API #) 25-450) <u>4</u> 0								్టర)		
· J												Well Number	
1 '		urces, In	c			1	daciou		· y	/ K	10.	.O	722H
	O 110001	u1000, 111	.			1000			્રિપ			72211	
L										~~ <u>~</u>	<u>,Ç</u> V		1
										6	Y		
Kick C	Off Point	(KOP)											
UL	Section	Township	Range	Lot	Feet		From N	N/S	Feet	From	n E/W	County	
K	19	25S	33E		2587		South	1	1429	We	st	Lea	
Latitu					Longitu		-004					NAD	
32.	115941	12			-103	.615	281					83	
		. /											
First	Take Poin	it (FTP)											
UL	Section	Township	Range	Lot	Feet		From N		Feet		n E/W	County	
K	19	258	33E		2540	South 2030 We					st	Lea	
Latitu		20			Longitu		2526			NAD			
32.	115813	99			-103	.013	33526	<u> </u>	83				
Last T	ake Poin	t (LTP)											
UL	Section	Township	Range	Lot	Feet	Fro	m N/S	Feet	Fro	m E/W	Count		
N	30	25S	33E		100	1	South 2030					-,	
Latitu	ıde	L	1		Longitu	ıde					NAD		
32.0	094592	26			-103	03.6133627							
								_					
Is this	well the	defining v	vell for th	e Horiz	ontal S _l	pacin	g Unit?	<u> </u>	No				
			1		7								
Is this	well an i	infill well?		Yes	j								
		•									~ 61.		
		lease prov	ide API it a	availab	ile, Opei	rator	Name	and v	vell numt	per for	Definii	ng well fo	r Horizontal
Spacii	ng Unit.												
API#													
30-0)25-450)46				1							,
Ope	rator Nar	ne:					Property Name:						Well Number
EO	3 Resou	uces, Inc				Auc	laciou	s 19	Federa	ıl			710H
						1							l i

KZ 06/29/2018