<u>DISTRICT I</u> 1625 N. French Dr., Hobbs, NM 88240 Phone: (575) 393-6161 Fax: (575) 393-0720 DISTRICT II 811 S. First St., Artesia, NM 88210 Phone: (575) 748-1283 Fax: (575) 748-9720 DISTRICT III 1000 Rio Brazos Road, Aziec, NM 87410 Phone: (505) 334-6178 Fax: (505) 334-6170 DISTRICT IV 1220 S. St. Francis Dr., Santa Fe, NM 87505 Phone: (505) 476-3460 Fax: (505) 476-3462

Section

UL or lot no.

## State of New Mexico

Energy, Minerals & Natural Resources Departments OCD
OIL CONSERVATION DIVISIONO OCT 0 4 2018

Form C-102 Revised August 1, 2011 Submit one copy to appropriate District Office


DISTRICT III 1000 Rio Brazos Road, Aztec, NM 87410 Phone: (505) 334-6178 Fax: (505) 334-6170 DISTRICT IV 1220 S. St. Francis Dr., Santa Fe, NM 87505 Phone: (505) 476-3460 Fax: (505) 476-3462			1220 South St. Francis Dr.  Santa Fe, NM 87505  WELL LOCATION AND ACREAGE DEDICATION PLAT  1Pool Code  1220 South St. Francis Dr.  O 4 2016  AMENDED REPORT								
			WELL	LOCATI	ON AND	ACREAGE	DEDIC	ATION	PLAT		
30-0	API Numb 25-449			<sup>1</sup> Pool ( 60240	Code	Tubb Oil	& Gas	(Oil)	Pool Name		
	Property Code 314022 Enco			ncore M State							
	70GRID No. 370080 Breit			*Operator Name reitburn Operating LP							
					10Surfac	e Location					
UL or lot no.	Section	Township	Range	Lot Idn	Feet from the	North/South lin	e Feet	from the	East/West line	County	
A	29	22 S	37 E		660'	North	6	60'	East	Lea	

<sup>11</sup>Bottom Hole Location If Different From Surface North/South line Feet from the Lot Idn Feet from the Rast/West line County

<sup>12</sup>Dedicated Acres "Consolidation Code Ujoint or Infill <sup>15</sup>Order No.

Township

No allowable will be assigned to this completion until all interests have been consolidated or a non-standard unit has been approved by the division.



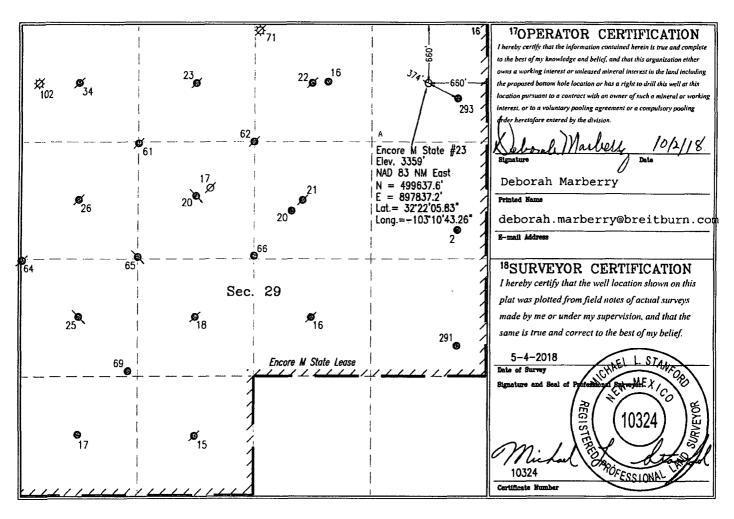
Eunice 4.9 Miles \_\_S\( Of \_ \_ , New Mexico. File No. A-12220\_1 DISTRICT I 1625 N. French Dr., Hobbs, NM 88240 Phone: (575) 393-6161 Fax: (575) 393-0720 DISTRICT II 811 S. First St., Artesia, NM 88210 Phone: (575) 748-1283 Fax: (575) 748-9720 DISTRICT III 1000 Rio Brazos Road, Aztec, NM 87410 Phone: (505) 334-6178 Fax: (505) 334-6170 DISTRICT IV 1220 S. St. Francis Dr., Santa Fe, NM 87505 Phone: (\$05) 476-3460 Fax: (\$05) 476-3462

## State of New Mexico Energy, Minerals & Natural Resources Department OIL CONSERVATION DIVISION 1220 South St. Francis Dr. Santa Fe, NM 87505 Form C-102 Revised August 1, 2011 Submit one copy to appropriate District Office

WELL LOCATION AND ACREAGE DEDICATION PLAT

<sup>1</sup> API Number <sup>1</sup> Pool Code 30-025-44966 6660						Blinebry	Oil & Gas	<sup>3</sup> Peol Name (Oil)	
4Property Code 5Pr 314022 Encore M State						perty Name		ewell Number 23	
<sup>7</sup> OGRID No. 370080 Breitburn Operating LP						perator Name			°Elovation 3359'
		***			<sup>10</sup> Surface	Location			
UL or lot no.	Section	Township	Range	Lot kin	Feet from the	North/South line	Feet from the	East/West line	County
A	29	22 S	37 E		660'	North	660'	East	Lea
			<sup>11</sup> Bott	om Hol	e Location	If Different F	rom Surface	;	
UL or lot no.	Section	Township	Range	Lot kin	Feet from the	North/South line	Feet from the	East/West line	County
<sup>2</sup> Dedicated Acre	s UJoint o	r Infill H	Consolidation (	code <sup>15</sup> 0:	der No.	<u> </u>			

No allowable will be assigned to this completion until all interests have been consolidated or a non-standard unit has been approved by the division.



Eunice \_ , New Mexico. \_<u>4.9</u>\_\_ Miles \_\_SW\_\_ of \_\_

File No. A-12220\_1 <u>DISTRICT 1</u> 1625 N. French Dr., Hobbs, NM 88240 Phone: (575) 393-6161 Fax: (575) 393-0720 DISTRICT II 811 S. First St., Artesia, NM 88210 Phone: (575) 748-1283 Fax: (575) 748-9720 DISTRICT III 1000 Rio Brazos Road, Aztec, NM 87410 Phone: (505) 334-6178 Fax: (505) 334-6170 1220 S. St. Francis Dr., Santa Fe, NM 87505 Phone: (505) 476-3460 Fax: (505) 476-3462

## OCI OF LIVED State of New Mexico Energy, Minerals & Natural Resources Department OIL CONSERVATION DIVISION 1220 South St. Francis Dr. Santa Fe, NM 87505


Form C-102 Revised August 1, 2011 Submit one copy to appropriate District Office

☐ AMENDED REPORT

WELL LOCATION AND ACREAGE DEDICATION

30-0	*API Numb 25-449		6:	2700	1 Code	Wantz;	Abo	<sup>3</sup> Pool Name		
Property Code 314022 Encore M State						<sup>6</sup> Property Name				
70GRID No. 370080 Breitburn Operating LP						erator Name			Elevation 3359	
				•	<sup>10</sup> Surface	Location				
UL or lot no.	Section	Township	Range	Lot Idn	Feet from the	North/South line	Feet from the	East/West line	County	
A	29	22 S	37 E		660'	North	660'	East	Lea	
			11Bott	om Hol	e Location I	f Different F	rom Surface	)		
UL or lot no.	Section	Township	Range	Lot Idn	Feet from the	North/South line	Feet from the	East/West line	County	
<sup>11</sup> Dedicated Acre	s <sup>13</sup> Joint c	r Infill 14	Consolidation (	ode 150	der No.			•		

No allowable will be assigned to this completion until all interests have been consolidated or a non-standard unit has been approved by the division.



<u>DISTRICT I</u> 1625 N. French Dr., Hobbs, NM 88240 Phone: (575) 393-6161 Fax: (575) 393-0720 DISTRICT II 811 S. First St., Artesia, NM 88210 Phone: (575) 748-1283 Fax: (575) 748-9720 DISTRICT III 1000 Rio Brazos Road, Aztec, NM 87410 Phone: (505) 334-6178 Fax: (505) 334-6170 DISTRICT IV 1220 S. St. Francis Dr., Santa Fe, NM 87505 Phone: (505) 476-3460 Fax: (505) 476-3462

## State of New Mexico Energy, Minerals & Natural Resources Department

OIL CONSERVATION DIVISION 1220 South St. Francis Dr. Y


Santa Fe, NM 87505

Form C-102
Revised August 1, 2011
Submit one copy to appropriate
District Office

AMENDED REPORT Form C-102

			WETT	LUCAT		ACREAGE D	EDICATION	PLAT	
30-0	1API Numb 25-449		1	<b>²₽∞</b> 9190	l Code	Drinkar	đ	<sup>3</sup> Pool Name	
Property Code 314022 Encore				State	Well Number 23				
7 <b>0GR</b> 37008	D No.	В	reitburn	*Operator Name urn Operating LP					°Elevation 3359'
					<sup>10</sup> Surfac	e Location			
UL or lot no.	Section	Township	Range	Lot ldn	Feet from the	North/South line	Feet from the	East/West line	County
A	29	22 S	37 E		660'	North	660'	East	Lea
			11Bott	om Hol	e Location	If Different F	rom Surface	2	
UL or lot no.	Section	Township	Range	Lot ktn	Feet from the	North/South line	Feet from the	East/West line	County
<sup>12</sup> Dedicated Acre	s <sup>13</sup> Joint c	or Infill 14	  Consolidation (	Code 150	rder No.				

No allowable will be assigned to this completion until all interests have been consolidated or a non-standard unit has been approved by the division.



4.9	Miles	SW	of	Eunice	New	Mexico.