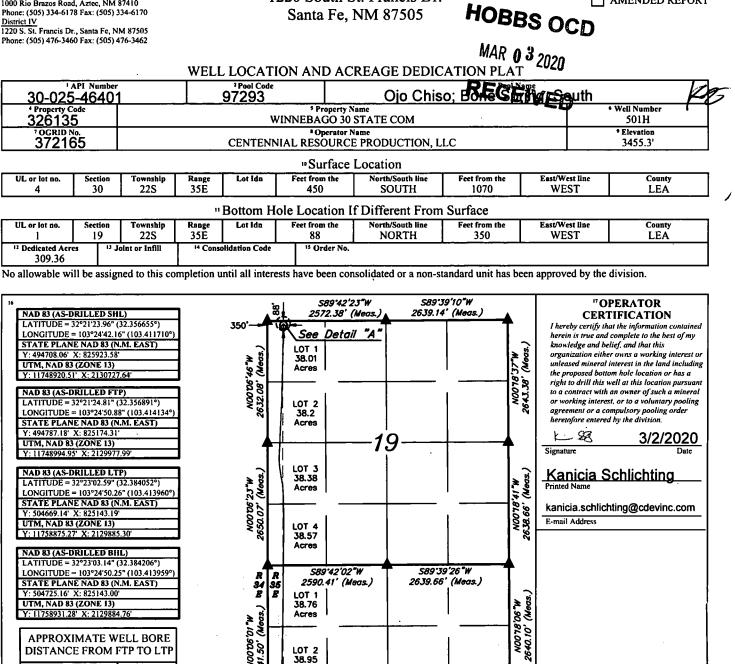
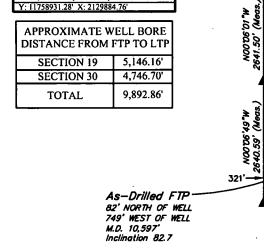
District I 1625 N. French Dr., Hobbs, NM 88240 Phone: (575) 393-6161 Fax: (575) 393-0720 District II 811 S. First St., Artesia, NM 88210 Phone: (575) 748-1283 Fax: (575) 748-9720 District III 1000 Rio Brazos Road, Aztec, NM 87410 Phone: (505) 334-6178 Fax: (505) 334-6170 District IV 1220 S. St. Francis Dr., Santa Fe, NM 87505 Phone: (505) 476-3460 Fax: (505) 476-3462

State of New Mexico Energy, Minerals & Natural Resources Department OIL CONSERVATION DIVISION 1220 South St. Francis Dr.

Form C-102 Revised August 1, 2011 Submit one copy to appropriate **District Office**

AMENDED REPORT





AS-DRILLED FTP/LTP

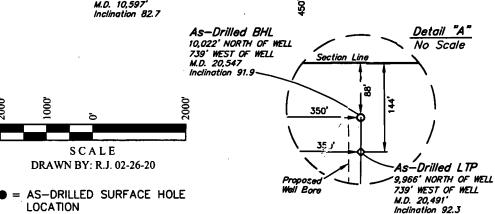
AS-DRILLED BOTTOM

= SECTION CORNER LOCATED

HOLE LOCATION

٥

0 =



LOT 2 38.95

Acres

LOT 3 39.15 Acres

1070'

"SURVEYOR CERTIFICATION I hereby certify that the well location shown on this plat was plotted from field notes of actual surveys made by me or under my more interest that the same is two and supervision, and that the same is true and correct to the best of my belief. December 17, 2019 Date of Survey Signature and Seal of Professional Surveyor:



.

 NOTE:

 • Distances teferenced on plat to section lines are perpendicular.

 • Basis of Bearing is a Transverse Mercator Projection with a Central Meridian
Distances referenced on plat to section lines are perpendicular. Basis of Bearing is a Transverse Mercator Projection with a Central Meridian of W103*53V0" (NAD 83) Wellbore data provided by CENTENNIAL RESOURCE PRODUCTION, LLC Proposed wellbore runs along the west 330' setback boundary.

30

LOT 4 39.34 Acres

ŚHL

AS-DRILLED

STATE COM

Elev. Graded

501H

589'39'46"W - 5248.33' (Meas.)

WINNEBAGO 30

Ground = <u>3455.3'</u>

NOOT8'30"W 2640.50' (Meas.