Submit Copy To Appropriate D	istrict Office	State of New N	fexico	•:	Form C-103
<u>District 1</u> - (575) 393-6161	HOBBS OCD	, Minerals and Na	itural Resources	·	Revised July 18,2013
1625 N. French Dr., Hobbs, NM 8 <u>District II</u> - (575) 748-1283	HOBBS OCU	CONGERNATIO	N DH HOYON	WELL API NO. 30-025	i-06382
811 S. First St., Artesia, NM 882		CONSERVITIO	I DI VIDIOI	5. Indicate Type of Le	
<u>Disrtict III - (</u> 505) 334-6178 1000 Rio Brazos Rd. Aztec, NM	87410 MAY 1 5 2020	1220 South St. Fra	ancis Dr.	STATE	FEE 🗸
<u>District IV -</u> (505) 476-3460 1220 S. St. Francis Dr., Santa Fe,		Santa Fe, NM	37505	6. State Oil & Gas Lea	ise No.
SUN	NDRY NOTICES AND REPO	ORTS ON WELLS		7. Lease Name or Unit	Agreement Name
(DO NOT USE THIS FORM FO	R PROPOSALS TO DRILL OR DEI	EPEN OR PLUG BACK T			Glenn
RESERVIOR. USE "APPLICATION FOR PERMIT" (FORM C-101) FOR SUCH PROPOSALS.)				8. Well Number	
1. Type of Well: Oil Well Gas Well Other 2. Name of Operator				9. OGRID Numer	3
Apache Corporation				8	73
3. Address of Operator 303 Veterans Airpark Lane, Ste. 3000, Midland, TX 79705			10. Pool Name or Wildcat Wantz; Abo (62700)		
4. Well Location	and Ampark Euric, Otc. 00	oo, imalana, 1777		T Walle, Al	00 (02700)
Unit Letter	A : 3546		N line and	330 feet from t	E line
Section	Township 11. Elevation (Show whether DR, R		NMPM (County LEA
		3493' (<u> </u>	
	12. Check Appropriate I	Box To Indicate Na	ture of Notice, R	eport, or Other Data	
NOTIC	E OF INTENTION TO:	1 :	SUE	SEQUENT REPORT	OF:
PERFORM REMEDIAL WO		= 1	EDIAL WORK		G CASING 🔲
TEMPORARILY ABANDOI PULL OR ALTER CASING	=	= 1	MENCE DRILLING ING/CEMENT JOB		
DOWNHOLE COMMINGLE					1111
CLOSED-LOOP SYSTEM			FD:		. [
OTHER:	or completed operations. (☐ OTH		d give pertinent dates	including estimated
	posed work.) SEE RULE 1				·· ·
proposed completion or	recompletion.		•		
10.00	::.	•		. :	
		. :			
			•		
	proposes to P&A the abo	the state of the s		•	• •
De usea to	r all fluids from this wellk	ore and disposed	or required by	JCD Rule 19.15.17.14	NIVIAC.
· .					
Spud Date:		Rig	Release Date:		
				•	
I hereby certify that the	information above is true a	and complete to the	best of my know	ledge and belief.	: .:
	H		•		:
SIGNATURE	Lunn Beuh	TITLE S	r. Reclamation F	oreman DATE _	5/12/20
Type or print name	Guinn Burks	E-mail add qui	nn hurks@anach	ecorp.com PHONE:	432-556-9143
For State Use Only			m.bamo s apaon	<u> </u>	102,000 0 110
		7 .		A	
APPROVED BY:	None Just	TITLE (0 I	H DATE	5-15-20
APPROVED BY: Conditions of Approval (if	any):	TITLE	<u> </u>	 	5-15-20
	Aluy Jub	_TITLE	<u> </u>	DATE :	5-15-20
	Xerry Jub	_TITLE	<u>6</u> 1	DATE	5-15-20
	Alwy Jub	TITLE (C)		DATE 1	5-15-20



 LEASE NAME
 Taylor Glenn

 WELL #
 3

 API #
 30-025-06382

 COUNTY
 LEA

0

17 1/2" Hole 13 3/8" 48# @ 219' w/ 250 sx CIRC to surf

822

1645

2467

11" Hole 8 5/8" 32# @ 3150' w/ 2000 sx CIRC to surf

4112

3290

4934

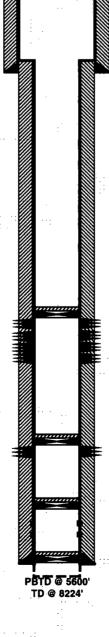
5757

6579

7402

8224

7 7/8" Hole 5 1/2" 15.5/17# @ 8102' w/ 870 sx CIRC to 2995' Open Hole from 8102'-8224'



CIBP @ 5600' w/ 35' cmt Blinebry perfs @ 5646'-6045' - sqzd w/ 300 sx cmt

CIBP @ 7050' w/ 35' cmt Abo perfs @ 7114'-7269' (suspended)

CIBP @ 7490' w/ 35' cmt

Casing leak @ +/- 7750'

CIBP @ 8055' w/ 20' cmt



FACENAME	Tarday Olassa	
EASE NAME	Taylor Glenn	
WELL#	. 3	
API#	30-025-06382	
COUNTY	LEA	

PROPOSED PROCEDURE

PHS CIRC TO SWIF-

(Surf Shoe & Water Board)

3. PUH & spot 60 sx Class "C" cmt from 1080'-850', WOC/TAG (Top of Salt)

2. PUH & spot 85 sx Class "C" cmt from 3200'-2740', WOC/TAG (Top of Liner, Shoe Plug, & Base of Salt)

1. MIRU P&A rig. RIH w/ tbg & verify CIBP @ 5600', CIRC w/ MLF & sot 25 sx Class "C" cmt from 5600'-5350' (CIBP over Blinebry perfs)

CIBP @ 5600' w/ 35' cmt Blinebry perfs @ 5646'-6045' - sqzd w/ 300 sx cmt

CIBP @ 7050! w/ 35! cmt Abo perfs @ 7114'-7269' (suspended)

CIBP @ 7490' w/ 35' cmt

Casing leak @ +/- 7750'

CIBP @ 8055' w/ 20' cmt

17 1/2" Hole 13 3/8" 48# @ 219' w/ 250 sx CIRC to surf

822

0

1645

2467

11" Hole 8 5/8" 32# @ 3150¹ w/ 2000 sx CIRC to surf 3290

4934

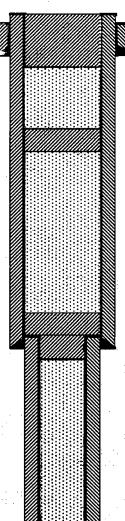
6579


7402

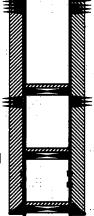
7 7/8" Hole 5 1/2" 15.5/17# @ 8102' w/ 870 sx CIRC to 2995' Open Hole from 8102'-8224'

8224

PBYD @ 5600' TD @ 8224'







CONDITIONS OF APPROVAL FOR PLUGGING AND ABANDONMENT OCD - Southern District

The following is a guide or checklist in preparation of a plugging program, this is not all inclusive and care must be exercised in establishing special plugging programs in unique and unusual cases, Notify NMOCD District Office I (Hobbs) at (575)-263-6633 at least 24 hours before beginning work. After MIRU rig will remain on well until it is plugged to surface. OCD is to be notified before rig down.

Company representative will be on location during plugging procedures.

- 1. A notice of intent to plug and abandon a wellbore is required to be approved before plugging operations are conducted. A cement evaluation tool is required in order to ensure isolation of producing formations, protection of water and correlative rights. A cement bond log or other accepted cement evaluation tool is to be provided to the division for evaluation if one has not been previously run or if the well did not have cement circulated to surface during the original casing cementing job or subsequent cementing jobs. Insure all bradenheads have been exposed, identified and valves are operational prior to rig up.
- 2. Closed loop system is to be used for entire plugging operation. Upon completion, contents of steel pits are to be hauled to a permitted disposal location.
- 3. Trucking companies being used to haul oilfield waste fluids to a disposal commercial or private- shall have an approved NMOCD C-133 permit. A copy of this permit shall be available in each truck used to haul waste products. It is the responsibility of the operator as well as the contractor, to verify that this permit is in place prior to performing work. Drivers shall be able to produce a copy upon request of an NMOCD Field inspector.
- Filing a subsequent C-103 will serve as notification that the well has been plugged.
- 5. A final C-103 shall be filed (and a site inspection by NMOCD Inspector to determine if the location is satisfactorily cleaned, all equipment, electric poles and trash has been removed to Meet NMOCD standards) before bonding can be released.
- 6. If work has not begun within 1 Year of the approval of this procedure, an extension request must be file stating the reason the well has not been plugged.
- 7. Squeeze pressures are not to exceed 500 psi, unless approval is given by NMOCD.
- 8. Produced water will not be used during any part of the plugging operation.
- 9. Mud laden fluids must be placed between all cement plugs mixed at 25 sacks per 100 bbls of water.
- 10. All cement plugs will be a minimum of 100' in length or a minimum of 25 sacks of cement, whichever is greater. 50' of calculated cement excess required for inside casing plugs and 100% calculated cement excess required on outside casing plugs.
 - 11. Class 'C' cement will be used above 7500 feet.
- 12. Class 'H' cement will be used below 7500 feet.
- 13. A cement plug is required to be set 50' above and 50' below, casing stubs, DV tools, attempted casing cut offs, cement tops outside casing, salt sections and anywhere the casing is perforated, these plugs require a 4 hour WOC and then will be tagged
- 14. All Casing Shoes Will Be Perforated 50' below shoe depth and Attempted to be Squeezed, cement needs to be 50' above and 50' Below Casing Shoe inside the Production Casing.
- 16. When setting the top out cement plug in production, intermediate and surface casing, wellbores should remain full at least 30 minutes after plugs are set
- 17. A CIBP is to be set within 100' of production perforations, capped with 100' of cement, WOC 4 hours and tag.
- 18. A CIBP with 35' of cement may be used in lieu of the 100' plug if set with a bailer. This plug will be placed within 100' of the top perforation, (WOC 4 hrs and tag).

- 19. No more than 3000' is allowed between cement plugs in cased hole and 2000' in open hole.
- 20. Some of the Formations to be isolated with cement plugs are: These plugs to be set to isolate formation tops
- A) Fusselman
- B) Devonian
- C) Morrow
- D) Wolfcamp
- E) Bone Springs
- F) Delaware
- G) Any salt sections
- H) Abo
- I) Glorieta
- J) Yates.
- K) Potash---(In the R-111-P Area (Potash Mine Area),

A solid cement plug must be set across the salt section. Fluid used to mix the cement shall be saturated with the salts that are common to the section penetrated and in suitable proportions, not more than 3% calcium chloride (by weight of cement) will be considered the desired mixture whenever possible, woe 4 hours and tag, this plug will be SO' below the bottom and 50' above the top of the Formation.

21. If cement does not exist behind casing strings at recommended formation depths, the casing can be cut and pulled with plugs set at recommended depths. If casing is not pulled, perforations will be shot and cement squeezed behind casing, woe and tagged. These plugs will be set SO' below formation bottom to 50' above formation top inside the casing

DRY HOLE MARKER REQ.UIRMENTS

The operator shall mark the exact location of the plugged and abandoned well with a steel marker not less than four inches in diameter, 3' below ground level with a plate of at least 1/4" welded to the top of the casing and the dry hole marker welded on the plate with the following information welded on the dry hole marker:

- 1. Operator name
- 2. Lease and Well Number
- 3. API Number
- 4. Unit letter
- 5. Quarter Section (feet from the North, South, East or West)
- 6. Section, Township and Range
- 7. Plugging Date
- 8. County

SPECIAL CASES -----AGRICULTURE OR PRARIE CHICKEN BREEDING AREAS

In these areas, a below ground marker is required with all pertinent information mentioned above on a plate, set 3' below ground level, a picture of the plate will be supplied to NMOCD for record, the exact location of the marker (longitude and latitude by GPS) will be provided to NMOCD (We typically require a current survey to verify the GPS)

SITE REMEDIATION DUE WITHIN ONE YEAR OF WELL PLUGGING COMPLETION