<u>District I</u> 1625 N. French Drive, Hobbs, NM 88240 <u>District II</u> 811 S. First St., Artesia, NM 88210

811 S. First St., Artesia, NM 88210

<u>District III</u>
1000 Rio Brazos Road, Aztec, NM 87410

<u>District IV</u>
1220 S. St Francis Dr, Santa Fe, NM 87505

State of New Mexico
Energy, Minerals and Natural Resources Department

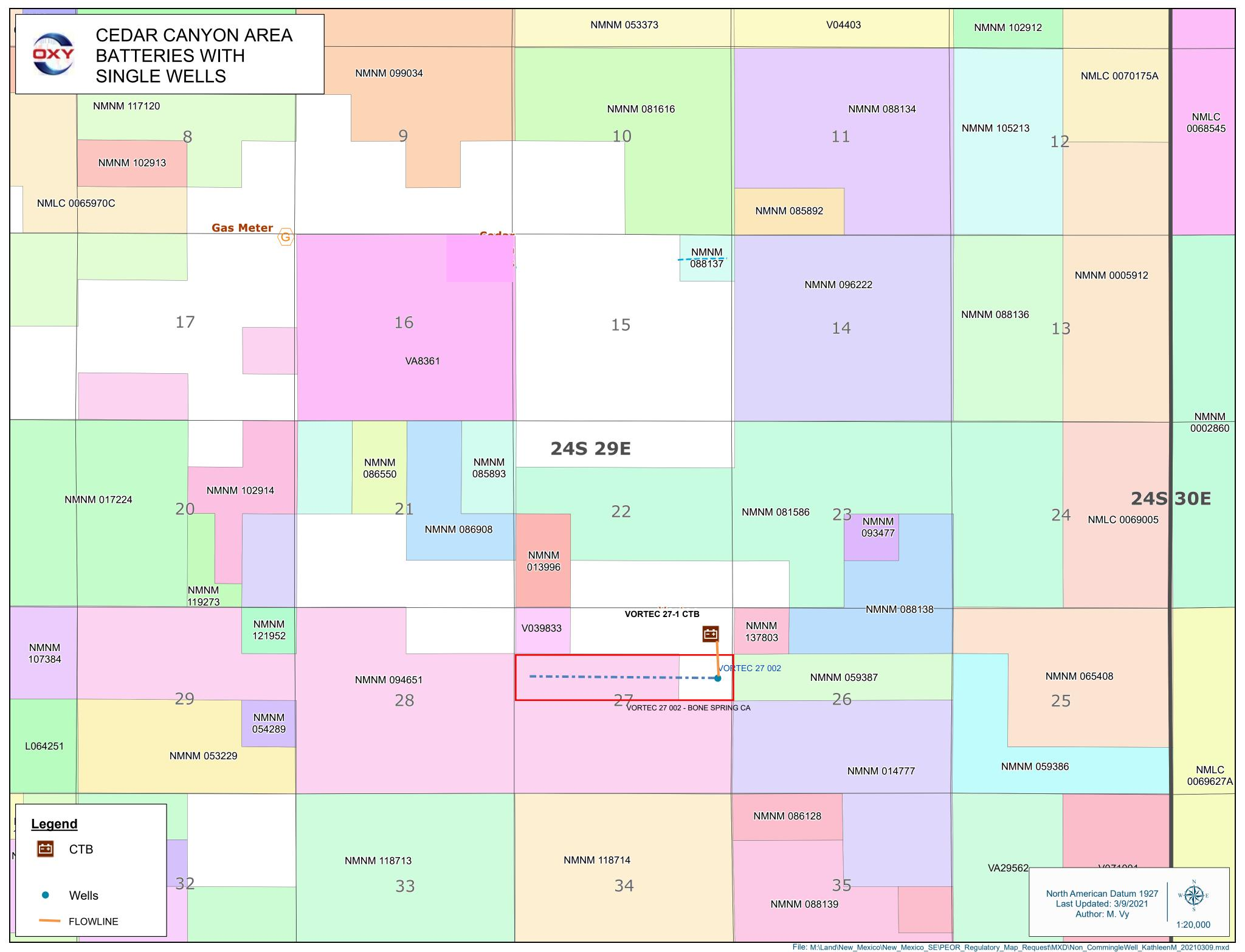
Form C-107-B Revised August 1, 2011

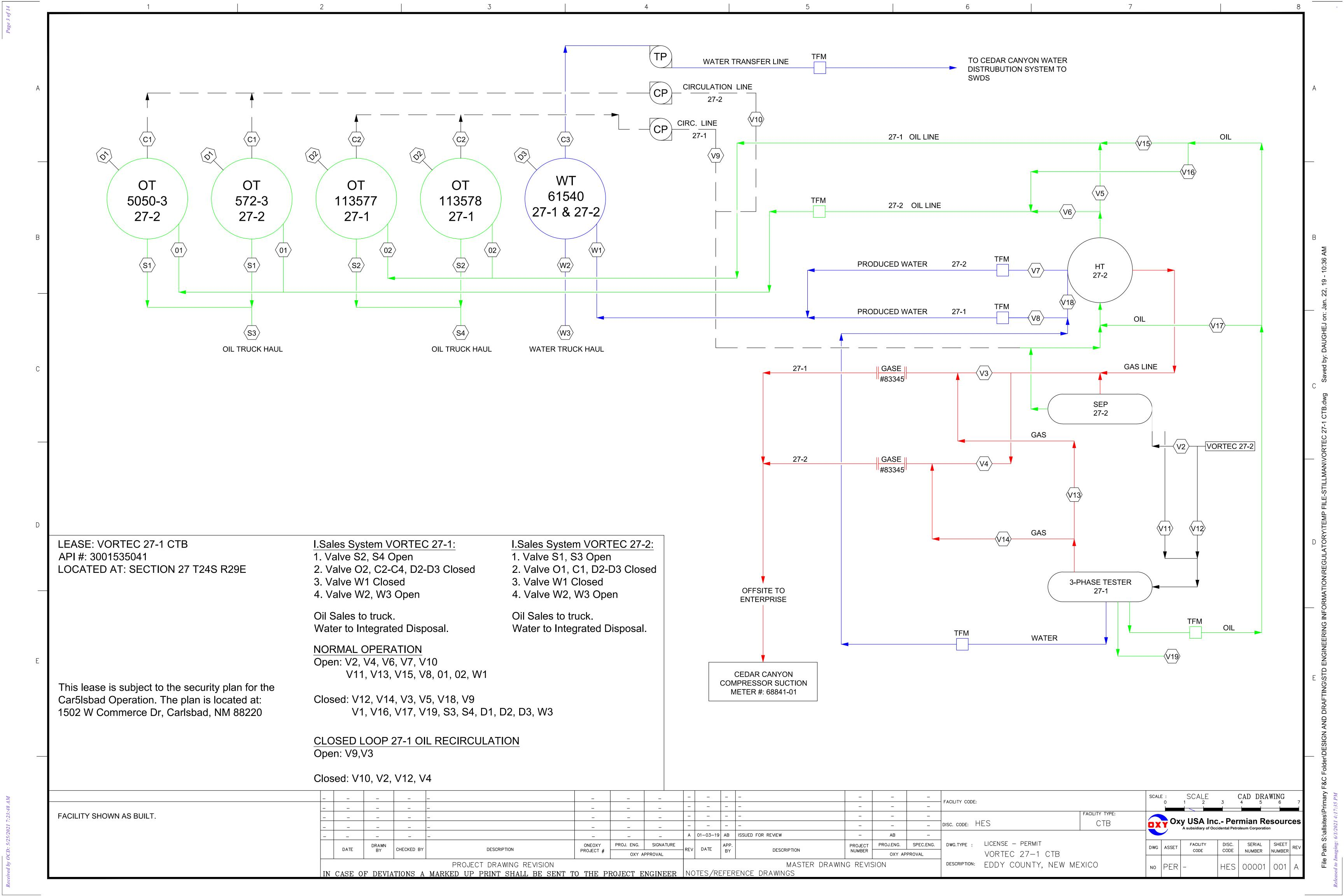
### OIL CONSERVATION DIVISION

1220 S. St Francis Drive Santa Fe, New Mexico 87505 Submit the original application to the Santa Fe office with one copy to the appropriate District Office.

	ATION FOR SURFACE	COMMINGLING	(DIVERSE	OWNERSHIP)	
OPERATOR NAME:	OXY USA INC	N. 55010			
OPERATOR ADDRESS:	PO BOX 4294, HOUSTON, T	X, 77210			
APPLICATION TYPE:	a		a		
_	e Commingling Pool and Lease Co		Storage and Measur	rement (Only if not Surface	e Commingled)
LEASE TYPE: Fe				\ 1 \ \\ \	
	isting Order? Yes No I anagement (BLM) and State Lan				ingling
		OL COMMINGLIN ets with the following in			
(1) Pool Names and Codes	Gravities / BTU of Non-Commingled Production	Calculated Gravities / BTU of Commingled Production		Calculated Value of Commingled Production	Volumes
				-	
				-	
		_		-	
				-	
(2) Are any wells producing a	at top allowables? Yes No				
(4) Measurement type:	een notified by certified mail of the production    Other (Specify) se the value of production?    Yes		Yes No.	ing should be approved	
		ASE COMMINGLING ts with the following in			
(3) Has all interest owners bee	ne source of supply?	No	□Yes □N	lo	
	` /	d LEASE COMMIN			
(1) Complete Sections A and		ets with the following in	niormation		
		TORAGE and MEA			
(1) I II 1 2 2		eets with the following	information		
<ul><li>(1) Is all production from san</li><li>(2) Include proof of notice to</li></ul>	11.7 — —	No			
	(E) ADDITIONAL INFO	ORMATION (for all	application ty	ypes)	
	Please attach shee	ets with the following in		· <b>-</b> · · ·	
(2) A plat with lease boundar	acility, including legal location. ries showing all well and facility loca Well Numbers, and API Numbers.	tions. Include lease number	ers if Federal or Sta	ate lands are involved.	
I hereby certify that the information	ation above is true and complete to th	e best of my knowledge an	d belief.		
SIGNATURE: Kathl	een Moneny	TITLE:REGULATORY	ENGINEER I	DATE:4/26/2021	
TYPE OR PRINT NAME_KA	U		TELEPHONE NO	D.:713-366-5109	
E-MAIL ADDRESS: KATH	ILEEN_MOWERY@OXY.COM				

Page 2 of







April 23, 2021

### Re: Off Lease Measurement Application for Well at Vortec 27-1 CTB

Section 27, T24S R29E, Eddy County

Vortec 27 002: 30-015-35492

To Whom It May Concern:

OXY USA INC., as Operator, will be filing an application with the New Mexico Oil Conservation Division for approval of an Off Lease Measurement permit for the well listed above. This letter serves to notice you that OXY USA INC is the only Working Interest Owner for these wells.

Best Regards,

OXY USA INC.

Peter Van Liew

Senior Land Negotiator

### [EXTERNAL] Well Name: VORTEC 27, Well Number: 2, Notification of Sundry Received



AFMSS <blm-afmss-notifications@blm.gov>

To Mowery, Kathleen S

 $\bigcirc$  If there are problems with how this message is displayed, click here to view it in a web browser.

Phish Alert

WARNING - This message is from an EXTERNAL SENDER - be CAUTIOUS, particularly with links and attachments.

### The Bureau of Land Management

### Notice Of Intent Receipt

Operator Name: OXY USA INCORPORATED

Well Name: VORTEC 27

Well Number: 2

US Well Number: 300153549200\$1

Sundry ID: 2158491

The BLM received your Notice Of Intent, Off-lease Measurement/Storage sundry on 04/26/2021. This is to notify you that we are processing your sundry.

You may contact the field office if you have any questions.

If we need more information we will contact you. Thank you.

This notification is automatically generated. Please do not reply to this message as this account is not monitored.

6

### State of New Mexico

Energy, Minerals and Natural Resources Department

DISTRICT I 1625 N. PRIENCH DR., BOBBS, NW 86240

Form C-102 Revised October 12, 2005 Submit to Appropriate District Office

**▼ DISTRICT II** 1301 W. GRAND AVENUE, ARTESIA, NW 88210

DISTRICT IV

OIL CONSERVATION DIVISION 1220 SOUTH ST. FRANCIS DR. Santa Fe. New Mexico 87505

State Lease - 4 Copies Fee Lease - 3 Copies

DISTRICT III 1000 Rio Brazos Rd., Axtec, NM 87410

WELL LOCATION AND ACREAGE DEDICATION PLAT

☐ AMENDED REPORT

1220 S. ST. FRANCIS DR., SANTA FE, NM 8750	6 WELL LOCATION AND A	CREAGE DEDICATION FLAT	☐ AMENDED REPORT
API Number	Pool Code	Pool Name	_
	96473	PIERCE CROSSING-BONE SPRI	NG. East
Property Code	Proper	ty Name	Well Number
	VORTE	CC 27	2
OGRID No.	Operate	or Name	Elevation
017891	POGO PRODUC	CING COMPANY	2915′

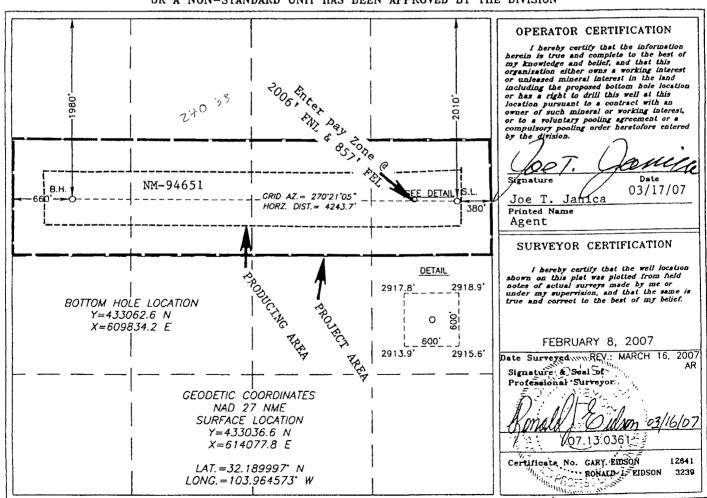
Surface Location

UL or lot No	. Section	Township	Range	Lot 1dn	Feet from the	North/South line	Feet from the	Bast/West line	County
Н	27	24-S	29-E		2010	NORTH	380	EAST	EDDY

Bottom Hole Location If Different From Surface

UL or lot No.	Section	Township	Range	Lot Idn	Feet from the	North/South line	Feet from the	East/West line	County
Ε	27	24-S	29-E		1980	NORTH	660	WEST	EDDY
Dedicated Acres Joint or Infill Consolidation Code Order No.									
160									

NO ALLOWABLE WILL BE ASSIGNED TO THIS COMPLETION UNTIL ALL INTERESTS HAVE BEEN CONSOLIDATED OR A NON-STANDARD UNIT HAS BEEN APPROVED BY THE DIVISION



# DEPARTMENT OF THE INTERIOR BUREAU OF LAND MANAGEMENT CASE RECORDATION (MASS) Serial Register Page

Run Date/Time: 4/20/2021 6:44 AM (MASS) Serial Register Page Page 1 Of 4

01 02-25-1920;041STAT0437;30USC181 Case Type 318310: O&G COMMUNITZATION

**AGRMT** 

Commodity 410: NATURAL GAS Case Disposition: AUTHORIZED

Total Acres:

Serial Number

160.000 NMNM 126644

Case File Juris: CARLSBAD FIELD OFFICE

Serial Number: NMNM-- 126644

Name & Address					Int Rel	% Interest
OXY USA INC	PO BOX 4294	HOUSTON	TX	772104294	OPERATOR	100.000000000
BLM CARLSBAD FO	620 E GREENE ST	CARLSBAD	NM	88220	OFFICE OF RECORD	0.000000000

Mer Twp Rng Sec SType Nr Suff Subdivision District/ Field Office County Mgmt Agency

23 0240S 0290E 027 ALIQ S2N2; CARLSBAD FIELD OFFICE EDDY BUREAU OF LAND MGMT

Relinquished/Withdrawn Lands Serial Number: NMNM-- 126644

Serial Number: NMNM-- 126644

Act Date	Act Co	de Action Txt	Action Remarks	Pending Off	
05/06/2007	654	AGRMT PRODUCING			
05/06/2007	658	MEMO OF 1ST PROD-ACTUAL			
11/01/2007	516	FORMATION	BONE SPRING		
11/01/2007	525	ACRES-NONFEDERAL	40.00;25.00% FEE		
11/01/2007	526	ACRES-FED INT 100%	120.00;75.00%		
11/01/2007	868	EFFECTIVE DATE	VORTEC FED COM 27-2H		
05/19/2011	387	CASE ESTABLISHED			
05/23/2011	334	AGRMT APPROVED			

Line Number	Rema	ark Text			Serial Number: NMNM 126644
0001	RECA	APITULATION EFFECT	FIVE 11/01/2007		
0002	TR#	LEASE SERIAL#	AC COMMITTED	%INTEREST	
0003	1	FEE	40	25.00	
0004	2	NM-94651	120	75.00	
0005	TOTA	ΔL	160	100.00	

NO WARRANTY IS MADE BY BLM FOR USE OF THE DATA FOR PURPOSES NOT INTENDED BY BLM

		T =		
RECEIVED:	REVIEWER:	TYPE:	APP NO:	
	- Geolog	ABOVE THIS TABLE FOR OCC CO OIL CONSERV gical & Engineerin Francis Drive, San	<b>/ATION DIVISIO</b> I g Bureau –	
	ADMINIST	RATIVE APPLICAT	ION CHECKLIST	
THIS	CHECKLIST IS MANDATORY FOR REGULATIONS WHICH	ALL ADMINISTRATIVE APPLIC REQUIRE PROCESSING AT TH		
Applicant: OXY US	SA INC		OG	RID Number: 16696
Well Name: <u>VORT</u>				30-015-35492
Pierce crossi	ING; BONE SPRING, EAST		Poo	I Code: 96473
SUBMIT ACCUR	ATE AND COMPLETE IN	NFORMATION REQUINDICATED BEL		S THE TYPE OF APPLICATION
A. Location	ICATION: Check those n - Spacing Unit - Simu NSL \square NSP	ultaneous Dedicatio	on _	∃sd
[1] Com [	one only for [1] or [11]  nmingling – Storage – I  DHC □CTB □  ction – Disposal – Pres:  WFX □PMX □	PLC ∐PC ∐( sure Increase - Enh	OLS OLM lanced Oil Recove EOR PPR	very FOR OCD ONLY
A. Offse B. Roya C. Appli D. Notifi E. Notifi F. Surfa G. For a	N REQUIRED TO: Chect operators or lease hold to operation and/or concursion and/or concurse owner ll of the above, proof otice required	olders owners, revenue o hed notice rent approval by S rent approval by B	wners LO LM	Notice Complete  Application Content Complete
OXY 3) CERTIFICATIO administrative understand th	IS ONLY WIO; LETTER FR  N: I hereby certify that approval is accurate	t the information sue and complete to aken on this applic	ubmitted with this the best of my ki	• •
N	ote: Statement must be comp	oleted by an individual wit	h managerial and/or s	upervisory capacity.
KATHLEEN MOWERY Print or Type Name			4/26/2021 Date	
or type Name			713-366-5109	
Kathlo	en Moneny		Phone Number	
Signature	5, ,0,0,0,0,0		e-mail Addres	MOWERY@OXY.COM SS

From: Engineer, OCD, EMNRD

To: Mowery, Kathleen S

Cc: McClure, Dean, EMNRD; Simmons, Kurt, EMNRD; Bratcher, Mike, EMNRD; Pickford, Katherine, EMNRD; Hawkins, James,

EMNRD; Powell, Brandon, EMNRD; lisa@rwbyram.com; Glover, James; Paradis, Kyle O; Walls, Christopher

Subject: Approved Administrative Order OLM-248

Date: Tuesday, June 1, 2021 4:03:57 PM

Attachments: OLM248 Order.pdf

NMOCD has issued Administrative Order OLM-248 which authorizes Oxy USA, Inc. (16696) to surface commingle or off-lease measure, as applicable, the following wells:

Well API	Well Name	UL or Q/Q	S-T-R	Pool Code
30-015-35492	Vortec 27 #2	S/2 N/2	27-24S-29E	96473

The administrative order is attached to this email and can also be found online at OCD Imaging.

Please review the content of the order to ensure you are familiar with the authorities granted and any conditions of approval.

Dean McClure
Petroleum Engineer, Oil Conservation Division
New Mexico Energy, Minerals and Natural Resources Department
(505) 469-8211

## State of New Mexico Energy, Minerals and Natural Resources Department

# **Notice**

Order: OLM-248

Operator: Oxy USA, Inc. (16696)

**Publication Date: Initial Notice Date:** 

-	т	4 •		n		
- 17	J N	111	$\Delta \alpha$	PΔ	rsor	10

DatePersonCertified Tracking NumberStatusBLMOnlineDelivered

# STATE OF NEW MEXICO ENERGY, MINERALS AND NATURAL RESOURCES DEPARTMENT OIL CONSERVATION DIVISION

# APPLICATION FOR OFF-LEASE MEASUREMENT SUBMITTED BY OXY USA, INC.

**ORDER NO. OLM-248** 

### <u>ORDER</u>

The Director of the New Mexico Oil Conservation Division ("OCD"), having considered the application and the recommendation of the Engineering Bureau, issues the following Order.

### **FINDINGS OF FACT**

- 1. Oxy USA, Inc. ("Applicant") submitted a complete application to off-lease measure the oil production ("Application") from the wells, pool, and lease identified in Exhibit A.
- 2. Applicant provided notice of the Application to all persons owning a working interest in the oil production to be off-lease measured in accordance with 19.15.23.9(A)(5) NMAC, and those persons either submitted a written waiver or did not file an objection to the Application.
- 3. Applicant provided notice of the Application to the Bureau of Land Management or New Mexico State Land Office, as applicable.

### **CONCLUSIONS OF LAW**

- 4. OCD has jurisdiction to issue this Order pursuant to the Oil and Gas Act, NMSA 1978, §§ 70-2-6, 70-2-11, 70-2-12, and 19.15.23 NMAC.
- 5. Applicant satisfied the notice requirements for the Application in accordance with 19.15.23.9(A)(5) NMAC.
- 6. By granting the Application with the conditions specified below, this Order prevents waste and protects correlative rights, public health, and the environment.

### **ORDER**

- 1. Applicant is authorized to off-lease measure oil production from the wells, pool, and lease identified in Exhibit A.
- 2. The oil production from the wells identified in Exhibit A shall be physically separated from the oil production from other wells and no commingling of production from different leases shall occur in accordance with 19.15.23.9(A)(3) NMAC and 19.15.23.9(A)(4) NMAC, except as otherwise provided in order(s) issued by OCD.
- 3. Applicant shall measure the commingled oil at a central tank battery described in Exhibit A in accordance with 19.15.18.15 NMAC or 19.15.23.8 NMAC.

Order No. OLM-248 Page 1 of 2

- 4. Applicant shall calibrate the meters used to measure or allocate oil production in accordance with 19.15.12.10(C)(2) NMAC.
- 5. OCD retains jurisdiction and reserves the right to modify or revoke this Order if it is deemed necessary to prevent waste or protect correlative rights, public health, or the environment.

**DATE:** 6/01/2021

STATE OF NEW MEXICO OIL CONSERVATION DIVISION

ADRIENNE SANDOVAL

**DIRECTOR** 

AS/dm

Order No. OLM-248 Page 2 of 2

### **State of New Mexico Energy, Minerals and Natural Resources Department**

## Exhibit A

Order: OLM-248

Operator: Oxy USA, Inc. (16696)

Central Tank Battery: Vortec 27 1 Central Tank Battery

Central Tank Battery Location: Unit A, Section 27, Township 24 South, Range 29 East

**Gas Custody Transfer Meter Location:** 

**Pools** 

**Pool Name** 

**Pool Code** 

PIERCE CROSSING; BONE SPRING, EAST

96473

Leases as defined in 19.15.12.7(C) NMAC

Lease

UL or Q/Q

S-T-R

**CA BS NMNM 126644** 

S/2 N/2

27-24S-29E

Wells

Well API Well Name 30-015-35492

UL or Q/Q

S-T-R

**Pool Code** 

Vortec 27 #2

S/2 N/2

27-24S-29E

96473

District I
1625 N. French Dr., Hobbs, NM 88240
Phone: (575) 393-6161 Fax: (575) 393-0720

District II 811 S. First St., Artesia, NM 88210 Phone: (575) 748-1283 Fax: (575) 748-9720

District III 1000 Rio Brazos Rd., Aztec, NM 87410 Phone:(505) 334-6178 Fax:(505) 334-6170

1220 S. St Francis Dr., Santa Fe, NM 87505 Phone:(505) 476-3470 Fax:(505) 476-3462

**State of New Mexico Energy, Minerals and Natural Resources Oil Conservation Division** 1220 S. St Francis Dr. **Santa Fe, NM 87505** 

CONDITIONS

Action 29366

### **CONDITIONS**

Operator:	OGRID:
OXY USA INC	16696
P.O. Box 4294	Action Number:
Houston, TX 772104294	29366
	Action Type:
	[C-107] Surface Commingle or Off-Lease (C-107B)

#### CONDITIONS

Created By	Condition	Condition Date
dmcclure	Please review the content of the order to ensure you are familiar with the authorities granted and any conditions of approval.	6/1/2021