Received by OCD: 2/28/2021 11:54:01 PM

<u>District I</u> 1625 N. French Drive, Hobbs, NM 88240 District II 811 S. First St., Artesia, NM 88210 <u>District III</u> 1000 Rio Brazos Road, Aztec, NM 87410

1220 S. St Francis Dr, Santa Fe, NM 87505

District IV

State of New Mexico Energy, Minerals and Natural Resources Department

Form C-107-B Revised August 1, 2011

Released to Imaging: 8/18/2021 1:34:31 PM

OIL CONSERVATION DIVISION

1220 S. St Francis Drive Santa Fe, New Mexico 87505

Submit the original application to the Santa Fe office with one copy to the appropriate District Office.

APPLIC	ATION FOR SURFA	CE COMMINGL	ING (DIVERSE	OWNERSHIP)	
OPERATOR NAME: FAE II Operating, LLC					
OPERATOR ADDRESS:	OPERATOR ADDRESS: 11757 Katy Fwy, Ste. 1000, Houston, TX 77079				
APPLICATION TYPE:					
☐ Pool Commingling ☐ Lease	☐ Pool Commingling ☐ Lease Commingling ☐ Pool and Lease Commingling ☐ Off-Lease Storage and Measurement (Only if not Surface Commingled)				
LEASE TYPE:	ee 🛛 State 🔲	Federal			
Is this an Amendment to exi		lo If "Yes", please inc	lude the appropriate C	Order No.	
Have the Bureau of Land M. ✓ Yes No	anagement (BLM) and Stat	e Land office (SLO) bee	en notified in writing of	of the proposed commi	ngling
		POOL COMMING sheets with the follow			
(1) Pool Names and Codes	Gravities / BTU of Non-Commingled Production	Calculated Gravities / BTU of Commingled Production		Calculated Value of Commingled Production	Volumes
24130 Eunice	1.409 BTU	1.386 BTU	\$2.09/MMBTU	\$1,264.45 / Month	366/ Month
33820 Jalmat (Oil)	1.353 BTU	-	\$2.09/MMBTU		239/Month
33020 Julmul (Ou)	1.333 BT C		\$2.07/1411/11111		237/1/10/11/1
					(MMBTU)
	at top allowables? Yes en notified by certified mail of		g? 🛛 Yes 🔲 No.		
(4) Measurement type:	Metering Other (Specify))			
(5) Will commingling decrea	se the value of production?	☐Yes ☒No If "yes",	describe why commingli	ing should be approved	
		LEASE COMMING			
(1) Pa-1 Name and Code	Please attach	sheets with the follow	ing information		
 Pool Name and Code. Is all production from san 	ne source of supply?	\square_{N_0}			
(3) Has all interest owners bee			Yes N	o	
(4) Measurement type: $\square M$	letering Other (Specify)				
	Marine and the second s				
		L and LEASE COM			
(1) Complete Sections A and		sheets with the follow	ing information		
(1) complete some series					
		SE STORAGE and N			
(1) I - 11 1 1 1 1		ed sheets with the follow	wing information		
(1) Is all production from san(2) Include proof of notice to		□No			
(C) MANUAL PROGRAMMENT					
	(E) ADDITIONAL Please attach	INFORMATION (for sheets with the follow		ypes)	
(1) A schematic diagram of f	acility, including legal location				
(2) A plat with lease boundar	ies showing all well and facilit	ty locations. Include lease	numbers if Federal or Sta	ate lands are involved.	
(3) Lease Names, Lease and	Well Numbers, and API Numb	pers.			
I hereby certify that the informa	tion above is true and complet	e to the best of my knowled	lge and belief.		
SIGNATURE: MBal	6	TITLE: Engine	ering Tech	DATE: 2/2	8/2021
TYPE OR PRINT NAME /	1-111 11 12 12	9			
TITE OR FRINT NAME	larsnall bates		TEL	EPHONE NO.: (832)	241-8080

Received by OCD: 2/28/2021 11:54:01 PM

fae I Toperating

February 21, 2021

VIA ONLINE FILING

Mr. Dean McClure New Mexico Energy, Minerals and Natural Resources Department 1220 South St. Francis Drive Santa Fe, New Mexico 87505

Re: Application of FAE II Operating, LLC for Administrative Approval to Surface Commingle and Sell Gas Production from the Eunice Pool for the Citgo SE State Compression System at the existing State H Compression System located in Unit A, Sec. 17, T-22S, R-36E, Lea County, New Mexico

Dear Mr. McClure:

FAE II Operating LLC, OGRID: 329326, requests administrative approval for surface commingling of gas production from the Eunice Pool for its Citgo SE State Compression system located in Section 17, T-22S, R-36E as shown on the map in Exhibit A. The existing Citgo SE State Compression system is comprised of the Citgo SE State #1 and #2 wells, while the existing State H Compression System is comprised of the State H #2, #3, #5, and #6 wells. Both the Citgo SE State and State H wells are located on the same lease, which is identified by outline and legend. Exhibit B offers further detail on the relevant wells on the lease.

The attached battery diagrams, Exhibits C and D, are accurate schematics of the current facility and the proposed commingled facility, respectively. Each of the Citgo SE State and State H wells will have gas allocation meters manufactured and assembled in accordance with American Gas Association specifications. A new gas flowline will be laid from the Citgo SE State #2 and tied in to the suction side of the compressor at the State H #5, which is the sales point of the State H Compression System. Total production for the wells will be measured by the lease custody transfer meter at the State H #5 CTB.

After a review of internal records, the interest owners are not identical for the wells mentioned above. As such, we have notified all relevant parties of our intent to commingle production (see attached letter). The working and royalty interest owners as shown in Exhibit E have been notified of this application by certified mail. Copies of the certified mail receipts are attached as Exhibit F.

This proposed commingling of production is in the interest of conservation and will not result in reduced royalty or improper measurement of production. If there are further questions concerning this application, please feel free to contact the undersigned by email at marshall@faenergyus.com or by telephone at (832) 241-8080.

Very truly yours,

FAE II Operating, LLC

fae∏operating

Exhibit A - Lease Boundaries Map

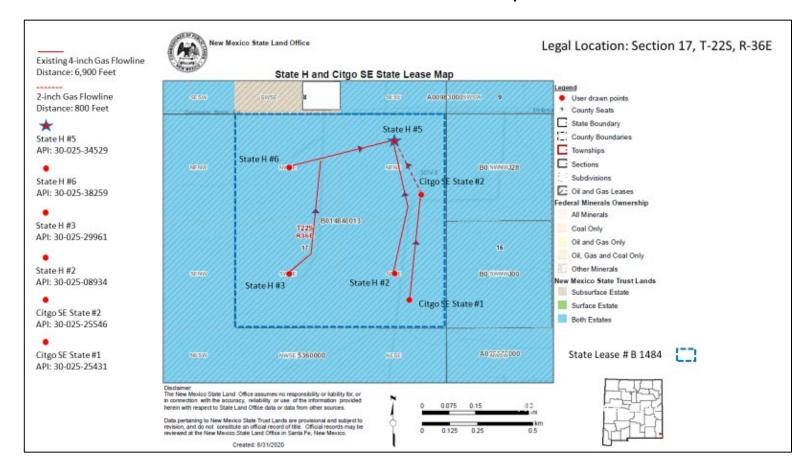
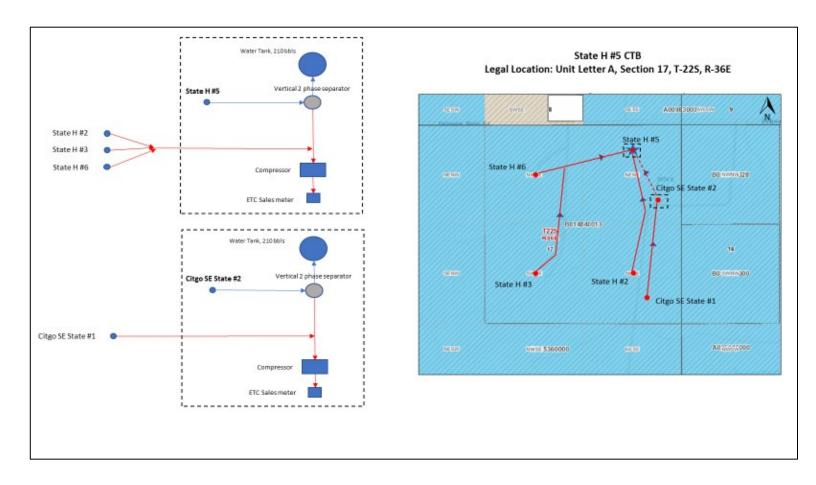


Exhibit B - Lease and Well Information

Well Name	State Lease No.	API#	Pool ID
Citgo SE State #1	B 1484	30-025-25431	24130 EUNICE; SEVEN RIVERS-QUEEN, SOUTH
Citgo SE State #2	B 1484	30-025-25546	24130 EUNICE; SEVEN RIVERS-QUEEN, SOUTH
State H #2	B 1484	30-025-08934	33820 JALMAT; TAN-YATES 7 RVRS (OIL)
State H #3	B 1484	30-025-29961	33820 JALMAT; TAN-YATES 7 RVRS (OIL)
State H #5	B 1484	30-025-34529	33820 JALMAT; TAN-YATES 7 RVRS (OIL)
State H #6	B 1484	30-025-38259	33820 JALMAT; TAN-YATES 7 RVRS (OIL)

fae I operating

Exhibit C – Current Facility Layout



fae∏operating

Exhibit D - Proposed Facility Layout

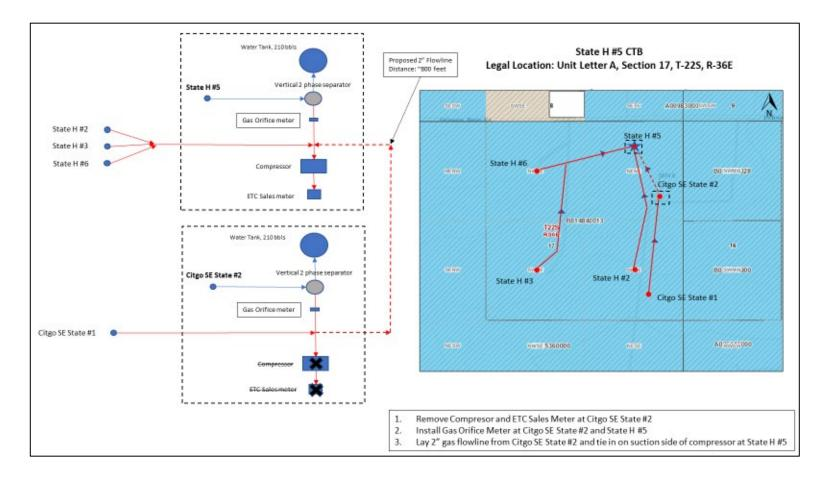


Exhibit E - Ownership Information

Well Name(s)	Ownership Type	Name	Address
Citgo SE State #1, #2 State H #2, #3, #5, #6	Working	FAE II Operating LLC	11757 Katy Fwy Ste. 1000 Houston,TX 77079-1762
Citgo SE State #1, #2 State H #2, #3, #5, #6	Royalty	State of New Mexico Taxation & Revenue Department	PO Box 2308 Santa Fe, NM 87504-2308
Citgo SE State #1, #2	Overriding Royalty	Doyle Hartman	PO Box 10426 Midland, TX 79702
Citgo SE State #1, #2	Overriding Royalty	Quanah Exploration, LLC	PO Box 494 Midland, TX 79702
Citgo SE State #1, #2	Working	Sonic Oil & Gas LP	505 5 th St. Graham, TX 76450-7240

fae∏operating

Exhibit F - Certified Mail Receipts









From: <u>kberend@bbsoil.com</u>
To: <u>Marshall Bates</u>

Subject: RE: Application to Surface Commingle - Citgo SE State - Lea County, NM

Date: Monday, July 12, 2021 1:44:59 PM

Attachments: <u>image001.png</u>

Perfect. We are willing to accept the PDF's as substitute.

Thank you,

Kyle Berend Sonic Oil & Gas, L.P. 940-549-0780 ext. 112

From: Marshall Bates <marshall@faenergyus.com>

Sent: Monday, July 12, 2021 2:42 PM

To: kberend@bbsoil.com

Subject: RE: Application to Surface Commingle - Citgo SE State - Lea County, NM

This is just for notification, it wouldn't change your interest or how you're being paid currently.

From: kberend@bbsoil.com <kberend@bbsoil.com>

Sent: Monday, July 12, 2021 2:40 PM

To: Marshall Bates <marshall@faenergyus.com>

Subject: RE: Application to Surface Commingle - Citgo SE State - Lea County, NM

Hi Marshall,

Do we need to consent on anything, or is it just for notification purposes?

Thanks,

Kyle Berend

From: Marshall Bates < marshall@faenergyus.com>

Sent: Monday, July 12, 2021 1:56 PM **To:** bfa@bbsoil.com; kberend@bbsoil.com **Cc:** Rebecca Wing rebecca@faenergyus.com

Subject: Application to Surface Commingle - Citgo SE State - Lea County, NM

Hello,

We tried to send this application to Sonic Oil and Gas through the mail, but to our knowledge it did not go through. Would you be willing to accept these PDF's as a substitute?

Thank you,

Marshall Bates | Engineering Tech

forty acres energy

11757 Katy Freeway, Suite 1000 | Houston, TX 77079

O 832.241.8080 (ext. 161)

C <u>713.253.2885</u>

E marshall@faenergyus.com

From: Rebecca Wing

Sent: Monday, July 12, 2021 1:00 PM

To: Marshall Bates

Subject: RE: surface commingling application PLC-745

Marshall,

Here are the Business Development contact from the BT Lanehart well acquisition. Hopefully they can help.

bfa@bbsoil.com; kberend@bbsoil.com

From: Marshall Bates < marshall@faenergyus.com>

Sent: Monday, July 12, 2021 12:11 PM

To: Rebecca Wing < rebecca@faenergyus.com >

Subject: RE: surface commingling application PLC-745

SONIC OIL & GAS LP 505 5TH ST GRAHAM, TX 76450

Marshall Bates | Engineering Tech

forty acres energy

11757 Katy Freeway, Suite 1000 | Houston, TX 77079

O 832.241.8080 (ext. 161)

C 713.253.2885

E marshall@faenergyus.com

From: Rebecca Wing

Sent: Monday, July 12, 2021 12:02 PM

To: Marshall Bates

Subject: RE: surface commingling application PLC-745

What's the current address you have on file? I need to make sure I'm finding something different than we already have.

Thanks, Rebecca

From: Marshall Bates < marshall@faenergyus.com >

Sent: Monday, July 12, 2021 11:45 AM

To: Rebecca Wing < rebecca@faenergyus.com >

Subject: FW: surface commingling application PLC-745

Rebecca,

Thanks for your help with Quanah Exploration. Do you have a recent address for Sonic Oil and Gas? I'm planning on trying them again, or we can do an affidavit of publication.

Thank you,

Marshall Bates | Engineering Tech

forty acres energy

11757 Katy Freeway, Suite 1000 | Houston, TX 77079

O 832.241.8080 (ext. 161)

C 713.253.2885

E marshall@faenergyus.com

From: McClure, Dean, EMNRD
Sent: Friday, April 30, 2021 7:11 AM

To: Marshall Bates

Subject: surface commingling application PLC-745

Mr. Bates,

I am reviewing surface commingling application PLC-745 which involves the State H Compression System operated by FAE II Operating, LLC (329326).

Please fill out and return the attached admin checklist.

Please confirm that the following persons have received notification of this application:

	Quanah Exploration, LLC	7020 0640 0000 9346 8935 Return	ned
2/25/2021	Sonic Oil & Gas LP	7020 0640 0000 9346 8928 Atten	npt
	SLO	Unknown	

Dean McClure
Petroleum Engineer, Oil Conservation Division
New Mexico Energy, Minerals and Natural Resources Department
(505) 469-8211

SENDER: COMPLETE THIS SECTION	COMPLETE THIS SECTION ON DELIVERY
Complete items 1, 2, and 3. Print your name and address on the reverse so that we can return the card to you. Attach this card to the back of the mailpiece, or on the front if space permits. 1. Article Addressed to: Quanan Exploration, LLC 515 Tradewinds Blvd. Midland, TX 79706	A. Signature X B. Received by (Printed Name) C. Date of Deliver D. Is delivery address different from item 1? If YES, enter delivery address below:
9590 9402 6004 0069 4625 00 Article Number (<i>Transfer from service label</i>) 7020 0640 0000 9346 7693 S Form 3811, July 2015 PSN 7530-02-000-9053	3. Service Type □ Adult Signature □ Adult Signature Restricted Delivery □ Certified Mail@ □ Certified Mail@ □ Collect on Delivery □ Collect on Delivery Restricted Delivery □ ured Mail □ ured Mail Restricted Delivery □ Signature Confirmation™ □ Signature Confirmation™ □ Signature Confirmation Restricted Delivery □ Signature Confirmation Restricted Delivery □ Signature Confirmation Restricted Delivery

					Revised March 23, 2017
RECEIVED:	REVIEWER:	TYPE:	APP N	IO:	
		ABOVE THIS TABLE FOR OC CO OIL CONSER' Cal & Engineerir ancis Drive, Sar	VATION DIV I ng Bureau –		O NEW VORD
ZIHT	ADMINISTE CHECKLIST IS MANDATORY FOR A	RATIVE APPLICA			ION RULES AND
11115		QUIRE PROCESSING AT TI			ION NOLLS / NND
					ımber:
Well Name: Pool:				API: Pool Code	<u>.</u> :
	ATE AND COMPLETE INI		JIRED TO PRO	CESS THE T	ype of application
A. Location	ICATION: Check those I – Spacing Unit – Simul NSL NSP _{(PF}		ion	SD	
[1] Com [II] Inject 2) NOTIFICATION A. Offsee B. Roya C. Appli	one only for [1] or [1]	LC PC Ure Increase - Enlure Increase - Enlumber IPI Ure Increase - Enlure IPI Ure IPI Ure IPI IPI Ure IPI IPI IPI IPI IPI IPI IPI IPI IPI IP	EOR PP	ecovery	FOR OCD ONLY Notice Complete Application Content
E. ☐ Notifi F. ☐ Surfa G.☐ For al	cation and/or concurrences owner I of the above, proof optice required	ent approval by E	BLM	attached,	Complete and/or,
administrative understand the	N: I hereby certify that a approval is accurate nat no action will be taken a submitted to the Div	and complete to ken on this applic	the best of r	my knowlec	lge. I also
N	ote: Statement must be comple	eted by an individual w	ith managerial an	d/or supervisor	y capacity.
			Date		
Print or Type Name					
			Phone N	umber	

e-mail Address

Signature

From: Marshall Bates
To: McClure, Dean, EMNRD

Subject: RE: surface commingling application PLC-745

Date: Monday, July 12, 2021 11:09:10 AM

Attachments: <u>D86F4284E6E14925BAE1E77BECF35368[327254132].pnq</u>

State H Administrative.pdf

Dean,

Also, here is the administrative application checklist attached.

Thank you,

Marshall Bates | Engineering Tech

forty acres energy

11757 Katy Freeway, Suite 1000 | Houston, TX 77079

O 832.241.8080 (ext. 161)

C 713.253.2885

E marshall@faenergyus.com

From: Marshall Bates

Sent: Monday, July 12, 2021 11:58 AM

To: McClure, Dean, EMNRD

Subject: RE: surface commingling application PLC-745

Dean,

Just an update on this application – we will likely do an affidavit of publication here because we did not hear back from Sonic. However, this has been approved by the NMSLO – tracking number on that is 7020 0640 0000 9346 5552.

Thank you,

Marshall Bates | Engineering Tech

forty acres energy

11757 Katy Freeway, Suite 1000 | Houston, TX 77079

O 832.241.8080 (ext. 161)

C 713.253.2885

E marshall@faenergyus.com

From: McClure, Dean, EMNRD
Sent: Friday, April 30, 2021 7:11 AM

To: Marshall Bates

Subject: surface commingling application PLC-745

Mr. Bates,

I am reviewing surface commingling application PLC-745 which involves the State H Compression System

operated by FAE II Operating, LLC (329326).

Please fill out and return the attached admin checklist.

Please confirm that the following persons have received notification of this application:

	Quanah Exploration, LLC	7020 0640 0000 9346 8935	Returned
2/25/2021	Sonic Oil & Gas LP	7020 0640 0000 9346 8928	Attempt
	SLO	Unknown	

Dean McClure
Petroleum Engineer, Oil Conservation Division
New Mexico Energy, Minerals and Natural Resources Department
(505) 469-8211

From: Engineer, OCD, EMNRD

To: <u>Marshall Bates</u>

Cc: McClure, Dean, EMNRD; Simmons, Kurt, EMNRD; Bratcher, Mike, EMNRD; Kautz, Paul, EMNRD; Hawkins, James,

EMNRD; Powell, Brandon, EMNRD; lisa@rwbyram.com; Holm, Anchor E.; Dawson, Scott

Subject:Approved Administrative Order PLC-745Date:Wednesday, August 18, 2021 1:15:05 PM

Attachments: PLC745 Order.pdf

NMOCD has issued Administrative Order PLC-745 which authorizes FAE II Operating, LLC (329326) to surface commingle or off-lease measure, as applicable, the following wells:

Well API	Well Name	Location (NMPM)	Pool Code
30-025-25431	Citgo SE State #1	H-17-22S-36E	24130
30-025-25546	Citgo SE State #2	A-17-22S-36E	24130
30-025-08934	State H #2	H-17-22S-36E	33820
30-025-29961	State H #3	G-17-22S-36E	33820
30-025-34529	State H #5	A-17-22S-36E	33820
30-025-38259	State H #6	B-17-22S-36E	33820

The administrative order is attached to this email and can also be found online at OCD Imaging.

Please review the content of the order to ensure you are familiar with the authorities granted and any conditions of approval. If you have any questions regarding this matter, please contact me.

Dean McClure
Petroleum Engineer, Oil Conservation Division
New Mexico Energy, Minerals and Natural Resources Department
(505) 469-8211

State of New Mexico Energy, Minerals and Natural Resources Department

Notice

Order: PLC-745

Operator: FAE II Operating, LLC (329326)

Publication Date:

Date Sent:

	Noticed Persons	S	
Date	Person	Certified Tracking Number	Status
3/9/2021	State of New Mexico Taxation & Revenue Departi	7020 0640 0000 9346 8959	Delivered
3/12/2021	Doyle Hartman	7020 0640 0000 9346 8942	Delivered
	Quanah Exploration, LLC	7020 0640 0000 9346 8935	Returned
2/25/2021	Sonic Oil & Gas LP	7020 0640 0000 9346 8928	Attempt
	SLO	Unknown	
	Notice sent prior to 5/13	/2021	
5/13/2021	Quanah Exploration, LLC	7020 0640 0000 9346 7693	Delivered
	Notice sent prior to 6/15	/2021	
6/15/2021	SLO	7020 0640 0000 9346 5552	Delivered
	Email sent on 7/12/20	21	
7/12/2021	Sonic Oil & Gas LP	Email	Delivered

STATE OF NEW MEXICO ENERGY, MINERALS AND NATURAL RESOURCES DEPARTMENT OIL CONSERVATION DIVISION

APPLICATION FOR SURFACE COMMINGLING SUBMITTED BY FAE II OPERATING, LLC

ORDER NO. PLC-745

ORDER

The Director of the New Mexico Oil Conservation Division ("OCD"), having considered the application and the recommendation of the OCD Engineering Bureau, issues the following Order.

FINDINGS OF FACT

- 1. FAE II Operating, LLC ("Applicant") submitted a complete application to surface commingle the gas production from the pools, leases, and wells identified in Exhibit A ("Application").
- 2. Applicant proposed a method to allocate the gas production to the pools, leases, and wells to be commingled.
- 3. To the extent that ownership is identical, Applicant submitted a certification by a licensed attorney or qualified petroleum landman that the ownership in the pools, leases, and wells to be commingled is identical as defined in 19.15.12.7(B) NMAC.
- 4. To the extent that ownership is diverse, Applicant provided notice of the Application to all persons owning an interest in the gas production to be commingled, including the owners of royalty and overriding royalty interests, regardless of whether they have a right or option to take their interests in kind, and those persons either submitted a written waiver or did not file an objection to the Application.
- 5. Applicant provided notice of the Application to the Bureau of Land Management ("BLM") or New Mexico State Land Office ("NMSLO"), as applicable.
- 6. Applicant certified the commingling of gas production from the pools, leases, and wells will not in reasonable probability reduce the value of the gas production to less than if it had remained segregated.

CONCLUSIONS OF LAW

- 7. OCD has jurisdiction to issue this Order pursuant to the Oil and Gas Act, NMSA 1978, §§ 70-2-6, 70-2-11, 70-2-12, 70-2-16, and 70-2-17, 19.15.12 NMAC, and 19.15.23 NMAC.
- 8. Applicant satisfied the notice requirements for the Application in accordance with 19.15.12.10(A)(2), (C)(4)(c), and (C)(4)(e) NMAC, as applicable.
- 9. Applicant satisfied the notice requirements for the Application in accordance with 19.15.23.9(A)(5) and (6) NMAC, as applicable.

Order No. PLC-745 Page 1 of 3

- 10. Applicant's proposed method of allocation, as modified herein, complies with 19.15.12.10(B)(1) or (C)(1) NMAC, as applicable.
- 11. Commingling of gas production from state, federal, or tribal leases shall not commence until approved by the BLM or NMSLO, as applicable, in accordance with 19.15.12.10(B)(3) and (C)(4)(h) NMAC.
- 12. By granting the Application with the conditions specified below, this Order prevents waste and protects correlative rights, public health, and the environment.

ORDER

- 1. Applicant is authorized to surface commingle gas production from the pools, leases, and wells identified in Exhibit A.
 - Applicant is authorized to store and measure gas production off-lease from the pools, leases, and wells identified in Exhibit A at a central tank battery described in Exhibit A.
- 2. The gas production for each well identified in Exhibit A shall be separated and metered prior to commingling.
- 3. Applicant shall measure and market the commingled gas at a central delivery point, central tank battery, or gas title transfer meter described in Exhibit A in accordance with this Order and 19.15.19.9 NMAC, provided however that if the gas is vented or flared, and regardless of the reason or authorization pursuant to 19.15.28.8(B) NMAC for such venting or flaring, Applicant shall measure or estimate the gas in accordance with 19.15.28.8(E) NMAC.
- 4. Applicant shall calibrate the meters used to measure or allocate gas production in accordance with 19.15.12.10(C)(2) NMAC.
- 5. If the commingling of gas production from any pool, lease, or well reduces the value of the commingled gas production to less than if it had remained segregated, no later than sixty (60) days after the decrease in value has occurred Applicant shall submit a new surface commingling application to OCD to amend this Order to remove the pool, lease, or well whose gas production caused the decrease in value. If Applicant fails to submit a new application, this Order shall terminate on the following day, and if OCD denies the application, this Order shall terminate on the date of such action.
- 6. Applicant shall not commence commingling oil or gas production from state, federal, or tribal leases until approved by the BLM or NMSLO, as applicable.
- 7. If OCD determines that Applicant has failed to comply with any provision of this Order, OCD may take any action authorized by the Oil and Gas Act or the New Mexico Administrative Code (NMAC).
- 8. OCD retains jurisdiction of this matter and reserves the right to modify or revoke this Order as it deems necessary.

Order No. PLC-745 Page 2 of 3

STATE OF NEW MEXICO OIL CONSERVATION DIVISION

Woul	DATE:	8/12/2021
ADRIENNE SANDOVAL		
DIRECTOR		

Order No. PLC-745

State of New Mexico Energy, Minerals and Natural Resources Department

Exhibit A

Order: PLC-745

Operator: FAE II Operating, LLC (329326)

Central Tank Battery: State H Compression System

Central Tank Battery Location (NMPM): Unit A, Section 17, Township 22 South, Range 36 East

Central Tank Battery: Citgo SE State Compression System

Central Tank Battery Location (NMPM): Unit A, Section 17, Township 22 South, Range 36 East Gas Custody Transfer Meter Location (NMPM): Unit A, Section 17, Township 22 South, Range 36 East

Pools

	Pool Name	Pool Code	
	EUNICE; SEVEN RIVERS-QUEEN, SOUTH	24130	
	JALMAT; TAN-YATES-7 RVRS (OIL)	33820	
_			

Leases as defined in 19.15.12.7(C) NMAC

Lease	Location (NMPI	M)
BO 148413	NE/4	Sec 17-T22S-R36E

Wells						
Well API	Well Name	Location (NMPM)	Pool Code	Train		
30-025-25431	Citgo SE State #1	H-17-22S-36E	24130			
30-025-25546	Citgo SE State #2	A-17-22S-36E	24130			
30-025-08934	State H #2	H-17-22S-36E	33820			
30-025-29961	State H #3	G-17-22S-36E	33820			
30-025-34529	State H #5	A-17-22S-36E	33820			
30-025-38259	State H #6	B-17-22S-36E	33820			

District I
1625 N. French Dr., Hobbs, NM 88240
Phone: (575) 393-6161 Fax: (575) 393-0720 District II

811 S. First St., Artesia, NM 88210 Phone:(575) 748-1283 Fax:(575) 748-9720

District III 1000 Rio Brazos Rd., Aztec, NM 87410 Phone:(505) 334-6178 Fax:(505) 334-6170

1220 S. St Francis Dr., Santa Fe, NM 87505 Phone:(505) 476-3470 Fax:(505) 476-3462

State of New Mexico Energy, Minerals and Natural Resources Oil Conservation Division 1220 S. St Francis Dr. **Santa Fe, NM 87505**

CONDITIONS

Action 19214

CONDITIONS

Operator:	OGRID:			
FAE II Operating LLC	329326			
11757 Katy Freeway, Suite 1000	Action Number:			
Houston, TX 77079	19214			
	Action Type:			
	[C-107] Surface Commingle or Off-Lease (C-107B)			

CONDITIONS

Created	Condition	Condition
Ву		Date
dmcclure	Please review the content of the order to ensure you are familiar with the authorities granted and any conditions of approval. If you have any questions regarding this matter, please	8/18/2021
	contact me.	