NSL

Initial

Application

RECEIVED: 09/05/21	REVIEWER: LRL	TYPE: NSL	pLEL2125351888			
ABOVE THIS TABLE FOR OCD DIVISION USE ONLY						



- Geological & Engineeri 1220 South St. Francis Drive, Sa	ng Bureau –
ADMINISTRATIVE APPLICA	
THIS CHECKLIST IS MANDATORY FOR ALL ADMINISTRATIVE APPI REGULATIONS WHICH REQUIRE PROCESSING AT	
Applicant: DJR Operating, LLC	OGRID Number: 371838
Well Name: Bisti #100H well	API: pending
Pool: Bisti Lower-Gallup (Oil) Pool & Basin Mancos (Gas) Pool	Pool Code: 5890 & 97232
SUBMIT ACCURATE AND COMPLETE INFORMATION REC	
1) TYPE OF APPLICATION: Check those which apply for A. Location – Spacing Unit – Simultaneous Dedica INSL NSP(PROJECT AREA)	
[II] Injection - Disposal - Pressure Increase - Er	FOR OCD ONLY Oly. Notice Complete Application Content Complete
3) CERTIFICATION: I hereby certify that the information administrative approval is accurate and complete to understand that no action will be taken on this appli- notifications are submitted to the Division.	o the best of my knowledge. I also
Note: Statement must be completed by an individual	vith managerial and/or supervisory capacity.
	09/05/21 Date
Kaitlyn A. Luck	Date
Print or Type Name	505-954-7286
Inobline 1	Phone Number
ANN STATES	kaluck@hollandhart.com

e-mail Address

Signature



Kaitlyn A. Luck Associate Phone (505) 954-7286 KALuck@hollandhart.com

September 05, 2021

VIA ONLINE FILING

Adrienne Sandoval, Director Oil Conservation Division New Mexico Department of Energy, Minerals and Natural Resources 1220 South Saint Francis Drive Santa Fe, New Mexico 87505

Re: Application of DJR Operating, LLC, for administrative approval of an unorthodox well location pursuant to Division Rules 19.15.16.15 NMAC for its Bisti #100H well to be completed in the Basin Mancos (Gas) Pool (97232) and the Bisti Lower-Gallup (Oil) Pool (5890) located in the the associated spacing unit comprised of the S/2 NW/4, the SW/4 NE/4, the N/2 S/2 of Section 2, and the SE/4 NE/4 of Section 3, Township 25 South, Range 12 West, N.M.P.M., San Juan County, New Mexico.

Dear Ms. Sandoval:

DJR Operating, LLC ("DJR Operating") (OGRID No. 371838) seeks administrative approval of an unorthodox well location for its **Bisti #100H well** (API No. pending) to be completed within the Basin Mancos (Gas) Pool (97232) underlying the S/2 NW/4, the SW/4 NE/4, the N/2 S/2, of Section 2, and the Bisti Lower-Gallup (Oil) Pool (5890) underlying SE/4 NE/4 of Section 3, Township 25 South, Range 12 West, N.M.P.M., San Juan County, New Mexico. The horizontal well is proposed to be drilled as follows:

- Surface hole location: 2,098' FSL, and 387' FWL (Unit L) of Section 1;
- Bottom hole location: 1,880' FNL, and 60' FEL (Unit H) of Section 3;
- First take point: 1,666' FSL, and 768' FEL (Unit I) of Section 2;
- Last take point: 1,880' FNL, and 60' FEL (Unit H) of Section 3.

Reserves from both the Bisti Lower-Gallup (Oil) Pool (5890) and the Basin Mancos (Gas) Pool (97232) will be developed from the **Bisti #100H well** from a Gallup sandstone reservoir containing oil as primary hydrocarbon phase. The surrounding organic rich Mancos formation is locally mature for oil generation. While some associated gas is produced in nearly all Gallup horizontal wells, the primary phase will be liquid oil. Division rules for horizontal wells penetrating gas pools require the completed interval for the well to remain at least 660 feet from the outer boundary of the spacing unit

T 505.988.4421 F 505.983.6043 110 North Guadalupe, Suite 1, Santa Fe, NM 87501-1849 Mail to: P.O. Box 2208, Santa Fe, NM 87504-2208 www.hollandhart.com

Alaska Colorado Montana Nevada New Mexico Utah Washington, D.C. Wyoming **Exhibit A** is a Form C-102 for the **Bisti #100H well** reflecting the completed interval of the well. As shown on said Exhibit A, there are two points on the completed interval for this well that are less than 660 feet from the outer boundary of the spacing unit and greater than the 330' allowance for inclusion of proximity tracts for the spacing unit. The two points are:

- (1) BHL/LTP is 571.32' from the northeast corner of SENE of Section 3 which encroaches on NW/4 NW/4 (Lot 4)of Section 2;
- (2) POE/FTP is 346.30' from the south line of NE/4 SE/4 of Section 2, which encroaches on the SE/4 SE/4 of Section 2.

Exhibit B is a map of the **Bisti #100H well** and the surrounding tracts. As shown on the attached Exhibit B, the Mancos Formation underlying the affected tracts are owned DJR Assets, LLC and operated by DJR Operating. Accordingly, the only affected parties are DJR Assets, LLC, and the New Mexico State Land Office. A copy of this application with all attachments has been sent by certified mail to the New Mexico State Land Office advising them that if they have an objection it must be filed in writing with the Division within 20 days from the date the Division receives the application. Proof of mailing and a copy of the notice letter is attached as **Exhibit C**.

Your attention to this matter is appreciated.

Sincerely,

Kaitlyn A. Luck

ATTORNEY FOR DJR OPERATING, LLC

Attached to Application for Unorthodox Well Location Bisti 100H Well.

DISTRICT I
1625 N. French Dr., Hobbs, N.M. 86240
Phone: (575) 393-6161 Fax: (575) 393-0720
DISTRICT II
811 S. First St., Artesia, N.M. 88210
Phone: (575) 748-1283 Fax: (575) 748-9720
DISTRICT III
1000 Rio Brazos Rd., Aztec, N.M. 87410
Phone: (505) 334-6178 Fax: (505) 334-6170

1220 S. St. Francis Dr., Santa Fe, NM 87505 Phone: (505) 478-3460 Fax: (505) 478-3462 State of New Mexico Energy, Minerals & Natural Resources Department

Form C-102 Revised August 1, 2011

OIL CONSERVATION DIVISION
1220 South St. Francis Dr.
Santa Fe, NM 87505

Submit one copy to appropriate District Office

☐ AMENDED REPORT

WELL LOCATION AND ACREAGE DEDICATION PLAT

¹ API Number	² Pool Code	³ Pool Name					
			BASIN MANCOS GAS / BISTI LOW	VER GALLUP			
⁴ Property Code	•	⁵ Property Name					
	BISTI 100H						
OGRID No.	⁶ Operator Name						
371838	I	DJR OPERATING, LLC					

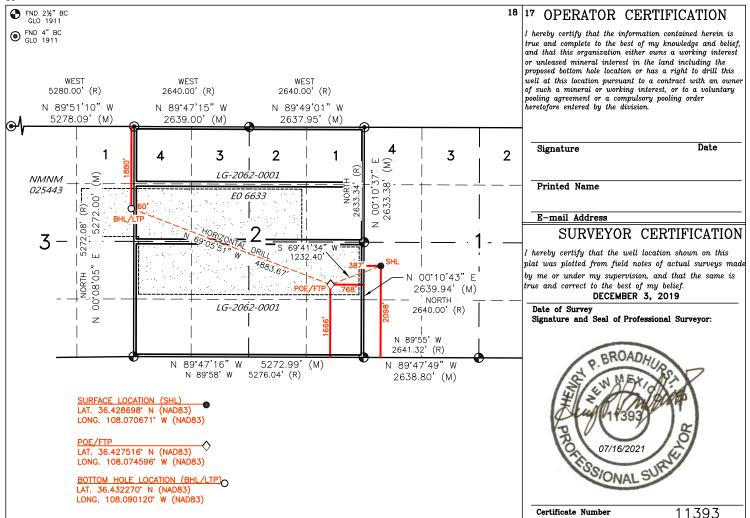
¹⁰ Surface Location

UL or lot no.	Section	Township	Range	Lot Idn	Feet from the	North/South line	Feet from the	East/West line	County
L	1	25N	12W		2098'	SOUTH	387'	WEST	SAN JUAN

¹¹ Bottom Hole Location If Different From Surface

UL or lot no.	Section	Township	Range	Lot Idn	Feet from the	North/South line	Feet from the	East/West line	County
Н	3	25N	12W		1880'	NORTH	60'	EAST	SAN JUAN
12 Dedicated Acre BASIN MANCOS SE NW/SW, SW/NW, BISTI LOWER GALL 320 ACRES TOTAL	EC. 2: SW/N NW/SE & N .UP SEC. 3:	E/SE (280 AC	E/SW, C.);	oint or Infill	¹⁴ Consolidation (ode	¹⁵ Order No.		

NO ALLOWABLE WILL BE ASSIGNED TO THIS COMPLETION UNTIL ALL INTERESTS HAVE BEEN CONSOLIDATED OR A NON-STANDARD UNIT HAS BEEN APPROVED BY THE DIVISION



DISTRICT I
1625 N. French Dr., Hobbs, N.M. 88240
Phone: (575) 393-6161 Fax: (575) 393-0720
DISTRICT II
811 S. First St., Artesia, N.M. 86210
Phone: (575) 748-1283 Fax: (575) 748-9720
DISTRICT III
1000 Rio Brazos Rd., Aztec, N.M. 87410
Phone: (505) 334-6178 Fax: (505) 334-6170
DISTRICT IV
1220 S. St. Francis Dr., Santa Fe, NM 87505
Phone: (505) 476-3460 Fax: (505) 476-3482

State of New Mexico Energy, Minerals & Natural Resources Department

Form C-102 Revised August 1, 2011

Submit one copy to appropriate District Office

OIL CONSERVATION DIVISION 1220 South St. Francis Dr. Santa Fe, NM 87505

☐ AMENDED REPORT

BISTI #100H

2755.90 LINEAR FEET OF WELLBORE WITHIN LG-2062-0001 LOCATED IN THE NE/SE, NW/SE, NE/SW, OF SECTION 2, T25N, R12W, N.M.P.M., SAN JUAN COUNTY, NEW MEXICO

WELLBORE	NS-FOOT	NS INDICATOR	EW-FOOT	EW INDICATOR	LATITUDE	LONGITUDE
FROM	1666	FSL	768	FEL	36.427516° N	108.074596° W
то	2640	FSL	1930	FWL	36.430199° N	108.083356° W

2063.60 LINEAR FEET OF WELLBORE WITHIN E0 6633 LOCATED IN THE SE/NW & SW/NW OF SECTION 2, T25N, R12W, N.M.P.M., SAN JUAN COUNTY, NEW MEXICO

WELLBORE	NS-FOOT	NS INDICATOR	EW-FOOT	EW INDICATOR	LATITUDE	LONGITUDE
FROM	2640	FSL	1930	FWL	36.430199° N	108.083356° W
ТО	1903	FNL	0	FWL	36.432207° N	108.089916° W

64.17 LINEAR FEET OF WELLBORE WITHIN NMNM 025443
LOCATED IN THE SE/NE OF SECTION 3, T25N, R12W, N.M.P.M., SAN JUAN COUNTY, NEW MEXICO

WELLBORE	NS-FOOT	NS INDICATOR	EW-FOOT	EW INDICATOR	LATITUDE	LONGITUDE
FROM	1903	FNL	0	FEL	36.432207° N	108.089916° W
ТО	1880	FNL	60	FEL	36.432270° N	108.090120° W

CHENAULT CONSULTING INC.

ខ្ល

4800 COLLEGE BLVD. SUITE 201 FARMINGTON, NM 87402 (505)-325-7707

100 SLOPES TO BE CONSTRUCTED TO MATCH THE ORIGINAL CONTOURS AS CLOSE AS POSSIBLE. SCALE = 1" = 100' EDGE OF TOTAL DISTURBANCE (MARKED WITH T-POSTS) C-5.0 7007 C-18 m DIDETINE DKOBOSEL **WORKING SIDE** ACCESS LOCATED IN THE NW/4 SW/4 OF SECTION 1, FINISHED PAD ELEVATION: 6327.7', NAVD 88 KOPOSEL GROUND ELEVATION: 6327', NAVD 88 SAN JUAN COUNTY, NEW MEXICO DJR OPERATING, LL T25N, R12W, N M P M, 2098' FSL & 387' FWL C-17 F+1.2 BISTI #100H F+4.1 **BISTI L01-2512** M ,,57,L0.67 N ,007 520, LAYDOWN ±190 LF OF NEW ACCESS 14 ACROSS BLM LANDS TO CONTRACT STING ROAD STATING ROAD STATI .£+,∠0.67 200, CLOSED LOOP C-16 2F+4.8 F+1.1 面 ⋖ EDGE OF TOTAL DISTURBANCE (MARKED WITH T-POSTS)

2.) LATITUDE, LONGITUDE AND ELLIPSOIDAL HEIGHT BASED ON AZTEC CORS LI PHASE DISTANCES SHOWN ARE GROUND DISTANCES USING A TRAGERSE MERCATOR PROJUCTION FROM A WGS84 ELLIPSOID. CONVERTED TO NADA S. PREDICTED BY NEDOJO9.

1.) BASIS OF BEARING: BETWEEN FOUND MOUNDAINS THE WEST QUARTER CORNER AND THE NORTHWEST CORNER OF SECTION 1. TOWNSHIP 25 NORTH, RANGE 12 WEST, N.M.P.M. SAN JUAN COUNTY, NEW MEXICO.

LINE BEARS: N 00'10'37" E A DISTANCE OF 263.38 FEET AS MEASURED BY G.P.S. AND BASED ON THE N.M.S.P. COORDINATE SYSTEM (WEST ZONE).

3.) LOCATION OF UNDERGROUND UTILITIES DEPOTED ARE APPROXIMATE. PRIOR TO EXCAMATION UNDERGROUND UTILITIES SHOULD EF FIELD VERFIELD ALL CONSTRUCTION ACTIVITIES SHOULD BE FIELD VERFIELD WITH NEW MEXICO ONE—CALL AUTHORITIES AT LIMEST 48 HOURS PRIOR TO CONSTRUCTION.

4.) T-POSTS HAVE BEEN SET TO DEFINE THE EDGE OF DISTUBBANCE LIMITS WHICH ARE 50' OFFSETS FROM THE EDGE OF THE STAKED WELL PAD.

NOTE: CHENAULT CONSULTING, INC. IS NOT LIABLE FOR UNDERGROUND UTILITIES OR PIPELINES. CONTRACTOR SHOULD CALL ONE—CALL FOR LOCATION OF ANY MARKED OR UNMARKED, BURIED PIPELINES OR CABLES ON WELL PAD, IN CONSTRUCTION ZONE AND/OR ACCESS ROAD AT LEAST TWO (2) WORKING DAYS PRIOR TO CONSTRUCTION.

DJR OPERATING, LLC

LONGITUDE: 108.070671° W LATITUDE: 36.428698° N

WELL FLAG

DATUM: NAD83

FOTAL PERMITTED AREA

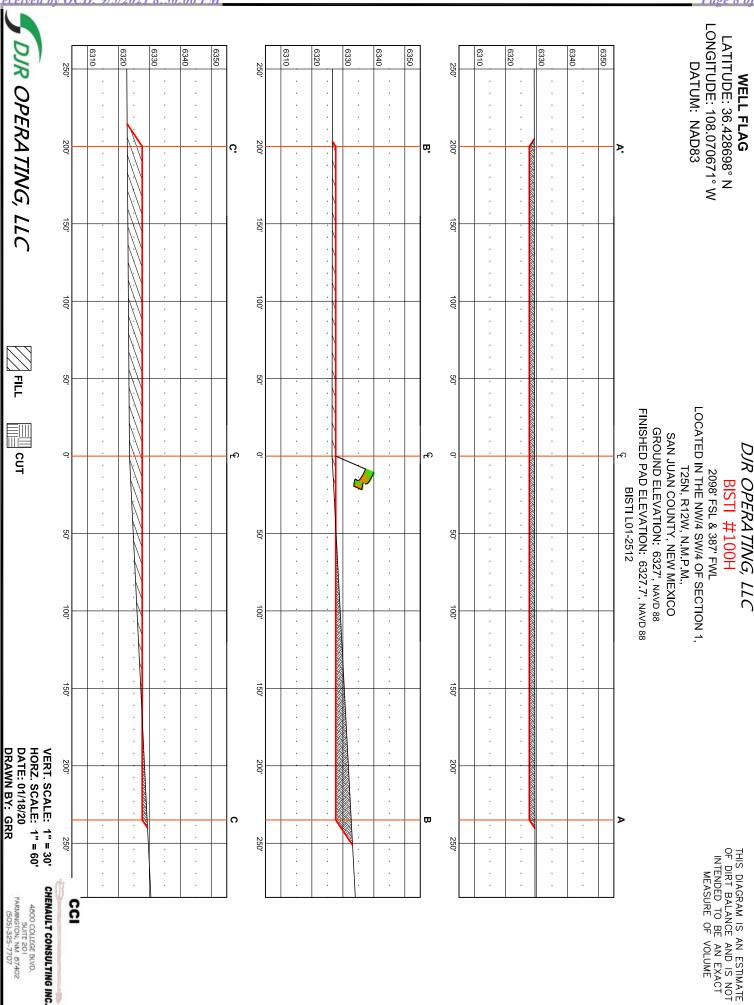
500' x 535' = 6.14 ACRES

SCALE: 1" = 100' DATE: 01/18/20 DRAWN BY: GRR

~ SURFACE OWNERSHIP ~

BUREAU OF LAND MANAGEMENT

Released to Imaging: 10/19/2021 4:42:17 PM



WELL FLAG LATITUDE: 36.428698° N

LONGITUDE: 108.070671° W DATUM: NAD83

DJR OPERATING, LLC

BISTI #100H

2098' FSL & 387' FWL LOCATED IN THE NW/4 SW/4 OF SECTION 1, T25N, R12W, N.M.P.M.,

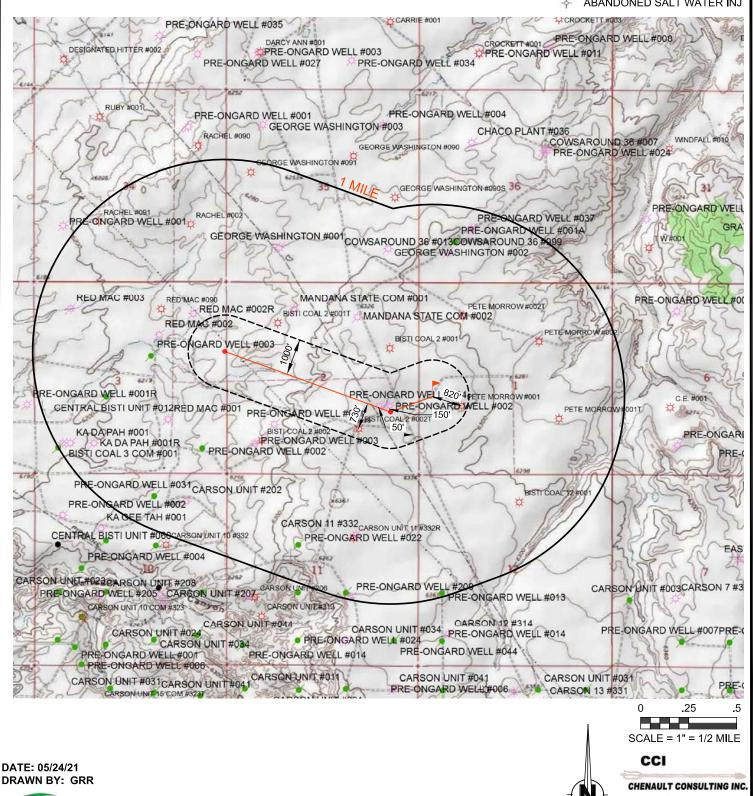
SAN JUAN COUNTY, NEW MEXICO

WELL LOCATION MAP

WELL LEGEND

- GAS
- ABANDONED GAS
- INJECTION
- ABANDONED
- OIL
- ABANDONED OIL
- SALT WATER INJECTION
- ABANDONED SALT WATER INJ

4800 COLLEGE BLVD. SUITE 201 FARMINGTON, NM 87402 (505)-325-7707



DJR OPERATING, LLC

WELL FLAG

LATITUDE: 36.428698° N LONGITUDE: 108.070671° W DATUM: NAD83

OWNERSHIP LEGEND

BLM BOR

FOREST ALLOTTED/TRIBAL

PRIVATE

DJR OPERATING, LLC

BISTI #100H

2098' FSL & 387' FWL

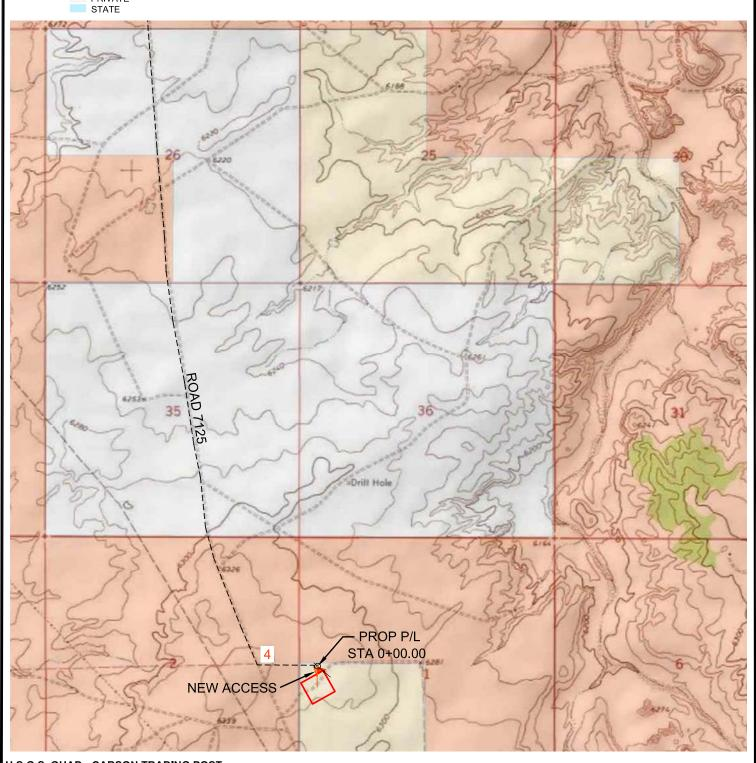
LOCATED IN THE NW/4 SW/4 OF SECTION 1,

T25N, R12W, N.M.P.M.,

SAN JUAN COUNTY, NEW MEXICO ±190' OF NEW ACCESS ACROSS BLM LANDS

BISTI L01-2512





U.S.G.S. QUAD: CARSON TRADING POST

SCALE: 1" = 2000' (1:24,000)

DATE: 01/18/20 DRAWN BY: GRR



CCI

CHENAULT CONSULTING INC.

4800 COLLEGE BLVD. SUITE 201 FARMINGTON, NM 87402 (505)-325-7707

WELL FLAG

LATITUDE: 36.428698° N LONGITUDE: 108.070671° W DATUM: NAD83

OWNERSHIP LEGEND

- BLM
- BOR FOREST
- ALLOTTED/TRIBAL
- PRIVATE STATE

DJR OPERATING, LLC

BISTI #100H

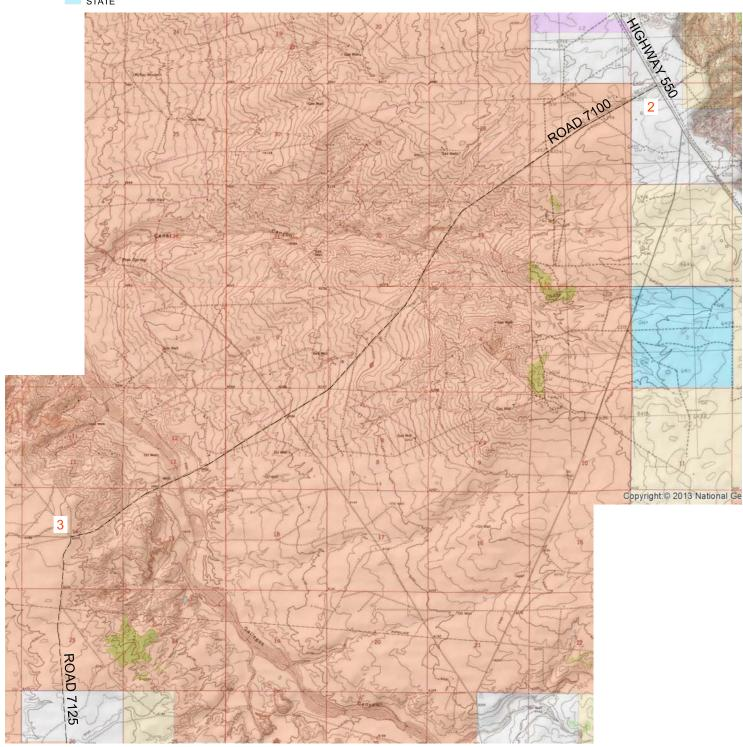
2098' FSL & 387' FWL

LOCATED IN THE NW/4 SW/4 OF SECTION 1,

T25N, R12W, N.M.P.M.,

SAN JUAN COUNTY, NEW MEXICO ±190' OF NEW ACCESS ACROSS BLM LANDS BISTI L01-2512





U.S.G.S. QUAD: CARSON TRADING POST

SCALE: 1" = 5000' DATE: 01/18/20 DRAWN BY: GRR

JDJR OPERATING, LLC

CCI

CHENAULT CONSULTING INC.

4800 COLLEGE BLVD. SUITE 201 FARMINGTON, NM 87402 (505)-325-7707

DJR OPERATING, LLC

BISTI #100H

2098' FSL & 387' FWL LOCATED IN THE NW/4 SW/4 OF SECTION 1, T25N, R12W, N.M.P.M., SAN JUAN COUNTY, NEW MEXICO

BISTI L01-2512

DIRECTIONS

- 1) FROM THE INTERSECTION OF HIGHWAY 64 & HIGHWAY 550 IN BLOOMFIELD, GO SOUTH ON HIGHWAY 550, 12.0 MILES TO ROAD 7100.
- 2) TURN RIGHT ONTO 7100 AND GO 7.4 MILES TO ROAD 7125.
- 3) TURN LEFT ONTO 7125 AND GO 4.1MILES TO A CATTLE GUARD.
- 4) CROSS THE CATTLE GUARD, TURN LEFT AND GO 0.2 MILES WHERE ACCESS IS STAKED ON RIGHT SIDE OF ROAD.

WELL FLAG LOCATED AT LAT. 36.428698° N, LONG.108.070671° W (NAD 83).

CCI

CHENAULT CONSULTING INC.

DATE: 01/18/20 DRAWN BY: GRR 4800 COLLEGE BLVD. SUITE 201 FARMINGTON, NM 87402 (505)-325-7707



WELL FLAG

LATITUDE: 36.428698° N LONGITUDE: 108.070671° W DATUM: NAD83


DJR OPERATING, LLC

BISTI #100H

2098' FSL & 387' FWL LOCATED IN THE NW/4 SW/4 OF SECTION 1, T25N, R12W, N.M.P.M., SAN JUAN COUNTY, NEW MEXICO BISTI L01-2512



28.1 MILES FROM THE BLANCO TRADING POST TO WELL PAD



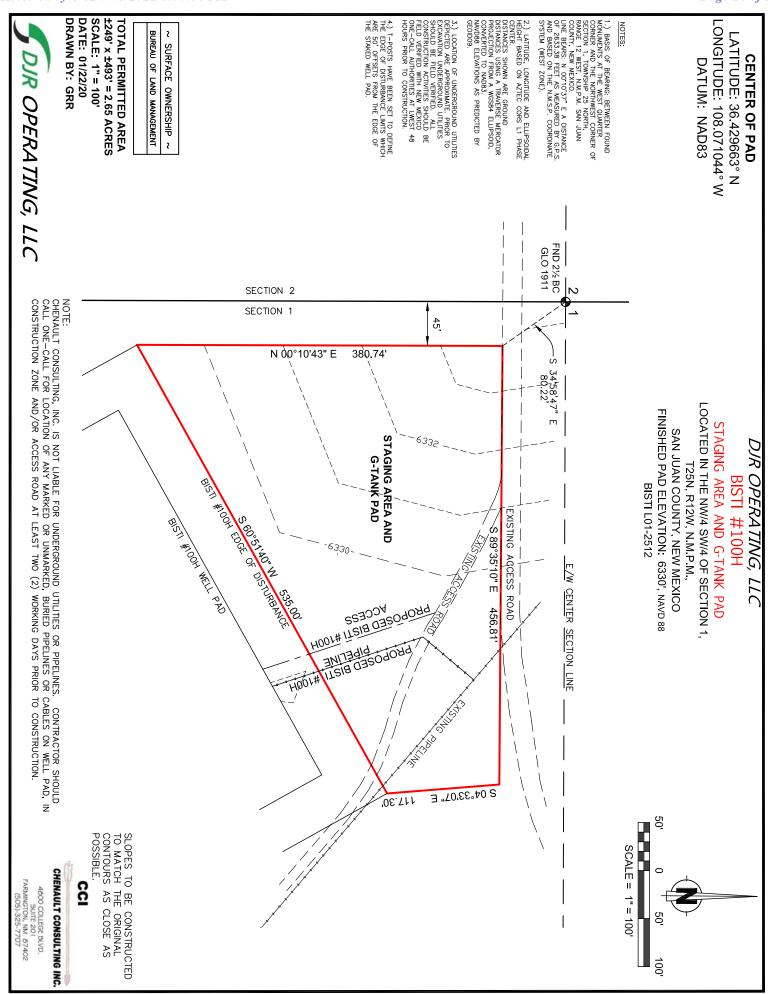
SCALE: 1" = 2 MILES DATE: 01/18/20 DRAWN BY: GRR



CCI

CHENAULT CONSULTING INC.

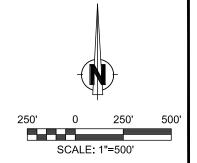
4800 COLLEGE BLVD. SUITE 20 I FARMINGTON, NM 87402 (505)-325-7707

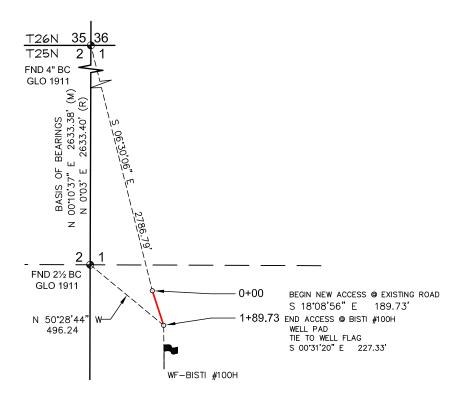


PROPOSED ACCESS FOR DJR OPERATING, LLC

BISTI #100H

LOCATED IN THE NW/4 SW/4 OF SECTION 1, T25N, R12W, N.M.P.M., SAN JUAN COUNTY, NEW MEXICO





NOTES

- 1) BASIS OF BEARINGS FOR THIS SURVEY ARE BETWEEN FOUND MONUMENTS AT THE WEST QUARTER CORNER AND THE NORTHWEST CORNER OF SECTION 1, TOWNSHIP 25 NORTH, RANGE 12 WEST, N.M.P.M., SAN JUAN COUNTY, NEW MEXICO LINE BEARS: N 00°10'37" E 2633.38'
- 2) DATE OF FIELD SURVEY: DECEMBER, 2019.
- 3) THIS EXHIBIT IS NOT A BOUNDARY SURVEY AND SHOULD NOT BE USED AS SUCH.
- 4) THIS EXHIBIT MAY NOT SHOW ALL EXISTING EASEMENTS AND UTILITIES.
- 5) CALL THE NEW MEXICO 811 SYSTEM FOR UTILITY LOCATIONS BEFORE EXCAVATING OR DIGGING.





CHENAULT CONSULTING INC.

4800 COLLEGE BLVD #105 FARMINGTON, NM 87402 (505) 325-7707 I, HENRY P. BROADHURST, JR., A NEW MEXICO REGISTERED PROFESSIONAL SURVEYOR CERTIFY THAT I CONDUCTED AND AM RESPOSIBLE FOR THIS SURVEY, THAT THIS SURVEY IS TRUE AND CORRECT TO THE BEST OF MY KNOWLEDGE AND BELIEF, AND THAT THIS SURVEY AND PLAT MEET THE MINIMUM STANDARDS FOR SURVEYING IN NEW MEXICO.



~ SURFACE OWNERSHIP ~ BUREAU OF LAND MANAGEMENT

SECTION 1, T25N, R12W 0+00 TO 1+89.73 189.73 FT / 11.50 RODS

DATE OF SURVEY 12/03/20 GR/JC

DRAWING: BISTI L01-2512 #100H

SCALE: 1" = 500' RE

REV. 0 01/18/2020

DRAFTED BY: GRR

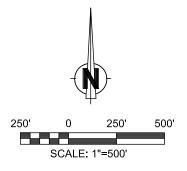
SHEET: 1 of 1

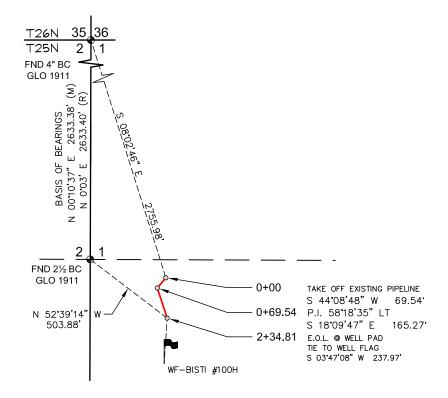


PROPOSED PIPELINES FOR DJR OPERATING, LLC

BISTI #100H

LOCATED IN THE NW/4 SW/4 OF SECTION 1, T25N, R12W, N.M.P.M., SAN JUAN COUNTY, NEW MEXICO





NOTES

- 1) BASIS OF BEARINGS FOR THIS SURVEY ARE BETWEEN FOUND MONUMENTS AT THE WEST QUARTER CORNER AND THE NORTHWEST CORNER OF SECTION 1, TOWNSHIP 25 NORTH, RANGE 12 WEST, N.M.P.M., SAN JUAN COUNTY, NEW MEXICO LINE BEARS: N 00°10'37" E 2633.38'
- 2) DATE OF FIELD SURVEY: DECEMBER, 2019.
- 3) THIS EXHIBIT IS NOT A BOUNDARY SURVEY AND SHOULD NOT BE USED AS SUCH.
- 4) THIS EXHIBIT MAY NOT SHOW ALL EXISTING EASEMENTS AND UTILITIES.
- 5) CALL THE NEW MEXICO 811 SYSTEM FOR UTILITY LOCATIONS BEFORE EXCAVATING OR DIGGING.

PREPARED BY:



4800 COLLEGE BLVD #105 FARMINGTON, NM 87402 (505) 325-7707 I, HENRY P. BROADHURST, JR., A NEW MEXICO REGISTERED PROFESSIONAL SURVEYOR CERTIFY THAT I CONDUCTED AND AM RESPOSIBLE FOR THIS SURVEY, THAT THIS SURVEY IS TRUE AND CORRECT TO THE BEST OF MY KNOWLEDGE AND BELIEF, AND THAT THIS SURVEY AND PLAT MEET THE MINIMUM STANDARDS FOR SURVEYING IN NEW MEXICO.



~ SURFACE OWNERSHIP ~ BUREAU OF LAND MANAGEMENT

SECTION 1, T25N, R12W 0+00 T0 2+34.81 234.81 FT / 14.23 RODS

DATE OF SURVEY 12/03/20 GR/JC

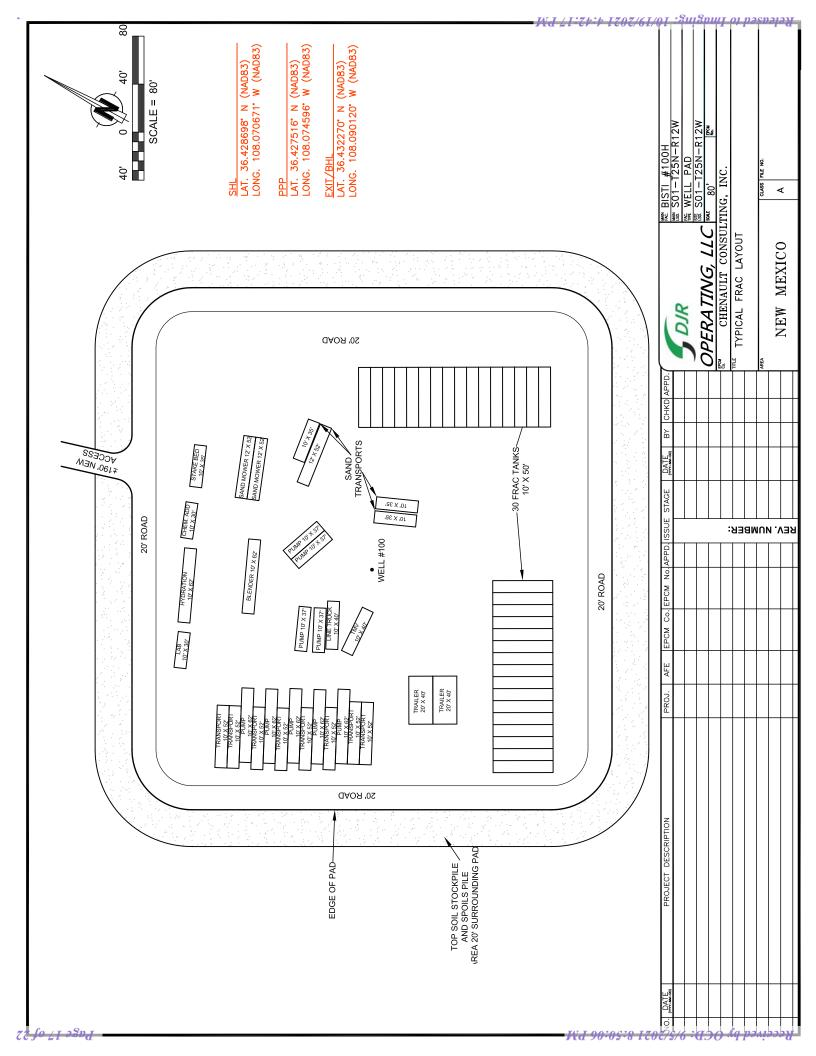
DRAWING: BISTI L01-2512 #100H

SCALE: 1" = 500' REV. 0 01/18/2020

1 = 300 | NEV. 0 01/10/2020

DRAFTED BY: GRR
SHEET: 1 of 1





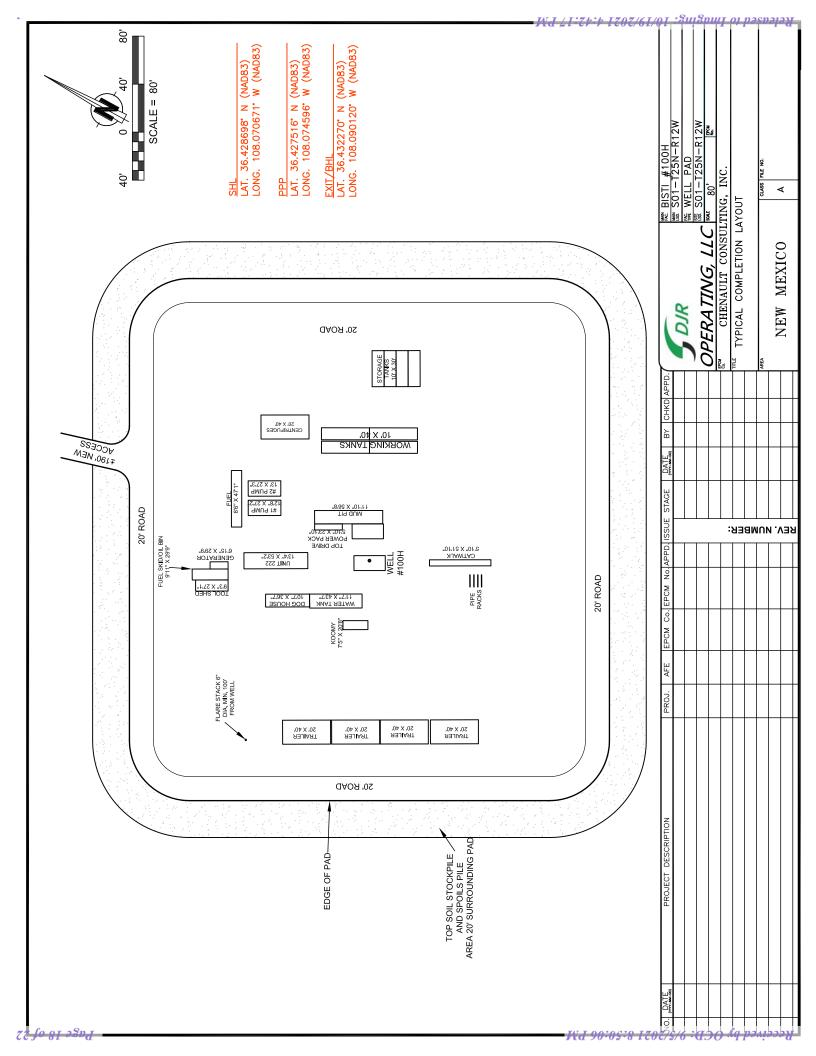
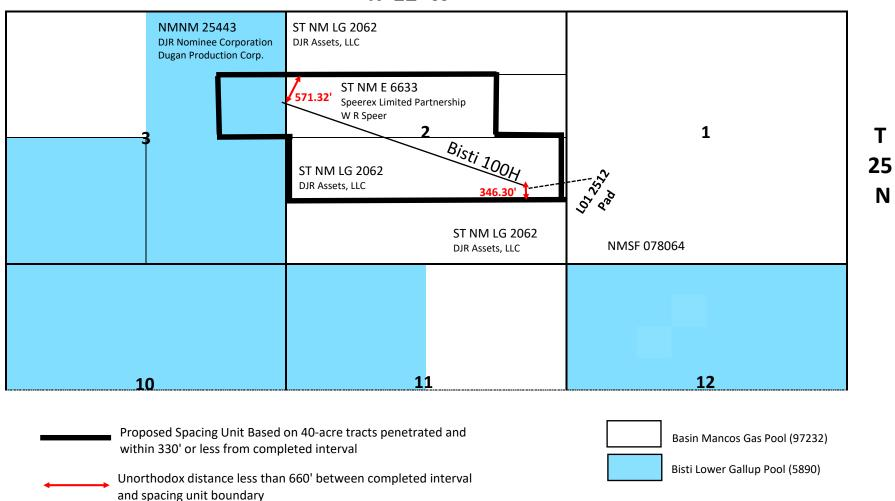


EXHIBIT "B"

Attached to Application for Unorthodox Location for Bisti 100H Well

R 12 W





Kaitlyn A. Luck Associate Phone (505) 954-7286 KALuck@hollandhart.com

September 02, 2021

<u>VIA CERTIFIED MAIL</u> RETURN RECEIPT REQUESTED

TO AFFECTED PARTIES:

Re: Application of DJR Operating, LLC, for administrative approval of an unorthodox well location for a portion of its Bisti #100H well to be completed in the Basin Mancos (Gas) Pool (97232) underlying the S/2 NW/4, the SW/4 NE/4, the N/2 S/2 of Section 2, and the Bisti Lower-Gallup (Oil) Pool (5890) underlying SE/4 NE/4 of Section 3, Township 25 South, Range 12 West, N.M.P.M., San Juan County, New Mexico.

Ladies and Gentlemen:

Enclosed is a copy of the above-referenced application which was filed with the New Mexico Oil Conservation Division on this date. Any objection to this application must be filed in writing within twenty days from this date with the applicant and the New Mexico Oil Conservation Division, 1220 South St. Francis Drive, Santa Fe, New Mexico, 87505. If no objection is received within this twenty-day period, this application may be approved administratively by the Division.

If you have any questions about this application, please contact the following:

Mona Binion DJR Operating, LLC (303) 407-7399 MBinion@djrllc.com

Sincerely,

Kaitlyn A. Luck

ATTORNEY FOR DJR OPERATING, LLC

Parent	Mail	Company	Address	City	ST	Zip	Mail Class	TrackingNo	Well
ID	Date								
31309	09/02/2	New Mexico State Land Office	PO Box 1148	Santa Fe	NM	87504-	Certified with Return	94148118987658006	70957 - DJR_Bisti 100H NSL - notice
	021					1148	Receipt (Signature)	98246	list - 1
31309	09/02/2	Speerex Limited Partnership	PO Box 1363	Mt Pleasant	SC	29465-	Certified with Return	94148118987658006	70957 - DJR_Bisti 100H NSL - notice
	021	·				1363			list - 2
							, ,		
31309	09/02/2	Dugan Production Corp.	PO Box 420	Farmington	NM	87499-	Certified with Return	94148118987658006	70957 - DJR Bisti 100H NSL - notice
	021			J		0420			_ list - 3
							(2.0.mm)		

District I
1625 N. French Dr., Hobbs, NM 88240
Phone: (575) 393-6161 Fax: (575) 393-0720 District II

811 S. First St., Artesia, NM 88210 Phone:(575) 748-1283 Fax:(575) 748-9720 District III

1000 Rio Brazos Rd., Aztec, NM 87410 Phone:(505) 334-6178 Fax:(505) 334-6170

1220 S. St Francis Dr., Santa Fe, NM 87505 Phone:(505) 476-3470 Fax:(505) 476-3462

State of New Mexico Energy, Minerals and Natural Resources Oil Conservation Division 1220 S. St Francis Dr. **Santa Fe, NM 87505**

CONDITIONS

Action 46493

CONDITIONS

Operator:	OGRID:
DJR OPERATING, LLC	371838
1 Road 3263	Action Number:
Aztec, NM 87410	46493
	Action Type:
	[UF-NSL] Non-Standard Location (NSL)

CONDITIONS

Created By	Condition	Condition Date		
llowe	None	9/8/2021		