RECEIVED:	REVIEWER:	TYPE:	APP NO:	
		ABOVE THIS TABLE FOR OCD DI		
	- Geologic	O OIL CONSERVA cal & Engineering ancis Drive, Santo	<b>ATION DIVISION</b> Bureau –	• CONTRACTOR OF THE WAR
THE		ATIVE APPLICATION		
THIS C	HECKLIST IS MANDATORY FOR AL REGULATIONS WHICH REG	l administrative applica QUIRE PROCESSING AT THE		
Applicant: Marathor	Oil Permian LLC		OGR	ID Number: 372098
	h 1 TB Fed Com 1H; TB Fed Com 1	10H, WA Fed Com 2H, WA F		0-025-46127; 46128; 46130; 46133+
Pool: Harding Tank; Bone Sp	ring & Harding Tank; Wolfcamp		Pool	Code: 96661 & 96658
A. Location - N B. Check or [1] Comr	ne only for [ I ] or [ II ] ningling – Storage – Ma DHC □CTB ☑PL	aneous Dedication oject AREA) DNS easurement _C PC DO	P(proration unit)	SD
2) NOTIFICATION A. ☐ Offset ( B. ⊠ Royalt C. ☐ Applic D. ⊠ Notific E. ⊠ Notific F. ☐ Surfact G. ⊠ For all	tion – Disposal – Pressu WFX PMX SV <b>REQUIRED TO:</b> Check to operators or lease hold y, overriding royalty ov ation requires published ation and/or concurred ation and/or concurred of the above, proof of tice required	WD    IPI    E those which apply ders wners, revenue ow ed notice ent approval by SL ent approval by BL	OR PPR ners O M	FOR OCD ONLY Notice Complete Application Content Complete
3) CERTIFICATION	: I hereby certify that t	he information sub	omitted with this	application for

administrative approval is accurate and complete to the best of my knowledge. I also understand that **no action** will be taken on this application until the required information and notifications are submitted to the Division.

Note: Statement must be completed by an individual with managerial and/or supervisory capacity.

Adrian Covarrubias

Print or Type Name

04/27/2022

Date

713-296-3368

Phone Number

acovarrubias@marathonoil.com e-mail Address

Signature

Released to Imaging: 8/29/2022 1:33:31 PM

SURFACE COMMINGLING MAMMOTH FEDERAL COM 1H 2H 7H 10H

Marathon Oil Permian LLC is requesting to surface commingle under 19.15.12.10(C) NMAC for Commingling with Diverse Ownership.

### The approval of this commingle will not affect the value of oil and gas.

Please see below for details:

Marathon Oil Permian LLC will be using the metering method to measure and allocate production. Please see below for Method of Allocation.

### List of Leases and Pools to be commingled:

WELL NAME	API #	LEASE	POOL (CODE)
Mammoth 1 TB Federal Com 1H	30-025-46127	CA Pending W2W2 Sec1-T26S-R34E W2W2 Sec36-T25S-R34E	Hardin Tank; Bone Spring (96661)
Mammoth 1 TB Federal Com 10H	30-025-46128	CA Pending E2W2 Sec1-T26S-R34E E2W2 Sec1-T25S-R34E	Hardin Tank; Bone Spring (96661)
Mammoth 1 WA Federal Com 2H	30-025-46130	CA Pending W2 Sec1-T26S-R34E W2 Sec1-T25S-R34E	Hardin Tank; Wolfcamp (96658)
Mammoth 1 WA Federal Com 7H	30-025-46133	CA Pending W2 Sec1-T26S-R34E W2 Sec1-T25S-R34E	Hardin Tank; Wolfcamp (96658)

The Mammoth Tank Battery will be located at UL. N-Sec.1-T26S-R34E.

### **OIL ALLOCATION METHODOLOGY**

Each well has a Coriolis meter at the three-phase separator that measures oil produced by the well. This volume is used to determine the theoretical percentage each well produced and is used to allocate Calculated Production and Total Sales Volumes back to each well.

- A. Theoretical % of production for each well is calculated by dividing each oil meter volume by the sum of the oil meters.
- B. Total Production of the facility is calculated by adding Ending Inventory plus LACT Sales Meter minus Beginning Inventory.
- C. Total Available Sale is calculated by adding Total Production plus Beginning Inventory.
- D. Theoretical % for each well is multiplied by the Total Production and Total Available Sales.
- E. Total Oil Sales is oil measured through the LACT meter. Volumes are verified with the LACT tickets.
- F. Beginning Inventory comes from previous accounting period's Closing Inventory for each well.
- G. Ending Inventory is calculated by measuring the height of oil in the tanks. Ending Inventory for each well is calculated by multiplying the Theoretical % of Production by total of ending inventory.

### SURFACE COMMINGLING MAMMOTH FEDERAL COM 1H 2H 7H 10H

### GAS ALLOCATION METHODOLOGY

Each well has an orifice meter and a gas lift meter. The facility has a Sales meter that measures volume of gas before it leaves the facility.

- A. Net Well Production is base amount of production not used for gas lift and is calculated by subtracting Gas Lift (GL) metered volume from the Orifice meter readings.
- B. Theoretical % used for the allocation is calculated by dividing the Net Well Production Volume for each well into the sum of the total Net Well Production.
- C. Net Facility Gas is volume of gas sold for royalty purposes and is measured with a meter as it leaves the facility. This volume is verified with purchaser statements.
- D. Theoretical % for each well is multiplied by the Net Facility Gas to determine Sales, Lease Fuel for each well.
- E. Lease Use is the volume of gas used by the equipment on the facility.
- F. Gas used to run other equipment is measured via an orifice meter. Total Lease Use gas is allocated to the well based on the wells Theoretical %.
- G. HP Flare is volume of gas flared from the facility, allocated to wells by Theoretical % for each well times the Flare Meter volume.
- H. Individual Compressor usage is based on manufacturer's usage rate applied to compressor run time. Total Compressor Use is calculated by adding Individual Compressor Usage and allocated to wells by Theoretical %.
- I. Allocated Production is all gas produced by the facility and is calculated by adding Net Facility Gas plus HP Flare plus Lease Use.

### WATER ALLOCATION METHODOLOGY

Each well has a mag meter at the three-phase separator that measures the volume of water produced by the well.

A. Water Production is the volume of water measured at the mag meter.

All meter proving and calibration frequencies will be performed as per 19.15.12.10(C)(2) NMAC.

Attachments:

- Notification to interest owners via Certified Mail
- Notification to BLM
- Notification to State Land Office.
- Lease Map
- Facility Diagram
- C-102 Plats

.

#### **PS Form 3877**

# Type of Mailing: CERTIFIED MAIL 04/27/2022

rlene Sch	uman	PS Fo	rm 3877				
Fourth S	erling Roehl Harris & Sisk P.A. Street, Suite 1000 e NM 87102		CERTIFIED MAI 7/2022	L		Firm Maili	ing Book ID: 226935
Lino	USPS Article Number	Nome Stuggt City State 7in	Dostogo	Service Fee		Rest.Del.Fee	Reference Contents
Line 1	9314 8699 0430 0094 7467 89	Name, Street, City, State, Zip Marathon Oil Permian LLC 990 Town and Country Boulevard Houston TX 77024	<b>Postage</b> \$1.36	\$3.75	\$1.85	\$0.00	81363.178.Thunde Notice
2	9314 8699 0430 0094 7467 96	EOG Resources, Inc. P.O. Box 2267 Midland TX 79705	\$1.36	\$3.75	\$1.85	\$0.00	81363.178.Thunde Notice
3	9314 8699 0430 0094 7468 02	OXY USA Inc. 5 Greenway Plaza, Suite 110 Houston TX 77046	\$1.36	\$3.75	\$1.85	\$0.00	81363.178.Thunde Notice
4	9314 8699 0430 0094 7468 19	OXY USA Inc. 5 Greenway Plaza, Suite 110 Houston TX 77046	\$1.36	\$3.75	\$1.85	\$0.00	81363.178.Thunde Notice
5	9314 8699 0430 0094 7468 26	LJA Charitable Investments, LLC P.O. Box 331367 Houston TX 77233	\$1.36	\$3.75	\$1.85	\$0.00	81363.178.Thundo Notice
6	9314 8699 0430 0094 7468 33	Pennies From Heaven, LLC c/o Bank of America P.O. Box 832407	\$1.36	\$3.75	\$1.85	\$0.00	81363.178.Thund Notice
7	9314 8699 0430 0094 7468 40	Franklin Mountain Royalty Investments, LLC 44 Cook Street, Suite 1000 Denver CO 80206	\$1.36	\$3.75	\$1.85	\$0.00	81363.178.Thund Notice
8	9314 8699 0430 0094 7468 57	Monticello Minerals LLC 5528 Vickery Boulevard Dallas TX 75206	\$1.36	\$3.75	\$1.85	\$0.00	81363.178.Thund Notice
9	9314 8699 0430 0094 7468 64	Rheiner Holdings, LLC P.O. Box 980552 Houston TX 77098	\$1.36	\$3.75	\$1.85	\$0.00	81363.178.Thundo Notice
10	9314 8699 0430 0094 7468 71	Prevail Energy LLC 521 Dexter Street Denver CO 80220	\$1.36	\$3.75	\$1.85	\$0.00	81363.178.Thund Notice
11	9314 8699 0430 0094 7468 88	Cayuga Royalties, LLC P.O. Box 540711 Houston TX 77254	\$1.36	\$3.75	\$1.85	\$0.00	81363.178.Thund Notice
12	9314 8699 0430 0094 7468 95	Cyrene L. Inman, Successor Trustee of the Cyrene L Inman Trust u/t/a of 1/26/94 6844 Rio Grande Boulevard NW Albuquerque NM 87107	\$1.36	\$3.75	\$1.85	\$0.00	81363.178.Thund Notice
13	9314 8699 0430 0094 7469 01	EMG Oil Properties, Inc. 1000 West Fourth Street Roswell NM 88201	\$1.36	\$3.75	\$1.85	\$0.00	81363.178.Thund Notice
14	9314 8699 0430 0094 7469 18	Oscura Resources, Inc. P.O. Box 2292 Roswell NM 88202	\$1.36	\$3.75	\$1.85	\$0.00	81363.178.Thund Notice
15	9314 8699 0430 0094 7469 25	Post Oak Crown IV, LLC 5200 San Felipe Houston TX 77056	\$1.36	\$3.75	\$1.85	\$0.00	81363.178.Thund Notice

Page 1 2022 Walz CertifiedPro.ne

Page 4

89

#### **PS Form 3877**

# Type of Mailing: CERTIFIED MAIL 04/27/2022

lene Sc Irall Sn	human erling Roehl Harris & Sisk P.A.	F	<b>PS Form 3877</b>				
Fourth	Street, Suite 1000 ue NM 87102		ing: CERTIFIED MAI 04/27/2022	L		Firm Mail	ing Book ID: 226935
Line	USPS Article Number	Name, Street, City, State, Zip	Postage	Service Fee	RR Fee	Rest.Del.Fee	Reference Contents
16	9314 8699 0430 0094 7469 32	Post Oak Crown IV-B, LLC 5200 San Felipe Houston TX 77056	\$1.36	\$3.75	\$1.85	\$0.00	81363.178.Thunder Notice
17	9314 8699 0430 0094 7469 49	Good News Minerals, LLC P.O. Box 50820 Midland TX 79710	\$1.36	\$3.75	\$1.85	\$0.00	81363.178.Thunder Notice
18	9314 8699 0430 0094 7469 56	KMF Land, LLC 1144 15th Street, Suite 2650 Denver CO 80202	\$1.36	\$3.75	\$1.85	\$0.00	81363.178.Thunder Notice
19	9314 8699 0430 0094 7469 63	Zunis Energy, LLC 15 E. 5th Street, Suite 3300 Tulsa OK 74103	\$1.36	\$3.75	\$1.85	\$0.00	81363.178.Thunder Notice
20	9314 8699 0430 0094 7469 70	Mavros Minerals II, LLC P.O. Box 50820 Midland TX 79710	\$1.36	\$3.75	\$1.85	\$0.00	81363.178.Thunder Notice
21	9314 8699 0430 0094 7469 87	Oak Valley Mineral and Land, LP P.O. Box 50820 Midland TX 79710	\$1.36	\$3.75	\$1.85	\$0.00	81363.178.Thunder Notice
22	9314 8699 0430 0094 7469 94	Kaleb Smith P.O. Box 50820 Midland TX 79710	\$1.36	\$3.75	\$1.85	\$0.00	81363.178.Thunder Notice
23	9314 8699 0430 0094 7470 07	Deane Durham P.O. Box 50820 Midland TX 79710	\$1.36	\$3.75	\$1.85	\$0.00	81363.178.Thunder Notice
24	9314 8699 0430 0094 7470 14	Mike Moylett P.O. Box 50820 Midland TX 79710	\$1.36	\$3.75	\$1.85	\$0.00	81363.178.Thunder Notice
25	9314 8699 0430 0094 7470 21	Crown Oil Partners, LP P.O. Box 50820 Midland TX 79710	\$1.36	\$3.75	\$1.85	\$0.00	81363.178.Thunder Notice
26	9314 8699 0430 0094 7470 38	Collins & Jones Investments, LLC 508 W. Wall Street, Suite 1200 Midland TX 79701	\$1.36	\$3.75	\$1.85	\$0.00	81363.178.Thunder Notice
27	9314 8699 0430 0094 7470 45		\$1.36	\$3.75	\$1.85	\$0.00	81363.178.Thunder Notice
28	9314 8699 0430 0094 7470 52	Gerald G. Vavrek 1521 2nd Avenue #1604 Seattle WA 98101	\$1.36	\$3.75	\$1.85	\$0.00	81363.178.Thunder Notice
29	9314 8699 0430 0094 7470 69	Jesse A. Faught, Jr. P.O. Box 52603 Midland TX 79710	\$1.36	\$3.75	\$1.85	\$0.00	81363.178.Thunder Notice
30	9314 8699 0430 0094 7470 76	H. Jason Wacker 5601 Hillcrest Midland TX 79707	\$1.36	\$3.75	\$1.85	\$0.00	81363.178.Thunder Notice

.

Page

89

Reference Schuman Modrall Sperling Roehl Harris & Sisk P.A. 500 Fourth Street, Suite 1000 Albuquerque NM 87102

**PS Form 3877** 

# Type of Mailing: CERTIFIED MAIL 04/27/2022

Firm Mailing Book ID: 226935

g: 8/	Line	USPS Article Number	Name, Street, City, State, Zip			Postage	Service Fee	RR Fee	Rest.Del.Fee	Reference Contents
29/2022	31	9314 8699 0430 0094 7470 83	David W. Cromwell 2008 Country Club Drive Midland TX 79701			\$1.36	\$3.75	\$1.85	\$0.00	81363.178.Thunder Notice
1:3					Totals:	\$42.16	\$116.25	\$57.35	\$0.00	20::
3:3							Grand	l Total:	\$215.76	54 /
	ist Number of l isted by Sender			Dated:						M

31

.

Received by OCD: 4/28/2022 9:20:54 AM

Page 6 Page 3 2022 Walz CertifiedPro.ne 68 Record For the second s

**PS Form 3877** 

# Type of Mailing: CERTIFIED MAIL 04/27/2022

Firm Mailing Book ID: 226944

8. 0/	e Line	USPS Article Number	Name, Street, City, State, Zip			Postage	Service Fee	<b>RR</b> Fee	Rest.Del.Fee	Reference Contents
2707/63	1	9314 8699 0430 0094 7494 45	New Mexico State Land Office 310 Old Santa Fe Trail Santa Fe NM 87501			\$1.36	\$3.75	\$1.85	\$0.00	81363.178.Thunder Notice
1:3				Т	otals:	\$1.36	\$3.75	\$1.85	\$0.00	20:5
30	· ·						Grand	Total:	\$6.96	4
LEM	List Number of Listed by Send			Dated:						M

1

.

### Received by OCD: 4/28/2022 9:20:54 AM

eceived by OCD. 4/20/20			1 45	
Form 3160-5 (June 2019)	UNITED STA DEPARTMENT OF THI BUREAU OF LAND MA	E INTERIOR	FORM APPROVED OMB No. 1004-0137 Expires: October 31, 2021 5. Lease Serial No.	
Do not use		PORTS ON WELLS s to drill or to re-enter an (APD) for such proposals.	6. If Indian, Allottee or Tribe Name	
	IIT IN TRIPLICATE - Other ins	structions on page 2	7. If Unit of CA/Agreement, Name and/or No.	
1. Type of Well	Gas Well Other		8. Well Name and No.	
2. Name of Operator			9. API Well No.	
3a. Address		3b. Phone No. <i>(include area code)</i>	10. Field and Pool or Exploratory Area	
4. Location of Well (Footage, Se	ec., T.,R.,M., or Survey Description	) )	11. Country or Parish, State	
12	2. CHECK THE APPROPRIATE	BOX(ES) TO INDICATE NATURE O	F NOTICE, REPORT OR OTHER DATA	
TYPE OF SUBMISSION		ТҮРЕ	OF ACTION	
Notice of Intent	Acidize	Deepen Hydraulic Fracturing	Production (Start/Resume)       Water Shut-Off         Reclamation       Well Integrity	
Subsequent Report	Casing Repair Change Plans	New Construction	Recomplete   Other     Temporarily Abandon	
Final Abandonment Notic		= -	Water Disposal	
the proposal is to deepen dir the Bond under which the w completion of the involved of	ectionally or recomplete horizon ork will be perfonned or provide operations. If the operation result ent Notices must be filed only af	tally, give subsurface locations and measure the Bond No. on file with BLM/BIA. R s in a multiple completion or recompleti	rrting date of any proposed work and approximate duration ther sured and true vertical depths of all pertinent markers and zones equired subsequent reports must be filed within 30 days followi on in a new interval, a Form 3160-4 must be filed once testing l on, have been completed and the operator has detennined that t	s. Attach ing has been

14. I hereby certify that the foregoing is true and correct. Name ( <i>Printed/Typed</i> )			
т	ĩitle		
Signature	Date		
THE SPACE FOR FEDER	RAL OR STATE OF	ICE USE	
Approved by			
	Title	Date	
Conditions of approval, if any, are attached. Approval of this notice does not warrant o certify that the applicant holds legal or equitable title to those rights in the subject lease which would entitle the applicant to conduct operations thereon.			
Title 18 U.S.C Section 1001 and Title 43 U.S.C Section 1212, make it a crime for any any false, fictitious or fraudulent statements or representations as to any matter within		fully to make to any department or agency of the United	States

(Instructions on page 2)

### **GENERAL INSTRUCTIONS**

This form is designed for submitting proposals to perform certain well operations and reports of such operations when completed as indicated on Federal and Indian lands pursuant to applicable Federal law and regulations. Any necessary special instructions concerning the use of this form and the number of copies to be submitted, particularly with regard to local area or regional procedures and practices, are either shown below, will be issued by or may be obtained from the local Federal office.

### SPECIFIC INSTRUCTIONS

*Item 4* - Locations on Federal or Indian land should be described in accordance with Federal requirements. Consult the local Federal office for specific instructions.

*Item 13:* Proposals to abandon a well and subsequent reports of abandonment should include such special information as is required by the local Federal office. In addition, such proposals and reports should include reasons for the abandonment; data on any former or present productive zones or other zones with present significant fluid contents not sealed off by cement or otherwise; depths (top and bottom) and method of placement of cement plugs; mud or other material placed below, between and above plugs; amount, size, method of parting of any casing, liner or tubing pulled and the depth to the top of any tubing left in the hole; method of closing top of well and date well site conditioned for final inspection looking for approval of the abandonment. If the proposal will involve **hydraulic fracturing operations**, you must comply with 43 CFR 3162.3-3, including providing information about the protection of usable water. Operators should provide the best available information about all formations containing water and their depths. This information could include data and interpretation of resistivity logs run on nearby wells. Information may also be obtained from state or tribal regulatory agencies and from local BLM offices.

### NOTICES

The privacy Act of 1974 and the regulation in 43 CFR 2.48(d) provide that you be furnished the following information in connection with information required by this application.

AUTHORITY: 30 U.S.C. 181 et seq., 351 et seq., 25 U.S.C. 396; 43 CFR 3160.

PRINCIPAL PURPOSE: The information is used to: (1) Evaluate, when appropriate, approve applications, and report completion of subsequent well operations, on a Federal or Indian lease; and (2) document for administrative use, information for the management, disposal and use of National Resource lands and resources, such as: (a) evaluating the equipment and procedures to be used during a proposed subsequent well operation and reviewing the completed well operations for compliance with the approved plan; (b) requesting and granting approval to perform those actions covered by 43 CFR 3162.3-2, 3162.3-3, and 3162.3-4; (c) reporting the beginning or resumption of production, as required by 43 CFR 3162.4-1(c)and (d) analyzing future applications to drill or modify operations in light of data obtained and methods used.

ROUTINE USES: Information from the record and/or the record will be transferred to appropriate Federal, State, local or foreign agencies, when relevant to civil, criminal or regulatory investigations or prosecutions in connection with congressional inquiries or to consumer reporting agencies to facilitate collection of debts owed the Government.

EFFECT OF NOT PROVIDING THE INFORMATION: Filing of this notice and report and disclosure of the information is mandatory for those subsequent well operations specified in 43 CFR 3162.3-2, 3162.3-3, 3162.3-4.

The Paperwork Reduction Act of 1995 requires us to inform you that:

The BLM collects this information to evaluate proposed and/or completed subsequent well operations on Federal or Indian oil and gas leases.

Response to this request is mandatory.

The BLM would like you to know that you do not have to respond to this or any other Federal agency-sponsored information collection unless it displays a currently valid OMB control number.

**BURDEN HOURS STATEMENT:** Public reporting burden for this form is estimated to average 8 hours per response, including the time for reviewing instructions, gathering and maintaining data, and completing and reviewing the form. Direct comments regarding the burden estimate or any other aspect of this form to U.S. Department of the Interior, Bureau of Land Management (1004-0137), Bureau Information Collection Clearance Officer (WO-630), 1849 C St., N.W., Mail Stop 401 LS, Washington, D.C. 20240

## **Additional Information**

### **Batch Well Data**

MAMMOTH 1 TB FED COM 10H, US Well Number: 3002546128, Case Number: NMNM113970, Lease Number: NMNM113970, Operator:MARATHON OIL PERMIAN LLC

MAMMOTH 1 WA FED COM 2H, US Well Number: 3002546130, Case Number: NMNM113970, Lease Number: NMNM113970, Operator:MARATHON OIL PERMIAN LLC

MAMMOTH 1 WA FED COM 7H, US Well Number: 3002546133, Case Number: NMNM113970, Lease Number: NMNM113970, Operator:MARATHON OIL PERMIAN LLC

MAMMOTH 1 TB FED COM 1H, US Well Number: 3002546127, Case Number: NMNM113970, Lease Number: NMNM113970, Operator:MARATHON OIL PERMIAN LLC

### **APPLICATION FOR**

NEW MEXICO STATE LAND OFFICE

# **COMMINGLING AND OFF-LEASE STORAGE**

## **ON STATE TRUST LANDS**



This application form is required for all commingling applications requiring approval by the Commissioner of Public Lands.

 Applicant:
 Marathon Oil LLC

 Mammoth 1 TB Federal Com 1H; Mammoth 1 TB Federal Com 10H

 Well Name:
 Mammoth 1 WA Federal Com 2H; Mammoth 1 WA Federal Com 7H

 Pool:
 Hardin Tank; Bone Spring & Hardin Tank; Wolfcamp

OGRID #: 372098 30-025-46127; 30-025-46128 30-025-46130; 30-025-46133

OPERATOR NAME: Marathon Oil LLC

OPERATOR ADDRESS: 990 Town & Country Blvd., Houston, TX 77024

### **APPLICATION REQUIREMENTS – SUBMIT:**

- 1. New Mexico Oil Conservation Division (NMOCD) application packet (or equivalent information if no application is required by NMOCD),
- 2. Commingling application fee of \$150.

CERTIFICATION: To the best of my knowledge,

- All business leases and rights-of-way necessary for conducting the proposed operation on State Trust lands have been applied for or obtained,
- The information submitted with this application is accurate and complete, and
- No loss will accrue to the state of New Mexico as a result of the proposed operation.

I also understand that **no action** will be taken on this application until the required information and fee are submitted to the State Land Office.

### Note: Statement must be completed by an individual with managerial and/or supervisory capacity.

Adrian Covarrubias

Print or Type Name

Signature

4/28/2022

Date

713-296-3368

Phone Number

acovarrubias@marathonoil.com

e-mail Address

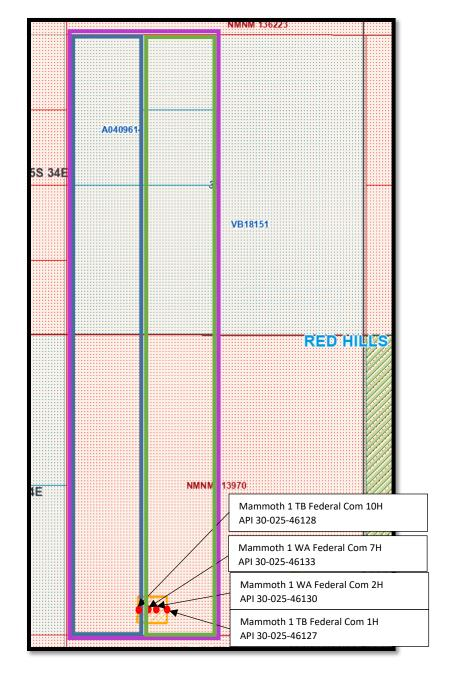
**Submit application to:** Commissioner of Public Lands Attn: Commingling Manager PO Box 1148 Santa Fe, NM 87504-1148

Questions? Contact the Commingling Manager: 505.827.5791

Upon approval, the requesting organization will receive an acknowledgment letter from the Commissioner of Public Lands.

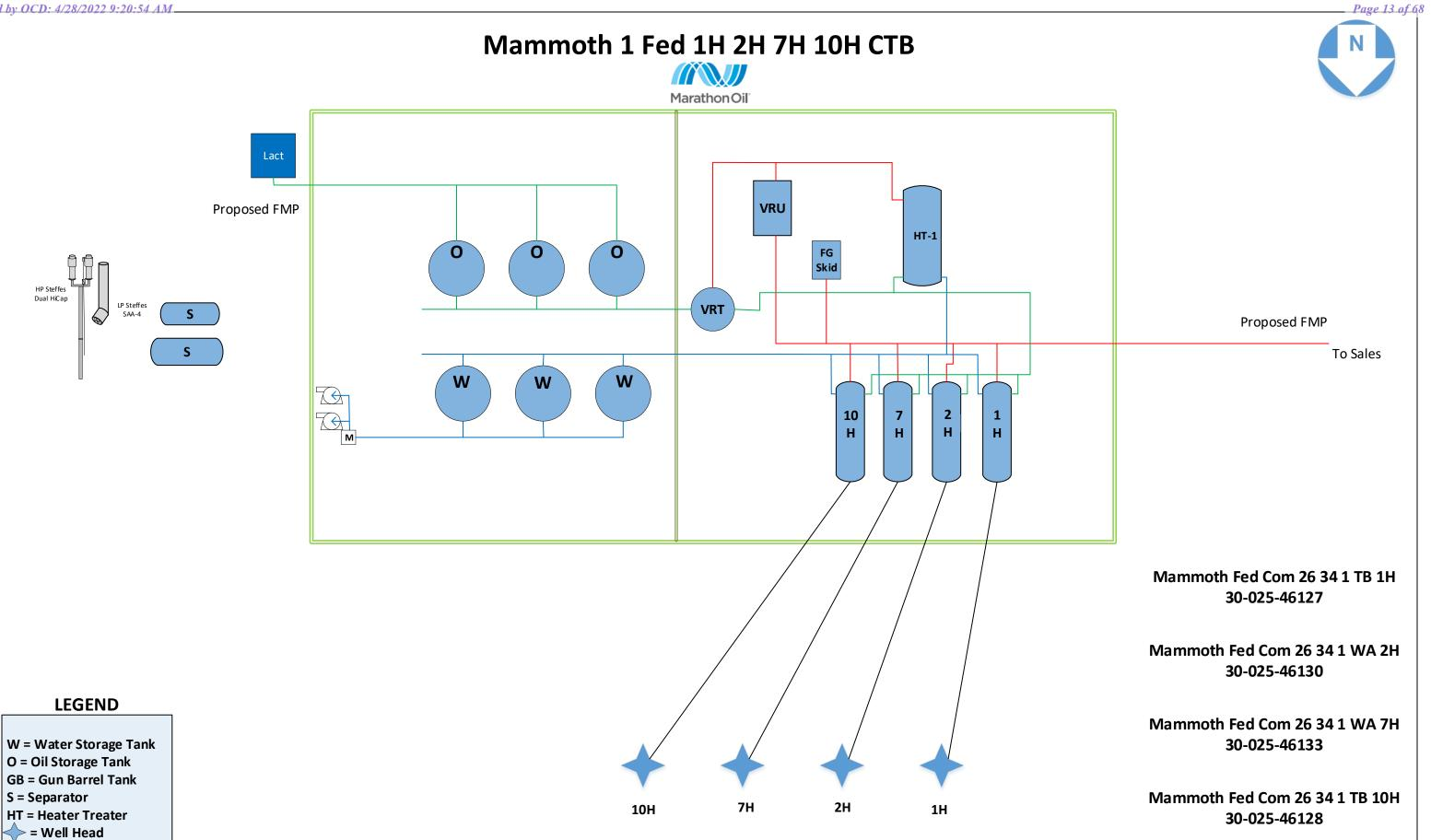
### SURFACE COMMINGLING MAMMOTH FEDERAL COM 1H 2H 7H 10H

### Lease Map



CA Pending (Wolfcamp) CA Pending (Bone Spring) CA Pending (Bone Spring) Mammoth Fed Com Pad Wells





G = Generator P = Pump

District I 1625 N. French Dr., Hobbs, NM 88240 Phone: (575) 393-6161 Fax: (575) 393-0720 District II 811 S. First St., Artesia, NM 88210 Phone: (575) 748-1283 Fax: (575) 748-9720 District III 1000 Rio Brazos Road, Aztec, NM 87410 Phone: (505) 334-6178 Fax: (505) 334-6170 District IV 1220 S. St. Francis Dr., Santa Fe, NM 87505 Phone: (505) 476-3460 Fax: (505) 476-3462

State of New Mexico Energy, Minerals & Natural Resources Department OIL CONSERVATION DIVISION 1220 South St. Francis Dr. Santa Fe, NM 87505

ID A CDE A CE DEDIG A TRAN DE A T

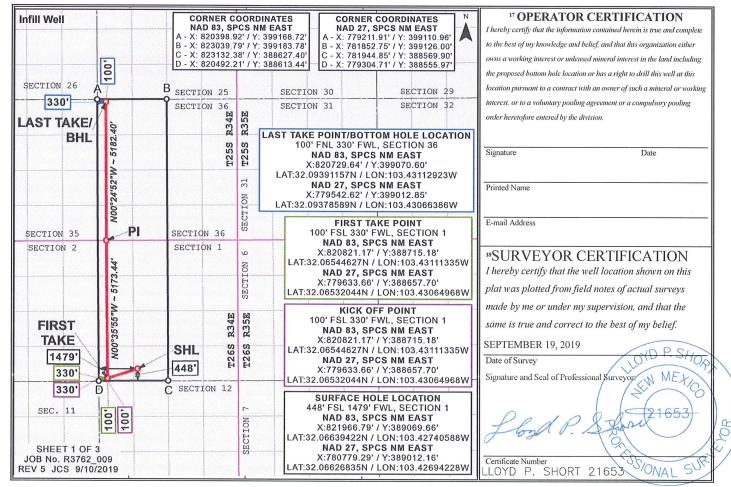
WELL LOCKERON IN

Form C-102 Revised August 1, 2011 Submit one copy to appropriate District Office

AMENDED REPORT

WELL LOCATION AND ACREAGE DEDICATION PLAT											
1	PI Number	r		<sup>2</sup> Pool Code	e		<sup>3</sup> Pool Na	me			
				98117		WC-025 (	G-09 S26350	4N; W0	OLFCA	MP	
<sup>4</sup> Property C	Code				<sup>6</sup> \	Vell Number					
				MAN	MMOTH 1 W	A FED COM			2H		
<sup>7</sup> OGRID N	No.					<sup>9</sup> Elevation					
37209	8				3281'						
<sup>10</sup> Surface Location											
UL or lot no.	Section	Township	Range	Lot Idn	Feet from the	North/South line	Feet from the	East	/West line	County	
N	1	26S	34E		448	SOUTH	1479	WE	ST	LEA	
			пBc	ttom Ho	le Location If	Different Fron	n Surface				
UL or lot no.	Section	Township	Range	Lot Idn	Feet from the	North/South line	Feet from the	East	/West line	County	
D	36	25S	34E		100	NORTH	330	WE	ST	LEA	
<sup>12</sup> Dedicated Acres	<sup>13</sup> Joint or	r Infill	<sup>4</sup> Consolidation	Code 15 Or	rder No.						
640.0											

No allowable will be assigned to this completion until all interests have been consolidated or a non-standard unit has been approved by the division.



Distances/areas relative to NAD 83 Combined Scale Factor: 0.99985482 Convergence: 00°29'26.29720"

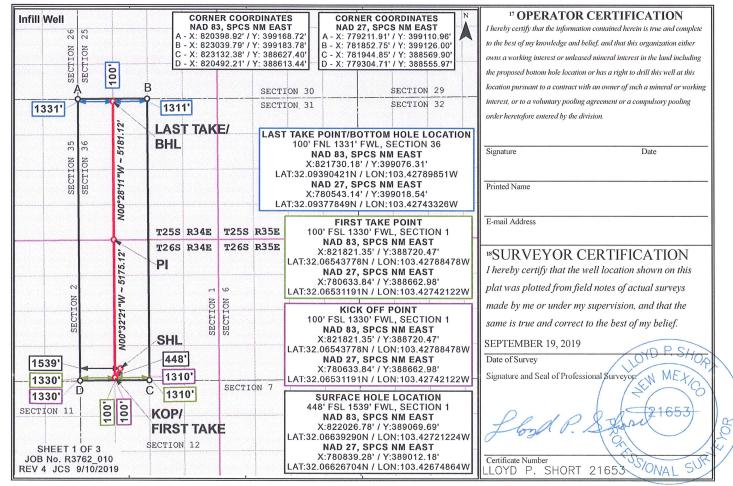
District I 1625 N. French Dr., Hobbs, NM 88240 Phone: (575) 393-6161 Fax: (575) 393-0720 District II 811 S. First St., Artesia, NM 88210 Phone: (575) 748-1283 Fax: (575) 748-9720 District III 1000 Rio Brazos Road, Aztec, NM 87410 Phone: (505) 334-6178 Fax: (505) 334-6170 District IV 1220 S. St. Francis Dr., Santa Fe, NM 87505 Phone: (505) 476-3460 Fax: (505) 476-3462

State of New Mexico Energy, Minerals & Natural Resources Department OIL CONSERVATION DIVISION 1220 South St. Francis Dr. Santa Fe, NM 87505 Form C-102 Revised August 1, 2011 Submit one copy to appropriate District Office

AMENDED REPORT

	WELL LOCATION AND ACREAGE DEDICATION PLAT											
1	API Numbe	r		<sup>2</sup> Pool Code	de <sup>3</sup> Pool Name							
			98117 WC-025 G-09 S263504N; WC									
<sup>4</sup> Property C	Code				<sup>5</sup> Property	Name			<sup>6</sup> V	Vell Number		
					7H							
<sup>7</sup> OGRID I	No.					<sup>9</sup> Elevation						
37209	8					3281'						
					<sup>10</sup> Surface	Location						
UL or lot no.	Section	Township	Range	Lot Idn	Feet from the	North/South line	Feet from the	East	t/West line	County		
N	1	26S	34E		448	SOUTH	1539	WE	ST	LEA		
			п Bo	ttom Ho	le Location It	Different Fron	n Surface					
UL or lot no.	Section	Township	Range	Lot Idn	Feet from the	North/South line	Feet from the	East	t/West line	County		
C	36	25S 34E 100 NORTH 1331 V								LEA		
<sup>12</sup> Dedicated Acres	<sup>13</sup> Joint o	r Infill	Consolidation	Code <sup>15</sup> Or	der No.							
640.0												


No allowable will be assigned to this completion until all interests have been consolidated or a non-standard unit has been approved by the division.



Distances/areas relative to NAD 83 Combined Scale Factor: 0.99985482 Convergence: 00°29'26.29720"

<u>District I</u> 1625 N. French Dr., Hol Phone: (575) 393-6161 <u>District II</u> 811 S. First St., Artesia, Phone: (575) 748-1283 I <u>District III</u> 1000 Rio Brazos Road, Phone: (505) 334-6178 I <u>District IV</u> 1220 S. St. Francis Dr., i Phone: (505) 476-3460 I	Fax: (575) 39 NM 88210 Fax: (575) 74 Aztec, NM 87 Fax: (505) 33 Santa Fe, NM	93-0720 8-9720 7410 4-6170 I 87505	Ener	State of New Mexico Energy, Minerals & Natural Resources Department OIL CONSERVATION DIVISION 1220 South St. Francis Dr. Santa Fe, NM 87505				Sub	Form C-1 Revised August 1, 20 Submit one copy to appropria District Offi			
			WELL LO	DCAT	ION AND	ACR	EAGE DEDIC	ATION PLA	Т			
<sup>1</sup> A	PI Numbe	r		<sup>2</sup> Pool	Code			<sup>3</sup> Pool Nat		ie		
30-0	025-46	5128		966	61	HARDIN TANK; BO				NE SPRING		
<sup>4</sup> Property C						roperty l				<sup>6</sup> V	Well Number	
325751				MAMMOTH 1 TB FED COM							10H	
<sup>7</sup> OGRID N	0.			<sup>8</sup> Operator Name							<sup>9</sup> Elevation	
372098	8			MARATHON OIL PERMIAN LLC							3281'	
					<sup>10</sup> Sur	face I	Location					
UL or lot no.	Section	Township	Range	Lot	Idn Feet f	rom the	North/South line	Feet from the	East	t/West line	County	
Ν	1	26S	34E		448	3	SOUTH	1569	WE	ST	LEA	
			и Вс	ttom l	Hole Locat	ion If	Different Fron	n Surface				
UL or lot no.	Section	Township	Range	Range         Lot Idn         Feet from the         North/South line         Feet from							County	
C	36	25S	34E		100	)	NORTH	2311	WE	ST	LEA	
<sup>12</sup> Dedicated Acres	<sup>13</sup> Joint o	or Infill	<sup>14</sup> Consolidation	Code	<sup>15</sup> Order No.							
320.0												

No allowable will be assigned to this completion until all interests have been consolidated or a non-standard unit has been approved by the division.



Distances/areas relative to NAD 83 Combined Scale Factor: 0.99985482 Convergence Angle: 00°29'26.29720"

Received by OCD: 4/28/2022 9:20:54 AM

1625 N. French Dr., Hobbs. NM 88240 Phone: (575) 393-6161 Fax: (575) 393-0720 <u>District III</u> 811 S. First St., Artesia, NM 88210 Phone: (575) 748-1283 Fax: (575) 748-9720 <u>District III</u> 1000 Rio Brazos Road, Aztec, NM 87410 Phone: (505) 334-6178 Fax: (505) 334-6170 <u>District IV</u>

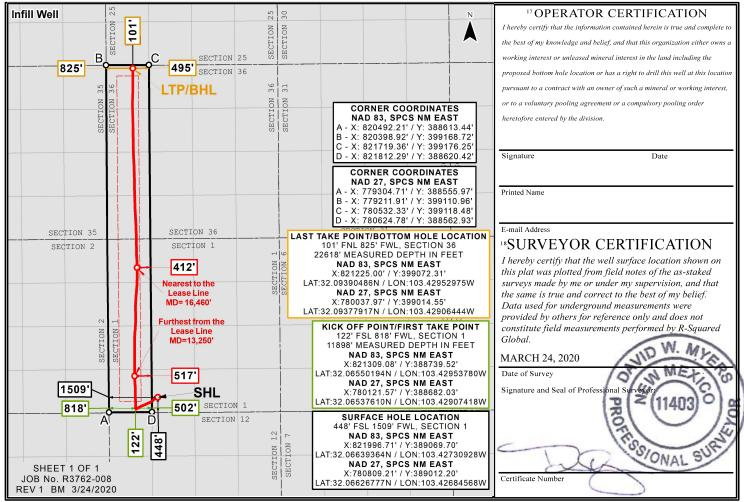
1220 S. St. Francis Dr. Santa Fe, NM 87505 Phone: (505) 476-3460 Fax: (505) 476-3462 State of New Mexico Energy, Minerals & Natural Resources Department OIL CONSERVATION DIVISION 1220 South St. Francis Dr. Santa Fe, NM 87505 Form C-102 Revised August 1, 2011 Submit one copy to appropriate District Office

AMENDED REPORT

### WELL LOCATION AND ACREAGE DEDICATION AS-DRILLED PLAT

320.0											
12 Dedicated Acres	13 Joint of	Infill <sup>14</sup> C	Consolidation C	Code <sup>15</sup> Or	der No.	-	•				
D	36	25S	25S 34E 101 NORTH 825 W							LEA	
UL or lot no.	Section	Township	Range	Lot Idn	Feet from the	North/South line	Feet from the	East/	/West line	County	
11			11 BC	ottom Hol	e Location If I	Different From S	urface				
Ν	1	26S	34E		448	SOUTH	1509	WE	ST	LEA	
UL or lot no.	Section	Township	Range	Lot Idn	Feet from the	North/South line	Feet from the	East/	/West line	County	
	<sup>10</sup> Surface Location										
372098 MARATHON OIL PERMIAN LLC										3281'	
<sup>7</sup> OGRID 1	No.				<sup>8</sup> Operator N	ame			9	Elevation	
32575				Ma		<sup>6</sup> Well Number 1H					
<sup>4</sup> Property C				20001	<u> </u>						
	30-025-46127 96661 Hardin Tank; Bone Spring										
1	API Numbe	r		<sup>2</sup> Pool Code		<sup>3</sup> Pool Name					

No allowable will be assigned to this completion until all interests have been consolidated or a non-standard unit has been approved by the division.



Distances/areas relative to NAD 83 Combined Scale Factor: 0.99985482 Convergence Angle: 00°29'26.29720"

# Page 17 of 68

Received by OCD: 4/28/2022 9:20:54 AM

1625 N. French Dr., Hobbs. NM 88240 Phone: (575) 393-6161 Fax: (575) 393-0720 <u>District III</u> 811 S. First St., Artesia, NM 88210 Phone: (575) 748-1283 Fax: (575) 748-9720 <u>District III</u> 1000 Rio Brazos Road, Aztec, NM 87410 Phone: (505) 334-6178 Fax: (505) 334-6170

1220 S. St. Francis Dr., Santa Fe, NM 87505 Phone: (505) 476-3460 Fax: (505) 476-3462

District IV

# State of New Mexico Energy, Minerals & Natural Resources Department OIL CONSERVATION DIVISION 1220 South St. Francis Dr. Santa Fe, NM 87505

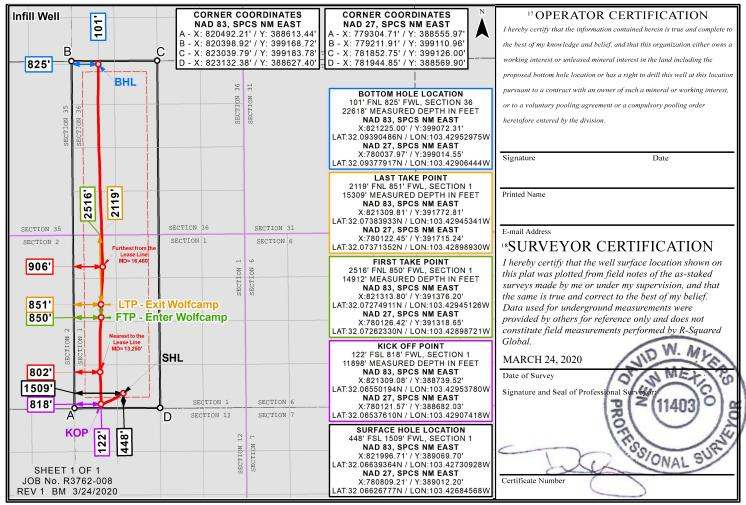
Form C-102 Revised August 1, 2011 Submit one copy to appropriate District Office

AMENDED REPORT

### WELL LOCATION AND ACREAGE DEDICATION AS-DRILLED PLAT

<sup>1</sup> API Number				<sup>2</sup> Pool Code		<sup>3</sup> Pool Name				
30-025-46127				96658		Hardin Tank; Wolfcamp				
<sup>4</sup> Property Code 325751				Property Name Mammoth 1 TB FED COM			6 -	Well Number $1\mathrm{H}$		
<sup>7</sup> OGRID No. 372098				<sup>8</sup> Operator Name MARATHON OIL PERMIAN LLC				<sup>9</sup> Elevation 3281'		
<sup>10</sup> Surface Location										
UL or lot no.	Section	Township	Range	Lot Idn	Feet from th	e North/South line	Feet from the	Eas	t/West line	County
N	1	26S	34E		448	SOUTH	1509	WE	EST	LEA
Bottom Hole Location If Different From Surface										
UL or lot no.	Section	Township	Range	Lot Idn	Feet from th	e North/South line	Feet from the	Eas	t/West line	County
D	36	25S	34E		101	NORTH	825	WE	EST	LEA
<sup>12</sup> Dedicated Acres	<sup>13</sup> Joint or	Infill <sup>14</sup> Co	onsolidation	Code <sup>15</sup> Or	der No.	-				
640.0										

No allowable will be assigned to this completion until all interests have been consolidated or a non-standard unit has been approved by the division.



Distances/areas relative to NAD 83 Combined Scale Factor: 0.99985482 Convergence Angle: 00°29'26.29720"

# Affidavit of Publication

STATE OF NEW MEXICO COUNTY OF LEA

I, Daniel Russell, Publisher of the Hobbs News-Sun, a newspaper published at Hobbs, New Mexico, solemnly swear that the clipping attached hereto was published in the regular and entire issue of said newspaper, and not a supplement thereof for a period of 1 issue(s).

> Beginning with the issue dated May 04, 2022 and ending with the issue dated May 04, 2022.

Juggel

Publisher

Sworn and subscribed to before me this 4th day of May 2022.

**Business Manager** 

My commission expires January 29, 2023 (Seal) GUSSIE BLACK Notary Public - State of New Mexico Commission # 1087526

This newspaper is duly qualified to publish legal notices or advertisements within the meaning of Section 3, Chapter 167, Laws of 1937 and payment of fees for said

My Comm. Expires Jan 29, 2023

LEGAL LEGAL LEGAL NOTICE May 4, 2022 Application of Marathon Oil Permian LLC for Surface Commingle: Notice to all affected parties, as well as the heirs and devisees of: the New Mexico State Land Office; EOG Resources, Inc.; OXY USA Inc.; LJA Charitable Investments, LLC; Pennies From Heaven, LLC c/o Bank of America; Franklin From Heaven, LLC C/O Bank of America; Franklin Mountain Royalty Investments, LLC; Monticello Minerals LLC; Rheiner Holdings, LLC; Prevail Energy LLC; Cayuga Royalties, LLC; Cyrene L. Inman, Successor Trustee of the Cyrene L. Inman Trust ult/a dated 1/26/1994; EMG Oil Properties, Inc. : Occurre Resources Inc.: Rost Oak Crown IV Irust u/l/a dated 1/26/1994; EMG Oil Properties, Inc.; Oscura Resources, Inc.; Post Oak Crown IV, LLC; Post Oak Crown IV-B, LLC; Good News Minerals, LLC; KMF Land, LLC; Zunis Energy, LLC; Mavros Minerals II, LLC; Oak Valley Mineral and Land, LP; Kaleb Smith; Deane Durham; Mike Moylett; Crown Oil Partners, LP; Collins & Jones Investments, LLC; LMC Energy LLC; Gerald G. Vavrek; Jesse A. Faught, Jr.; H. Jason Wacker; David W. Cromwell of Marathon Oil Permian LLC's Application for Surface Commingle. Marathon Oil Permian LLC, 990 Town & Country Blvd., Houston, TX 77024 is applying to the New Mexico Oil Conservation Division for administrative approval to surface commingle according to the provisions of NMAC 19.15.12.10 from the wells Mammoth 1 TB NMAC 19.15.12.10 from the wells Mammoth 1 TB Federal Com 1H (API 30-025-46127), Mammoth 1 TB Federal Com 10 H (API 30-025-46128), Mammoth 1 WA Federal Com 2H (API 30-025-46130), Mammoth 1 WA Federal Com 7H (API 30-025-46133), located in the Hardin Tank; Bone Spring, Pool (96661) and Hardin Tank; Wolfcamp Pool (96658), located in Section 1-T26S-R34E, Lea County, New Mexico. Any objection or requests for a hearing regarding this application must be submitted to the Division's Santa Fe office, 1220 South St. Francis Drive, Santa Fe, New Mexico, 87505 in Francis Drive, Santa Fe, New Mexico, 87505 in writing within 20 days from the date the Oil Conservation Division receives Marathon's application. Any interested party with questions or comments. may contact Adrian Coarrubias, acovarrubias@marathonoil.com, 7.13-296-3159. #37620

01104570

00266394

DOLORES SERNA MODRALL, SPERLING, ROEHL, HARRIS & P. O. BOX 2168 ALBUQUERQUE, NM 87103-2168

Received by MCD.S/28/2022 9:20:54 AM U.S. Department of the Interior BUREAU OF LAND MANAGEMENT	Sundry Print Reportes 08/22/2022		
Well Name: MAMMOTH 1 TB FED COM	Well Location: T26S / R34E / SEC 1 / SESW / 32.0663942 / -103.4274059	County or Parish/State: LEA / NM	
Well Number: 1H	Type of Well: OIL WELL	Allottee or Tribe Name:	
Lease Number: NMNM113970	Unit or CA Name:	Unit or CA Number:	
<b>US Well Number:</b> 3002546127	Well Status: Drilling Well	<b>Operator:</b> MARATHON OIL PERMIAN LLC	

### **Subsequent Report**

Sundry ID: 2688208

Type of Submission: Subsequent Report

Date Sundry Submitted: 08/22/2022

Date Operation Actually Began: 08/19/2022

Type of Action: Drilling Operations Time Sundry Submitted: 10:37

Actual Procedure: Marathon Oil Permian LLC encountered the Wolfcamp formation during drilling operations from 14912' MD to 15309' MD. Please revise the drilling plan for this well to include the Wolfcamp pool. Casing and cement design did not change. Please see attached C-102s for both Bone Spring and Wolfcamp formation.

## SR Attachments

### **PActual Procedure**

DHC5217\_Order\_20220822103548.pdf

BLM\_Accepted\_\_\_Mammoth\_1\_TB\_Fed\_Com\_1H\_\_\_DHC\_\_\_6.2.2022\_20220822103547.pdf

20200324\_R3762\_008\_\_\_MAMMOTH\_1\_TB\_FED\_COM\_1H\_\_BONE\_SPRING\_\_REV.\_1\_\_CERTIFIED\_AS\_ \_DRILLED\_20220819085003.pdf

20200324\_R3762\_008\_\_\_MAMMOTH\_1\_TB\_FED\_COM\_1H\_\_WOLFCAMP\_\_REV.\_1\_\_CERTIFIED\_AS\_\_D RILLED\_20220819085003.pdf

Received by OCD: 4/28/2022 9:20:54 AM Well Name: MAMMOTH 1 TB FED COM	Well Location: T26S / R34E / SEC 1 / SESW / 32.0663942 / -103.4274059	County or Parish/State: LEA /1 of County NM
Well Number: 1H	Type of Well: OIL WELL	Allottee or Tribe Name:
Lease Number: NMNM113970	Unit or CA Name:	Unit or CA Number:
US Well Number: 3002546127	Well Status: Drilling Well	<b>Operator:</b> MARATHON OIL PERMIAN LLC

### Operator

I certify that the foregoing is true and correct. Title 18 U.S.C. Section 1001 and Title 43 U.S.C. Section 1212, make it a crime for any person knowingly and willfully to make to any department or agency of the United States any false, fictitious or fraudulent statements or representations as to any matter within its jurisdiction. Electronic submission of Sundry Notices through this system satisfies regulations requiring a

**Operator Electronic Signature: ADRIAN COVARRUBIAS** 

Signed on: AUG 22, 2022 10:37 AM

Zip:

Name: MARATHON OIL PERMIAN LLC

Title: regulatory Compliance Representative

Street Address: 990 TOWN & COUNTRY BLVD

City: HOUSTON

State: TX

Phone: (713) 296-3368

Email address: acovarrubias@marathonoil.com

### Field

Representative Name: Street Address: City: State: Phone: Email address:

### **Federal Communitization Agreement**

Contract No.

THIS AGREEMENT, entered into as of the 1st of May 2022, by and between the parties subscribing, ratifying, or consenting hereto, such parties being hereinafter referred to as "parties hereto."

### WITNESSETH:

WHEREAS, the Act of February 25, 1920 (41 Stat. 437), as amended and supplemented, authorizes communitization or drilling agreements communitizing or pooling a Federal oil and gas lease, or any portion thereof, with other lands, whether or not owned by the United States, when separate tracts under such Federal lease cannot be independently developed and operated in conformity with an established well-spacing program for the field or area and such communitization or pooling is determined to be in the public interest; and

WHEREAS, the parties hereto own working, royalty or other leasehold interests, or operating rights under the oil and gas leases and lands subject to this agreement which cannot be independently developed and operated in conformity with the well-spacing program established for the field or area in which said lands are located; and

WHEREAS, the parties hereto desire to communitize and pool their respective mineral interests in lands subject to this agreement for the purpose of developing and producing communitized substances in accordance with the terms and conditions of this agreement:

NOW, THEREFORE, in consideration of the premises and the mutual advantages to the parties hereto, it is mutually covenanted and agreed by and between the parties hereto as follows:

1. The lands covered by this agreement (hereinafter referred to as "communitized area") are described as follows:

Township 26 South, Range 34 East, N.M.P.M.: Section 1: E/2W/2 Lea County, New Mexico;

Township 25 South, Range 34 East, N.M.P.M.: Section 36: E/2W/2 Lea County, New Mexico

containing 320.000 acres, more or less, and this agreement shall include only the Bone Springs Formation underlying said lands and the natural gas and associated liquid hydrocarbons or oil (hereinafter referred to as "communitized substances,") producible from such formation.

Mammoth 1 TB Federal Com  $\#10\,\mathrm{H}$  State/Fed Communinitization Agreement  $\mathrm{E}/2\mathrm{W}/2$  Bone Springs

- 2. Attached hereto and made a part of this agreement for all purposes is Exhibit "A", a plat designating the communitized area and, Exhibit "B", designating the operator of the communitized area and showing the acreage, percentage and ownership of oil and gas interests in all lands within the communitized area, and the authorization, if any, for communitizing or pooling any patented or fee lands within the communitized area.
- 3. The Operator of the communitized area shall be Marathon Oil Permian LLC, 990 Town & Country Blvd., Houston, TX, 77024. All matters of operation shall be governed by the operator under and pursuant to the terms and provisions of this agreement. A successor operator may be designated by the owners of the working interest in the communitized area and four (4) executed copies of a designation of successor operator shall be filed with the Authorized Officer.
- 4. Operator shall furnish the Secretary of the Interior, or his authorized representative, with a log and history of any well drilled on the communitized area, monthly reports of operations, statements of oil and gas sales and royalties, and such other reports as are deemed necessary to compute monthly the royalty due the United States, as specified in the applicable oil and gas regulations.
- 5. The communitized area shall be developed and operated as an entirety, with the understanding and agreement between the parties hereto that all communitized substances produced therefrom shall be allocated among the leaseholds comprising said area in the proportion that the acreage interest of leasehold bears to the entire acreage interest committed to this agreement.

All proceeds, 8/8ths, attributed to unleased Federal or Indian lands included within the CA area are to be paid into the appropriate Unleased Lands Account or Indian Trust Account by the designated operator until the land is leased or ownership is established.

- 6. The royalties payable on communitized substances allocated to the individual leases comprising the communitized area and the rentals provided for in said leases shall be determined and paid on the basis prescribed in each of the individual leases. Payments of rentals under the terms of leases subject to this agreement shall not be affected by this agreement except as provided for under the terms and provisions of said leases or as may herein be otherwise provided. Except as herein modified and changed, the oil and gas leases subject to this agreement shall remain in full force and effect as originally made and issued. It is agreed that for any Federal lease bearing a sliding-or-step-scale rate of royalty, such rate shall be determined separately as to production from each communitized lease production, provided, however, as to leases where the rate of royalty for gas is based on total lease production per day such rate shall be determined by the sum of all communitized production allocated to such a lease plus any noncommunitized lease production.
- 7. There shall be no obligation on the lessees to offset any well or wells completed in the same formation as covered by this agreement on separate component tracts into which the communitized area is now or may hereafter be divided, nor shall any lessee be required to measure separately communitized substances by reason of the diverse ownership thereof, but the lessees hereto shall not be released from their obligation to protect said communitized area from drainage of communitized substances by a well or wells which may be drilled offsetting said area.

- 8. The commencement, completion, continued operation, or production of a well or wells for communitized substances on the communitized area shall be construed and considered as the commencement, completion, continued operation, or production on each and all of the lands within and comprising said communitized area, and operations or production pursuant to this agreement shall be deemed to be operations or production as to each lease committed hereto.
- 9. Production of communitized substances and disposal thereof shall be in conformity with allocation, allotments, and quotas made or fixed by any duly authorized person or regulatory body under applicable Federal or State statutes. This agreement shall be subject to all applicable Federal and State laws or executive orders, rules, and regulations, and no party hereto shall suffer a forfeiture or be liable in damages for failure to comply with any of the provisions of this agreement if such compliance is prevented by, or if such failure results from, compliance with any such laws, orders, rules or regulations.
- 10. The date of this agreement is May 1, 2022 and it shall become effective as of this date or from the onset of production of communitized substances, whichever is earlier upon execution by the necessary parties, notwithstanding the date of execution, and upon approval by the Secretary of the Interior or by his duly authorized representative, and shall remain in force and effect for a period of 2 years and for as long as communitized substances are, or can be, produced from the communitized area in paying quantities: Provided, that prior to production in paying quantities from the communitized area and upon fulfillment of all requirements of the Secretary of the Interior, or his duly authorized representative, with respect to any dry hole or abandoned well, this agreement may be terminated at any time by mutual agreement of the parties hereto. This agreement shall not terminate upon cessation of production if, within 60 days thereafter, reworking or drilling operations on the communitized area are commenced and are thereafter conducted with reasonable diligence during the period of nonproduction. The 2-year term of this agreement will not in itself serve to extend the term of any Federal lease which would otherwise expire during said period.
- 11. The covenants herein shall be construed to be covenants running with the land with respect to the communitized interests of the parties hereto and their successors in interest until this agreement terminates, and any grant, transfer, or conveyance of any such land or interest subject hereto, whether voluntary or not, shall be and hereby is conditioned upon the assumption of all obligations hereunder by the grantee, transferee, or other successor in interest, and as to Federal lands shall be subject to approval by the Secretary of the Interior, or his duly authorized representative.
- 12. It is agreed between the parties hereto that the Secretary of the Interior, or his duly authorized representative, shall have the right of supervision over all Fee and State mineral operations within the communitized area to the extent necessary to monitor production and measurement, and assure that no avoidable loss of hydrocarbons occur in which the United States has an interest pursuant to applicable oil and gas regulations of the Department of the Interior relating to such production and measurement.

- 13. This agreement shall be binding upon the parties hereto and shall extend to and be binding upon their respective heirs, executors, administrators, successors and assigns.
- 14. This agreement may be executed in any number of counterparts, no one of which needs to be executed by all parties, or may be ratified or consented to by separate instrument, in writing, specifically referring hereto and shall be binding upon all parties who have executed such a counterpart, ratification or consent hereto with the same force and effect as if all parties had signed the same document.
- 15. <u>Nondiscrimination:</u> In connection with the performance of work under this agreement, the Operator agrees to comply with all of the provisions of Section 202 (1) to (7) inclusive, of Executive Order 11246 (30 F.R. 12319), as amended which are hereby incorporated by reference in this agreement.

IN WITNESS WHEREOF, the parties hereto have executed this agreement as of the day and year first written and have set opposite their respective names the date of execution.

Marathon Oil Permian LLC

By:

Glen J. Hodge, Attorney-in-fact

Date

### ACKNOWLEDGEMENT

STATE OF <u>TEXAS</u>) ) ss. COUNTY OF <u>HARRIS</u>)

On this \_\_\_\_\_\_ day of \_\_\_\_\_\_, 2022, before me, a Notary Public for the State of Texas, personally appeared <u>Glen J. Hodge</u>, known to me to be the Attorney-in-fact for <u>Marathon Oil Permian</u> <u>LLC</u>, a Delaware limited liability company, the company that executed the foregoing instrument and acknowledged to me such company executed the same.

(SEAL)

My Commission Expires

Notary Public

### **OPERATOR/WORKING INTEREST OWNER**

I, the undersigned, hereby certify, on behalf of **Marathon Oil Permian LLC**, Operator of this Communitization Agreement, that all working interest owners (i.e., lessees of record and operating rights owners) shown on Exhibit B attached to this Agreement are, to the best of my knowledge, the working interest owners of the leases subject to this Agreement, and that the written consents of all of the named owners have been obtained and will be made available to the BLM immediately upon request.

Date

By:

Glen J. Hodge, Attorney-in-fact

# ACKNOWLEDGEMENT

STATE OF <u>TEXAS</u>) ) ss. COUNTY OF HARRIS )

On this \_\_\_\_\_\_ day of \_\_\_\_\_\_, 2022, before me, a Notary Public for the State of Texas, personally appeared <u>Glen J. Hodge</u>, known to me to be the Attorney-in-fact for <u>Marathon Oil Permian</u> <u>LLC</u>, a Delaware limited liability company, the company that executed the foregoing instrument and acknowledged to me such company executed the same.

(SEAL)

My Commission Expires

Notary Public

.

### LESSEE OF RECORD/WORKING INTEREST OWNER

### OXY USA INC.

Date	By: Name: Title:
	ACKNOWLEDGEMENT
STATE OF TEXAS	
personally appeared	), 2022, before me, a Notary Public for the State of Texas,, known to me to be for OXY at executed the foregoing instrument and acknowledged to me such ame.

(SEAL)

My Commission Expires

Notary Public in and for the State of Texas

### WORKING INTEREST OWNER

### EOG Resources, Inc.

 By:
Name:

\_\_\_\_\_

Title:

# ACKNOWLEDGEMENT

STATE OF	)
	) ss.
COUNTY OF	)

On this \_\_\_\_\_ day of \_\_\_\_\_\_, 2022, before me, a Notary Public for the State of Texas, personally appeared \_\_\_\_\_\_\_, known to me to be \_\_\_\_\_\_ for **EOG Resources, Inc.**, the company that executed the foregoing instrument and acknowledged to me such corporation executed the same.

(SEAL)

Date

My Commission Expires

Notary Public

Mammoth 1 TB Federal Com  $\#10\,\mathrm{H}$  State/Fed Communinitization Agreement  $\mathrm{E}/2\mathrm{W}/2$  Bone Springs

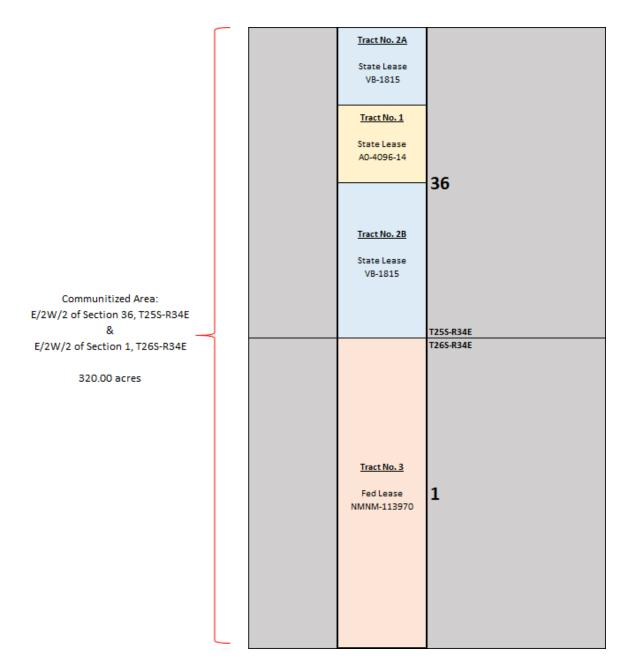
### **EXHIBIT A**

To Communitization Agreement dated May 1, 2022

Plat of communitized area covering the:

E/2W/2 of Section 36 T25S, R34E, and E2W/2 of Section 1 T26S, R34E, NMPM, Lea County, NM.

Mammoth 1 TB Federal Com #10H: 30-025-46128



Mammoth 1 TB Federal Com  $\#10\,\mathrm{H}$  State/Fed Communinitization Agreement  $\mathrm{E}/2\mathrm{W}/2$  Bone Springs

.

### EXHIBIT B

To Communitization Agreement dated May 1, 2022 embracing:

Township 26 South, Range 34 East, N.M.P.M.: Section 1: E/2W/2Lea County, New Mexico;

Township 25 South, Range 34 East, N.M.P.M.: Section 36: E/2W/2 Lea County, New Mexico

Operator of Communitized Area: Marathon Oil Permian LLC

### **DESCRIPTION OF LEASES COMMITTED:**

### Tract No. 1

Lease Serial No.:	A0-0496-0014		
Lease Date:	April 21, 1931		
Lease Term:	10 years		
Lessor:	State of New Mexico		
Original Lessee:	Fred Luthy		
Present Lessee:	Estate of Fred Luthy - 100.00%		
Authority to Pool:	NMOCD Compulsory Pooling Order N	No. R-20331-A	
Description of Land Committed:	Township 25 South, Range 34 East, 1	N.M.P.M.	
	Section 36: SE/4NW/4		
	Lea County, New Mexico		
Number of Acres:	40.00		
Royalty Rate:	12.50%		
Name of Working Interest Owners:	Marathon Oil Permian LLC	100.000000%	
Name and Percent of ORRI Owners:	Pennies from Heaven LLC	1.388889%	
	Cyrene L. Inman, Trustee of the		
	Cyrene K. Inman Trust	1.388889%	
	Tierra Royalties, LLC		
	Franklin Mountain		
	Royalty Investments, LLC	0.888969%	
	Oscura Resources, Inc		
	EMG Oil Properties, Inc	2.041666%	
	Branex Resources, Inc		

### DESCRIPTION OF LEASES COMMITTED (continued):

### Tract No. 2A

Lease Serial No.:
Lease Date:
Lease Term:
Lessor:
Original Lessee:
Present Lessee:
Authority to Pool:
Description of Land Committed:

Number of Acres: Royalty Rate: Name of Working Interest Owners: Name and Percent of ORRI Owners:

# <u>Tract No. 2B</u>

Lease Serial No.:
Lease Date:
Lease Term:
Lessor:
Original Lessee:
Present Lessee:
Authority to Pool:
Description of Land Committed:

Number of Acres: Royalty Rate: Name of Working Interest Owners: Name and Percent of ORRI Owners:

.

### DESCRIPTION OF LEASES COMMITTED (continued):

# Tract No. 3

Lease Serial No.:
Lease Date:
Lease Term:
Lessor:
Original Lessee:
Present Lessee:
Authority to Pool:
Description of Land Committed:

Number of Acres: Royalty Rate: Name of Working Interest Owners: Name and Percent of ORRI Owners:

NMNM-113970
June 1, 2005
10 years
The United States of America
J Bar Cane Inc.
OXY USA Inc.
NMOCD Compulsory Pooling Order No. R-20331-A
Township 26 South, Range 34 East, N.M.P.M.
Section 1: E/2W/2
Lea County, New Mexico
160.00
12.50%
Marathon Oil Permian LLC100.00000%
OXY USA Inc7.500000%
CEP Minerals LLC0.700000%
Post Oak Crown IV, LLC0.035860%
Post Oak Crown IV-B, LLC0.212533%
Wells Fargo Central Pacific Holdings0.095215%
Crown Oil Partners, LP0.203429%
Crown Oil Partners IV Management, LP0.096606%
Collins & Jones Investments, LLC0.027271%
LMC Energy0.004546%
Gerard G. Vavrek0.004895%
Jesse A. Faught, Jr0.003314%
H. Jason Wacker0.003138%
David M. Cromwell0.003137%
Crown Ventures III, LLC0.001292%
Crown Oil Partners IV
Employee Holdings, LLC0.008764%
Zunis Energy, LLC0.510000%
James F. Adelson, Trustee of the
James F. Adelson Revocable Trust0.090000%

### **<u>RECAPITULATION</u>**

Tract numbers	Number of Acres Committed	Percentage of Interest in Communitized Area
Tract No. 1	40.00	12.50%
Tract No. 2A	40.00	12.50%
Tract No. 2B	80.00	25.00%
Tract No. 3	160.00	50.00%
Totals	320.00	100.00%

Mammoth 1 TB Federal Com #10H Fed/State Communinitization Agreement E/2W/2 Bone Springs

•

### **Federal Communitization Agreement**

Contract No.

THIS AGREEMENT, entered into as of the 1st of May 2022, by and between the parties subscribing, ratifying, or consenting hereto, such parties being hereinafter referred to as "parties hereto."

### WITNESSETH:

WHEREAS, the Act of February 25, 1920 (41 Stat. 437), as amended and supplemented, authorizes communitization or drilling agreements communitizing or pooling a Federal oil and gas lease, or any portion thereof, with other lands, whether or not owned by the United States, when separate tracts under such Federal lease cannot be independently developed and operated in conformity with an established well-spacing program for the field or area and such communitization or pooling is determined to be in the public interest; and

WHEREAS, the parties hereto own working, royalty or other leasehold interests, or operating rights under the oil and gas leases and lands subject to this agreement which cannot be independently developed and operated in conformity with the well-spacing program established for the field or area in which said lands are located; and

WHEREAS, the parties hereto desire to communitize and pool their respective mineral interests in lands subject to this agreement for the purpose of developing and producing communitized substances in accordance with the terms and conditions of this agreement:

NOW, THEREFORE, in consideration of the premises and the mutual advantages to the parties hereto, it is mutually covenanted and agreed by and between the parties hereto as follows:

1. The lands covered by this agreement (hereinafter referred to as "communitized area") are described as follows:

Township 26 South, Range 34 East, N.M.P.M.: Section 1: W/2 Lea County, New Mexico;

Township 25 South, Range 34 East, N.M.P.M.: Section 36: W/2 Lea County, New Mexico

containing 640.000 acres, more or less, and this agreement shall include only the Wolfcamp Formation underlying said lands and the natural gas and associated liquid hydrocarbons or oil (hereinafter referred to as "communitized substances,") producible from such formation.

Mammoth 1 WA Federal Com #2H Mammoth 1 WA Federal Com #7H Fed/State Communinitization Agreement W/2 Wolfcamp

- 2. Attached hereto and made a part of this agreement for all purposes is Exhibit "A", a plat designating the communitized area and, Exhibit "B", designating the operator of the communitized area and showing the acreage, percentage and ownership of oil and gas interests in all lands within the communitized area, and the authorization, if any, for communitizing or pooling any patented or fee lands within the communitized area.
- 3. The Operator of the communitized area shall be Marathon Oil Permian LLC, 990 Town & Country Blvd., Houston, TX, 77024. All matters of operation shall be governed by the operator under and pursuant to the terms and provisions of this agreement. A successor operator may be designated by the owners of the working interest in the communitized area and four (4) executed copies of a designation of successor operator shall be filed with the Authorized Officer.
- 4. Operator shall furnish the Secretary of the Interior, or his authorized representative, with a log and history of any well drilled on the communitized area, monthly reports of operations, statements of oil and gas sales and royalties, and such other reports as are deemed necessary to compute monthly the royalty due the United States, as specified in the applicable oil and gas regulations.
- 5. The communitized area shall be developed and operated as an entirety, with the understanding and agreement between the parties hereto that all communitized substances produced therefrom shall be allocated among the leaseholds comprising said area in the proportion that the acreage interest of leasehold bears to the entire acreage interest committed to this agreement.

All proceeds, 8/8ths, attributed to unleased Federal or Indian lands included within the CA area are to be paid into the appropriate Unleased Lands Account or Indian Trust Account by the designated operator until the land is leased or ownership is established.

- 6. The royalties payable on communitized substances allocated to the individual leases comprising the communitized area and the rentals provided for in said leases shall be determined and paid on the basis prescribed in each of the individual leases. Payments of rentals under the terms of leases subject to this agreement shall not be affected by this agreement except as provided for under the terms and provisions of said leases or as may herein be otherwise provided. Except as herein modified and changed, the oil and gas leases subject to this agreement shall remain in full force and effect as originally made and issued. It is agreed that for any Federal lease bearing a sliding-or-step-scale rate of royalty, such rate shall be determined separately as to production from each communitized lease production, provided, however, as to leases where the rate of royalty for gas is based on total lease production per day such rate shall be determined by the sum of all communitized production allocated to such a lease plus any noncommunitized lease production.
- 7. There shall be no obligation on the lessees to offset any well or wells completed in the same formation as covered by this agreement on separate component tracts into which the communitized area is now or may hereafter be divided, nor shall any lessee be required to measure separately communitized substances by reason of the diverse ownership thereof, but the lessees hereto shall not be released from their obligation to protect said communitized area from drainage of communitized substances by a well or wells which may be drilled offsetting said area.

Mammoth 1 WA Federal Com #2H Mammoth 1 WA Federal Com #7H Fed/State Communinitization Agreement W/2 Wolfcamp

- 8. The commencement, completion, continued operation, or production of a well or wells for communitized substances on the communitized area shall be construed and considered as the commencement, completion, continued operation, or production on each and all of the lands within and comprising said communitized area, and operations or production pursuant to this agreement shall be deemed to be operations or production as to each lease committed hereto.
- 9. Production of communitized substances and disposal thereof shall be in conformity with allocation, allotments, and quotas made or fixed by any duly authorized person or regulatory body under applicable Federal or State statutes. This agreement shall be subject to all applicable Federal and State laws or executive orders, rules, and regulations, and no party hereto shall suffer a forfeiture or be liable in damages for failure to comply with any of the provisions of this agreement if such compliance is prevented by, or if such failure results from, compliance with any such laws, orders, rules or regulations.
- 10. The date of this agreement is May 1, 2022 and it shall become effective as of this date or from the onset of production of communitized substances, whichever is earlier upon execution by the necessary parties, notwithstanding the date of execution, and upon approval by the Secretary of the Interior or by his duly authorized representative, and shall remain in force and effect for a period of 2 years and for as long as communitized substances are, or can be, produced from the communitized area in paying quantities: Provided, that prior to production in paying quantities from the communitized area and upon fulfillment of all requirements of the Secretary of the Interior, or his duly authorized representative, with respect to any dry hole or abandoned well, this agreement may be terminated at any time by mutual agreement of the parties hereto. This agreement shall not terminate upon cessation of production if, within 60 days thereafter, reworking or drilling operations on the communitized area are commenced and are thereafter conducted with reasonable diligence during the period of nonproduction. The 2-year term of this agreement will not in itself serve to extend the term of any Federal lease which would otherwise expire during said period.
- 11. The covenants herein shall be construed to be covenants running with the land with respect to the communitized interests of the parties hereto and their successors in interest until this agreement terminates, and any grant, transfer, or conveyance of any such land or interest subject hereto, whether voluntary or not, shall be and hereby is conditioned upon the assumption of all obligations hereunder by the grantee, transferee, or other successor in interest, and as to Federal lands shall be subject to approval by the Secretary of the Interior, or his duly authorized representative.
- 12. It is agreed between the parties hereto that the Secretary of the Interior, or his duly authorized representative, shall have the right of supervision over all Fee and State mineral operations within the communitized area to the extent necessary to monitor production and measurement, and assure that no avoidable loss of hydrocarbons occur in which the United States has an interest pursuant to applicable oil and gas regulations of the Department of the Interior relating to such production and measurement.
- 13. This agreement shall be binding upon the parties hereto and shall extend to and be binding upon their respective heirs, executors, administrators, successors and assigns.

Mammoth 1 WA Federal Com #2H Mammoth 1 WA Federal Com #7H Fed/State Communinitization Agreement W/2 Wolfcamp

- 14. This agreement may be executed in any number of counterparts, no one of which needs to be executed by all parties, or may be ratified or consented to by separate instrument, in writing, specifically referring hereto and shall be binding upon all parties who have executed such a counterpart, ratification or consent hereto with the same force and effect as if all parties had signed the same document.
- 15. <u>Nondiscrimination</u>: In connection with the performance of work under this agreement, the Operator agrees to comply with all of the provisions of Section 202 (1) to (7) inclusive, of Executive Order 11246 (30 F.R. 12319), as amended which are hereby incorporated by reference in this agreement.

IN WITNESS WHEREOF, the parties hereto have executed this agreement as of the day and year first written and have set opposite their respective names the date of execution.

Marathon Oil Permian LLC

Date

By:

Glen J. Hodge, Attorney-in-fact

# ACKNOWLEDGEMENT

STATE OF <u>TEXAS</u>) ) ss. COUNTY OF <u>HARRIS</u>)

On this \_\_\_\_\_\_ day of \_\_\_\_\_\_, 2022, before me, a Notary Public for the State of Texas, personally appeared <u>Glen J. Hodge</u>, known to me to be the Attorney-in-fact for <u>Marathon Oil</u> <u>Permian LLC</u>, a Delaware limited liability company, the company that executed the foregoing instrument and acknowledged to me such company executed the same.

(SEAL)

My Commission Expires

Notary Public

Mammoth 1 WA Federal Com #2H Mammoth 1 WA Federal Com #7H Fed/State Communinitization Agreement W/2 Wolfcamp

### **OPERATOR/WORKING INTEREST OWNER**

I, the undersigned, hereby certify, on behalf of **Marathon Oil Permian LLC**, Operator of this Communitization Agreement, that all working interest owners (i.e., lessees of record and operating rights owners) shown on Exhibit B attached to this Agreement are, to the best of my knowledge, the working interest owners of the leases subject to this Agreement, and that the written consents of all of the named owners have been obtained and will be made available to the BLM immediately upon request.

Date

By:

Glen J. Hodge, Attorney-in-fact

# ACKNOWLEDGEMENT

STATE OF <u>TEXAS</u>) ) ss. COUNTY OF <u>HARRIS</u>)

On this \_\_\_\_\_\_ day of \_\_\_\_\_\_, 2022, before me, a Notary Public for the State of Texas, personally appeared <u>Glen J. Hodge</u>, known to me to be the Attorney-in-fact for <u>Marathon Oil</u> <u>Permian LLC</u>, a Delaware limited liability company, the company that executed the foregoing instrument and acknowledged to me such company executed the same.

(SEAL)

My Commission Expires

Notary Public

Mammoth 1 WA Federal Com #2H Mammoth 1 WA Federal Com #7H Fed/State Communinitization Agreement W/2 Wolfcamp

# LESSEE OF RECORD/WORKING INTEREST OWNER

### OXY USA INC.

Date	Name: Title:	
	ACKNOWLED	GEMENT
STATE OF TEXAS ) ) COUNTY OF HARRIS )		
On this day of State of Texas, personally appeared		, 2022, before me, a Notary Public for the , known to me to be Inc., the company that executed the foregoing

(SEAL)

My Commission Expires

Notary Public in and for the State of Texas

Mammoth 1 WA Federal Com #2H Mammoth 1 WA Federal Com #7H Fed/State Communinitization Agreement W/2 Wolfcamp

.

# WORKING INTEREST OWNER

# EOG Resources, Inc.

	By:
Date	Name:
	Title:
	ACKNOWLEDGEMENT
STATE OF	) )

) ss. COUNTY OF \_\_\_\_\_)

On this \_\_\_\_\_ day of \_\_\_\_\_, 2022, before me, a Notary Public for the State of Texas, personally appeared \_\_\_\_\_\_, known to me to be \_\_\_\_\_\_ for **EOG Resources, Inc.,** the company that executed the foregoing instrument and acknowledged to me such corporation executed the same.

(SEAL)

My Commission Expires

Notary Public

Mammoth 1 WA Federal Com #2H Mammoth 1 WA Federal Com #7H Fed/State Communinitization Agreement W/2 Wolfcamp

# **EXHIBIT A**

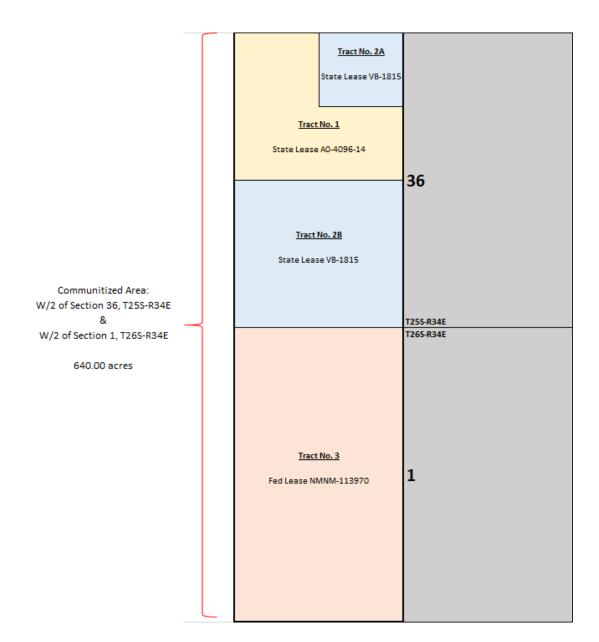
To Communitization Agreement dated May 1, 2022

Plat of communitized area covering the:

W/2 of Section 36 T25S, R34E, and W/2 of Section 1 T26S, R34E, NMPM, Lea County, NM.

Mammoth 1 WA Federal Com #2H: 30-025-46130

Mammoth 1 WA Federal Com #7H: 30-025-46133



Mammoth 1 WA Federal Com #2H Mammoth 1 WA Federal Com #7H Fed/State Communinitization Agreement W/2 Wolfcamp

# EXHIBIT B

To Communitization Agreement dated May 1, 2022 embracing:

Township 26 South, Range 34 East, N.M.P.M.: Section 1: W/2 Lea County, New Mexico;

Township 25 South, Range 34 East, N.M.P.M.: Section 36: W/2 Lea County, New Mexico

Operator of Communitized Area: Marathon Oil Permian LLC

### **DESCRIPTION OF LEASES COMMITTED:**

#### Tract No. 1

Lease Serial No.:	A0-0496-0014	
Lease Date:	April 21, 1931	
Lease Term:	10 years	
Lessor:	State of New Mexico	
Original Lessee:	Fred Luthy	
Present Lessee:	Estate of Fred Luthy - 100.00%	
Authority to Pool:	NMOCD Compulsory Pooling Order N	Io. R-20331-A
Description of Land Committed:	Township 25 South, Range 34 East, I	N.M.P.M.
	Section 36: W/2NW/4 & SE/4NW/4	
	Lea County, New Mexico	
Number of Acres:	120.00	
Royalty Rate:	12.50%	
Name of Working Interest Owners:	Marathon Oil Permian LLC	100.000000%
Name and Percent of ORRI Owners:	Pennies from Heaven LLC	1.388889%
	Cyrene L. Inman, Trustee of the	
	Cyrene K. Inman Trust	1.388889%
	Tierra Royalties, LLC	0.499920%
	Franklin Mountain	
	Royalty Investments, LLC	0.888969%
	Oscura Resources, Inc	4.166667%
	EMG Oil Properties, Inc	2.041666%
	Branex Resources, Inc	

Mammoth 1 WA Federal Com #2H Mammoth 1 WA Federal Com #7H Fed/State Communinitization Agreement W/2 Wolfcamp

.

### DESCRIPTION OF LEASES COMMITTED (continued):

#### Tract No. 2A

Number of Acres: Royalty Rate: Name of Working Interest Owners: Name and Percent of ORRI Owners:

VB-1815
March 1, 2010
5 years
State of New Mexico
Daniel E. Gonzales
EOG Resources, Inc 100.00%
NMOCD Compulsory Pooling Order No. R-20331-A
Township 25 South, Range 34 East, N.M.P.M.
Section 36: NE/4NW/4
Lea County, New Mexico
40.00
18.75%
EOG Resources, Inc100.00%
NONE

#### Tract No. 2B

Number of Acres: Royalty Rate: Name of Working Interest Owners: Name and Percent of ORRI Owners:

Mammoth 1 WA Federal Com #2H Mammoth 1 WA Federal Com #7H Fed/State Communinitization Agreement W/2 Wolfcamp

# DESCRIPTION OF LEASES COMMITTED (continued):

# Tract No. 3

Number of Acres: Royalty Rate: Name of Working Interest Owners: Name and Percent of ORRI Owners:

NMNM-113970	
June 1, 2005	
10 years	
The United States of America	
J Bar Cane Inc.	
OXY USA Inc.	
NMOCD Compulsory Pooling Order No	R-20331-A
Township 26 South, Range 34 East, N.	
Section 1: W/2	
Lea County, New Mexico	
320.00	
12.50%	
Marathon Oil Permian LLC	100.000000%
OXY USA Inc	
CEP Minerals LLC	
Post Oak Crown IV, LLC	
Post Oak Crown IV-B, LLC	
Wells Fargo Central Pacific Holdings	
Crown Oil Partners, LP	
Crown Oil Partners IV Management, LP	0.096606%
Collins & Jones Investments, LLC	
LMC Energy	
Gerard G. Vavrek	0.004895%
Jesse A. Faught, Jr	0.003314%
H. Jason Wacker	0.003138%
David M. Cromwell	0.003137%
Crown Ventures III, LLC	0.001292%
Crown Oil Partners IV	
Employee Holdings, LLC	0.008764%
Zunis Energy, LLC	
James F. Adelson, Trustee of the	
James F. Adelson Revocable Trust	0.090000%

Mammoth 1 WA Federal Com #2H Mammoth 1 WA Federal Com #7H Fed/State Communinitization Agreement W/2 Wolfcamp

.

# **<u>RECAPITULATION</u>**

Tract numbers	Number of Acres Committed	Percentage of Interest in Communitized Area
Tract No. 1	120.00	18.75%
Tract No. 2A	40.00	6.25%
Tract No. 2B	160.00	25.00%
Tract No. 3	320.00	50.00%
Totals	640.00	100.00%

Mammoth 1 WA Federal Com #2H Mammoth 1 WA Federal Com #7H Fed/State Communinitization Agreement W/2 Wolfcamp

.

### **Federal Communitization Agreement**

Contract No.

THIS AGREEMENT, entered into as of the 1st of May 2022, by and between the parties subscribing, ratifying, or consenting hereto, such parties being hereinafter referred to as "parties hereto."

### WITNESSETH:

WHEREAS, the Act of February 25, 1920 (41 Stat. 437), as amended and supplemented, authorizes communitization or drilling agreements communitizing or pooling a Federal oil and gas lease, or any portion thereof, with other lands, whether or not owned by the United States, when separate tracts under such Federal lease cannot be independently developed and operated in conformity with an established well-spacing program for the field or area and such communitization or pooling is determined to be in the public interest; and

WHEREAS, the parties hereto own working, royalty or other leasehold interests, or operating rights under the oil and gas leases and lands subject to this agreement which cannot be independently developed and operated in conformity with the well-spacing program established for the field or area in which said lands are located; and

WHEREAS, the parties hereto desire to communitize and pool their respective mineral interests in lands subject to this agreement for the purpose of developing and producing communitized substances in accordance with the terms and conditions of this agreement:

NOW, THEREFORE, in consideration of the premises and the mutual advantages to the parties hereto, it is mutually covenanted and agreed by and between the parties hereto as follows:

1. The lands covered by this agreement (hereinafter referred to as "communitized area") are described as follows:

Township 26 South, Range 34 East, N.M.P.M.: Section 1: W/2W/2 Lea County, New Mexico;

Township 25 South, Range 34 East, N.M.P.M.: Section 36: W/2W/2 Lea County, New Mexico

containing 320.000 acres, more or less, and this agreement shall include only the Bone Springs Formation underlying said lands and the natural gas and associated liquid hydrocarbons or oil (hereinafter referred to as "communitized substances,") producible from such formation.

- 2. Attached hereto and made a part of this agreement for all purposes is Exhibit "A", a plat designating the communitized area and, Exhibit "B", designating the operator of the communitized area and showing the acreage, percentage and ownership of oil and gas interests in all lands within the communitized area, and the authorization, if any, for communitizing or pooling any patented or fee lands within the communitized area.
- 3. The Operator of the communitized area shall be Marathon Oil Permian LLC, 990 Town & Country Blvd., Houston, TX, 77024. All matters of operation shall be governed by the operator under and pursuant to the terms and provisions of this agreement. A successor operator may be designated by the owners of the working interest in the communitized area and four (4) executed copies of a designation of successor operator shall be filed with the Authorized Officer.
- 4. Operator shall furnish the Secretary of the Interior, or his authorized representative, with a log and history of any well drilled on the communitized area, monthly reports of operations, statements of oil and gas sales and royalties, and such other reports as are deemed necessary to compute monthly the royalty due the United States, as specified in the applicable oil and gas regulations.
- 5. The communitized area shall be developed and operated as an entirety, with the understanding and agreement between the parties hereto that all communitized substances produced therefrom shall be allocated among the leaseholds comprising said area in the proportion that the acreage interest of leasehold bears to the entire acreage interest committed to this agreement.

All proceeds, 8/8ths, attributed to unleased Federal or Indian lands included within the CA area are to be paid into the appropriate Unleased Lands Account or Indian Trust Account by the designated operator until the land is leased or ownership is established.

- 6. The royalties payable on communitized substances allocated to the individual leases comprising the communitized area and the rentals provided for in said leases shall be determined and paid on the basis prescribed in each of the individual leases. Payments of rentals under the terms of leases subject to this agreement shall not be affected by this agreement except as provided for under the terms and provisions of said leases or as may herein be otherwise provided. Except as herein modified and changed, the oil and gas leases subject to this agreement shall remain in full force and effect as originally made and issued. It is agreed that for any Federal lease bearing a sliding-or-step-scale rate of royalty, such rate shall be determined separately as to production from each communitized lease production, provided, however, as to leases where the rate of royalty for gas is based on total lease production per day such rate shall be determined by the sum of all communitized production allocated to such a lease plus any noncommunitized lease production.
- 7. There shall be no obligation on the lessees to offset any well or wells completed in the same formation as covered by this agreement on separate component tracts into which the communitized area is now or may hereafter be divided, nor shall any lessee be required to measure separately communitized substances by reason of the diverse ownership thereof, but the lessees hereto shall not be released from their obligation to protect said communitized area from drainage of communitized substances by a well or wells which may be drilled offsetting said area.

- 8. The commencement, completion, continued operation, or production of a well or wells for communitized substances on the communitized area shall be construed and considered as the commencement, completion, continued operation, or production on each and all of the lands within and comprising said communitized area, and operations or production pursuant to this agreement shall be deemed to be operations or production as to each lease committed hereto.
- 9. Production of communitized substances and disposal thereof shall be in conformity with allocation, allotments, and quotas made or fixed by any duly authorized person or regulatory body under applicable Federal or State statutes. This agreement shall be subject to all applicable Federal and State laws or executive orders, rules, and regulations, and no party hereto shall suffer a forfeiture or be liable in damages for failure to comply with any of the provisions of this agreement if such compliance is prevented by, or if such failure results from, compliance with any such laws, orders, rules or regulations.
- 10. The date of this agreement is May 1, 2022 and it shall become effective as of this date or from the onset of production of communitized substances, whichever is earlier upon execution by the necessary parties, notwithstanding the date of execution, and upon approval by the Secretary of the Interior or by his duly authorized representative, and shall remain in force and effect for a period of 2 years and for as long as communitized substances are, or can be, produced from the communitized area in paying quantities: Provided, that prior to production in paying quantities from the communitized area and upon fulfillment of all requirements of the Secretary of the Interior, or his duly authorized representative, with respect to any dry hole or abandoned well, this agreement may be terminated at any time by mutual agreement of the parties hereto. This agreement shall not terminate upon cessation of production if, within 60 days thereafter, reworking or drilling operations on the communitized area are commenced and are thereafter conducted with reasonable diligence during the period of nonproduction. The 2-year term of this agreement will not in itself serve to extend the term of any Federal lease which would otherwise expire during said period.
- 11. The covenants herein shall be construed to be covenants running with the land with respect to the communitized interests of the parties hereto and their successors in interest until this agreement terminates, and any grant, transfer, or conveyance of any such land or interest subject hereto, whether voluntary or not, shall be and hereby is conditioned upon the assumption of all obligations hereunder by the grantee, transferee, or other successor in interest, and as to Federal lands shall be subject to approval by the Secretary of the Interior, or his duly authorized representative.
- 12. It is agreed between the parties hereto that the Secretary of the Interior, or his duly authorized representative, shall have the right of supervision over all Fee and State mineral operations within the communitized area to the extent necessary to monitor production and measurement, and assure that no avoidable loss of hydrocarbons occur in which the United States has an interest pursuant to applicable oil and gas regulations of the Department of the Interior relating to such production and measurement.
- 13. This agreement shall be binding upon the parties hereto and shall extend to and be binding upon their respective heirs, executors, administrators, successors and assigns.

- 14. This agreement may be executed in any number of counterparts, no one of which needs to be executed by all parties, or may be ratified or consented to by separate instrument, in writing, specifically referring hereto and shall be binding upon all parties who have executed such a counterpart, ratification or consent hereto with the same force and effect as if all parties had signed the same document.
- 15. <u>Nondiscrimination</u>: In connection with the performance of work under this agreement, the Operator agrees to comply with all of the provisions of Section 202 (1) to (7) inclusive, of Executive Order 11246 (30 F.R. 12319), as amended which are hereby incorporated by reference in this agreement.

IN WITNESS WHEREOF, the parties hereto have executed this agreement as of the day and year first written and have set opposite their respective names the date of execution.

Marathon Oil Permian LLC

By:

Date

Glen J. Hodge, Attorney-in-fact

# ACKNOWLEDGEMENT

STATE OF <u>TEXAS</u>) ) ss. COUNTY OF HARRIS )

On this \_\_\_\_\_\_ day of \_\_\_\_\_\_, 2022, before me, a Notary Public for the State of Texas, personally appeared <u>Glen J. Hodge</u>, known to me to be the Attorney-in-fact for <u>Marathon Oil Permian</u> <u>LLC</u>, a Delaware limited liability company, the company that executed the foregoing instrument and acknowledged to me such company executed the same.

(SEAL)

My Commission Expires

Notary Public

# **OPERATOR/WORKING INTEREST OWNER**

I, the undersigned, hereby certify, on behalf of **Marathon Oil Permian LLC**, Operator of this Communitization Agreement, that all working interest owners (i.e., lessees of record and operating rights owners) shown on Exhibit B attached to this Agreement are, to the best of my knowledge, the working interest owners of the leases subject to this Agreement, and that the written consents of all of the named owners have been obtained and will be made available to the BLM immediately upon request.

Date

By:

Glen J. Hodge, Attorney-in-fact

# ACKNOWLEDGEMENT

STATE OF <u>TEXAS</u>) ) ss. COUNTY OF HARRIS )

On this \_\_\_\_\_\_ day of \_\_\_\_\_\_, 2022, before me, a Notary Public for the State of Texas, personally appeared <u>Glen J. Hodge</u>, known to me to be the Attorney-in-fact for <u>Marathon Oil Permian</u> <u>LLC</u>, a Delaware limited liability company, the company that executed the foregoing instrument and acknowledged to me such company executed the same.

(SEAL)

My Commission Expires

Notary Public

.

# LESSEE OF RECORD/WORKING INTEREST OWNER

#### OXY USA INC.

Date	By: Name: Title:
	ACKNOWLEDGEMENT
STATE OF TEXAS COUNTY OF HARRIS	) )
On this day of personally appeared	, 2022, before me, a Notary Public for the State of Texas, , known to me to be for <b>OXY</b> t executed the foregoing instrument and acknowledged to me such me.

(SEAL)

My Commission Expires

Notary Public in and for the State of Texas

Mammoth 1 TB Federal Com #1H Fed/State Communinitization Agreement  $\mathbb{W}/2\mathbb{W}/2$  Bone Springs

# WORKING INTEREST OWNER

# EOG Resources, Inc.

 By:
Name:

\_\_\_\_\_

Title:

# ACKNOWLEDGEMENT

STATE OF	)
	) ss.
COUNTY OF	)

On this \_\_\_\_\_ day of \_\_\_\_\_\_, 2022, before me, a Notary Public for the State of Texas, personally appeared \_\_\_\_\_\_\_, known to me to be \_\_\_\_\_\_ for **EOG Resources, Inc.**, the company that executed the foregoing instrument and acknowledged to me such corporation executed the same.

(SEAL)

Date

My Commission Expires

Notary Public

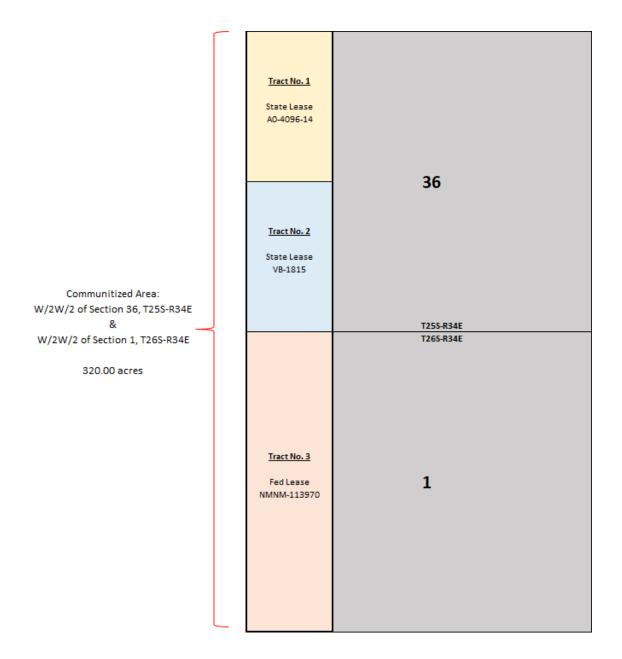
# **EXHIBIT A**

To Communitization Agreement dated May 1, 2022

Plat of communitized area covering the:

W/2W/2 of Section 36 T25S, R34E, and W/2W/2 of Section 1 T26S, R34E, NMPM, Lea County, NM.

Mammoth 1 TB Federal Com #1H: 30-025-46127



.

# EXHIBIT B

To Communitization Agreement dated May 1, 2022 embracing:

Township 26 South, Range 34 East, N.M.P.M.: Section 1: W/2W/2 Lea County, New Mexico;

Township 25 South, Range 34 East, N.M.P.M.: Section 36: W/2W/2 Lea County, New Mexico

Operator of Communitized Area: Marathon Oil Permian LLC

# DESCRIPTION OF LEASES COMMITTED:

# Tract No. 1

Lease Serial No.: Lease Date: Lease Term: Lessor: Original Lessee: Present Lessee :	A0-0496-0014 April 21, 1931 10 years State of New Mexico Fred Luthy Estate of Fred Luthy - 100.00%
Authority to Pool:	NMOCD Compulsory Pooling Order No. R-20331-A
Description of Land Committed:	Township 25 South, Range 34 East, N.M.P.M. Section 36: W/2NW/4 Lea County, New Mexico
Number of Acres:	80.00
Royalty Rate:	12.50%
Name of Working Interest Owners:	Marathon Oil Permian LLC100.000000%
Name and Percent of ORRI Owners:	Pennies from Heaven LLC1.388889%
	Cyrene L. Inman, Trustee of the
	Cyrene K. Inman Trust1.388889%
	Tierra Royalties, LLC0.499920%
	Franklin Mountain
	Royalty Investments, LLC0.888969%
	Oscura Resources, Inc4.166667%
	EMG Oil Properties, Inc2.041666%
	Branex Resources, Inc2.125000%

# DESCRIPTION OF LEASES COMMITTED (continued):

#### Tract No. 2

Lease Serial No.: Lease Date: Lease Term: Lessor: Original Lessee: Present Lessee: Authority to Pool: Description of Land Committed:

Number of Acres: Royalty Rate: Name of Working Interest Owners: Name and Percent of ORRI Owners:

.

# DESCRIPTION OF LEASES COMMITTED (continued):

# Tract No. 3

Lease Serial No.:	NMNM-113970	
Lease Date:	June 1, 2005	
Lease Term:	10 years	
Lessor:	The United States of America	
Original Lessee:	J Bar Cane Inc.	
Present Lessee:	OXY USA Inc.	
Authority to Pool:	NMOCD Compulsory Pooling Order No. R-20331-A	
Description of Land Committed:	Township 26 South, Range 34 East, N.M.P.M.	
	Section 1: W/2W/2	
	Lea County, New Mexico	
Number of Acres:	160.00	
Royalty Rate:	12.50%	
Name of Working Interest Owners:	Marathon Oil Permian LLC100.00000%	
Name and Percent of ORRI Owners:	OXY USA Inc7.500000%	
	CEP Minerals LLC0.700000%	
	Post Oak Crown IV, LLC0.035860%	
	Post Oak Crown IV-B, LLC0.212533%	
	Wells Fargo Central Pacific Holdings0.095215%	
	Crown Oil Partners, LP0.203429%	
	Crown Oil Partners IV Management, LP0.096606%	
	Collins & Jones Investments, LLC0.027271%	
	LMC Energy0.004546%	
	Gerard G. Vavrek0.004895%	
	Jesse A. Faught, Jr0.003314%	
	H. Jason Wacker0.003138%	
	David M. Cromwell0.003137%	
	Crown Ventures III, LLC0.001292%	
	Crown Oil Partners IV	
	Employee Holdings, LLC0.008764%	
	Zunis Energy, LLC0.510000%	
	James F. Adelson, Trustee of the	
	James F. Adelson Revocable Trust0.090000%	

# **<u>RECAPITULATION</u>**

Tract numbers	Number of Acres Committed	Percentage of Interest in Communitized Area
Tract No. 1	80.00	25.00%
Tract No. 2	80.00	25.00%
Tract No. 3	160.00	50.00%
Totals	320.00	100.00%

Mammoth 1 TB Federal Com #1H Fed/State Communinitization Agreement W/2W/2 Bone Springs

•

From:	Engineer, OCD, EMNRD
To:	Covarrubias, Adrian (MRO)
Cc:	McClure, Dean, EMNRD; Kautz, Paul, EMNRD; Wrinkle, Justin, EMNRD; Powell, Brandon, EMNRD; lisa@rwbyram.com; Paradis, Kyle O; Walls, Christopher
Subject:	Approved Administrative Order PLC-847
Date:	Monday, August 29, 2022 1:08:30 PM
Attachments:	PLC847 Order.pdf

NMOCD has issued Administrative Order PLC-847 which authorizes Marathon Oil Permian, LLC (372098) to surface commingle or off-lease measure, as applicable, the following wells:

Well API	Well Name	UL or Q/Q	S-T-R	Pool
		W/2 W/2	36-25 <b>S-34E</b>	96661
20.025.4(125		<b>W/2 W/2</b>	1-26S-34E	90001
30-025-46127	Mammoth 1 TB Federal Com #1H	<b>W</b> /2	36-25S-34E	96658
		<b>W</b> /2	1-26S-34E	90038
	E/2 W/2	36-25S-34E	0(((1	
30-025-40128	<b>30-025-46128</b> Mammoth 1 TB Federal Com #10H	E/2 W/2	1-26S-34E	96661
20.025.4(120			36-25S-34E	0((50
<b>30-025-46130</b> Mammoth 1 WA Federal Com #2H	<b>W</b> /2	1-26S-34E	96658	
		W/2	36-25S-34E	0((50
<b>30-025-46133</b> Mammoth 1 WA Federal Com #7H	<b>W</b> /2	1-26S-34E	96658	

The administrative order is attached to this email and can also be found online at OCD Imaging.

Please review the content of the order to ensure you are familiar with the authorities granted and any conditions of approval. If you have any questions regarding this matter, please contact me.

Dean McClure Petroleum Engineer, Oil Conservation Division New Mexico Energy, Minerals and Natural Resources Department (505) 469-8211

From:	Covarrubias, Adrian (MRO)
To:	McClure, Dean, EMNRD
Cc:	STATHEM, Terri (MRO)
Subject:	RE: [EXTERNAL] RE: surface commingling application PLC-847
Date:	Monday, August 22, 2022 11:20:53 AM
Attachments:	image001.png
	BLM Submittal - Mammoth 1 TB Fed Com 1H - Add Wolfcamp - 8.22.2022.pdf

Good morning Dean,

Following up with you on adding the Wolfcamp formation to the Mammoth 1 TB Federal Com 1H. Attached is the Sundry we have submitted with the BLM. Once we get this approved we will submit it to the NMOCD side as a C-103A as you mentioned.

Please let us know if you have any other questions or comments on this one.

Kind regards,

Adrian Covarrubias Regulatory Compliance Representative | Permian Asset Marathon Oil Company | 990 Town & Country Blvd. Houston, TX 77024 O: 713.296.3368 | M: 713.962.7591



From: McClure, Dean, EMNRD <Dean.McClure@state.nm.us>
Sent: Friday, August 19, 2022 8:36 AM
To: Covarrubias, Adrian (MRO) <acovarrubias@marathonoil.com>
Cc: STATHEM, Terri (MRO) <tstathem@marathonoil.com>
Subject: RE: [EXTERNAL] RE: surface commingling application PLC-847

Hello Adrian,

I can give you a call later this morning, but essentially this well will be producing from 2 pools and it seems that the paperwork for the 2<sup>nd</sup> pool has never been filed. You will need to get BLM approval for production from the second pool and then submit that approval to the OCD along with the C-102 for the new pool. I believe the appropriate submittal type should be a C-103A change of plans unless Paul directs you otherwise.

Interestingly enough it appears the BLM had been revising the formation to Wolfcamp on a few of the sundries which makes me wonder if there may be some approved BLM sundries around which were never submitted to the Division. If so, then it may be only a matter of reviewing your own files and submitting that approval from the BLM to the Division.

Dean McClure

Petroleum Engineer, Oil Conservation Division New Mexico Energy, Minerals and Natural Resources Department (505) 469-8211

From: Covarrubias, Adrian (MRO) <acovarrubias@marathonoil.com>
Sent: Friday, August 19, 2022 7:11 AM
To: McClure, Dean, EMNRD <<u>Dean.McClure@state.nm.us</u>>
Cc: STATHEM, Terri (MRO) <<u>tstathem@marathonoil.com</u>>
Subject: RE: [EXTERNAL] RE: surface commingling application PLC-847

Hi Dean,

Please let me know when we can give you a call, we have a few questions on this one.

Thank you,

Adrian Covarrubias Regulatory Compliance Representative | Permian Asset Marathon Oil Company | 990 Town & Country Blvd. Houston, TX 77024 O: 713.296.3368 | M: 713.962.7591



From: McClure, Dean, EMNRD <<u>Dean.McClure@state.nm.us</u>>
Sent: Friday, August 19, 2022 7:45 AM
To: Covarrubias, Adrian (MRO) <<u>acovarrubias@marathonoil.com</u>>
Subject: RE: [EXTERNAL] RE: surface commingling application PLC-847

Thank you.

What is the status of the sundry for adding the wolfcamp formation to the Mammoth 1 TB Federal Com #1H?

Dean McClure Petroleum Engineer, Oil Conservation Division New Mexico Energy, Minerals and Natural Resources Department (505) 469-8211

From: Covarrubias, Adrian (MRO) <a covarrubias@marathonoil.com>
Sent: Friday, August 19, 2022 6:21 AM
To: McClure, Dean, EMNRD <<u>Dean.McClure@state.nm.us</u>>
Subject: [EXTERNAL] RE: surface commingling application PLC-847

CAUTION: This email originated outside of our organization. Exercise caution prior to clicking on links or opening attachments.

Good morning Dean,

Attached are the CAs' that have been submitted for State and Fed. I have also attached an updated submittal package that includes both form C-107B with the API/BTUs and updated to include the Wolfcamp pool within the Mammoth 1 TB Federal Com 1H.

Finally, attached is the Affidavit of Publication for commingle for these wells.

Let me know if you have any other questions or comments.

Thank you,

Adrian Covarrubias Regulatory Compliance Representative | Permian Asset Marathon Oil Company | 990 Town & Country Blvd. Houston, TX 77024 O: 713.296.3368 | M: 713.962.7591



From: McClure, Dean, EMNRD <<u>Dean.McClure@state.nm.us</u>>
Sent: Thursday, August 18, 2022 1:45 PM
To: Covarrubias, Adrian (MRO) <<u>acovarrubias@marathonoil.com</u>>
Subject: [External] RE: surface commingling application PLC-847

#### Beware of links/attachments.

Additionally, please provide known or estimated gravity and BTU values for the production from these pools and a filled out form C-107B.

Dean McClure Petroleum Engineer, Oil Conservation Division New Mexico Energy, Minerals and Natural Resources Department (505) 469-8211

From: McClure, Dean, EMNRD
Sent: Thursday, August 18, 2022 12:34 PM
To: Covarrubias, Adrian (MRO) <<u>acovarrubias@marathonoil.com</u>>
Subject: surface commingling application PLC-847

Mr. Covarrubias,

I am reviewing surface commingling application PLC-847 which involves a commingling project that includes the Mammoth Tank Battery and is operated by Marathon Oil Permian, LLC (372098)

CA Bone Spring BLM	W/2 W/2	36-25S-34E
	W/2 W/2	1-26S-34E
CA Bone Spring BLM	E/2 W/2	36-25S-34E
	E/2 W/2	1-26S-34E
	W/2	36-25S-34E
CA Wolfcamp BLM	<b>W/2</b>	1-26S-34E

Please provide the CA packets for the following tracts of land:

Please provide a status update on including the Wolfcamp pool within the Mammoth 1 TB Federal Com #1H (30-025-46127).

Please confirm that notification of this application was provided to the correct addresses for the persons listed below. Alternatively provide the affidavit of publication.

5/28/2022	LJA Charitable Investments, LLC	9314 8699 0430 0094 7468 26	Returned
6/16/2022	Cayuga Royalties, LLC	9314 8699 0430 0094 7468 88	Returned
5/27/2022	EMG Oil Properties, Inc.	9314 8699 0430 0094 7469 01	Returned

Dean McClure

Petroleum Engineer, Oil Conservation Division New Mexico Energy, Minerals and Natural Resources Department (505) 469-8211

# STATE OF NEW MEXICO ENERGY, MINERALS AND NATURAL RESOURCES DEPARTMENT OIL CONSERVATION DIVISION

# APPLICATION FOR SURFACE COMMINGLINGSUBMITTED BY MARATHON OIL PERMIAN, LLCORDER NO. PLC-847

# <u>ORDER</u>

The Director of the New Mexico Oil Conservation Division ("OCD"), having considered the application and the recommendation of the OCD Engineering Bureau, issues the following Order.

# FINDINGS OF FACT

- 1. Marathon Oil Permian, LLC ("Applicant") submitted a complete application to surface commingle the oil and gas production from the pools, leases, and wells identified in Exhibit A ("Application").
- 2. Applicant proposed a method to allocate the oil and gas production to the pools, leases, and wells to be commingled.
- 3. To the extent that ownership is identical, Applicant submitted a certification by a licensed attorney or qualified petroleum landman that the ownership in the pools, leases, and wells to be commingled is identical as defined in 19.15.12.7.B. NMAC.
- 4. To the extent that ownership is diverse, Applicant provided notice of the Application to all persons owning an interest in the oil and gas production to be commingled, including the owners of royalty and overriding royalty interests, regardless of whether they have a right or option to take their interests in kind, and those persons either submitted a written waiver or did not file an objection to the Application.
- 5. Applicant provided notice of the Application to the Bureau of Land Management ("BLM") or New Mexico State Land Office ("NMSLO"), as applicable.
- 6. Applicant certified the commingling of oil and gas production from the pools, leases, and wells will not in reasonable probability reduce the value of the oil and gas production to less than if it had remained segregated.
- 7. Applicant submitted or intends to submit one or more proposed communitization agreement(s) ("Proposed Agreement(s)") to the BLM or NMSLO, as applicable, identifying the acreage of each lease to be consolidated into a single pooled area ("Pooled Area"), as described in Exhibit B.

# **CONCLUSIONS OF LAW**

8. OCD has jurisdiction to issue this Order pursuant to the Oil and Gas Act, NMSA 1978, §§ 70-2-6, 70-2-11, 70-2-12, 70-2-16, and 70-2-17, 19.15.12. NMAC, and 19.15.23. NMAC.

Order No. PLC-847

- 9. Applicant satisfied the notice requirements for the Application in accordance with 19.15.12.10.A.(2) NMAC, 19.15.12.10.C.(4)(c) NMAC, and 19.15.12.10.C.(4)(e) NMAC, as applicable.
- 10. Applicant satisfied the notice requirements for the Application in accordance with 19.15.23.9.A.(5) NMAC and 19.15.23.9.A.(6) NMAC, as applicable.
- 11. Applicant's proposed method of allocation, as modified herein, complies with 19.15.12.10.B.(1) NMAC or 19.15.12.10.C.(1) NMAC, as applicable.
- 12. Commingling of oil and gas production from state, federal, or tribal leases shall not commence until approved by the BLM or NMSLO, as applicable, in accordance with 19.15.12.10.B.(3) NMAC and 19.15.12.10.C.(4)(h) NMAC.
- 13. By granting the Application with the conditions specified below, this Order prevents waste and protects correlative rights, public health, and the environment.

# <u>ORDER</u>

1. Applicant is authorized to surface commingle oil and gas production from the pools, leases, and wells identified in Exhibit A.

Applicant is authorized to store and measure oil and gas production off-lease from the pools, leases, and wells identified in Exhibit A at a central tank battery described in Exhibit A.

2. For each Pooled Area described in Exhibit B, Applicant shall submit a Proposed Agreement to the BLM or NMSLO, as applicable, prior to commencing oil and gas production. If Applicant fails to submit the Proposed Agreement, this Order shall terminate on the following day.

No later than sixty (60) days after the BLM or NMSLO approves or denies a Proposed Agreement, Applicant shall submit a Form C-103 to OCD with a copy of the decision and a description of the approved lands, as applicable. If Applicant withdraws or the BLM or NMSLO denies a Proposed Agreement, this Order shall terminate on the date of such action, and Applicant shall cease commingling the production from the Pooled Area. If the BLM or NMSLO approves but modifies the Proposed Agreement(s), Applicant shall comply with the approved Agreement(s), and no later than sixty (60) days after such decision, Applicant shall submit a new surface commingling application to OCD to conform this Order with the approved Agreement(s). If Applicant fails to submit the new surface commingling application, this Order shall terminate on the date of such action.

Applicant shall allocate the oil and gas production to each lease within a Pooled Area in proportion to the acreage that each lease bears to the entire acreage of the Pooled Area described in Exhibit B until the Proposed Agreement which includes the Pooled Area is approved. After the Proposed Agreement is approved, the oil and gas production from the Pooled Area shall be allocated as required by the BLM's or NMSLO's, as applicable,

approval of the Agreement, including any production that had been allocated previously in accordance with this Order.

- 3. The oil and gas production for each well identified in Exhibit A shall be separated and metered prior to commingling.
- 4. Applicant shall measure and market the commingled oil at a central tank battery described in Exhibit A in accordance with this Order and 19.15.18.15. NMAC or 19.15.23.8. NMAC.
- 5. Applicant shall measure and market the commingled gas at a well pad, central delivery point, central tank battery, or gas title transfer meter described in Exhibit A in accordance with this Order and 19.15.19.9. NMAC, provided however that if the gas is vented or flared, and regardless of the reason or authorization pursuant to 19.15.28.8.B. NMAC for such venting or flaring, Applicant shall measure or estimate the gas in accordance with 19.15.28.8.E. NMAC.
- 6. Applicant shall calibrate the meters used to measure or allocate oil and gas production in accordance with 19.15.12.10.C.(2) NMAC.
- 7. If the commingling of oil and gas production from any pool, lease, or well reduces the value of the commingled oil and gas production to less than if it had remained segregated, no later than sixty (60) days after the decrease in value has occurred Applicant shall submit a new surface commingling application to OCD to amend this Order to remove the pool, lease, or well whose oil and gas production caused the decrease in value. If Applicant fails to submit a new application, this Order shall terminate on the following day, and if OCD denies the application, this Order shall terminate on the date of such action.
- 8. Applicant shall not commence commingling oil or gas production from state, federal, or tribal leases until approved by the BLM or NMSLO, as applicable.
- 9. If OCD determines that Applicant has failed to comply with any provision of this Order, OCD may take any action authorized by the Oil and Gas Act or the New Mexico Administrative Code (NMAC).
- 10. OCD retains jurisdiction of this matter and reserves the right to modify or revoke this Order as it deems necessary.

# STATE OF NEW MEXICO OIL CONSERVATION DIVISION



DATE: 8/29/2022

	State of New Mex Energy, Minerals and Natural Res			
	Exhibit A	*	·	
	Order: PLC-847			
	Operator: Marathon Oil Po	ermian, LLC (3720	98)	
	Central Tank Battery: Mammoth Tank		()	
Cent	ral Tank Battery Location: UL N, Section 1,	·	h. Range 34 East	
	e Transfer Meter Location: UL N, Section 1,	*	, U	
	Pools			
		ol Name	Pool Code	
	HARDIN TAN	K; WOLFCAMP	96658	
	HARDIN TANK	; BONE SPRING	96661	
	Leases as defined in 19.15.	12.7(C) NMAC		
	Lease	UL or Q/Q	S-T-R	
	AO 40960014	D E F	36-25S-34E	
	<b>VB 18150001</b>	C K L M N	36-25S-34E	
	NMNM 113970	<b>W</b> /2	1-26S-34E	
	Wells			
Well API	Well Name	UL or Q/Q	S-T-R	Pool
		W/2 W/2	36-25S-34E	96661
30-025-46127	Mammoth 1 TB Federal Com #1H	W/2 W/2	1-26S-34E	90001
30-023-40127	Mammoth 1 1B Federal Com #1H	<b>W</b> /2	36-25S-34E	96658
	W/2		1-26S-34E	90030
30-025-46128	Mammoth 1 TB Federal Com #10H	E/2 W/2	36-25S-34E	96661
50-025-40120	Mammour 1 1D Feueral Com #10H	E/2 W/2	1-26S-34E	70001
30-025-46130 Mammoth 1 WA Federal Com #2H		W/2	36-25S-34E	96658
50-025-40150	vu-u25-40150 Mammoun I WA Federal Com #2H		1-26S-34E	70030
30-025-46133	Mammoth 1 WA Federal Com #7H	<b>W</b> /2	36-25S-34E	96658
50-025-40155		<b>W</b> /2	1-26S-34E	70030

**Released to Imaging: 8/29/2022 1:33:31 PM** 

.

# State of New Mexico Energy, Minerals and Natural Resources Department

# **Exhibit B**

# Order: PLC-847

**Operator: Marathon Oil Permian, LLC (372098)** 

# **Pooled Areas**

Pooled Area	UL or Q/Q	S-T-R	Acres	Pooled Area ID
CA Bono Spring PI M	W/2 W/2	36-25S-34E	320	Α
CA Bone Spring BLM	W/2 W/2	1-26S-34E	520	A
CA Bone Spring BLM	E/2 W/2	36-25S-34E	320	В
CA bone spring blivi	E/2 W/2	1-26S-34E	520	D
CA Wolfcamp BLM	<b>W/2</b>	36-25S-34E	640	C
CA woncamp bLivi	<b>W/2</b>	1-26S-34E	040	C

# **Leases Comprising Pooled Areas**

Lease	UL or Q/Q	S-T-R	Acres	Pooled Area ID
AO 40960014	W/2 NW/4	36-25S-34E	80	Α
VB 18150001	W/2 SW/4	36-25S-34E	80	Α
NMNM 113970	W/2 W/2	1-26S-34E	160	Α
AO 40960014	<b>SE/4 NW/4</b>	36-25S-34E	<b>40</b>	B
VB 18150001	C K N	36-25S-34E	120	В
NMNM 113970	E/2 W/2	1-26S-34E	160	В
AO 40960014	DEF	36-25S-34E	120	С
VB 18150001	C K L M N	36-25S-34E	200	С
NMNM 113970	W/2	1-26S-34E	320	С

District I 1625 N. French Dr., Hobbs, NM 88240 Phone:(575) 393-6161 Fax:(575) 393-0720 District II

811 S. First St., Artesia, NM 88210 Phone:(575) 748-1283 Fax:(575) 748-9720

District III

1000 Rio Brazos Rd., Aztec, NM 87410 Phone:(505) 334-6178 Fax:(505) 334-6170

District IV

CONDITIONS

1220 S. St Francis Dr., Santa Fe, NM 87505 Phone: (505) 476-3470 Fax: (505) 476-3462

# **State of New Mexico Energy, Minerals and Natural Resources Oil Conservation Division** 1220 S. St Francis Dr. Santa Fe, NM 87505

CONDITIONS

Operator:	OGRID:
MARATHON OIL PERMIAN LLC	372098
990 Town & Country Blvd.	Action Number:
Houston, TX 77024	102352
	Action Type:
	[C-107] Surface Commingle or Off-Lease (C-107B)

CONDITIONS		
Created By	Condition	Condition
		Date
dmcclure	Please review the content of the order to ensure you are familiar with the authorities granted and any conditions of approval. If you have any questions regarding this matter, please contact me.	8/29/2022

CONDITIONS

Action 102352