ID NO. 149401		NSL - 8430						
RECEIVED:	REVIEWER:	TYPE:	APP NO:					
	- Geologi	ABOVE THIS TABLE FOR OCD DIV CO OIL CONSERVA ical & Engineering rancis Drive, Santo	ATION DIVISION g Bureau –	STATION OF MEW MORE				
THIS CHE	CKLIST IS MANDATORY FOR A	RATIVE APPLICATION ALL ADMINISTRATIVE APPLICA SEQUIRE PROCESSING AT THE	TIONS FOR EXCEPTIONS TO D	DIVISION RULES AND				
Applicant: Devon Prod				Number: <u>6137</u>				
Well Name: Floofy C Pool: WC-025 G-07 S233	at 21-16 Fed State Com 3204D; Bone Spring & Sar	n 122H Well nd Dune; Bone Spring, So		30-025-50040 ode: 97933 & 53805				
SUBMIT ACCURAT	E AND COMPLETE IN	FORMATION REQUII		E TYPE OF APPLICATION				
A. Location – NS B. Check one [1] Commi	e only for [1] or [11] Ingling – Storage – N DHC □CTB □F On – Disposal – Press	which apply for [A] Itaneous Dedication PROJECT AREA) NSI Measurement PLC PC O ure Increase – Enha	 n P _(PRORATION UNIT)					
A. Offset of B. Royalty, C. Applica D. Notifica E. Surface G. For all o	EQUIRED TO: Check perators or lease ho overriding royalty of tion requires publish tion and/or concurr tion and/or concurr owner f the above, proof of the required	olders owners, revenue ow ned notice rent approval by SLG rent approval by BLG	ners O M	FOR OCD ONLY Notice Complete Application Content Complete d, and/or,				
understand that	I hereby certify that pproval is accurate no action will be to submitted to the Di	and complete to thaken on this applica	he best of my know	ledge. I also				
Note	: Statement must be compl	eted by an individual with	managerial and/or superv	isory capacity.				
Darin Savage			September 22, 202 Date	2				
Print or Type Name			970-385-4401 Phone Number					
/s/ Darin Savage			darin@abadieschil	Leom				

e-mail Address

Signature

SUBMITTED TO THE OIL CONSERVATION DIVISION:

Application of Devon Energy Production Company, L.P., for administrative approval of an unorthodox well location (NSL) for its **Floofy Cat 21-16 Fed State 122H Well** located in the W/2 of Sections 16 and 21, Township 23 South, Range 32 East NMPM, Lea County, New Mexico.

TABLE OF CONTENTS

Administrative Checklist for NSL

Exhibit A: C-102 Forms, specifically identifying the NSL (19.15.15.13C)

Exhibit B: A statement discussing the reasons for the unorthodox location (19.15.15.13C)

Exhibit C: Tract map outlining the unit location of the unorthodox well with affected area

tracts identified (19.15.15.13C)

Exhibit D: Landman's statement attesting that Devon owns 100% WI and that there are no

affected persons, along with a copy of the letter sent as a courtesy to the BLM and

NMSLO (19.15.15.13C)

ABADIE I SCHILL PC





October 6, 2022

Adrienne Sandoval, Director Oil Conservation Division New Mexico Department of Energy Minerals and Natural Resources 1220 South Saint Francis Drive Santa Fe, New Mexico 87505

Copy to: Leonard Lowe, Division Technical Examiner

Re: Application of Devon Energy Production Company, L.P., for administrative approval of an unorthodox well location for its Floofy Cat 21-16 Fed State 122H Well located in the W/2 of Sections 16 and 21, Township 23 South, Range 32 East NMPM, Lea County, New Mexico.

Dear Director Sandoval:

Devon Energy Production Company, L.P., ("Devon"), OGRID No. 6137, is seeking administrative approval of an unorthodox well location ("NSL") for the Floofy Cat 21-16 Fed State 122H Well (the "122H Well") (API 30-025-50040) that is to be drilled within two adjacent pools, the WC-025 G-07 S233204D; Bone Spring (Pool Code 97933) & the Sand Dunes; Bone Spring, South (Pool Code 53805) underlying the W/2 of Sections 16 and 21, Township 23 South, Range 32 East, NMPM, Lea County, New Mexico. C-102s for the Well are attached as Exhibit A. This is a horizontal well to be drilled as follows:

- Surface Location (SL): 500' from the South line and 2310' from the West line of Section 21, Township 23 South, Range 32 East;
- Bottom Hole Location (BHL): 20' from the North line and 2380' from the West line of Section 16, Township 23 South, Range 32 East;
- First Take Point (FTP): 100' from the South line and 2380' from the West line of Section 21, Township 23 South, Range 32 East;
- Last Take Point (LTP): 100' from the North line and 2380' from the West line of Section 16, Township 23 South, Range 32 East.

Devon has included as Exhibit B a letter explaining why this application is needed. This well will produce from two adjacent pools, the WC-025 G-07 S233204D; Bone Spring (Pool Code

abadieschill.com

97933) & the Sand Dunes; Bone Spring, South (Pool Code 53805). Statewide Division Rules apply to these Pools that establish setback requirements for the take points of 100' from the boundary of the spacing unit and setback requirements for the completed interval of a perpendicular 330' from the boundary of the spacing unit. The completed interval for the proposed 122H Well is closer than perpendicular 330' from the boundary of the spacing unit.

The unorthodox location will encroach towards spacing units in the (1) E/2 and W/2 E/2 of Section 21, Township 23 South, Range 32 East; (2) the E/2 and W/2 E/2 of Section 16, Township 23 South, Range 32 East; and (3) the W/2 E/2 of Section 9, Township 23 South, Range 32 East (part of a W/2 E/2 unit that includes the W/2 NE/4 of Section 16, see the Plat in Exhibit C).

Devon is the applicant herein and also owns 100% WI in the adjoining spacing units encroached upon; and therefore, under the Division Rule 19.15.2.7 (8) there are no affected persons to notify. Thus, because Devon owns 100% WI, Devon attests that, on or before submission of this application, it satisfied notice to the affected persons toward which the 122H well encroaches pursuant to the provisions of NMAC 19.15.4.12A(2). Devon also as a courtesy, provided copies of the NSL application herein to the Bureau of Land Management and New Mexico State Land Office since they have royalty interest (not WI) in the subject lands.

Devon provides herein a plat of the wells and units and a sectional map of this area, attached as Exhibit C. Landman's self-verified statement attesting that Devon owns 100% WI and that there are no affected persons, along with a copy of the letter sent as a courtesy to the BLM and NMSLO, is attached hereto as Exhibit D. A search of the OCD records found no pooling applications or orders associated with this well.

Your consideration in this matter is appreciated.

Sincerely,

Darin C. Savage Attorney for Applicant <u>District 1</u>
1625 N. French Dr., Hobbs, NM 88240
Phone: (575) 393-6161 Fax: (575) 393-0720
<u>District II</u>
811 S. First St., Artesia, NM 88210

Phone: (575) 748-1283 Fax: (575) 748-9720 <u>District III</u> 1000 Rio Brazos Road, Aztec, NM 87410 Phone: (505) 334-6178 Fax: (505) 334-6170

1220 S. St. Francis Dr., Santa Fe, NM 87505 Phone: (505) 476-3460 Fax: (505) 476-3462

District IV

State of New Mexico

Energy, Minerals & Natural Resources Department OIL CONSERVATION DIVISION 1220 South St. Francis Dr.

Santa Fe, NM 87505

Form C-102
Revised August 1, 2011
Submit one copy to appropriate
District Office

☐ AMENDED REPORT


WELL LOCATION AND ACREAGE DEDICATION PLAT

¹ API Number		² Pool Code			
30-025-50040		[53805]	JTH		
⁴ Property Code		⁵ Property Name			
332/5/		FLOOFY CAT 2	122H		
⁷ OGRID No.		8 O ₁	⁹ Elevation		
6137		DEVON ENERGY PRO	3682.0		

¹⁰ Surface Location

UL or lot no.	Section	Township	Range	Lot Idn	Feet from the	North/South line	Feet from the	East/West line	County		
N	21	23 S	32 E		500	SOUTH 2310		WEST	LEA		
" Bottom Hole Location If Different From Surface											
UL or lot no.	Section	Township	Township Range Lo		Feet from the	North/South line	Feet from the	East/West line	County		
C	16	23 S	32 E		20	NORTH	WEST	LEA			
12 Dedicated Acre	s 13 Joint	or Infill	Consolidation	1 Code	¹⁵ Order No.						
480											

No allowable will be assigned to this completion until all interests have been consolidated or a non-standard unit has been approved by the division.



<u>District I</u>
1625 N. French Dr., Hobbs, NM 88240
Phone: (575) 393-6161 Fax: (575) 393-0720
<u>District II</u>
811 S. First St., Artesia, NM 88210

Phone: (575) 748-1283 Fax: (575) 748-9720 <u>District III</u> 1000 Rio Brazos Road, Aztec, NM 87410 Phone: (505) 334-6178 Fax: (505) 334-6170

District IV 1220 S. St. Francis Dr., Santa Fe, NM 87505 Phone: (505) 476-3460 Fax: (505) 476-3462 Energy, Minerals & Natural Resources Department
OIL CONSERVATION DIVISION

State of New Mexico

1220 South St. Francis Dr. Santa Fe, NM 87505

Form C-102 Revised August 1, 2011 Submit one copy to appropriate District Office

☐ AMENDED REPORT


WELL LOCATION AND ACREAGE DEDICATION PLAT

	¹ API Number 30-025-50040		² Pool Code	[97933]	³ Pool Name WC-025 G-07 S233204	D:BONE SPRING
ŀ	332757		⁵ Pr	operty Name	110 020 0 01 0200201	⁶ Well Number
	332/5/		FLOOFY CAT 2	1-16 FED ST.	ATE COM	122H
	⁷ OGRID No.		8 O _l	⁹ Elevation		
	6137		DEVON ENERGY PRO	3682.0		

¹⁰ Surface Location

Surface Ecountri											
UL or lot no.	Section	Township	Range	Lot Idn	Feet from the	North/South line	Feet from the	East/West line	County		
N	21	23 S	32 E		500	SOUTH 2310		WEST	LEA		
Bottom Hole Location If Different From Surface											
UL or lot no.	Section	Township	Range	Lot Idn	Feet from the	North/South line	Feet from the	East/West line	County		
C	16	23 S	32 E		20	NORTH	2380	WEST	LEA		
12 Dedicated Acres	s 13 Joint	or Infill	Consolidatio	n Code	¹⁵ Order No.						
160											
	ı										

No allowable will be assigned to this completion until all interests have been consolidated or a non-standard unit has been approved by the division.



Inten		As Dril	led]											
Ope DE\	rator Nai	IERGY P	N	Property Name: FLOOFY CAT 21-16 FED STATE COM							E	Well Number 122H		
Kick (Off Point	(KOP)												
UL	Section	Township	Range	Lot	Feet	Fro	om N,	/S	Feet		From	n E/W	County	
Latitu	ıde				Longitu	ıde							NAD	
UL	Take Poir	Township	Range	Lot	Feet		om N,		Feet			n E/W	County	
N Latitu	21 ide	23S	32E		100 Longitu					WES	ST	LEA NAD		
32.2	283118	8			_	680455	58						83	
Last T	ake Poin	t (LTP)	Pango	Lot	Feet	From N	/c	Feet		From	E /\A/	Count		
С	16	23S	Range 32E	LOT	100	NORT		238		WES		LEA	У	
32.3	^{ide} 311592	.9			Longitu 103.6	ide 680465	53					NAD 83		
		defining v	vell for th		zontal Sp	pacing U	nit?	1	1	NSI	-			
Is this	s well an	infill well?		у										
	l is yes p ng Unit.	lease prov	ide API if	availak	ole, Opei	rator Nar	me a	nd v	vell n	umber	for [Definir	ng well fo	r Horizontal
API#														
Ope	rator Nai	me:	ı			Proper	ty Na	ame:	:					Well Number

KZ 06/29/2018



Devon Energy Production Company LP 333 West Sheridan Avenue Oklahoma City, OK 73102 405 552 8002 Phone www.devonenergy.com

September 15, 2022

Mr. Leonard Lowe New Mexico Oil Conservation Division 1220 South Francis Drive Sante Fe, New Mexico 87505

RE: Application for Non-Standard Location Engineering Statement Devon Energy Production Company, L.P. Floofy Cat 21-16 Fed State Com 122H W2 of Section 16 & 21, T23S-R32E Lea County, New Mexico

Dear Mr. Lowe:

Devon Energy Production Company, LP ("Devon") respectfully requests administrative approval of a non-standard location for the Floofy Cat 21-16 Fed State Com 122H (the "Well") referenced above. The Well is in the following pools: WC-025 G-07 S233204D; Bone Spring (Pool Code 97933) and Sand Dunes; Bone Spring, South (Pool Code 53805). The first and last take points are planned at roughly 2380' FWL, offset to existing and planned Bone Spring horizontal spacing units. It is Devon's responsibility as a prudent operator to minimize reserves left in the ground. Based on Devon's technical review, decreasing the perpendicular setback from 330' will allow for tighter well spacing, thereby increasing the ultimate recovery of reserves and thereby preventing waste of natural resources.

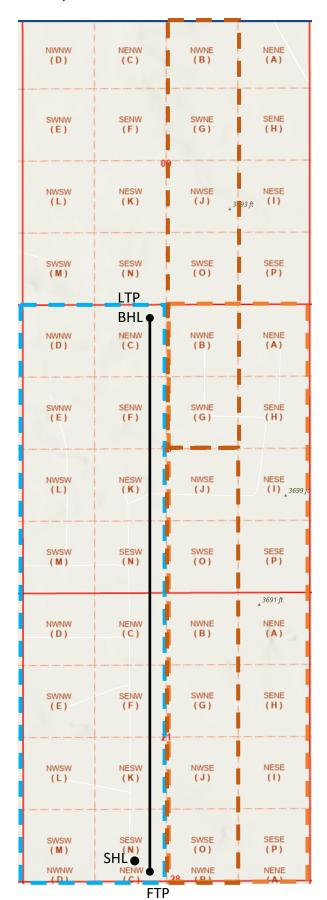
Respectfully,

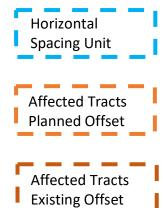
Devon Energy Production Company, L.P.

Lauren Sykes Reservoir Engineer

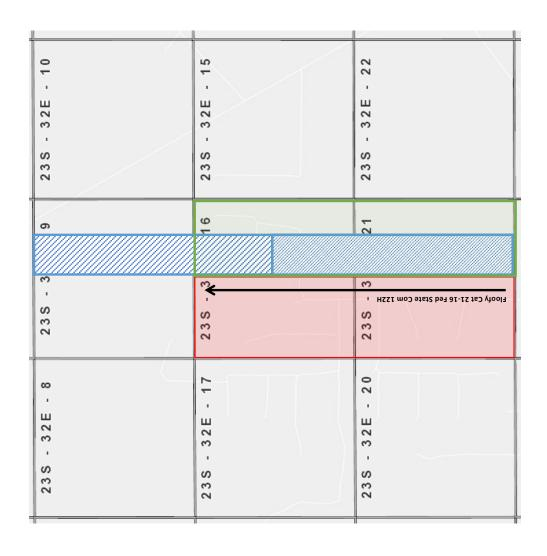
EXHIBIT

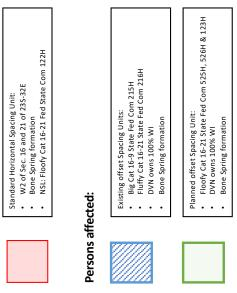
Floofy Cat 21-16 Fed State Com 122H Well











September 29, 2022

Mr. Leonard Lowe New Mexico Oil Conservation Division 1220 South Francis Drive Santa Fe, New Mexico 87505

RE: Landman's Self-verified Statement Regarding

Devon's 100% Ownership of WI

Devon Energy Production Company, L.P. ("Devon") Floofy Cat 21-26 Fed State Com 122H and 524H Wells

W/2 of Sections 16 and 21, T23-R32E

Lea County, New Mexico

Dear Mr. Lowe

Devon respectfully provides this self-verified statement to the New Mexico Oil Conservation Division ("OCD") in satisfaction of the requirements for administrative approval of the non-standard location for the Floofy Cat 21-26 Fed State Com 122H and 524H Wells (the "Wells") referenced above. As Senior Landman for the Wells, I attest and verify, to the best of my knowledge, that Devon owns 100% of the Working Interest in the offset units toward which the Wells above referenced encroach. Consequently, there are no affected persons to be noticed or notified with respect to the NSL applications for the subject Wells that we have submitted for approval of the non-standard locations. Since Devon has leased federal and state lands in the above-referenced lands and adjoining lands in pursuit of its development plans, we are sending, as a courtesy, copies of this application to the BLM and NM State Land Office, both of whom own royalty interest only and are not affected persons.

Respectfully,

Devon Energy Production Company, L.P.

atu thany

Katie Adams

Senior Landman



S

For the Pursuit of Energy

ABADIE I SCHILL PC

Colorado New Mexico
Louisiana Texas
Kansas Utah
Nebraska Wyoming
Montana California
Oklahoma North Dakota

October 6, 2022

VIA CERTIFIED MAIL RETURN RECEIPT REQUESTED

RE: APPLICATIONS FOR ADMINISTRATIVE APPROVAL OF UNORTHODOX WELL LOCATIONS

- 1) Re: Application of Devon Energy Production Company, L.P., for administrative approval of unorthodox well location for its Floofy Cat 21-16 Fed State 122H Well located in the W/2 of Sections 16 and 21, Township 23 South, Range 32 East NMPM, Lea County, New Mexico.
- 2) Re: Application of Devon Energy Production Company, L.P., for administrative approval of unorthodox well location for its Floofy Cat 21-16 Fed State 524H Well located in the W/2 of Sections 16 and 21, Township 23 South, Range 32 East NMPM, Lea County, New Mexico.

To the BLM:

Enclosed in this notice are copies of the above referenced applications filed with the New Mexico Conservation Division on the date referenced above. Devon had leased BLM interest in the above-referenced units and certain adjoining units as described in the applications, and therefore, the BLM has a royalty interest in the described lands and is being notified of these applications as a courtesy and not as an affected person.

If you have any questions concerning this application, please contact:

Katie Adams, CPL Senior Landman Devon Energy Production Company, L.P. (405) 552-6659 katie.adams@dvn.com

Sincerely,

Darin C. Savage Attorney for Devon Energy Production Company, L.P.

abadieschill.com

214 McKenzie Street, Santa Fe, New Mexico, 87501

O: 970.385.4401 • F: 970.385.4901



ABADIE I SCHILL PC

Colorado New Mexico
Louisiana Texas
Kansas Utah
Nebraska Wyoming
Montana California
Oklahoma North Dakota

October 6, 2022

VIA CERTIFIED MAIL RETURN RECEIPT REQUESTED

RE: APPLICATIONS FOR ADMINISTRATIVE APPROVAL OF UNORTHODOX WELL LOCATIONS

- 1) Re: Application of Devon Energy Production Company, L.P., for administrative approval of unorthodox well location for its Floofy Cat 21-16 Fed State 122H Well located in the W/2 of Sections 16 and 21, Township 23 South, Range 32 East NMPM, Lea County, New Mexico.
- 2) Re: Application of Devon Energy Production Company, L.P., for administrative approval of unorthodox well location for its Floofy Cat 21-16 Fed State 524H Well located in the W/2 of Sections 16 and 21, Township 23 South, Range 32 East NMPM, Lea County, New Mexico.

To the NM State Land Office:

Enclosed in this notice are copies of the above referenced applications filed with the New Mexico Conservation Division on the date referenced above. Devon had leased State interest in the above-referenced units and certain adjoining units as described in the applications, and therefore, the NMSLO has a royalty interest in the described lands and is being notified of these applications as a courtesy and not as an affected person.

If you have any questions concerning this application, please contact:

Katie Adams, CPL Senior Landman Devon Energy Production Company, L.P. (405) 552-6659 katie.adams@dvn.com

Sincerely,

Darin C. Savage Attorney for Devon Energy Production Company, L.P.

abadieschill.com

District I
1625 N. French Dr., Hobbs, NM 88240
Phone: (575) 393-6161 Fax: (575) 393-0720

District II 811 S. First St., Artesia, NM 88210 Phone: (575) 748-1283 Fax: (575) 748-9720

District III 1000 Rio Brazos Rd., Aztec, NM 87410 Phone:(505) 334-6178 Fax:(505) 334-6170

1220 S. St Francis Dr., Santa Fe, NM 87505 Phone:(505) 476-3470 Fax:(505) 476-3462

State of New Mexico Energy, Minerals and Natural Resources Oil Conservation Division 1220 S. St Francis Dr. **Santa Fe, NM 87505**

CONDITIONS

Action 149401

CONDITIONS

Operator:	OGRID:
DEVON ENERGY PRODUCTION COMPANY, LP	6137
333 West Sheridan Ave.	Action Number:
Oklahoma City, OK 73102	149401
	Action Type:
	[UF-NSL] Non-Standard Location (NSL)

CONDITIONS

Created By		Condition Date
llowe	NSL - 8456 is approved. The approved Order can be retrieved at the following OCD website link. https://ocdimage.emnrd.nm.gov/imaging/AEOrderCriteria.aspx	10/7/2022