Page 1 of 13 Revised March 23, 2017

ID NO. 155835		NSL - 8466	Revised March 23, 2017
RECEIVED:	REVIEWER:	TYPE:	PLEL2230742876
		ABOVE THIS TABLE FOR OCD DIVISION USE	ONLY

NEW MEXICO OIL CONSE - Geological & Enginee 1220 South St. Francis Drive, Sa	ering Bureau –
ADMINISTRATIVE APPLIC	CATION CHECKLIST
THIS CHECKLIST IS MANDATORY FOR ALL ADMINISTRATIVE AF REGULATIONS WHICH REQUIRE PROCESSING A * WELL NAME CHANGE IN PROGRESS AT	PPLICATIONS FOR EXCEPTIONS TO DIVISION RULES AND AT THE DIVISION LEVEL IN SANTA FE
Applicant: EOG Resources Inc.	OGRID Number: 7377
Well Name: Stark 5 Fed Com No. 703H	API: 30-015-48941
Pool: Purple Sage; Wolfcamp	Pool Code: 98220
SUBMIT ACCURATE AND COMPLETE INFORMATION RE INDICATED E	
1) TYPE OF APPLICATION: Check those which apply for A. Location – Spacing Unit – Simultaneous Dedic INSL NSP(PROJECT AREA)	
 [II] Injection – Disposal – Pressure Increase – E WFX PMX SWD IPI 2) NOTIFICATION REQUIRED TO: Check those which as A. Offset operators or lease holders B. Royalty, overriding royalty owners, revenue C. Application requires published notice D. Notification and/or concurrent approval be E. Notification and/or concurrent approval be F. Surface owner G. For all of the above, proof of notification of the notice required 	FOR OCD ONLY poply. Notice Complete Application Content Complete or publication is attached, and/or,
3) CERTIFICATION: I hereby certify that the information administrative approval is accurate and complete understand that no action will be taken on this approval notifications are submitted to the Division.	to the best of my knowledge. I also
Note: Statement must be completed by an individua	l with managerial and/or supervisory capacity.
Jordan Kessler	11/2/2022 Date
Print or Type Name	432 488 6108 Phone Number
Jordan Kessler Digitally signed by Jordan Kessler Date: 2022.11.02 16:54:14 -06'00'	jordan_kessler@eogresources.com
Signature	e-mail Address



Jordan Lee Kessler Phone: (432) 488-6108 Email: jordan_kessler@eogresources.com

November 3, 2022

VIA ONLINE FILING

Adrienne Sandoval, Director Oil Conservation Division New Mexico Department of Energy, Minerals, and Natural Resources 1220 South St. Francis Drive Santa Fe, New Mexico 87505

Re: Application of EOG Resources, Inc. for administrative approval of an unorthodox well location for its Stark 5 Fed Com No. 703H well dedicated to the E/2 of Sections 5 and 8 and W/2 of Sections 4 and 9, Township 26 South, Range 30 East, NMPM, Eddy County, New Mexico.

Dear Director Sandoval.

EOG Resources, Inc. (OGRID No. 7377) seeks administrative approval of an unorthodox well location for its Stark 5 Fed Com No. 703H well (API No. 30-015-48941; sundry approval pending). The spacing unit dedicated to the well is comprised of the E/2 of Sections 5 and 8, and the W/2 of Sections 4 and 9, Township 26 South, Range 30 East, Eddy County, New Mexico and is within the Purple Sage; Wolfcamp pool (98220). The horizontal spacing unit for the well is approximately 1280 acres, which includes proximity tracts. The defining well for the spacing unit is the Stark 33 Fed Com No. 721H well (API No. 30-015-48598; sundry approval pending).

This well has not yet been drilled. It is proposed to be drilled as follows:

- The <u>surface location</u> is located 481 feet from the North line, 693 feet from the East line (Unit A) of Section 5.
- The <u>bottom hole location</u> is located 100 feet from the South line, 1150 feet from the East line (Unit P) of Section 8,
- The <u>first take point</u> is located 330 feet from the North line, 1150 feet from the East line (Unit A) of Section 5,
- The <u>last take point</u> is located 100 feet from the South line, 1150 feet from the East line (Unit P) of Section 8.

The acreage is governed by the Purple Sage; Wolfcamp pool rules set forth in Division Order No. R-14262, which provides for 320-acre spacing units and 330-foot setbacks. Accordingly, the

proposed completed interval is unorthodox because it will be closer than 330 feet to the southern boundary of the spacing unit. It encroaches on the spacing unit in the E/2 of Section 17. Approval of the unorthodox location will allow EOG to use its preferred last take points for horizontal wells in this area, which will maximize recovery and prevent waste. The first take point will remain at an orthodox location for ownership reasons to the north.

Exhibit A is the C-102 sundry pending approval with the BLM. This plat shows the location of the proposed well, including the proposed unorthodox completed interval. The proposed completed interval encroaches on the spacing unit/tracts to the south. The second page of Exhibit A is the approved APD showing the designated pool and API number.

Exhibit B is a plat that shows the Stark 5 Fed Com No. 703H well in relation to the adjoining spacing units/tracts to the south. WPX Energy Permian, LLC is the operator of the spacing unit comprised of the E/2 of Section 17. Accordingly, the parties entitled to notice are the operator of the spacing unit covering the E/2 of Section 17 and the BLM.

Exhibit C is a certification from the landman indicating that she has reviewed the tracts affected by this request. Exhibit C includes a list of the affected parties and proof that a copy of this application, including exhibits, was mailed to each affected party. This notice advises affected parties that any objection must be filed in writing with the Division within 20 days from the date the Division receives the application.

Exhibit D is a statement from a petroleum engineer providing justification for the requested non-standard location.

Exhibit E is the C-102 for the defining well for the spacing unit, which is the Stark 33 Fed Com No. 721H well (API No. 30-015-48598; sundry approval pending).

Thank you for your attention to this matter.

Very truly yours,

Jordan Kessler

Senior Regulatory Advisor

DISTRICT I

1625 N. French Dr., Hobba, NM 88240

Phone: (575) 399-4616 Fast: (375) 399-40720

DISTRICT II
811 S. First St., Artesia, NM 88210

Phone: (575) 748-1239 Fast: (375) 748-9720

DISTRICT III

1000 Rio Brazos Rd., Aznes, NN 87410

Phone: (305) 334-6178 Fast: (305) 334-6170

DISTRICT IV

1220 S. St. Francis Dr., Santa R., NM 87505

Phone: (305) 476-3460 Fact: (305) 476-3462

State of New Mexico Energy, Minerals & Natural Resources Department OIL CONSERVATION DIVISION 1220 South St. Francis Dr. Santa Fe, New Mexico 87505

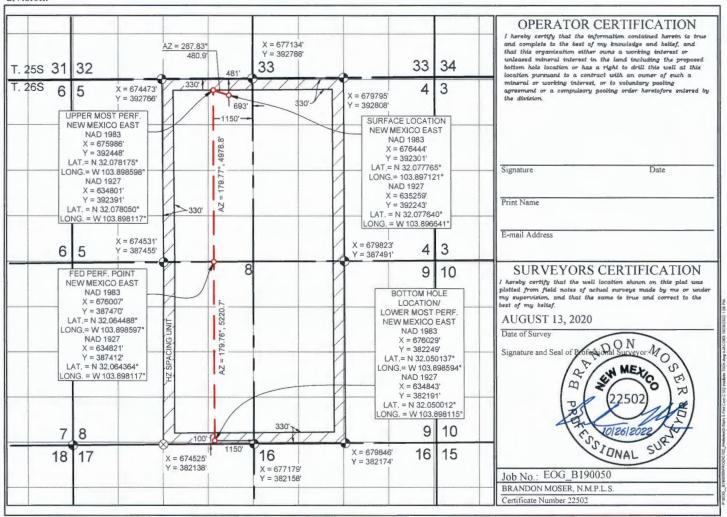
Form C-102 Revised August 1, 2011 Submit one copy to appropriate District Office

☐ AMENDED REPORT

WELL LOCATION AND ACREAGE DEDICATION PLAT

30-015-	PI Number			Pool Code			Pool Name		
Property C	ode			5	Property Name	СОМ		703I	
OGRID N 7377				EO	Operator Name G RESOURCE	S, INC.		Elevat 316	
					Surface Locat	ion			
UL or lot no.	Section	Township	Range	Lot Idn	Feet from the	North/South line	Feet from the	East/West line	County
Α	5	26 S	30 E		481	NORTH	693	EAST	EDDY
			Bott	om Hole I	Location If Diffe	erent From Surfac	e		
UL or lot no.	Section	Township	Range	Lot Idn	Feet from the	North/South line	Feet from the	East/West line	County
Р	8	26 S	30 E		100	SOUTH	1150	EAST	EDDY
Dedicated Acres	Joint or	Infill	Consolidated Co.	de Orde	r No.			•	

No allowable will be assigned to this completion until all interests have been consolidated or a non-standard unit has been approved by the division.



DISTRICT I

1625 N. French Dr., Hobbs, NM 88240

Phone: (575) 393-6161 Fax: (575) 393-6720

DISTRICT II

81 I. S. Frint St., Artesia, NM 88210

Phone: (575) 748-1283 Fax: (575) 748-9720

DISTRICT III

1000 Rio Brazos Rd., Aztec, NM 87410

Phone: (595) 346-178 Fax: (595) 334-6170

DISTRICT IV

1220 S. St. Francis Dr., Sants Fe, NM 87505

Phone: (595) 476-3466 Fax: (505) 476-3462

State of New Mexico Energy, Minerals & Natural Resources Department OIL CONSERVATION DIVISION 1220 South St. Francis Dr. Santa Fe, New Mexico 87505

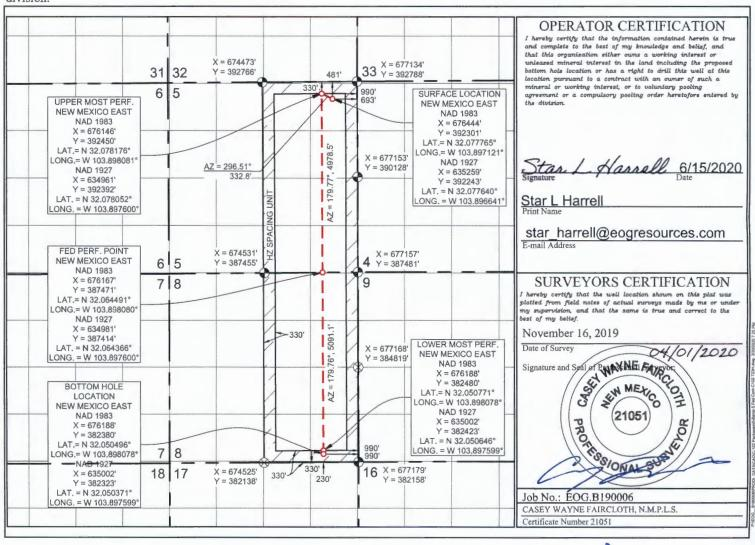
Form C-102 Revised August 1, 2011 Submit one copy to appropriate District Office

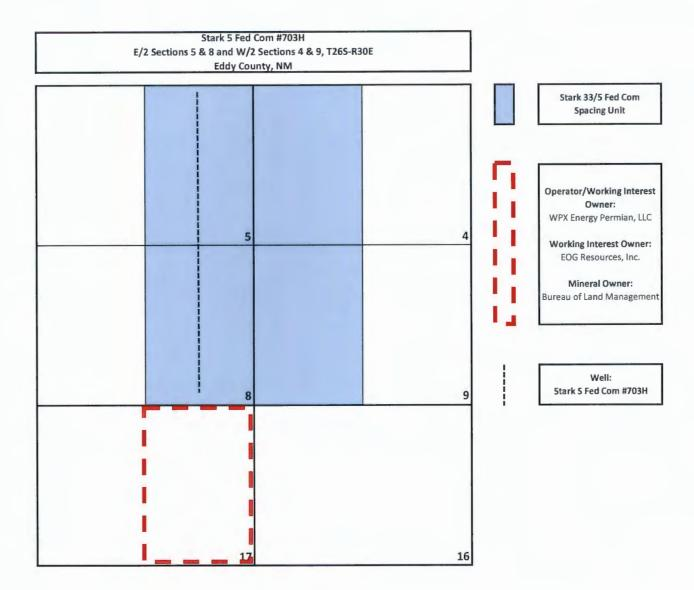
☐ AMENDED REPORT

WELL LOCATION AND ACREAGE DEDICATION PLAT

30-015-	PI Number	1		Pool Code 98220		Purple Sage; Wolfcamp				
Property C	ode		Property Name BANJO 5 FED COM				Well Number 723H			
OGRID N 7377				EO	Operator Name G RESOURCE	ES, INC.		Elevat 316		
					Surface Locat	ion				
UL or lot no.	Section	Township	Range	Lot Idn	Feet from the	North/South line	Feet from the	East/West line	County	
Α	5	26 S	30 E		481	NORTH	693	EAST	EDDY	
			Bott	om Hole I	Location If Diff	erent From Surfac	e			
UL or lot no.	Section	Township	Range	Lot Idn	Feet from the	North/South line	Feet from the	East/West line	County	
Р	8	26 S	30 E		230	SOUTH	990	EAST	EDDY	
Dedicated Acres 640.00	Joint or	Infill	Consolidated Co.	de Orde	r No.					

No allowable will be assigned to this completion until all interests have been consolidated or a non-standard unit has been approved by the division.









Phone: (432) 686-3600 Fax: (432) 686-3773

Certification of Ownership

I have reviewed the ownership of the minerals and the oil and gas leasehold in the E/2 of Section 17, T26S-R30E, Eddy County, New Mexico, for purposes of an unorthodox location for EOG Resources, Inc.'s Stark 5 Fed Com #703H well. The affected parties are:

WPX Energy Permian, LLC

333 West Sheridan Ave.

Oklahoma City, Oklahoma 73102

Bureau of Land Management

301 Dinosaur Trail

Santa Fe, New Mexico 87508

EOG Resources, Inc.

Chloe Sawtelle Sr. Landman

10/28/22

Exhibit C



Jordan Lee Kessler Phone: (432) 488-6108 Email: jordan kessler@eogresources.com

November 3, 2022

VIA CERTIFIED MAIL

TO: AFFECTED PARTIES

Re: Application of EOG Resources, Inc. for administrative approval of an unorthodox well location for its Stark 5 Fed Com No. 703H well dedicated to the E/2 of Sections 5 and 8 and W/2 of Sections 4 and 9, Township 26 South, Range 30 East, NMPM, Eddy County, New Mexico.

Ladies and Gentlemen:

Enclosed is a copy of the above-referenced application which was filed with the New Mexico Oil Conservation Division on this date. Any objection to this application must be filed in writing within twenty days from this date with the applicant and the New Mexico Oil Conservation Division, 1220 South St. Francis Drive, Santa Fe, New Mexico, 87505. If no objection is received within this twenty-day period, this application may be approved administratively by the Division.

If you have any questions about this application, please contact the following:

Chloe Sawtelle EOG Resources, Inc. (432) 686-3660

Chloe Sawtelle@eogresources.com

Very truly yours,

Jordan Kessler

Senior Regulatory Advisor

Date NSL Sent	Affected Parties	NSL Well Name	FedEx Tracking No.
11/3/2022	WPX Permian, LLC	Stark 5 Fed Com #703H	3901 5483 0953
		Stark 5 Fed Com #722H	
		Stark 5 Fed Com #701H	
		Stark 33 Fed Com #721H	
11/3/2022	Bureau of Land Management	Stark 5 Fed Com #703H	3901 5481 5092
		Stark 5 Fed Com #722H	
		Stark 5 Fed Com #701H	
		Stark 33 Fed Com #721H	
11/3/2022	New Mexico State Land Office	Stark 5 Fed Com #701H	3901 5479 9508
		Stark 33 Fed Com #721H	
		Stark 33 Fed Com #702H	
		Stark 33 Fed Com #723H	
		Stark 33 Fed Com #704H	
		Stark 33 Fed Com #725H	
		Stark 33 Fed Com #706H	



Application for Nonstandard Location
Engineering Statement
EOG Resources
Stark 33 Fed Com #701H, #702H, #703H, #704H, #706H, #721H, #722H, #723H, #725H (the "Stark" Wells)
W/2 of Section 4 and 9, and E/2 of Section 5 and 8 – 26S-30E
Eddy County, New Mexico

To whom in may concern:

EOG Resources respectfully requests administrative approval of a nonstandard location for each of the Stark wells referenced above. The Stark wells are in the Purple Sage Wolfcamp Gas Pool (Pool Code 98220). As a prudent operator, EOG request that a non-standard location by granted for these wells. By decreasing the last take point from 330' to 100' the effective lateral length of the wells will be increased by 230' for each well, thereby increasing the ultimate recovery from the acreage and reducing resource wastage.

Sincerely,

EOG Resources

Laura Wellman, PE

Reservoir Engineer

Exhibit D

energy opportunity growth

DISTRICT I

1623 N. Fremb Dr., Hobbs, NM. 88240

Phone. (573) 393-6161 Fax: (575) 393-0720

DISTRICT II

811 S. Firm St., Arteria, NM. 88210

Phone. (573) 748-1235 Fax: (575) 748-9720

DISTRICT III

1000 Rio Brazos Rd., Azies, NM. 87410

Phone: (563) 334-6178 Fax: (505) 334-6170

DISTRICT IV

1220 S. St. Francis Dr., Sents Fe, NM. 87505

Phone: (563) 747-5406 Fax: (565) 475-3462

State of New Mexico Energy, Minerals & Natural Resources Department OIL CONSERVATION DIVISION 1220 South St. Francis Dr. Santa Fe, New Mexico 87505

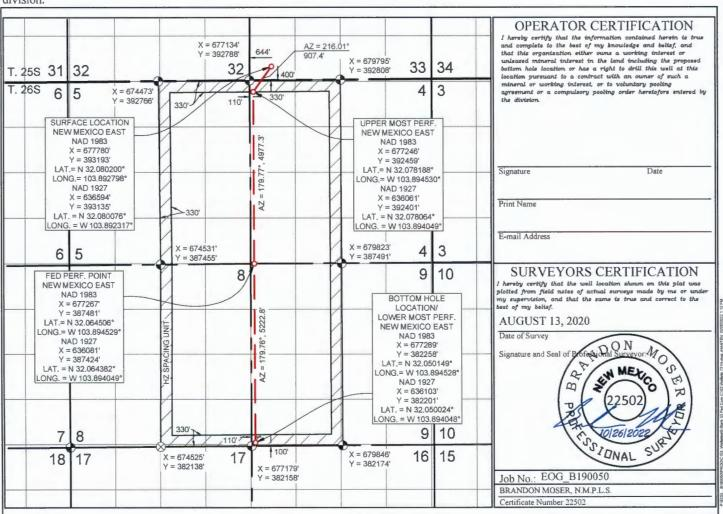
Form C-102 Revised August 1, 2011 Submit one copy to appropriate District Office

☐ AMENDED REPORT

WELL LOCATION AND ACREAGE DEDICATION PLAT

30-015-	API Number			Pool Code			Pool Name		
Property C	ode	Property Name STARK 33 FED COM							imber
OGRID 1				EO	Operator Name G RESOURCE	ES, INC.		Elevat 317	
					Surface Locat	ion			
UL or lot no.	Section	Township	Range	Lot Idn	Feet from the	North/South line	Feet from the	East/West line	County
M	33	25 S	30 E		400	SOUTH	644	WEST	EDDY
			Bott	om Hole I	ocation If Diff	erent From Surfac	e		
UL or lot no.	Section	Township	Range	Lot Idn	Feet from the	North/South line	Feet from the	East/West line	County
M	9	26 S	30 E		100	SOUTH	110	WEST	EDDY
Dedicated Acres	Joint or	Infill	Consolidated Co	de Orde	r No.			*	

No allowable will be assigned to this completion until all interests have been consolidated or a non-standard unit has been approved by the division.



District III

District I
1625 N. French Dr., Hobbs, NM 88240
Phone: (575) 393-6161 Fax: (575) 393-0720

District II 811 S. First St., Artesia, NM 88210 Phone:(575) 748-1283 Fax:(575) 748-9720

1000 Rio Brazos Rd., Aztec, NM 87410 Phone:(505) 334-6178 Fax:(505) 334-6170

1220 S. St Francis Dr., Santa Fe, NM 87505 Phone:(505) 476-3470 Fax:(505) 476-3462

State of New Mexico Energy, Minerals and Natural Resources Oil Conservation Division 1220 S. St Francis Dr. **Santa Fe, NM 87505**

COMMENTS

Action 155835

COMMENTS

Operator:	OGRID:
EOG RESOURCES INC	7377
P.O. Box 2267	Action Number:
Midland, TX 79702	155835
	Action Type:
	[UF-NSL] Non-Standard Location (NSL)

COMMENTS

Creat By		Comment Date
llow	Waiting on name change from the BLM, then will upload the corrected named well NSL application 11/03/22	11/3/2022

District I
1625 N. French Dr., Hobbs, NM 88240
Phone: (575) 393-6161 Fax: (575) 393-0720

District II 811 S. First St., Artesia, NM 88210 Phone:(575) 748-1283 Fax:(575) 748-9720

District III 1000 Rio Brazos Rd., Aztec, NM 87410 Phone:(505) 334-6178 Fax:(505) 334-6170

1220 S. St Francis Dr., Santa Fe, NM 87505 Phone:(505) 476-3470 Fax:(505) 476-3462

State of New Mexico Energy, Minerals and Natural Resources Oil Conservation Division 1220 S. St Francis Dr. **Santa Fe, NM 87505**

CONDITIONS

Action 155835

CONDITIONS

Operator:	OGRID:
EOG RESOURCES INC	7377
P.O. Box 2267	Action Number:
Midland, TX 79702	155835
	Action Type:
	[UF-NSL] Non-Standard Location (NSL)

CONDITIONS

Creat By		Condition Date
llow	NSL - 8466 is approved. The approved Order can be retrieved at the following OCD website link. https://ocdimage.emnrd.nm.gov/imaging/AEOrderCriteria.aspx	12/5/2022