ID NO. 155843 NSL	- 8468
--------------------------	--------

RECEIVED:	REVIEWER:	TYPE:	pLEL2231342569

ABOVE THIS TABLE FOR OCD DIVISION USE ONLY

NEW MEXICO OIL CONSERVATION DIVISION



- Geological & Enginee 1220 South St. Francis Drive, S	1 40
ADMINISTRATIVE APPLIC	ATION CHECKLIST
THIS CHECKLIST IS MANDATORY FOR ALL ADMINISTRATIVE AF	
REGULATIONS WHICH REQUIRE PROCESSING A	at the division level in Santa Fe
Applicant: EOG Resources Inc.	OGRID Number: 7377
Well Name: Stark 33 Fed Com No. 706H	API: 30-015-48603
Pool: Purple Sage; Wolfcamp	Pool Code: 98220
SUBMIT ACCURATE AND COMPLETE INFORMATION RE	
 TYPE OF APPLICATION: Check those which apply for A. Location – Spacing Unit – Simultaneous Dedic 	
'	NSP(proration unit)
B. Check one only for [I] or [II]	
[I] Commingling – Storage – Measurement	
	OLS OLM
[II] Injection – Disposal – Pressure Increase – I	
☐ WFX ☐ PMX ☐ SWD ☐ IPI	□ EOR □ PPR FOR OCD ONLY
2) NOTIFICATION REQUIRED TO: Check those which a	nnly
A. \(\text{Offset operators or lease holders} \)	Notice Complete
B. Royalty, overriding royalty owners, revenue	e owners Application
C. Application requires published notice	☐ Content
D. Notification and/or concurrent approval b	by SLO Complete
E. Notification and/or concurrent approval b	y BLM
F. Surface owner	or publication is attached and/or
G. For all of the above, proof of notification c H. ☐ No notice required	publication is attached, and/or,
n. No notice required	
3) CERTIFICATION : I hereby certify that the information	n submitted with this application for
administrative approval is accurate and complete	3
understand that no action will be taken on this app	olication until the required information and
notifications are submitted to the Division.	
Note: Statement must be completed by an individua	ıl with managerial and/or supervisory capacity.
	11/2/2022
Jordan Kessler	Date
Print or Type Name	
	432 488 6108
	Phone Number
Jordan Kessler Digitally signed by Jordan Kessler Date: 2022.11.02 16:57.20 -0600'	iandan Irasalan@
Signature	jordan_kessler@eogresources.com e-mail Address



Jordan Lee Kessler Phone: (432) 488-6108 Email: jordan kessler@eogresources.com

November 3, 2022

<u>VIA ONLINE FILING</u>

Adrienne Sandoval, Director Oil Conservation Division New Mexico Department of Energy, Minerals, and Natural Resources 1220 South St. Francis Drive Santa Fe, New Mexico 87505

Re: Application of EOG Resources, Inc. for administrative approval of an unorthodox well location for its Stark 33 Fed Com No. 706H well dedicated to the E/2 of Sections 5 and 8 and W/2 of Sections 4 and 9, Township 26 South, Range 30 East, NMPM, Eddy County, New Mexico.

Dear Director Sandoval.

EOG Resources, Inc. (OGRID No. 7377) seeks administrative approval of an unorthodox well location for its Stark 33 Fed Com No. 706H well (API No. 30-015-48603; sundry approval pending). The spacing unit dedicated to the well is comprised of the E/2 of Sections 5 and 8, and the W/2 of Sections 4 and 9, Township 26 South, Range 30 East, Eddy County, New Mexico and is within the Purple Sage; Wolfcamp pool (98220). The horizontal spacing unit for the well is approximately 1280 acres, which includes proximity tracts. The defining well for the spacing unit is the Stark 33 Fed Com No. 721H well (API No. 30-015-48598; sundry approval pending).

This well has not yet been drilled. It is proposed to be drilled as follows:

- The <u>surface location</u> is located 500 feet from the South line, 1832 feet from the West line (Unit'N) of Section 33, Township 25 South, Range 30 East,
- The <u>bottom hole location</u> is located 100 feet from the South line, 2210 feet from the West line (Unit N) of Section 9,
- The <u>first take point</u> is located 330 feet from the North line, 2210 feet from the West line (Unit C) of Section 4,
- The <u>last take point</u> is located 100 feet from the South line, 2210 feet from the West line (Unit N) of Section 9.

The acreage is governed by the Purple Sage; Wolfcamp pool rules set forth in Division Order No. R-14262, which provides for 320-acre spacing units and 330-foot setbacks. Accordingly, the

proposed completed interval is unorthodox because it will be closer than 330 feet to the southern boundary of the spacing unit. It encroaches on the acreage including the N/2 of Section 16. Approval of the unorthodox location will allow EOG to use its preferred last take points for horizontal wells in this area, which will maximize recovery and prevent waste. The first take point will remain at an orthodox location for ownership reasons to the north.

Exhibit A is the C-102 sundry pending approval with the BLM. This plat shows the location of the proposed well, including the proposed unorthodox completed interval. The proposed completed interval encroaches on the tract to the south. The second page of Exhibit A is the approved APD showing the designated pool and API number.

Exhibit B is a plat that shows the Stark 33 Fed Com No. 706H well in relation to the adjoining spacing units/tracts to the south. EOG is the sole working interest owner in the N/2 of Section 16. Accordingly, the party entitled to notice is the State Land Office.

Exhibit C is a certification from the landman indicating that she has reviewed the tract affected by this request. Exhibit C includes the affected party and proof that a copy of this application, including exhibits, was mailed to the affected party. This notice advises the affected party that any objection must be filed in writing with the Division within 20 days from the date the Division receives the application.

 $Exhibit\ D$ is a statement from a petroleum engineer providing justification for the requested non-standard location.

Exhibit E is the C-102 for the defining well for the spacing unit, which is the Stark 33 Fed Com No. 721H well (API No. 30-015-48598; sundry approval pending).

Thank you for your attention to this matter.

Very truly yours,

Jordan Kessler

Senior Regulatory Advisor

DISTRICT I

1625 N. Frenzh Dv. Hobba, NM 88240

Phone: (5715) 393-461 Fax: (375) 393-0720

DISTRICT II

811 S. First St., Artenia, NM 88210

Phone: (575) 748-9720

DISTRICT III

1000 Rio Brazos Rd., Azzec, NM 87410

Phone: (505) 343-4178 Fex: (305) 334-6170

DISTRICT IV

1200 S. St. Francis Dr., Sants Fe, NM 87505

Phone: (505) 348-3406 Fex: (305) 476-3462

State of New Mexico Energy, Minerals & Natural Resources Department OIL CONSERVATION DIVISION 1220 South St. Francis Dr. Santa Fe, New Mexico 87505

Form C-102 Revised August 1, 2011 Submit one copy to appropriate District Office

☐ AMENDED REPORT

WELL LOCATION AND ACREAGE DEDICATION PLAT

API Number Pool Code Pool Name 30-015-										
Property C	Property Name STARK 33 FED COM									
OGRID N 7377				EO	Operator Name G RESOURCE	Elevat 317				
					Surface Locat	ion				
UL or lot no.	Section	Township	Range	Lot Idn	Feet from the	North/South line	Feet from the	East/West line	County	
N	33	25 S	30 E		500	SOUTH	1832	WEST	EDDY	
			Bott	om Hole I	ocation If Diff	erent From Surfac	e			
UL or lot no.	Section	Township	Range	Lot Idn	Feet from the	North/South line	Feet from the	East/West line	County	
N	9	26 S	30 E		100	SOUTH	2210	WEST	EDDY	
Dedicated Acres	Joint or	Infill	Consolidated Co.	de Order	No.					

No allowable will be assigned to this completion until all interests have been consolidated or a non-standard unit has been approved by the division.

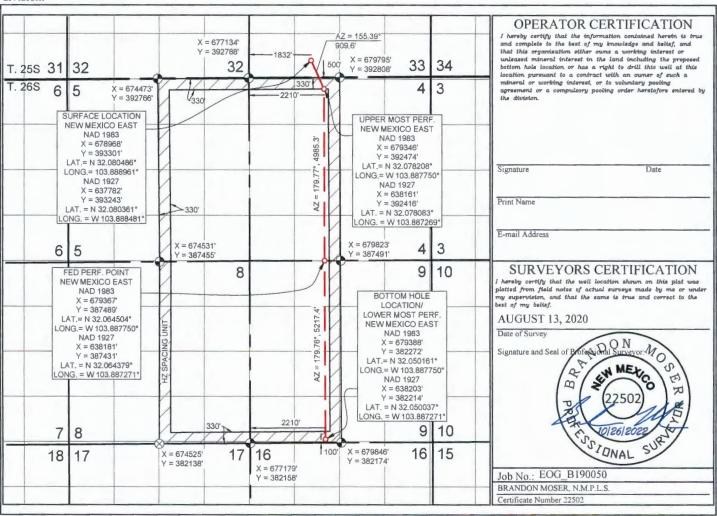


Exhibit A (2)

District I
1625 N. French Dr., Hobbs, NM 88240
Phone: (575) 393-6161 Fax: (575) 393-0720
District II
811 S. First St., Artesia, NM 88210
Phone: (575) 748-1283 Fax: (575) 748-9720
District III
1000 Rio Brazos Road, Aztec, NM 87410
Phone: (505) 334-6178 Fax: (505) 334-6170
District IV
1220 S. St. Francis Dr., Santa Fe, NM 87505
Phone: (505) 476-3460 Fax: (505) 476-3462

State of New Mexico
Energy, Minerals & Natural Resources
Department
OIL CONSERVATION DIVISION
1220 South St. Francis Dr.
Santa Fe, NM 87505


FORM C-102
Revised August 1, 2011
Submit one copy to appropriate
District Office

AMENDED REPORT

WELL LOCATION AND ACREAGE DEDICATION PLAT

	API Number	umber ² Pool Code ³ Pool Name										
30	0-015- ⁴⁸	003	9	8220		Purple Sag	e; Wolfcamp (0	Gas)				
⁴ Property (⁵ Property Na	me		⁶ We	⁶ Well Number			
331070				S'	#	#706H						
⁷ OGRID	OGRID No. *Operator Name EOG RESOURCES, INC.								⁹ Elevation 3178'			
					10 Surface Loc	ation						
UL or lot no.	Section	Township	Range	Lot Idn	Feet from the	North/South line	Feet from the	East/West line	County			
N	33	25-S	30-E	-	500'	SOUTH	1832'	WEST	EDDY			
			¹¹ B	ottom Hole	e Location If Di	fferent From Surf	ace					
UL or lot no.	Section	Township	Range	Lot Idn	Feet from the	North/South line	Feet from the	East/West line	County			
F	9	26-S	30-E	-	2428'	NORTH	2330'	WEST	EDDY			
² Dedicated Acres 480.00	¹³ Joint or 1	Infill 14Co	nsolidation Code	¹⁵ Order	No.							

No allowable will be assigned to this completion until all interests have been consolidated or a non-standard unit has been approved by the division.



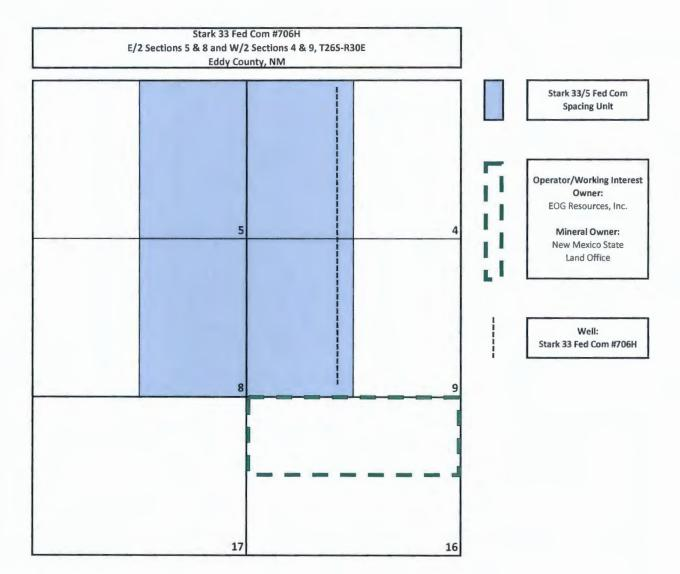


Exhibit B

Certification of Ownership

I have reviewed the ownership of the minerals and the oil and gas leasehold in the N/2 of Section 16, T26S-R30E, Eddy County, New Mexico, for purposes of an unorthodox location for EOG Resources, Inc.'s Stark 33 Fed Com #706H well. The affected party is:

New Mexico State Land Office P. O. Box 1148 Santa Fe, New Mexico 87504

EOG Resources, Inc.

Chloe Sawtelle Sr. Landman 10/28/22

Exhibit C



Jordan Lee Kessler Phone: (432) 488-6108 Email: jordan kessler@eogresources.com

November 3, 2022

VIA CERTIFIED MAIL

TO: AFFECTED PARTIES

Application of EOG Resources, Inc. for administrative approval of an unorthodox well location for its Stark 33 Fed Com No. 706H well dedicated to the E/2 of Sections 5 and 8 and W/2 of Sections 4 and 9, Township 26 South, Range 30 East, NMPM, Eddy County, New Mexico.

Ladies and Gentlemen:

Enclosed is a copy of the above-referenced application which was filed with the New Mexico Oil Conservation Division on this date. Any objection to this application must be filed in writing within twenty days from this date with the applicant and the New Mexico Oil Conservation Division, 1220 South St. Francis Drive, Santa Fe, New Mexico, 87505. If no objection is received within this twenty-day period, this application may be approved administratively by the Division.

If you have any questions about this application, please contact the following:

Chloe Sawtelle
EOG Resources, Inc.
(432) 686-3660
Chloe Sawtelle@eogresources.com

Jordan Kessler

Very truly yours.

Senior Regulatory Advisor

Date NSL Sent	Affected Parties	NSL Well Name	FedEx Tracking No.
11/3/2022	WPX Permian, LLC	Stark 5 Fed Com #703H	3901 5483 0953
		Stark 5 Fed Com #722H	
		Stark 5 Fed Com #701H	
		Stark 33 Fed Com #721H	
11/3/2022	Bureau of Land Management	Stark 5 Fed Com #703H	3901 5481 5092
		Stark 5 Fed Com #722H	
		Stark 5 Fed Com #701H	
		Stark 33 Fed Com #721H	
11/3/2022	New Mexico State Land Office	Stark 5 Fed Com #701H	3901 5479 9508
		Stark 33 Fed Com #721H	
		Stark 33 Fed Com #702H	
		Stark 33 Fed Com #723H	
		Stark 33 Fed Com #704H	
		Stark 33 Fed Com #725H	
		Stark 33 Fed Com #706H	



Application for Nonstandard Location
Engineering Statement
EOG Resources
Stark 33 Fed Com #701H, #702H, #703H, #704H, #706H, #721H, #722H, #723H, #725H (the "Stark" Wells)
W/2 of Section 4 and 9, and E/2 of Section 5 and 8 – 26S-30E
Eddy County, New Mexico

To whom in may concern:

EOG Resources respectfully requests administrative approval of a nonstandard location for each of the Stark wells referenced above. The Stark wells are in the Purple Sage Wolfcamp Gas Pool (Pool Code 98220). As a prudent operator, EOG request that a non-standard location by granted for these wells. By decreasing the last take point from 330' to 100' the effective lateral length of the wells will be increased by 230' for each well, thereby increasing the ultimate recovery from the acreage and reducing resource wastage.

Sincerely,

EOG Resources

Laura Wellman, PE

Reservoir Engineer

Exhibit D

energy opportunity igrowth

DISTRICT I

1625 N. French Dr., Hobbs, NM 88240

Phone: (575) 395-0161 Fax: (575) 393-0720

DISTRICT II

811 S. First St., Artiesia, NM 88210

Phone: (575) 748-1228 Fax: (575) 748-9720

DISTRICT III

1000 Rio Brazos Rd., Aziec, NM 87410

Phone: (595) 334-6178 Fax: (595) 334-6170

DISTRICT IV

1220 S. St. Francis Dx., Sunts Fe, NM 87505

Phone: (595) 476-3460 Fax: (595) 476-3462

State of New Mexico Energy, Minerals & Natural Resources Department OIL CONSERVATION DIVISION 1220 South St. Francis Dr. Santa Fe, New Mexico 87505

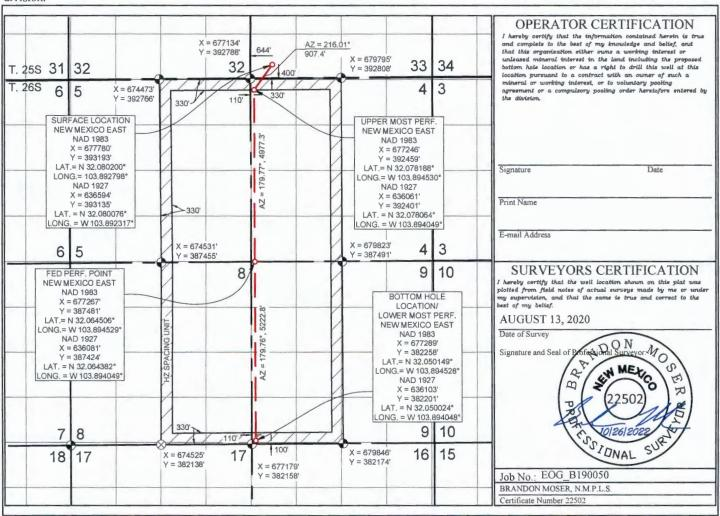
Form C-102 Revised August 1, 2011 Submit one copy to appropriate District Office

☐ AMENDED REPORT

WELL LOCATION AND ACREAGE DEDICATION PLAT

30-015-	API Number			Pool Code			Pool Name		
Property C	Property Code Property Name STARK 33 FED COM								
	OGRID No. 7377			EO	Operator Name G RESOURCE	Elevar 317			
					Surface Locat	ion			
UL or lot no.	Section	Township	Range	Lot Idn	Feet from the	North/South line	Feet from the	East/West line	County
M	33	25 S	30 E		400	SOUTH	644	WEST	EDDY
			Bott	om Hole L	ocation If Diffe	erent From Surfac	е		
UL or lot no.	Section	Township	Range	Lot Idn	Feet from the	North/South line	Feet from the	East/West line	County
M	9	26 S	30 E		100	SOUTH	110	WEST	EDDY
Dedicated Acres	Joint or	Intill	Consolidated Co	de Order	No.				

No allowable will be assigned to this completion until all interests have been consolidated or a non-standard unit has been approved by the division.



District I
1625 N. French Dr., Hobbs, NM 88240
Phone: (575) 393-6161 Fax: (575) 393-0720

District II 811 S. First St., Artesia, NM 88210 Phone:(575) 748-1283 Fax:(575) 748-9720

District III 1000 Rio Brazos Rd., Aztec, NM 87410 Phone:(505) 334-6178 Fax:(505) 334-6170

1220 S. St Francis Dr., Santa Fe, NM 87505 Phone:(505) 476-3470 Fax:(505) 476-3462

State of New Mexico Energy, Minerals and Natural Resources Oil Conservation Division 1220 S. St Francis Dr. **Santa Fe, NM 87505**

CONDITIONS

Action 155843

CONDITIONS

Operator:	OGRID:
EOG RESOURCES INC	7377
P.O. Box 2267	Action Number:
Midland, TX 79702	155843
	Action Type:
	[UF-NSL] Non-Standard Location (NSL)

CONDITIONS

Cro By	eated	Condition	Condition Date
П	owe	NSL - 8468 is approved. The approved Order can be retrieved at the following OCD website link. https://ocdimage.emnrd.nm.gov/imaging/AEOrderCriteria.aspx	11/9/2022