REVIEWER:

RECEIVED: 03/12/24

APP NO:

pLEL2407331817

ABOVE THIS TABLE FOR OCD DIVISION USE ONLY

NEW MEXICO OIL CONSERVATION DIVISION

- Geological & Engineering Bureau -1220 South St. Francis Drive, Santa Fe, NM 87505



ADMINISTRATIVE APPL	ICATION CHECKLIST
THIS CHECKLIST IS MANDATORY FOR ALL ADMINISTRATIVE REGULATIONS WHICH REQUIRE PROCESSIN	E APPLICATIONS FOR EXCEPTIONS TO DIVISION RULES AND IG AT THE DIVISION LEVEL IN SANTA FE
Applicant: EOG Resources Inc.	OGRID Number: 7377
Well Name: Rattlesnake 28 Fed Com 510H	API: 30-025-52618
Pool: Bradley; Bone Spring	Pool Code: 7280
SUBMIT ACCURATE AND COMPLETE INFORMATION INDICATES	
1) TYPE OF APPLICATION: Check those which apply A. Location – Spacing Unit – Simultaneous Dec NSP (PROJECT AREA)	
B. Check one only for [1] or [11] [1] Commingling – Storage – Measurement DHC CTB PLC PC [11] Injection – Disposal – Pressure Increase WFX PMX SWD IPI	□ols □olm
2) NOTIFICATION REQUIRED TO: Check those which A. Offset operators or lease holders B. Royalty, overriding royalty owners, reven C. Application requires published notice D. Notification and/or concurrent approva E. Notification and/or concurrent approva F. Surface owner G. For all of the above, proof of notification H. No notice required	Application Content Complete Complete
3) CERTIFICATION: I hereby certify that the informat administrative approval is accurate and comple understand that no action will be taken on this a notifications are submitted to the Division.	te to the best of my knowledge. I also
Note: Statement must be completed by an individ	dual with managerial and/or supervisory capacity.
	03/12/2024
Lisa Youngblood	Date
Print or Type Name	
	432-247-6331
	Phone Number
Lisa Goungblood	
	lisa_youngblood@eogresources.com
Signature	e-mail Address



Lisa Youngblood Phone: (432) 247-6331 Email: lisa_youngblood@eogresources.com

March 12, 2024

VIA ONLINE FILING

Dylan Fuge, OCD Director Oil Conservation Division New Mexico Department of Energy, Minerals, and Natural Resources 1220 South St. Francis Drive Santa Fe, New Mexico 87505

Re: Application of EOG Resources, Inc. for administrative approval of an unorthodox well location for its Rattlesnake 28 Fed Com 510H well dedicated to the E2E2 of Section 28 and NENE and Lot 1 of Section 33, Township 26 South, Range 33 East, NMPM, Lea County, New Mexico.

Dear Director Fuge,

EOG Resources, Inc. (OGRID No. 7377) seeks administrative approval of an unorthodox well location for its Rattlesnake 28 Fed Com 510H well (API No. 30-025-52618). The spacing unit dedicated to the well is comprised of the E2E2 of Section 28 and NENE and Lot 1 of Section 33, Township 26 South, Range 33 East, NMPM, Lea County, New Mexico and is within the Bradley; Bone Spring (7280). The horizontal spacing unit for the well is approximately 236.71 acres and does not include proximity tracts.

This well has not yet been drilled. It is proposed to be drilled as follows:

- The <u>surface location</u> is located 1240 feet from the North line, 1172 feet from the East line (Unit A) of Section 28,
- The <u>bottom hole location</u> is located 100 feet from the South line, 1040 feet from the East line (Lot 1) of Section 33,
- The <u>first take point</u> is located 100 feet from the North line, 1040 feet from the East line (Unit A) of Section 28,
- The <u>last take point</u> is located 100 feet from the South line, 1040 feet from the East line (Lot 1) of Section 33,

The acreage is governed by the Division's statewide rules. The proposed completed interval is unorthodox because it will be closer than 330 feet to the western boundary. It encroaches on the spacing units in the W2E2 of Section 28 and NWNE and Lot 2 of Section 33. Approval of the

unorthodox location will allow EOG to use its preferred well spacing plan for horizontal wells, which will prevent waste.

Exhibit A is the pending C-102 sundry that shows a change in the horizontal lateral, spacing unit, and well number change. This plat also shows the location of the proposed well, including the proposed unorthodox, completed interval. The proposed completed interval encroaches on the spacing unit/tracts to the west. The second page of Exhibit A is the approved original C-102 in the APD.

Exhibit B is a plat that shows the Rattlesnake 28 Fed Com 510H well in relation to the adjoining spacing units/tracts to the west.

Exhibit C is a certification from the landman indicating that he has reviewed the tracts affected by this request. Exhibit C includes a list of the affected parties and Exhibit D provides proof that a copy of this application, including exhibits, was mailed to each affected party. This notice advises affected parties that any objection must be filed in writing with the Division within 20 days from the date the Division receives the application.

Exhibit E is a statement from a petroleum engineer providing justification for the requested non-standard location.

Thank you for your attention to this matter.

Very truly yours,

Lisa Goungblood Lisa Youngblood

Regulatory Specialist

DISTRICT I

1625 N. French Dr., Hobbs, NM 88240
Phone: (575) 393-d161 Fax: (575) 393-0720

DISTRICT II

811 S. First St., Artesia, NM 88210
Phone: (575) 748-9720

DISTRICT III

1000 Rio Brazos Rd., Aztec, NM 87410
Phone: (505) 334-6178 Fax: (305) 334-6170

DISTRICT IV

2120 S. St. Francis Dr., Santa Fe, NM 87505
Phone: (505) 476-3460 Fax: (505) 476-3462

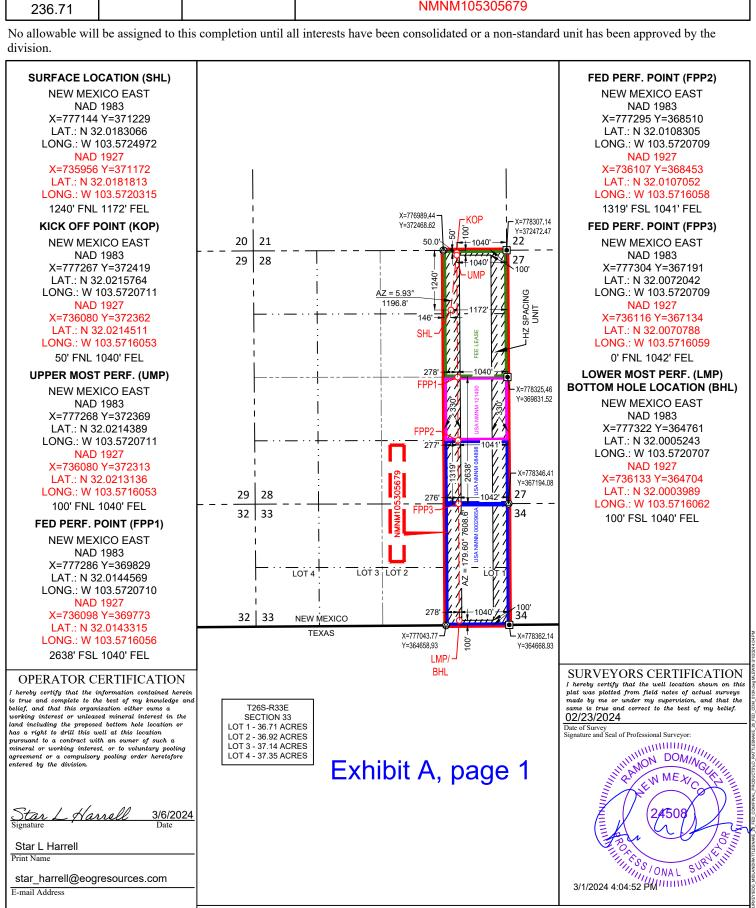
State of New Mexico Energy, Minerals & Natural Resources Department OIL CONSERVATION DIVISION 1220 South St. Francis Dr. Santa Fe, New Mexico 87505

Form C-102 Revised August 1, 2011 Submit one copy to appropriate District Office

☐ AMENDED REPORT

WELL LOCATION AND ACREAGE DEDICATION PLAT

		****	LL LOC	IIIOII	TIVE MEN	GE DEDICATI	ONTEN			
	API Number 25-52618			Pool Code 7280		Br	Pool Name Bradley; Bone Spring			
Property C	ode				Property Name	Well Number				
31531	7		RATTLESNAKE 28 FED COM					51	0H	
OGRID N	No.		Operator Name Eleva					Elevatio		
7377	7			EC	G RESOURCE	SOURCES, INC. 3242'			42'	
Surface Location										
UL or lot no.	Section	Township	Range	Lot Idn	Feet from the	North/South line	Feet from the	East/West line	County	
Α	28	26-S	33-E	-	1240'	NORTH	1172'	EAST LEA		
Bottom Hole Location If Different From Surface										
UL or lot no.	Section	Township	Range	Lot Idn	Feet from the	North/South line	Feet from the	East/West line	County	
1	33	26-S	33-E	-	100'	SOUTH	1040'	EAST	LEA	
Dedicated Acres	Joint or	Infill	Consolidated Co	de Orde	r No.		_			
236.71			NMNM105305679							



1625 N. French Dr., Hobbs, NM 88240 Phone: (575) 393-6161 Fax: (575) 393-0720 District II 811 S. First St., Artesia, NM 88210 Phone: (575) 748-1283 Fax: (575) 748-9720 1000 Rio Brazos Road, Aztec, NM 87410 Phone: (505) 334-6178 Fax: (505) 334-6170 1220 S. St. Francis Dr., Santa Fe, NM 87505 Phone: (505) 476-3460 Fax: (505) 476-3462

State of New Mexico Energy, Minerals & Natural Resources Department **OIL CONSERVATION DIVISION** 1220 South St. Francis Dr. Santa Fe, NM 87505

FORM C-102 Revised August 1, 2011 Submit one copy to appropriate **District Office**

AMENDED REPORT


WELL LOCATION AND ACREAGE DEDICATION PLAT

¹ API Numbe	er ² Pool Code	³ Pool I	Name
30-025-5261	7280	7280 Bradley; Bone Spring	
⁴ Property Code	•	⁵ Property Name	⁶ Well Number
315317	RATT	TLESNAKE 28 FED COM	402H
⁷ OGRID No.		⁸ Operator Name	⁹ Elevation
7377	EC	G RESOURCES, INC.	3242'

¹⁰Surface Location

UL or lot no.	Section	Township	Range	Lot Idn	Feet from the	North/South line	Feet from the	East/West line	County
A	28	26-S	33-E	-	1300'	NORTH	1232'	EAST	LEA
11Bottom Hole Location If Different From Surface									
UL or lot no.	Section	Township	Range	Lot Idn	Feet from the	North/South line	Feet from the	East/West line	County
2	33	26-S	33-E	-	2433'	NORTH	1716'	EAST	LEA
¹² Dedicated Acres 236.04	¹³ Joint or 1	Infill 14Co	nsolidation Co	de ¹⁵ Ord	er No.			•	

No allowable will be assigned to this completion until all interests have been consolidated or a non-standard unit has been approved by the division.



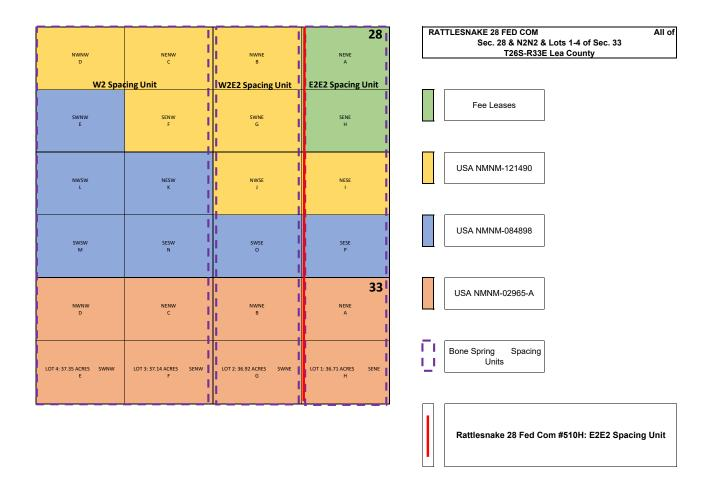


Exhibit B



March 11, 2024

Certification of Ownership

I have reviewed the ownership of the oil and gas leasehold in Sections 28 & 33, T26S-R33E, Lea County, New Mexico, for purposes of the unorthodox location for EOG Resources, Inc.'s Rattlesnake 28 Fed Com #510H Well in the E2E2 of Sections 28 & 33. The affected parties in the W2E2 are:

EOG Resources, Inc. 5509 Champions Drive Midland, Texas 79706

Chief Capital O&G II, LLC 8111 Westchester Drive, Ste 900 Dallas, TX 75225

Pontem Energy Partners I, LP 9001 Airport Freeway, Ste 825 North Richland Hills, TX 76180

Ellipsis Oil & Gas, Inc. 3500 Maple Ave, Ste 1080 Dallas, TX 75219

KMF Land, LLC 1401 Lawrence Street, Ste 1750 Denver, CO 80202

Bureau of Land Management 301 Dinosaur Trail Santa Fe, New Mexico 87508

EOG Resources, Inc.

James Barwis

James Barwis Sr. Landman March 11, 20214

Exhibit C

energy opportunity growth

NSL Application for Rattlesnake 28 Fed Com 214H, 510H, 512H EOG Resources, Inc. EXHIBIT A- Notice List

New Mexico Oil Conservation Division Attn: Mr. Leonard Lowe 1220 South St. Francis Drive Santa Fe, NM 87505 Via NMOCD Online

Ellipsis Oil & Gas Inc. FKA Westlawn Fortuna Inc. 3500 Maple Ave, STE 1080 Dallas, TX 75219 7021 2720 0000 6696 7760

Pontem Energy Partners I LP FKA Covenant Natural Resources 9001 Airport Freeway, STE 825 N Richland Hills, TX 76180-7795 7021 2720 0000 6696 7791 Bureau of Land Management Attn: Jonathon Shepard 620 E. Green Street Carlsbad, NM 88220 7021 2720 0000 6696 7753

KMF Land LLC, DBA Sitio Permian LP 1401 Lawrence St Suite 1750 Denver, CO 80202 7021 2720 0000 6696 7777 EOG Resoures 5509 Champions Dr Midland TX, 79706

Cheif Capital O&G II LLC Attn: Lacy Roberson 8111 Westchester Drive, STE 900 Dallas, TX 75225 7021 2720 0000 6696 7784

Exhibit D



Lisa Youngblood Phone: (432) 247-6331 Email: lisa_youngblood@eogresources.com

March 12, 2024

VIA CERTIFIED MAIL

TO: AFFECTED PARTIES

Re: Application of EOG Resources, Inc. for administrative approval of an unorthodox well location for its Rattlesnake 28 Fed Com 510H well dedicated to the E2E2 of Section 28 and NENE and Lot 1 of Section 33, Township 26 South, Range 33 East, NMPM, Lea County, New Mexico.

Ladies and Gentlemen:

Enclosed is a copy of the above-referenced application which was filed with the New Mexico Oil Conservation Division on this date. Any objection to this application must be filed in writing within twenty days from this date with the applicant and the New Mexico Oil Conservation Division, 1220 South St. Francis Drive, Santa Fe, New Mexico, 87505. If no objection is received within this twenty-day period, this application may be approved administratively by the Division.

If you have any questions about this application, please contact the following:

James Barwis EOG Resources, Inc. (432) 425-1204

James Barwis@eogresources.com

Very truly yours,

Lisa Youngblood Regulatory Specialist

Lisa Goungblood



March 11, 2024

Re: EOG Resources, Inc. NSL Application

Rattlesnake 28 Fed Com #510H

To Whom it may concern:

A non-standard location is necessary to develop the Bone Spring resource in an economic fashion. The non-standard location also reflects the as-drilled location of the well. Based on analog Bone Spring wells along with geologic analysis, EOG believes placing the well at this location maintains optimal spacing to continue development of resources in the formation. Granting the exception will allow for more total production from the section and more efficient development of the asset therefore protecting correlative rights.

Sincerely

EOG Resources, Inc.

Price Hernandez

Senior Reservoir Engineer

Exhibit E

District I
1625 N. French Dr., Hobbs, NM 88240
Phone: (575) 393-6161 Fax: (575) 393-0720

District II 811 S. First St., Artesia, NM 88210 Phone:(575) 748-1283 Fax:(575) 748-9720

District III 1000 Rio Brazos Rd., Aztec, NM 87410 Phone:(505) 334-6178 Fax:(505) 334-6170

1220 S. St Francis Dr., Santa Fe, NM 87505 Phone:(505) 476-3470 Fax:(505) 476-3462

State of New Mexico Energy, Minerals and Natural Resources Oil Conservation Division 1220 S. St Francis Dr. **Santa Fe, NM 87505**

CONDITIONS

Action 322447

CONDITIONS

Operator:	OGRID:
EOG RESOURCES INC	7377
5509 Champions Drive	Action Number:
Midland, TX 79706	322447
	Action Type:
	[UF-NSL] Non-Standard Location (NSL)

CONDITIONS

Created By		Condition Date
llowe	None	3/13/2024