ID NO. 341440

RECEIVED: 05/06/24

REVIEWER:

TYPE:

APP NO:

pLEL2412832066

ABOVE THIS TABLE FOR OCD DIVISION USE ONLY

NEW MEXICO OIL CONSERVATION DIVISION

- Geological & Engineering Bureau – 1220 South St. Francis Drive, Santa Fe, NM 87505



ADMINISTRATIVE APPL	LICATION CHECKLIST
THIS CHECKLIST IS MANDATORY FOR ALL ADMINISTRATIVE REGULATIONS WHICH REQUIRE PROCESSIN	E APPLICATIONS FOR EXCEPTIONS TO DIVISION RULES AND IG AT THE DIVISION LEVEL IN SANTA FE
Applicant: Devon Energy Production Company, L.P. Well Name: Arena Roja 28-33 Fed Com 701H	OGRID Number: 6137 API: 30-025-50857
Pool: Jabalina; Wolfcamp, Southwest	Pool Code: 96776
SUBMIT ACCURATE AND COMPLETE INFORMATION INDICATE	
1) TYPE OF APPLICATION: Check those which apply A. Location – Spacing Unit – Simultaneous Dec INSL NSP(PROJECT AREA) B. Check one only for [I] or [II] [I] Commingling – Storage – Measurement DHC DCTB PLC PC [II] Unjection – Disposal – Pressure Increase	dication NSP(PRORATION UNIT) SD T OLS OLM
[II] Injection – Disposal – Pressure Increase	□ EOR □ PPR FOR OCD ONLY
 NOTIFICATION REQUIRED TO: Check those which A. Offset operators or lease holders B. Royalty, overriding royalty owners, reven C. Application requires published notice D. Notification and/or concurrent approva E. Notification and/or concurrent approva F. Surface owner G. For all of the above, proof of notification H. No notice required 	Application Content Complete Complete
3) CERTIFICATION : I hereby certify that the informat administrative approval is accurate and comple understand that no action will be taken on this a notifications are submitted to the Division.	ete to the best of my knowledge. I also
Note: Statement must be completed by an individ	dual with managerial and/or supervisory capacity.
	May 6, 2024
Paula M. Vance	Date
Print or Type Name	
Palho	505-954-7286 Phone Number
Signature	PMVance@hollandhart.com e-mail Address



Paula M. Vance Associate Phone (505) 954-7286 PMVance@hollandhart.com

May 6 2024

VIA ONLINE FILING

Dylan Fuge, Acting Division Director Oil Conservation Division Energy, Minerals and Natural Resources Department 1220 South Saint Francis Drive Santa Fe, New Mexico 87505

Re: Devon Energy Production Company, L.P.

Request for Administrative Approval of As-Drilled Unorthodox Well Location

Arena Roja 28-33 Fed Com 701H well W/2 W/2 of Section 28, and the NW/4 NW/4 and Lot 4 (W/2 NW/4 equivalent) of Section 33, Township 26 South, Range 35 East, Lea County, New Mexico Jabalina; Wolfcamp, Southwest [96776] API No. 30-025-50857

Dear Mr. Fuge:

Devon Energy Production Company, L.P. ("Devon") (OGRID No. 6137), pursuant to Division Rules 19.15.16.15(C)(6) and 19.15.15.13 NMAC and applicable rules governing acreage and well location requirements for the Jabalina; Wolfcamp, Southwest [96776], seeks administrative approval of an unorthodox well location for its drilled and completed Arena Roja 28-33 Fed Com 701H well (API No. 30-025-50857), in a 233.58-acre, more or less, spacing unit underlying the W/2 W/2 of Section 28, and the NW/4 NW/4 and Lot 4 (W/2 NW/4 equivalent) of Section 33, Township 26 South, Range 35 East, Lea County, New Mexico.

The location for the <u>as-drilled</u> Arena Roja 28-33 Fed Com 701H well is as follows:

- Surface location: 250' FNL and 318' FWL (Unit D) of Section 28
- First take point: 476' FNL and 1,001' FWL (Unit D) of Section 28
- Last take point: 149' FSL and 1,001' FWL (Lot 4) of Section 33
- Bottom location: 82' FSL and 1,058' FWL (Lot 4) of Section 33

Since this acreage is governed by the Division's statewide rules, the completed interval for this well is unorthodox because it is closer than the standard offsets to the eastern boundary of the

T 505.988.4421 F 505.983.6043 110 North Guadalupe, Suite 1, Santa Fe, NM 87501-1849 Mail to: P.O. Box 2208, Santa Fe, NM 87504-2208 www.hollandhart.com

Alaska Colorado Montana Nevada New Mexico Washington, D.C. Wyoming spacing unit; thus, encroaching on Devon's offsetting spacing unit comprising the E/2 W/2 of Section 28, and the NE/4 NW/4 and Lot 3 (E/2 NW/4 equivalent) of Section 33, T26S-R35E.

Devon respectfully requests administrative approval of a non-standard location for the drilled and completed **Arena Roja 28-33 Fed Com 701H** well. The <u>as-drilled</u> completed interval is less than 330 feet from the eastern boundary of the existing 240.00-acre offsetting horizontal well spacing unit. This well is located in the Jabalina; Wolfcamp, Southwest [96776]. In order to optimize spacing and maximize lateral drainage, the **Arena Roja 28-33 Fed Com 701H** was adjusted to be and is less than 330 feet from the eastern boundary of the spacing unit. Devon requests approval of this non-standard location because it is necessary to avoid causing wasted resources and reducing production from current and future well development in the area.

Exhibit A is a Form C-102 showing the **Arena Roja 28-33 Fed Com 701H** well encroaches on the unit to the east in the E/2 W/2 of Section 28, and the NE/4 NW/4 and Lot 3 (E/2 NW/4 equivalent) of Section 33, T26S-R35E.

Exhibit B is a plat for Sections 28 and 33, T26S-R35E, that shows the drilled and completed Arena Roja 28-33 Fed Com 701H well in relation to the adjoining unit to the east. Exhibit B also includes an ownership list for the affected unit to the east, showing that it is operated by Devon, and lists Chevron USA Inc., Northern Oil & Gas Inc., NHPP Permian LLC, and Civitas Resources, Inc. as the other working interest owners in the offsetting unit. In addition, the exhibit identifies that these include Federal leases. Accordingly, the "affected persons" are Chevron USA Inc., Northern Oil & Gas Inc., NHPP Permian LLC, Civitas Resources, Inc., and the Bureau of Land Management ("BLM"). Also, included is a copy of Devon's courtesy notification sent to the other working interest owners stating its intent to file this administrative application.

Exhibit C is a spreadsheet listing all affected persons Devon provided notice and includes tracking information demonstrating that each of the affected persons was sent a copy of this application with all attachments by certified mail advising that any objections must be filed in writing with the Division within 20 days from the date the Division receives the application. The following are the affected persons:

¹ See NMAC §§ 19.15.2.7.A(8) [defining "affected persons" as, "in the absence of an operator, or with respect to an application wherein the operator of the spacing unit or identified tract is the applicant, each working interest owner"] and 19.15.4.12.A(2)(a).

Type	Affected Party	Offsetting Acreage
Operator	Devon Energy Production Company,	
	L.P.	
Working Interest	Chevron USA Inc.	E/2 W/2 of Section 28, and the
Working Interest	Northern Oil & Gas Inc.	NE/4 NW/4 and Lot 3 (E/2 NW/4
Working Interest	NHPP Permian LLC	equivalent) of Section 33
Working Interest	Civitas Resources, Inc.	
Federal	Bureau of Land Management	
Mineral Interest		

Your attention to this matter is appreciated.

Sincerely,

Paula M. Vance

ATTORNEY FOR

DEVON ENERGY PRODUCTION COMPANY, L.P.

As Drilled Plat

DISTRICT I 1625 N. FRENCH DR., HOBBS, NM 88240 Phone: (575) 393-6161 Fax: (575) 393-0720

DISTRICT II 811 S. FIRST ST., ARTESIA, NM 88210 Phone: (575) 748-1283 Fax: (575) 748-9720

DISTRICT III 1000 RIO BRAZOS RD., AZTEC, NM 87410 Phone: (505) 334-6178 Fax: (505) 334-6170

DISTRICT IV 1220 S. ST. FRANCIS DR., SANTA FE, NM 87505 Phone: (505) 476-3460 Fax: (505) 476-3462

State of New Mexico Energy, Minerals & Natural Resources Department CONSERVATION DIVISION

1220 SOUTH ST. FRANCIS DR. Santa Fe, New Mexico 87505



Form C-102 Revised August 1, 2011 Submit one copy to appropriate District Office

X AMENDED REPORT

WELL LOCATION AND ACREAGE DEDICATION PLAT

	WEEE BOOMING!	Heller Beblentien i Emi			
API Number	Pool Code	Pool Name			
30-025-50857	96776	96776 JABALINA;WOLFCAMP,			
Property Code	Prop	erty Name	Well Number		
333600	ARENA ROJA	ARENA ROJA 28-33 FED COM			
OGRID No.	Oper:	ator Name	Elevation		
6137	DEVON ENERGY PROI	DUCTION COMPANY, L.P.	3168.4		


Surface Location

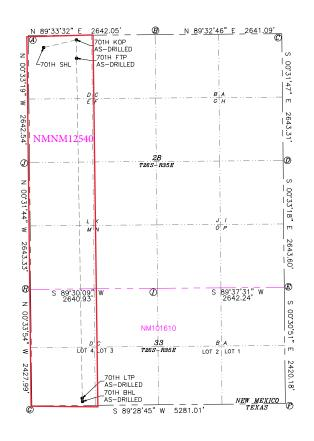
UL or lot No.	Section	Township	Range	Lot Idn	Feet from the	North/South line	Feet from the	East/West line	County
D	28	26-S	35-E		250	NORTH	318	WEST	LEA

Bottom Hole Location If Different From Surface

UL or lot No.	Section	Township	Range	Lot Idn	Feet from the	North/South line	Feet from the	East/West line	County
4	33	26-S	35-E		82	SOUTH	1058	WEST	LEA
Dedicated Acres Joint or Infill Consolidation Code		Code Ore	der No.						
233.58									

NO ALLOWABLE WILL BE ASSIGNED TO THIS COMPLETION UNTIL ALL INTERESTS HAVE BEEN CONSOLIDATED OR A NON-STANDARD UNIT HAS BEEN APPROVED BY THE DIVISION





OPERATOR CERTIFICATION

I hereby certify that the information herein is true and complete to the best of my knowledge and belief, and that this organization either owns a working interest or unleased mineral interest in the land including the proposed bottom hole location or has a right to drill this well at this location pursuant to a contract with an owner of such mineral or working interest, or to a voluntary pooling agreement or a compulsory pooling order heretofore entered by the division.

epelle 11/13/2023 Signature Date

Rebecca Deal, Regulatory Analyst Printed Name

Rebecca.deal@dvn.com

E-mail Address

SURVEYOR CERTIFICATION

I hereby certify that the well location shown on this plat was plotted from field notes of actual surveys made by me or under my supervision, and that the same is true and correct to the best of my belief.

03/2023

Date of Survey Signature & Seal of Professional Surveyor LAMA WEX CO e O TOS/ONAL SUP

10/30/23 Certificate No. 22404 B.L. LAMAN

DRAWN BY: CM


E = N:367617.55 E:841847.69 F = N:365197.46 E:841869.41 G = N:365149.45 E:836588.62 H = N:367577.33 E:836564.67

N:367600.26 E:839205.50 N:370220.54 E:836540.27

Inten	t	As Dril	led >	(
API#	1													
Operator Name: DEVON ENERGY PRODUCTION COMPANY, LP.						Property Name: ARENA ROJA 28-33 FED COM							Well Number 701H	
Kick (Off Point	(KOP)	Pango	Lot	Feet		From N	<i>Ic</i>	Feet		Erom	n E/W	County	
D	28	26-S	Range 35-E	LOT	96		NOR			2		ST	County LEA	
Latitu 32 .	ude .0212	37	•		Longitu 103		7678	3		II.			NAD 83	
First ⁻	Take Poir	nt (FTP)												
D D	Section 28	Township 26-S	Range 35-E	Lot	Feet 476		From N		Feet 1001		From WE	ST	County LEA	
132	.0201	92			Longitu 103		7678	3					NAD 83	
Last ٦	「ake Poin	t (LTP)												
UL	Section 33	Township 26-S	Range 35-E	Lot 4	Feet 149		n N/S UTH	Feet 105		rom I		Count		
132	ude .0007	11			Longitu 103		749	8				NAD 83		
ls this	s this well the defining well for the Horizontal Spacing Unit? N													
s this	s well an	infill well?		Υ										
	ll is yes p ng Unit.	lease provi	ide API if a	availab	ole, Oper	ator	Name a	and w	ell nur	nber	for [Definir	ng well fo	r Horizontal
API #	ł													
Ope	rator Na	me:				Prop	erty N	ame:						Well Number
Dev	on Energ	y Producti	on Compa	any, L.I	Р.	AF	ENA R	OJA 2	8-33 F	ED C	ОМ			801H

KZ 06/29/2018





Owners	Туре	Location	Date Notice Provided
Devon Energy Prod. Co. LP	WI	(W/2) Sec 28 & 33, T26S-R35E	NA
Chevron USA Inc.	WI	(W/2) Sec 28 & 33, T26S-R35E	May 3, 2024
Northern Oil & Gas Inc	WI	(W/2) Sec 28 & 33, T26S-R35E	May 3, 2024
NHPP Permian LLC	WI	(W/2) Sec 28 & 33, T26S-R35E	May 3, 2024
Civitas Resources Inc	WI	(W/2) Sec 28 & 33, T26S-R35E	May 3, 2024

Page 1 of 1



405 228-2896 Phone

333 West Sheridan Avenue

www.devonenergy.com

Oklahoma City, OK 73102

May 3, 2024

VIA EMAIL: scottsabrsula@chevron.com

Chevron U.S.A. Inc. 1400 Smith Street Houston, TX 77002

Re: Notice of Post Drill Non-Standard Location Application(s)

Arena Roja 28-33 Fed Com 701H

Sections 28 & 33, Township 26 South, Range 35 East

Lea County, New Mexico

To Whom It May Concern:

Devon Energy Production Company, L.P. ("Devon") has drilled and completed wells underlying the W/2 of Sections 28 and 33, Township 26 South, Range 35 East, Lea County, New Mexico. This letter is to advise you that during the drilling of the Arena Roja 28-33 Fed Com 701H, drilled in the W/2W/2, the well was drilled at 1,058' FWL and as such requires a Post Drill Non-Standard Location application.

Devon plans to immediately file for a post drill NSL for the Arena Roja 28-33 Fed Com 701H wellbore, which was drilled near or approaching the sections quarter-quarter line as a Wolfcamp horizontal in the W/2 W/2 of Sections 28 and 33, Township 26 South, Range 35 East, Lea County, New Mexico. As a Working Interest owner in both the W/2W/2 and E/2W/2 you are an affected person. Attached hereto this letter please find an as drilled plat depicting the Arena Roja 28-33 Fed Com 701H wellbore.

To expedite approval of the NSL(s), we ask that you contact the undersigned timely with questions and/or concerns at (405) 228-2896 or via email at Daniel.Brunsman@dvn.com.

Regards,

Devon Energy Production Company, L.P.



405 228-2896 Phone

333 West Sheridan Avenue

www.devonenergy.com

Oklahoma City, OK 73102

May 3, 2024

VIA EMAIL: fivers@fortunaresourcesllc.com

Fortuna Resources MGMT, LLC 55 Waugh Dr., Suite 1200 Houston, TX 77007

Re: Notice of Post Drill Non-Standard Location Application(s)

Arena Roja 28-33 Fed Com 701H

Sections 28 & 33, Township 26 South, Range 35 East

Lea County, New Mexico

To Whom It May Concern:

Devon Energy Production Company, L.P. ("Devon") has drilled and completed wells underlying the W/2 of Sections 28 and 33, Township 26 South, Range 35 East, Lea County, New Mexico. This letter is to advise you that during the drilling of the Arena Roja 28-33 Fed Com 701H, drilled in the W/2W/2, the well was drilled at 1,058' FWL and as such requires a Post Drill Non-Standard Location application.

Devon plans to immediately file for a post drill NSL for the Arena Roja 28-33 Fed Com 701H wellbore, which was drilled near or approaching the sections quarter-quarter line as a Wolfcamp horizontal in the W/2 W/2 of Sections 28 and 33, Township 26 South, Range 35 East, Lea County, New Mexico. As a Working Interest owner in both the W/2W/2 and E/2W/2 you are an affected person. Attached hereto this letter please find an as drilled plat depicting the Arena Roja 28-33 Fed Com 701H wellbore.

To expedite approval of the NSL(s), we ask that you contact the undersigned timely with questions and/or concerns at (405) 228-2896 or via email at Daniel.Brunsman@dvn.com.

Regards,

Devon Energy Production Company, L.P.



405 228-2896 Phone

333 West Sheridan Avenue

www.devonenergy.com

Oklahoma City, OK 73102

May 3, 2024

VIA EMAIL: kjackson@northernoil.com

Northern Oil and Gas, Inc. 4350 Baker Road Ste 400 Minnetonka, MN 55343

Re: Notice of Post Drill Non-Standard Location Application(s)

Arena Roja 28-33 Fed Com 701H

Sections 28 & 33, Township 26 South, Range 35 East

Lea County, New Mexico

To Whom It May Concern:

Devon Energy Production Company, L.P. ("Devon") has drilled and completed wells underlying the W/2 of Sections 28 and 33, Township 26 South, Range 35 East, Lea County, New Mexico. This letter is to advise you that during the drilling of the Arena Roja 28-33 Fed Com 701H, drilled in the W/2W/2, the well was drilled at 1,058' FWL and as such requires a Post Drill Non-Standard Location application.

Devon plans to immediately file for a post drill NSL for the Arena Roja 28-33 Fed Com 701H wellbore, which was drilled near or approaching the sections quarter-quarter line as a Wolfcamp horizontal in the W/2 W/2 of Sections 28 and 33, Township 26 South, Range 35 East, Lea County, New Mexico. As a Working Interest owner in both the W/2W/2 and E/2W/2 you are an affected person. Attached hereto this letter please find an as drilled plat depicting the Arena Roja 28-33 Fed Com 701H wellbore.

To expedite approval of the NSL(s), we ask that you contact the undersigned timely with questions and/or concerns at (405) 228-2896 or via email at Daniel.Brunsman@dvn.com.

Regards,

Devon Energy Production Company, L.P.



405 228-2896 Phone

333 West Sheridan Avenue

www.devonenergy.com

Oklahoma City, OK 73102

May 3, 2024

VIA EMAIL: cmatney@civiresources.com

Civitas Resources 555 17th Street, Suite 3700 Denver, Colorado 80202

Re: Notice of Post Drill Non-Standard Location Application(s)

Arena Roja 28-33 Fed Com 701H

Sections 28 & 33, Township 26 South, Range 35 East

Lea County, New Mexico

To Whom It May Concern:

Devon Energy Production Company, L.P. ("Devon") has drilled and completed wells underlying the W/2 of Sections 28 and 33, Township 26 South, Range 35 East, Lea County, New Mexico. This letter is to advise you that during the drilling of the Arena Roja 28-33 Fed Com 701H, drilled in the W/2W/2, the well was drilled at 1,058' FWL and as such requires a Post Drill Non-Standard Location application.

Devon plans to immediately file for a post drill NSL for the Arena Roja 28-33 Fed Com 701H wellbore, which was drilled near or approaching the sections quarter-quarter line as a Wolfcamp horizontal in the W/2 W/2 of Sections 28 and 33, Township 26 South, Range 35 East, Lea County, New Mexico. As a Working Interest owner in both the W/2W/2 and E/2W/2 you are an affected person. Attached hereto this letter please find an as drilled plat depicting the Arena Roja 28-33 Fed Com 701H wellbore.

To expedite approval of the NSL(s), we ask that you contact the undersigned timely with questions and/or concerns at (405) 228-2896 or via email at Daniel.Brunsman@dvn.com.

Regards,

Devon Energy Production Company, L.P.

Northern Oil and Gas, Inc.	4350 Baker Road Ste 400	Minnetonka	MN	55343
Fortuna Resources MGMT, LLC	55 Waugh Dr., Suite 1200	Houston	TX	77007
Civitas Resources	555 17th Street, Suite 3700	Denver	CO	80202
Chevron U.S.A. Inc.	1400 Smith Street	Houston	TX	77002
Chevron U.S.A. Inc.	6301 Deauville Blvd.	Midland	TX	79706
Bureau of Land Management	301 Dinosaur Trail	Santa Fe	NM	87508



Paula M. Vance Associate Phone (505) 954-7286 PMVance@hollandhart.com

May 6, 2024

VIA CERTIFIED MAIL RETURN RECEIPT REQUESTED

TO: ALL AFFECTED PERSONS

Re: Devon Energy Production Company, L.P

Request for Administrative Approval of As-Drilled Unorthodox Well Location

Arena Roja 28-33 Fed Com 701H well W/2 W/2 of Section 28, and the NW/4 NW/4 and Lot 4 (W/2 NW/4 equivalent) of Section 33, Township 26 South, Range 35 East, Lea County, New Mexico Jabalina; Wolfcamp, Southwest [96776] API No. 30-025-50857

Ladies and Gentlemen:

Enclosed is a copy of the above-referenced application which was filed with the New Mexico Oil Conservation Division on this date. Any objection to this application must be filed in writing within twenty days from the date this application is received by the New Mexico Oil Conservation Division, 1220 South St. Francis Drive, Santa Fe, New Mexico, 87505. If no objection is received within this twenty-day period, this application may be approved administratively by the Division.

If you have any questions about this application, please contact the following:

Daniel J. Brunsman
Devon Energy Production Company, L.P.
(405) 228-2896
Daniel.Brunsman@dvn.com

Sincerely,

Paula M. Vance ATTORNEY FOR

DEVON ENERGY PRODUCTION COMPANY, L.P

Received by OCD: 5/6/2024 5:31:37 PM

Devon - Arena Roja 28-33 Fed Com 701H - NSL Postal Delivery Report

9214 8901 9403 8360 5748 85	Northern Oil and Gas Inc 4350 Baker Road Ste 400 Minnetonka MN 55343	Pending
9214 8901 9403 8360 5748 92	Fortuna Resources MGMT LLC 55 Waugh Dr Suite 1200 Houston TX 77007	Pending
9214 8901 9403 8360 5749 08	Civitas Resources 555 17th Street Suite 3700 Denver CO 80202	Pending
9214 8901 9403 8360 5749 15	Chevron U S A Inc 1400 Smith Street Houston TX 77002	Pending
9214 8901 9403 8360 5749 22	Chevron U S A Inc 6301 Deauville Blvd Midland TX 79706	Pending
9214 8901 9403 8360 5749 39	Bureau of Land Management 301 Dinosaur Trail Santa Fe NM 87508	Pending

District I
1625 N. French Dr., Hobbs, NM 88240
Phone: (575) 393-6161 Fax: (575) 393-0720

District II 811 S. First St., Artesia, NM 88210 Phone: (575) 748-1283 Fax: (575) 748-9720

District III 1000 Rio Brazos Rd., Aztec, NM 87410 Phone:(505) 334-6178 Fax:(505) 334-6170

1220 S. St Francis Dr., Santa Fe, NM 87505 Phone:(505) 476-3470 Fax:(505) 476-3462

State of New Mexico Energy, Minerals and Natural Resources Oil Conservation Division 1220 S. St Francis Dr. **Santa Fe, NM 87505**

CONDITIONS

Action 341440

CONDITIONS

Operator:	OGRID:
DEVON ENERGY PRODUCTION COMPANY, LP	6137
333 West Sheridan Ave.	Action Number:
Oklahoma City, OK 73102	341440
	Action Type:
	[UF-NSL] Non-Standard Location (NSL)

CONDITIONS

Created By	Condition	Condition Date
llowe	None	5/7/2024