NSL - 8792

RECEIVED: 08/05/24

REVIEWER:

TYPE:

APP NO:

pLEL2421859583

ABOVE THIS TABLE FOR OCD DIVISION USE ONLY

NEW MEXICO OIL CONSERVATION DIVISION

- Geological & Engineering Bureau – 1220 South St. Francis Drive, Santa Fe, NM 87505



ADMINISTRATIVE APPLIC	CATION CHECKLIST
THIS CHECKLIST IS MANDATORY FOR ALL ADMINISTRATIVE A REGULATIONS WHICH REQUIRE PROCESSING	
Applicant: Devon Energy Production Company, L.P. Well Name: Chincoteague 8-32 Fed State Com 713H	OGRID Number: 6137 API: 30-025-52974
Pool: Paduca; Bone Spring	Pool Code: 96641
SUBMIT ACCURATE AND COMPLETE INFORMATION R INDICATED	
B. Check one only for [1] or [1] [1] Commingling – Storage – Measurement DHC CTB PLC PC	Cation ☐ NSP(PRORATION UNIT) ☐ OLS ☐ OLS ☐ OLM
[] Injection - Disposal - Pressure Increase - ☐ WFX ☐ PMX ☐ SWD ☐ IPI	EOR PPR FOR OCD ONLY
 2) NOTIFICATION REQUIRED TO: Check those which a A. Offset operators or lease holders B. Royalty, overriding royalty owners, revenunce. Application requires published notice D. Notification and/or concurrent approval In the source owner of the source owner. G. Surface owner of the above, proof of notification of the source of the source	by SLO by BLM Notice Complete Application Content Complete
3) CERTIFICATION: I hereby certify that the informatic administrative approval is accurate and complete understand that no action will be taken on this ap notifications are submitted to the Division.	e to the best of my knowledge. I also
Note: Statement must be completed by an individu	al with managerial and/or supervisory capacity.
	August 5, 2024
Paula M. Vance	Date
Print or Type Name	EDE 054 7397
Palthon	Phone Number
Signature	PMVance@hollandhart.com e-mail Address



Paula M. Vance Associate Phone (505) 954-7286 PMVance@hollandhart.com

August 5, 2024

VIA ONLINE FILING

Gerasimos Razatos, Acting Division Director Oil Conservation Division Energy, Minerals and Natural Resources Department 1220 South Saint Francis Drive Santa Fe, New Mexico 87505

Re: Devon Energy Production Company, L.P.

Request for Administrative Approval of Unorthodox Well Location

Chincoteague 8-32 Fed State Com 713H well E/2 of Section 32, Township 24 South, Range 32 East; Lots 1-2, the S/2 NE/4, and the SE/4 (E/2 equivalent) of irregular Section 5, and the NE/4 of Section 8, Township 25 South, Range 32 East, Lea County, New Mexico WC-025 G-08 S253216D; Upper Wolfcamp [98270] API No. 30-025-52974

Dear Mr. Razatos:

Devon Energy Production Company, L.P. ("Devon") (OGRID No. 6137), pursuant to Division Rules 19.15.16.15(C)(6) and 19.15.15.13 NMAC and applicable rules governing acreage and well location requirements for the WC-025 G-08 S253216D; Upper Wolfcamp [98270], seeks administrative approval of an unorthodox well location for its **Chincoteague 8-32 Fed State Com 713H** well (API No. 30-025-52974), in an 800.83-acre, more or less, spacing unit underlying the E/2 of Section 32, Township 24 South, Range 32 East; Lots 1-2, the S/2 NE/4, and the SE/4 (E/2 equivalent) of irregular Section 5, and the NE/4 of Section 8, Township 25 South, Range 32 East, Lea County, New Mexico.

The Chincoteague 8-32 Fed State Com 713H oil well is an infill well. The Chincoteague 8-32 Fed State Com 737H well is the defining well, creating the enlarged spacing unit.

The proposed well location for the Chincoteague 8-32 Fed State Com 713H is as follows:

- Surface location: 2,464' FNL and 2,410' FEL (Unit G) of Section 8
- First take point: 2,544' FNL and 2,450' FEL (Unit G) of Section 8

T 505.988.4421 F 505.983.6043 110 North Guadalupe, Suite 1, Santa Fe, NM 87501-1849 Mail to: P.O. Box 2208, Santa Fe, NM 87504-2208 www.hollandhart.com

Alaska Colorado Idaho Montana Nevada New Mexico

Washington, D.C. Wyoming

- Last take point: 100' FNL and 2,450' FEL (Unit B) of Section 32
- Bottom location: 20' FNL and 2,450' FEL (Unit B) of Section 32

Since this acreage is governed by the Division's statewide rules, the completed interval for this well is unorthodox because it is closer than the standard offsets to the western boundary of the spacing unit; thus, encroaching on Devon's offsetting spacing unit comprising the W/2 of Section 32, T24S-R32E; Lots 3-4, the S/2 NW/4, and the SW/4 (W/2 equivalent) of irregular Section 5, and the W/2 of Section 8, T25S-R32E. As explained in the engineering statement included as **Exhibit A**, approval of the unorthodox, completed lateral will allow Devon to use its preferred well spacing, which is necessary to maximize recover and prevent waste.

Exhibit B is a Form C-102 showing the Chincoteague 8-32 Fed State Com 713H well encroaches on the unit to the west in the W/2 of Section 32, T24S-R32E; Lots 3-4, the S/2 NW/4, and the SW/4 (W/2 equivalent) of irregular Section 5, and the W/2 of Section 8, T25S-R32E. Additionally, included is a Form C-102 for the Chincoteague 8-32 Fed State Com 737H well, showing it is the defining well for the enlarged spacing unit.

Exhibit C is a plat for Section 32, T24S-R32E, and irregular Section 5 and Section 8, T25S-R32E, that shows the Chincoteague 8-32 Fed State Com 713H well in relation to the adjoining unit to the west. Exhibit C also includes an ownership list for the affected unit to the west, showing that it is owned and operated by Devon. In addition, the exhibit identifies that these include State and Federal leases. Accordingly, the "affected persons" are New Mexico State Land Office ("NMSLO") and the Bureau of Land Management ("BLM").

Exhibit D is a spreadsheet listing all affected persons Devon provided notice and includes tracking information demonstrating that each of the affected persons was sent a copy of this application with all attachments by certified mail advising that any objections must be filed in writing with the Division within 20 days from the date the Division receives the application. The following are the affected persons:

Type	Affected Party	Offsetting Acreage
State Mineral Interest	New Mexico State Land Office	W/2 of Section 32, T24S-R32E; Lots 3-4, the S/2 NW/4, and the SW/4 (W/2 equivalent) of
Federal Mineral Interest	Bureau of Land Management	irregular Section 5, and the W/2 of Section 8, T25S-R32E

¹ See NMAC §§ 19.15.2.7.A(8) [defining "affected persons" as, "in the absence of an operator, or with respect to an application wherein the operator of the spacing unit or identified tract is the applicant, each working interest owner"] and 19.15.4.12.A(2)(a).

Your attention to this matter is appreciated.

Sincerely,

Paula M. Vance

Pakhir

ATTORNEY FOR

DEVON ENERGY PRODUCTION COMPANY, L.P.



Devon Energy Production Company, L.P. 333 West Sheridan Avenue Oklahoma City, OK 73102-5015

July 1, 2024

Mr. Leonard Lowe New Mexico Oil Conservation Division 1220 South Francis Drive Santa Fe, New Mexico 87505

RE: Application for Nonstandard Location

Engineering Statement

Devon Energy Production Company, L.P. Chincoteague 8-32 Fed State Com 713H

E/2 of Section 32-24S-32E and E/2 of Section 5 & NW/4 Section 8-25S-32E

Lea County, New Mexico

Dear Mr. Lowe:

Devon Energy Production Company, L.P. respectfully requests administrative approval of a non-standard location ("NSL") for the Chincoteague 8-32 Fed State Com 713H well (the "Chincoteague well") referenced above. The Chincoteague well is in the WC-025 G-08 S253216D; Upper Wolfcamp (Pool Code 98270). It is Devon's responsibility as a prudent operator to minimize reserves left in the ground. Therefore, in order to maximize ultimate recovery of reserves and prevent waste of natural resources, it is necessary for Devon to space the wells such that the Chincoteague well is less than 330 feet from the western boundary of the spacing unit.

Sincerely,

John Dwyer

Reservoir Engineer

EXHIBIT **A** <u>District 1</u>
1625 N. French Dr., Hobbs, NM 88240
Phone: (575) 393-6161 Fax: (575) 393-0720
<u>District II</u>
811 S. First St., Artesia, NM 88210

Phone: (575) 748-1283 Fax: (575) 748-9720

<u>District III</u> 1000 Rio Brazos Road, Aztec, NM 87410 Phone: (505) 334-6178 Fax: (505) 334-6170 District IV

1220 S. St. Francis Dr., Santa Fe, NM 87505 Phone: (505) 476-3460 Fax: (505) 476-3462 State of New Mexico

Energy, Minerals & Natural Resources Department OIL CONSERVATION DIVISION 1220 South St. Francis Dr.

Santa Fe, NM 87505

Form C-102
Revised August 1, 2011
Submit one copy to appropriate
District Office

☐ AMENDED REPORT

WELL LOCATION AND ACREAGE DEDICATION PLAT

¹ API Number		² Pool Code ³ Pool Name				
30-025-52974		98270	WC-025 G-08 S253216D; UPPI	ER WOLFCAMP		
⁴ Property Code		⁵ P1	operty Name	⁶ Well Number		
		CHINCOTEAGUE 8-32 FED STATE COM				
⁷ OGRID No.		8 Operator Name				
6137		DEVON ENERGY PRODUCTION COMPANY, L.P.				

¹⁰ Surface Location

UL or lot no.	Section	Township	Range	Lot Idn	Feet from the	North/South line	Feet from the	East/West line	County	
\mathbf{G}	8	25 S	32 E		2464	NORTH	2410	EAST	LEA	
¹¹ Bottom Hole Location If Different From Surface										
UL or lot no.	Section	Township	Range	Lot Idn	Feet from the	North/South line	Feet from the	East/West line	County	
В	32	24 S	32 E		20	NORTH	2450	EAST	LEA	

12 Dedicated Acres 13 Joint or Infill 14 Consolidation Code 15 Order No.

800.83

No allowable will be assigned to this completion until all interests have been consolidated or a non-standard unit has been approved by the division.




EXHIBIT **B** <u>District I</u> 1625 N. French Dr., Hobbs, NM 88240 Phone: (575) 393-6161 Fax: (575) 393-0720

District III

Phone: (575) 393-6161 Fax: (575) 393-0720 <u>District II</u> 811 S. First St., Artesia, NM 88210 Phone: (575) 748-1283 Fax: (575) 748-9720

1000 Rio Brazos Road, Aztec, NM 87410 Phone: (505) 334-6178 Fax: (505) 334-6170 District IV

1220 S. St. Francis Dr., Santa Fe, NM 87505 Phone: (505) 476-3460 Fax: (505) 476-3462 State of New Mexico

Energy, Minerals & Natural Resources Department OIL CONSERVATION DIVISION 1220 South St. Francis Dr.

220 South St. Francis Dr Santa Fe, NM 87505 Form C-102 Revised August 1, 2011 Submit one copy to appropriate District Office

☐ AMENDED REPORT

WELL LOCATION AND ACREAGE DEDICATION PLAT

¹ API Number		² Pool Code ³ Pool Name		
30-025-53005		98270 WC-025 G-08 S253216D;UPPER V		WOLFCAMP
⁴ Property Code		⁵ Pr	⁶ Well Number	
326213		CHINCOTEAGUE 8-32 FED STATE COM		737H
⁷ OGRID No.		8 Operator Name		⁹ Elevation
6137		DEVON ENERGY PRO	ODUCTION COMPANY, L.P.	3438.0


¹⁰ Surface Location

UL or lot no.	Section	Township	Range	Lot Idn	Feet from the	North/South line	Feet from the	East/West line	County
J	8	25 S	32 E		2512	SOUTH	2130	EAST	LEA

¹¹ Bottom Hole Location If Different From Surface

UL or lot no.	Section 32	Township 24 S	Range 32 E	Lot Idn	Feet from the 20	North/South line NORTH	Feet from the 1235	East/West line EAST	County LEA
12 Dedicated Acre	s 13 Joint	or Infill 14	Consolidation	n Code			15 Order No.		
800.83									

No allowable will be assigned to this completion until all interests have been consolidated or a non-standard unit has been approved by the division.



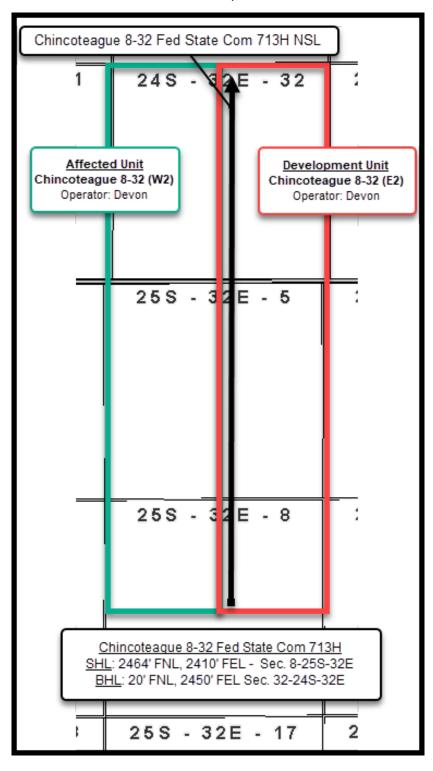
Offset Ownership Plat

Non-Standard Location Application

Chincoteague 8-32 Fed State Com 713H

E/2 Section 32 - 24S - 32E and E/2 Section 5, NE/4 Section 8 – 25S – 32E

Lea County, NM



EXHIBIT

C

Bureau of Land Management	301 Dinosaur Trail	Santa Fe	NM	87508
Bureau of Land Management	620 E Greene St.	Carlsbad	NM	88220
New Mexico State Land Office	310 Old Santa Fe Trail	Santa Fe	NM	87501

EXHIBIT **D**



Paula M. Vance Associate Phone (505) 954-7286 PMVance@hollandhart.com

August 2, 2024

<u>VIA CERTIFIED MAIL</u> RETURN RECEIPT REQUESTED

TO: ALL AFFECTED PERSONS

Re: Devon Energy Production Company, L.P

Request for Administrative Approval of Unorthodox Well Location

Chincoteague 8-32 Fed State Com 713H well E/2 of Section 32, Township 24 South, Range 32 East; Lots 1-2, the S/2 NE/4, and the SE/4 (E/2 equivalent) of irregular Section 5, and the NE/4 of Section 8, Township 25 South, Range 32 East, Lea County, New Mexico WC-025 G-08 S253216D; Upper Wolfcamp [98270] API No. 30-025-52974

Ladies and Gentlemen:

Enclosed is a copy of the above-referenced application which was filed with the New Mexico Oil Conservation Division on this date. Any objection to this application must be filed in writing within twenty days from the date this application is received by the New Mexico Oil Conservation Division, 1220 South St. Francis Drive, Santa Fe, New Mexico, 87505. If no objection is received within this twenty-day period, this application may be approved administratively by the Division.

If you have any questions about this application, please contact the following:

Ryan Cloer Devon Energy Production Company, L.P. (405) 228-2448 Ryan.Cloer@dvn.com

Sincerely,

Paula M. Vance **ATTORNEY FOR**

DEVON ENERGY PRODUCTION COMPANY, L.P

Devon -Chincoteague 8-32 Fed State Com 713H - NSL Postal Delivery Report

9214 8901 9403 8372 7819 36 (Bureau of Land Management 301 Dinosaur Trail Santa Fe NM 87508	In-Transit
9214 8901 9403 8372 7819 43 (Bureau of Land Management 620 E Greene St Carlsbad NM 88220	In-Transit
9214 8901 9403 8372 7819 50 (New Mexico State Land Office 310 Old Santa Fe Trail Santa Fe NM 87501	In-Transit

District III

District I
1625 N. French Dr., Hobbs, NM 88240
Phone: (575) 393-6161 Fax: (575) 393-0720

District II 811 S. First St., Artesia, NM 88210 Phone: (575) 748-1283 Fax: (575) 748-9720

1000 Rio Brazos Rd., Aztec, NM 87410 Phone:(505) 334-6178 Fax:(505) 334-6170

1220 S. St Francis Dr., Santa Fe, NM 87505 Phone:(505) 476-3470 Fax:(505) 476-3462

State of New Mexico Energy, Minerals and Natural Resources Oil Conservation Division 1220 S. St Francis Dr. **Santa Fe, NM 87505**

CONDITIONS

Action 370530

CONDITIONS

Operator:	OGRID:
DEVON ENERGY PRODUCTION COMPANY, LP	6137
333 West Sheridan Ave.	Action Number:
Oklahoma City, OK 73102	370530
	Action Type:
	[UF-NSL] Non-Standard Location (NSL)

CONDITIONS

Created By	Condition	Condition Date
llowe	None	8/5/2024