Received by QCD; 2/26/2025 12:48:24 PM State of New Mexico Phone: (505) 476-3441 Fax: (55) 476-3462 Revised July 18, 201 Energy, Minerals and Natural Resources General Information WELL API NO. Phone: (505) 629-6116 30-025-51693 OIL CONSERVATION DIVISION Online Phone Directory Visit: 5. Indicate Type of Lease https://www.emnrd.nm.gov/ocd/contact-us/ 1220 South St. Francis Dr. STATE FEE Santa Fe, NM 87505 6. State Oil & Gas Lease No. Multiple SUNDRY NOTICES AND REPORTS ON WELLS 7. Lease Name or Unit Agreement Name (DO NOT USE THIS FORM FOR PROPOSALS TO DRILL OR TO DEEPEN OR PLUG BACK TO A DIFFERENT RESERVOIR. USE "APPLICATION FOR PERMIT" (FORM C-101) FOR SUCH SD 18 19 FEDERAL COM 21H PROPOSALS.) 8. Well Number 1. Type of Well: Oil Well Gas Well Other SD 18 19 FEDERAL COM 21H 2. Name of Operator 9. OGRID Number 4323 Chevron USA, Inc. 3. Address of Operator 10. Pool name or Wildcat 6301 Deauville Blvd. Midland, TX 79706 WC-025 G-06 S263319P; Bone Spring (97955) 4. Well Location Unit Letter: C: 455 feet from the North line and 1486 feet from the West line Section: 18 Township 26 Range 33 East, NMPM Lea County, NM 11. Elevation (Show whether DR, RKB, RT, GR, etc.) 3222' 12. Check Appropriate Box to Indicate Nature of Notice, Report or Other Data NOTICE OF INTENTION TO: SUBSEQUENT REPORT OF: PERFORM REMEDIAL WORK □ PLUG AND ABANDON REMEDIAL WORK ALTERING CASING □ TEMPORARILY ABANDON **CHANGE PLANS** COMMENCE DRILLING OPNS. P AND A PULL OR ALTER CASING \Box MULTIPLE COMPL CASING/CEMENT JOB DOWNHOLE COMMINGLE **CLOSED-LOOP SYSTEM** OTHER: Add wells to existing Commingling Order PLC-551-A OTHER: \boxtimes 13. Describe proposed or completed operations. (Clearly state all pertinent details, and give pertinent dates, including estimated date of starting any proposed work). SEE RULE 19.15.7.14 NMAC. For Multiple Completions: Attach wellbore diagram of proposed completion or recompletion. Chevron USA, Inc. respectfully requests to add new wells to the existing Surface Commingling Order No. PLC-551-A to include the below named wells. The allocation methodology for the wells being amended into this Surface Commingling Order will follow the same well test allocation methodology originally noted in Order No. PLC-551-A. These wells fall into the same leases and pools as approved in the order. The new wells will be commingled at the Salado Draw Section 18 Satellite (located in the NENW corner of Section 18 T26S, R33E) and Section 19 Central Tank Battery (located in the NWNW corner of Section 19 T26S, R33E). Well Name ULSTR API Footages SD 18 19 FEDERAL COM 21H 30-025-51693 UL: C, Sec 18, T26S-33E 455' FNL, 1486' FWL SD 18 19 FEDERAL COM 22H 30-025-51694 UL: C, Sec 18, T26S-33E 455' FNL, 1511' FWL **SD 18 19 FEDERAL 23H** 30-025-51685 UL: A, Sec 18, T26S-33E 455' FNL, 620' FEL 455' FNL, 570' FEL SD 18 19 FEDERAL 25H 30-025-51687 UL: A, Sec 18, T26S-33E Spud Date: 10/14/2024 Rig Release Date: I hereby certify that the information above is true and complete to the best of my knowledge and belief. SIGNATURE Cindy Herrera-Murillo TITLE Sr HSE Regulatory affairs Coordinator DATE <u>02/25/2025</u>

Type or print name Cindy Herrera-Murillo E-mail address: eeof@chevron.com PHONE: 575-263-0431

PHONE: 575-263-0431

E-mail address: PHONE: 575-263-0431

E-mail address: PHONE: 575-263-0431

District I

District IV

1625 N. French Dr., Hobbs, NM 88240 Phone: (575) 393-6161 Fax: (575) 393-0720 District II 811 S. First St., Artesia, NM 88210

Phone: (575) 748-1283 Fax: (575) 748-9720 <u>District IIII</u> 1000 Rio Brazos Road, Aztec, NM 87410 Phone: (505) 334-6178 Fax: (505) 334-6170

1220 S. St. Francis Dr., Santa Fe, NM 87505 Phone: (505) 476-3460 Fax: (505) 476-3462 State of New Mexico

Energy, Minerals & Natural Resources Department OIL CONSERVATION DIVISION 1220 South St. Francis Dr. Form C-102 Revised August 1, 2011 Submit one copy to appropriate District Office

☐ AMENDED REPORT

WELL LOCATION AND ACREAGE DEDICATION PLAT

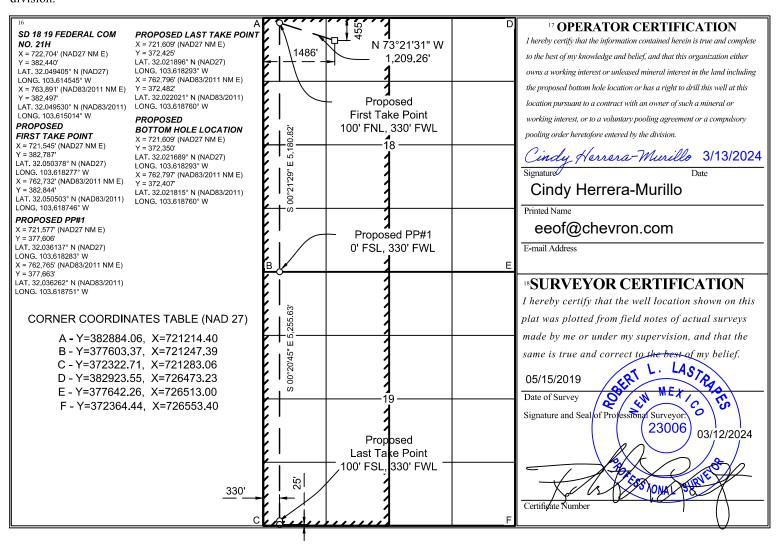
Santa Fe. NM 87505

¹ API Number		² Pool Code	³ Pool Name		
30-025-51693		97955	WC-025 G-06 S263319P; BONE S	SPRING	
⁴ Property Code	⁵ Property Name			6 Well Number	
332808	SD 18 19 FEDERAL COM			21H	
⁷ OGRID No.	⁸ Operator Name			⁹ Elevation	
4323		3222'			

¹⁰ Surface Location

	Surface Location									
UL or lot no.	Section	Township	Range	Lot Idn	Feet from the	North/South line	Feet from the	East/West line	County	
С	18	26 SOUTH	33 EAST, N.M.P.M.		455'	NORTH	1486'	WEST	LEA	
	Bottom Hole Location If Different From Surface									
UL or lot no.	Section	Township	Range	Lot Idn	Feet from the	North/South line	Feet from the	East/West line	County	
M	19	26 SOUTH	33 EAST, N.M.P.M.		25'	SOUTH	330'	WEST	LEA	
12 Dedicated A	12 Dedicated Acres 13 Joint or Infill 14 Consolidation Code 15 Order No.									
640				Ι	DEFINING WE	ELL IS SD 18 19	FEDERAL CO)M 422H (30-025-5	0086	

No allowable will be assigned to this completion until all interests have been consolidated or a non-standard unit has been approved by the division.



District I

1625 N. French Dr., Hobbs, NM 88240 Phone: (575) 393-6161 Fax: (575) 393-0720 District II

811 S. First St., Artesia, NM 88210 Phone: (575) 748-1283 Fax: (575) 748-9720 <u>District IIII</u> 1000 Rio Brazos Road, Aztec, NM 87410

Phone: (505) 334-6178 Fax: (505) 334-6170 <u>District IV</u> 1220 S. St. Francis Dr., Santa Fe, NM 87505 Phone: (505) 476-3460 Fax: (505) 476-3462 State of New Mexico
Energy, Minerals & Natural Resources Department
OIL CONSERVATION DIVISION

1220 South St. Francis Dr. Santa Fe. NM 87505

Form C-102 Revised August 1, 2011 Submit one copy to appropriate District Office

☐ AMENDED REPORT

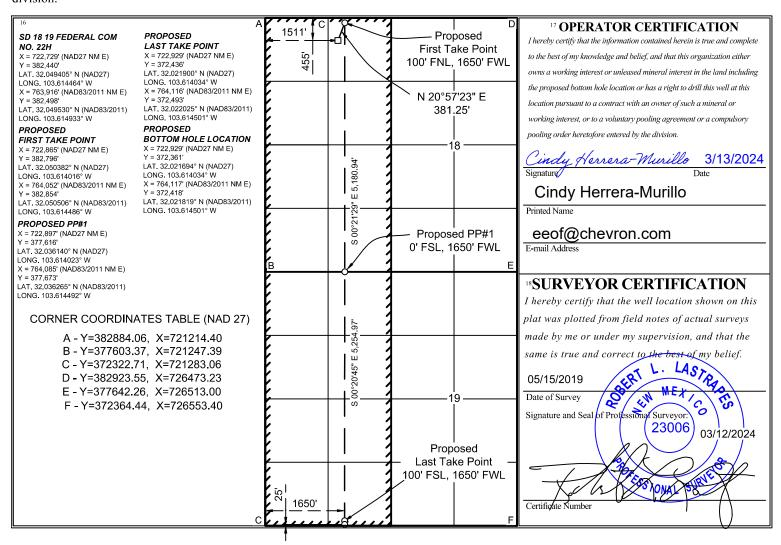
WELL LOCATION AND ACREAGE DEDICATION PLAT

¹ API Number		² Pool Code	³ Pool Name		
30-025-51694		97955 WC-025 G-06 S263319P; BONE S		SPRING	
⁴ Property Code	⁵ Property Name			6 Well Number	
332808		SD 18 19	FEDERAL COM	22H	
⁷ OGRID No.	⁸ Operator Name			9 Elevation	
4323		3222'			

¹⁰ Surface Location

	Surface Location									
UL or lot no.	Section	Township	Range	Lot Idn	Feet from the	North/South line	Feet from the	East/West line	County	
С	18	26 SOUTH	33 EAST, N.M.P.M.		455'	NORTH	1511'	WEST	LEA	
	Bottom Hole Location If Different From Surface									
UL or lot no.	Section	Township	Range	Lot Idn	Feet from the	North/South line	Feet from the	East/West line	County	
N	19	26 SOUTH	33 EAST, N.M.P.M.		25'	SOUTH	1650'	WEST	LEA	
¹² Dedicated A	12 Dedicated Acres 13 Joint or Infill 14 Consolidation Code 15 Order No.									
640			Γ	EFINING WE	LL IS SD 18 19	FEDERAL CO	M 422H (30-025-50	0086)		

No allowable will be assigned to this completion until all interests have been consolidated or a non-standard unit has been approved by the division.



District I 1625 N. French Dr., Hobbs, NM 88240 Phone: (575) 393-6161 Fax: (575) 393-0720 District II 811 S. First St., Artesia, NM 88210 Phone: (575) 748-1283 Fax: (575) 748-9720

<u>District III</u> 1000 Rio Brazos Road, Aztec, NM 87410 Phone: (505) 334-6178 Fax: (505) 334-6170 <u>District IV</u>

1220 S. St. Francis Dr., Santa Fe, NM 87505 Phone: (505) 476-3460 Fax: (505) 476-3462

State of New Mexico Energy, Minerals & Natural Resources Department OIL CONSERVATION DIVISION 1220 South St. Francis Dr. Santa Fe. NM 87505

Form C-102 Revised August 1, 2011 Submit one copy to appropriate District Office

■ AMENDED REPORT

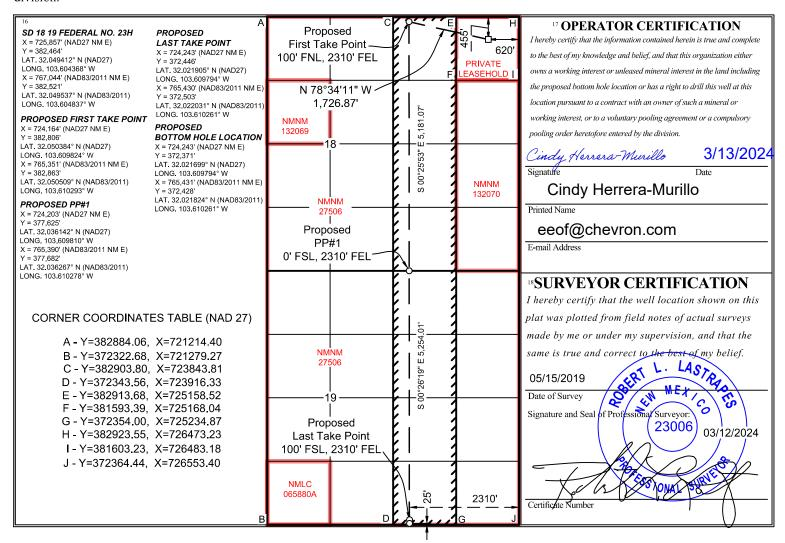
WELL LOCATION AND ACREAGE DEDICATION PLAT

¹ API Number		² Pool Code ³ Pool Name				
30-025-51685		97955	WC-025 G-06 S263319P; BONE S	5 G-06 S263319P; BONE SPRING		
⁴ Property Code		⁵ Pr	operty Name	6 Well Number		
332808		23H				
⁷ OGRID No.		⁸ Operator Name				
4323		3231'				
10 Surface Location						

¹⁰ Surface Location

	Surface Location									
UL or lot no.	Section	Township	Range	Lot Idn	Feet from the	North/South line	Feet from the	East/West line	County	
A	18	26 SOUTH	33 EAST, N.M.P.M		455'	NORTH	620'	EAST	LEA	
	¹¹ Bottom Hole Location If Different From Surface									
UL or lot no.	Section	Township	Range	Lot Idn	Feet from the	North/South line	Feet from the	East/West line	County	
О	19	26 SOUTH	33 EAST, N.M.P.M	•	25'	SOUTH	2310'	EAST	LEA	
12 Dedicated Acres 13 Joint or Infill 14 Consolidation Code 15 Order No.										
320 INFILL			I	DEFINING WE	ELL IS SD PAD	18 19 FEDERA	AL 424H (30-025-50	0088)		

No allowable will be assigned to this completion until all interests have been consolidated or a non-standard unit has been approved by the division.



INFILL

District I 1625 N. French Dr., Hobbs, NM 88240 Phone: (575) 393-6161 Fax: (575) 393-0720 District II 811 S. First St., Artesia, NM 88210

Phone: (575) 748-1283 Fax: (575) 748-9720 District III 1000 Rio Brazos Road, Aztec, NM 87410 Phone: (505) 334-6178 Fax: (505) 334-6170

1220 S. St. Francis Dr., Santa Fe, NM 87505 Phone: (505) 476-3460 Fax: (505) 476-3462

District IV

State of New Mexico Energy, Minerals & Natural Resources Department OIL CONSERVATION DIVISION 1220 South St. Francis Dr. Santa Fe. NM 87505

Form C-102 Revised August 1, 2011 Submit one copy to appropriate District Office

■ AMENDED REPORT

WELL LOCATION AND ACREAGE DEDICATION PLAT

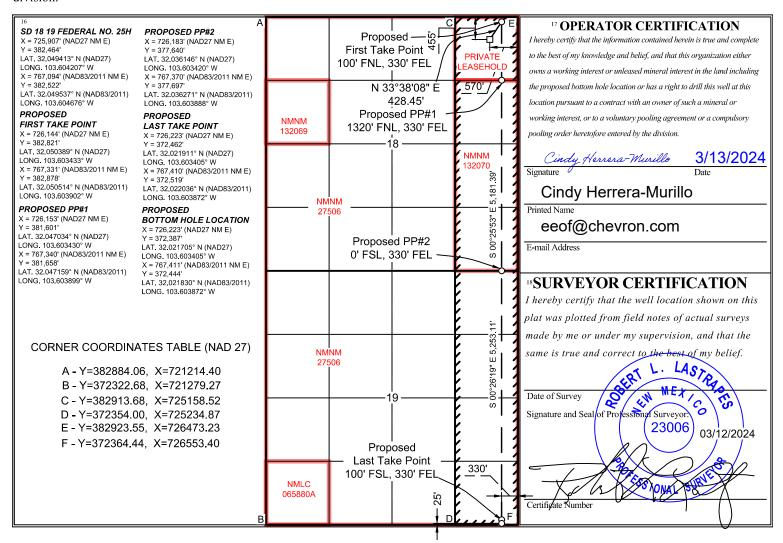
¹ API Number		² Pool Code	³ Pool Name		
30-025-51687		97955	WC-025 G-06 S263319P; BONE SPRING		
⁴ Property Code		⁵ Property Name			
332808		SD 18 19	FEDERAL COM	25H	
⁷ OGRID No.		⁸ O _I	9 Elevation		
4323		3231'			

10 Curfosa I saction

Surface Location									
UL or lot no.	Section	Township	Range	Lot Idn	Feet from the	North/South line	Feet from the	East/West line	County
A	18	26 SOUTH	33 EAST, N.M.P.M.		455'	NORTH	570'	EAST	LEA
¹¹ Bottom Hole Location If Different From Surface									
UL or lot no.	Section	Township	Range	Lot Idn	Feet from the	North/South line	Feet from the	East/West line	County
P	19	26 SOUTH	33 EAST, N.M.P.M.		25'	SOUTH	330'	EAST	LEA
12 Dedicated Acres 13 Joint or Infill 14 Conso		¹⁴ Consolidation Code ¹⁵	Order No.						
320		INFILL		Г	NEEDING WE	1 1 10 CD 10 10	EEDED AL CO	M 426H (20 025 5)	0142)

DEFINING WELL IS SD 18 19 FEDERAL COM 426H (30-025-50142)

No allowable will be assigned to this completion until all interests have been consolidated or a non-standard unit has been approved by the division.



Sante Fe Main Office Phone: (505) 476-3441

General Information Phone: (505) 629-6116

Online Phone Directory https://www.emnrd.nm.gov/ocd/contact-us

State of New Mexico Energy, Minerals and Natural Resources Oil Conservation Division 1220 S. St Francis Dr. Santa Fe, NM 87505

CONDITIONS

Action 435424

CONDITIONS

Operator:	OGRID:
CHEVRON U S A INC	4323
6301 Deauville Blvd	Action Number:
Midland, TX 79706	435424
	Action Type:
	[IM-SD] Admin Order Support Doc (ENG) (IM-AAO)

CONDITIONS

Created By	Condition	Condition Date
sarah.clelland	Please review the content of the order to ensure you are familiar with the authorities granted and any conditions of approval. If you have any questions regarding this matter, please contact me.	2/26/2025