STATE OF NEW MEXICO DEPARTMENT OF ENERGY, MINERALS AND NATURAL RESOURCES OIL CONSERVATION DIVISION

APPLICATION OF COLGATE PRODUCTION, LLC FOR COMPULSORY POOLING, EDDY COUNTY, NEW MEXICO.

CASE NO. 23645

HEARING EXHIBITS

Compulsory Pooling Checklist

Exhibit A	Self-Affirmed Statement of Mark Hajdik
A-1	Application & Proposed Notice of Hearing
A-2	C-102s
A-3	Plat of Tracts, Tract Ownership, Applicable Lease Numbers, Parties to Pool, Unit Recapitulation
A-4	Sample Well Proposal Letter & AFEs
A-5	Chronology of Contact
Exhibit B	Self-Affirmed Statement of Christopher Cantin
B-1	Regional Locator Map
B-2	Cross-Section Location Map of the Koala 9 Fed Com 111H-114H, 121H- 124H, and 131H-134H wells
B-3	First Bone Spring Subsea Structure Map
B-4	Second Bone Spring Subsea Structure Map
B-5	Third Bone Spring Subsea Structure Map
B-6	Bone Spring Stratigraphic Cross-Section
B-7	Gun Barrel Diagram of the Koala 9 Fed Com 111H-114H, 121H-124H, and 131H-134H wells
B-8	Cross-Section Location Map of the Koala 9 Fed Com 201H-204H wells
B-9	Wolfcamp Subsea Structure Map
B-10	Wolfcamp Stratigraphic Cross-Section

- Exhibit C Self-Affirmed Statement of Dana S. Hardy
 - C-1 Sample Notice Letter to All Interested Parties
 - C-2 Chart of Notice to All Interested Parties
 - C-3 Copies of Certified Mail Receipts and Returns
 - C-4 Affidavit of Publication for July 06, 2023

COMPULSORY POOLING APPLICATION CHECKLIST

ALL INFORMATION IN THE APPLICATION MUST BE SUPPORTED BY SIGNED AFFIDAVITS

Case: 23645	APPLICANT'S RESPONSE
Date	July 20, 2023
Applicant	Colgate Production, LLC
Designated Operator & OGRID (affiliation if applicable)	Permian Resources Operating, LLC (OGRID No. 372165)
Applicant's Counsel:	Hinkle Shanor LLP
Case Title:	Application of Colgate Production, LLC for Compulsry Pooling, Eddy County, New Mexico
Entries of Appearance/Intervenors:	Avant Operating, LLC
Well Family	Koala
Formation/Pool	
Formation Name(s) or Vertical Extent:	Wolfcamp
Primary Product (Oil or Gas):	Oil
Pooling this vertical extent:	Wolfcamp
Pool Name and Pool Code:	Burton Flat, Wolfcamp, North (Gas) (Code 73520)
Well Location Setback Rules:	Statewide
Spacing Unit	
Type (Horizontal/Vertical)	Horizontal
Size (Acres)	640-acres
Building Blocks:	Half Section
Orientation:	West to East
Description: TRS/County	S/2 of Sections 9 and 10, Township 20 South, Range 28 East, Eddy County, New Mexico
Standard Horizontal Well Spacing Unit (Y/N), If No, describe <u>and is</u> approval of non-standard unit requested in this application?	Yes
Other Situations	
Depth Severance: Y/N. If yes, description	No
Proximity Tracts: If yes, description	N/A
Proximity Defining Well: if yes, description	N/A
Applicant's Ownership in Each Tract	Exhibit A-3
Well(s)	
Name & API (if assigned), surface and bottom hole location, footages, completion target, orientation, completion status (standard or non-standard)	Add wells as needed
Well #1	Koala 9 Fed Com 203H (API #) SHL: 1144' FSL & 315' FEL (Unit P), Section 8, T20S, R28E BHL: 2310' FSL & 10' FEL (Unit I), Section 10, T20S, R28E Completion Target: Wolfcamp (8,854' TVD)
Well #2	Koala 9 Fed Com 204H (API #) SHL: 1144' FSL & 285' FEL (Unit P), Section 8, T20S, R28E BHL: 990' FSL & 10' FEL (Unit P), Section 10, T20S, R28E Completion Target: Wolfcamp (8,854' TVD)
Horizontal Well First and Last Take Points	Exhibit A-2
Completion Target (Formation, TVD and MD)	Exhibit A-4

Artecesiver and Opprating Cours 4:47:25 PM	Page 4 of 1
Drilling Supervision/Month \$	\$8,000.00
Production Supervision/Month \$	\$800.00
Justification for Supervision Costs	Exhibit A
Requested Risk Charge	200%
Notice of Hearing	
Proposed Notice of Hearing	Exhibit A-1
Proof of Mailed Notice of Hearing (20 days before hearing)	Exhibit C-1, Exhibit C-2, Exhibit C-3
Proof of Published Notice of Hearing (10 days before hearing)	Exhibit C-4
Ownership Determination	
Land Ownership Schematic of the Spacing Unit	Exhibit A-3
Tract List (including lease numbers and owners)	Exhibit A-3
If approval of Non-Standard Spacing Unit is requested, Tract List	
(including lease numbers and owners) of Tracts subject to notice	N/0
requirements.	N/A Exhibit A-3
Pooled Parties (including ownership type) Unlocatable Parties to be Pooled	N/A
Ownership Depth Severance (including percentage above & below)	N/A N/A
	,
Joinder	
Sample Copy of Proposal Letter	Exhibit A-4
List of Interest Owners (ie Exhibit A of JOA)	Exhibit A-3
Chronology of Contact with Non-Joined Working Interests	Exhibit A-5
Overhead Rates In Proposal Letter	Exhibit A-4
Cost Estimate to Drill and Complete	Exhibit A-4
Cost Estimate to Equip Well	Exhibit A-4
Cost Estimate for Production Facilities	Exhibit A-4
Geology	
Summary (including special considerations)	Exhibit B
Spacing Unit Schematic	Exhibit B-1
Gunbarrel/Lateral Trajectory Schematic	Exhibit B-11
Well Orientation (with rationale)	Exhibit B
Target Formation	Exhibit B
HSU Cross Section	Exhibit B-8
Depth Severance Discussion	N/A
Forms, Figures and Tables	
C-102	Exhibit A-2
Tracts	Exhibit A-3
Summary of Interests, Unit Recapitulation (Tracts)	Exhibit A-3
General Location Map (including basin)	Exhibit B-1
Well Bore Location Map	Exhibit B-8
Structure Contour Map - Subsea Depth	Exhibit B-9
Cross Section Location Map (including wells)	Exhibit B-10
Cross Section (including Landing Zone)	Exhibit B-10
Additional Information	

spleramed broad bip 2/118/21123 4:47:25 PM	N/A	Page 5 a	of 13
CERTIFICATION: I hereby certify that the information provided in	this checklist is complete and accurate.		
Printed Name (Attorney or Party Representative):	Dana S. Hardy		
Signed Name (Attorney or Party Representative):	/s/ Dana S. Hardy		
Date:		7/18/2023	;

STATE OF NEW MEXICO DEPARTMENT OF ENERGY, MINERALS AND NATURAL RESOURCES OIL CONSERVATION DIVISION

APPLICATION OF COLGATE PRODUCTION, LLC FOR COMPULSORY POOLING, EDDY COUNTY, NEW MEXICO.

CASE NO. 23645

SELF-AFFIRMED STATEMENT OF MARK HAJDIK

1. I am a Senior Landman with Permian Resources Operating, LLC ("Permian"). I and am over 18 years of age. I have personal knowledge of the matters addressed herein and am competent to provide this Self-Affirmed Statement. I have previously testified before the New Mexico Oil Conservation Division ("Division") and my credentials as an expert in petroleum land matters were accepted and made a matter of record.

2. Prior to the merger of Centennial Resources Development and Colgate Energy in September 2022, I was a Landman with Colgate Operating, LLC. Colgate Production, LLC ("Colgate") is the applicant and is a working interest owner in the matter addressed herein and seeks to designate Permian as the operator of the spacing unit.

3. Copies of Colgate's application and proposed hearing notice are attached as **Exhibit A-1**.

4. None of the parties proposed to be pooled in this case indicated opposition to this matter proceeding by affidavit; therefore I do not expect any opposition at hearing.

5. Colgate seeks an order pooling all uncommitted interests in the Wolfcamp formation underlying a 640-acre, more or less, standard horizontal spacing unit comprised of the S/2 of Sections 9 and 10, Township 20 South, Range 28 East, Eddy County, New Mexico ("Unit").

6. The Unit will be dedicated to the following wells ("Wells") which will be completed in the [73280] BURTON FLAT, MORROW (PRO GAS),

Colgate Production, LLC Case No. 23645 Exhibit A

- a. Koala 9 Fed Com 203H well, which will be drilled from a surface hole location in the SE/4 SE/4 (Unit P) of Section 8, to a bottom hole location in the NE/4 SE/4 (Unit I) of Section 10; and
- b. Koala 9 Fed Com 204H well, which will be drilled from a surface hole location in the SE/4 SE/4 (Unit P) of Section 8, to a bottom hole location in the SE/4 SE/4 (Unit P) of Section 10.
- 7. The completed intervals of the Wells will be orthodox.
- 8. **Exhibit A-2** contains the C-102s for the Wells.

9. **Exhibit A-3** contains a plat identifying ownership by tract in the Unit. This exhibit also includes any applicable lease numbers, a unit recapitulation, and the interests Colgate seeks to pool highlighted in yellow. All of the parties are locatable in that Colgate believes it located valid addresses for them.

10. Colgate has conducted a diligent search of all county public records, including phone directories and computer databases, as well as internet searches, to locate the interest owners it seeks to pool.

11. **Exhibit A-4** contains a sample well proposal letter and AFEs sent to working interest owners for the Wells. The estimated costs reflected on the AFEs are fair and reasonable and comparable to the cost of other wells of similar depth and length drilled in the subject formation in the area.

12. In my opinion, Colgate made a good-faith effort to reach voluntary joinder of uncommitted interests in the Wells as indicated by the chronology of contact described in **Exhibit A-5**.

13. Colgate requests overhead and administrative rates of \$10,000 per month while the Wells are being drilled and \$1,000 per month while the Wells are producing. These rates are fair and are comparable to the rates charged by Colgate and other operators in the vicinity.

14. The attached exhibits were either prepared by me or under my supervision or were compiled from company business records.

15. In my opinion, the granting of Colgate's application would serve the interests of conservation, the protection of correlative rights, and the prevention of waste.

16. I understand this Self-Affirmed Statement will be used as written testimony in this case. I affirm that my testimony above is true and correct and is made under penalty of perjury under the laws of the State of New Mexico. My testimony is made as of the date next to my electronic signature below.

Mark Hajdik

7/18/23 Date

Released to Imaging: 7/18/2023 4:50:52 PM

STATE OF NEW MEXICO DEPARTMENT OF ENERGY, MINERALS AND NATURAL RESOURCES OIL CONSERVATION DIVISION

APPLICATION OF COLGATE PRODUCTION, LLC FOR COMPULSORY POOLING, EDDY COUNTY, NEW MEXICO.

CASE NO. 23645

APPLICATION

Pursuant to NMSA § 70-2-17, Colgate Production, LLC ("Applicant") applies for an order pooling all uncommitted interests in the Wolfcamp formation underlying a 640-acre, more or less, standard horizontal spacing unit comprised of the S/2 of Sections 9 and 10, Township 20 South, Range 28 East, Eddy County, New Mexico ("Unit"). In support of its application, Applicant states the following:

1. Applicant is a working interest owner in the Unit and has the right to drill wells thereon.

Applicant seeks to designate Permian Resources Operating, LLC (OGRID No.
 372165) as operator of the Unit.

- 3. The Unit will be dedicated to the following wells ("Wells"):
 - a. Koala 9 Fed Com 203H well, which will be drilled from a surface hole location in the SE/4 SE/4 (Unit P) of Section 8, to a bottom hole location in the NE/4 SE/4 (Unit I) of Section 10; and
 - b. Koala 9 Fed Com 204H well, which will be drilled from a surface hole location in the SE/4 SE/4 (Unit P) of Section 8, to a bottom hole location in the SE/4 SE/4 (Unit P) of Section 10.
- 4. The completed intervals of the Wells will be orthodox.

Colgate Production, LLC Case No. 23645 Exhibit A-1 5. Applicant has undertaken diligent, good faith efforts to obtain voluntary agreements from all interest owners to participate in the drilling of the Wells but has been unable to obtain voluntary agreements from all interest owners.

6. The pooling of uncommitted interests will avoid the drilling of unnecessary wells, prevent waste, and protest correlative rights.

7. In order to allow Applicant to obtain its just and fair share of the oil and gas underlying the subject lands, all uncommitted interests in the Unit should be pooled and Permian Resources Operating, LLC should be designated the operator of the Wells and the Unit.

WHEREFORE, Applicant requests that this application be set for hearing before an Examiner of the Oil Conservation Division on July 6, 2023, and, after notice and hearing as required by law, the Division enter an order:

- A. Pooling all uncommitted interests in the Unit;
- B. Approving the Wells in the Unit;
- C. Designating Permian Resources Operating, LLC as the operator of the Unit and the Wells to be drilled thereon;
- D. Authorizing Applicant to recover its costs of drilling, equipping, and completing the Wells;
- E. Approving the actual operating charges and costs of supervision while drilling and after completion, together with a provision adjusting the rates pursuant to the COPAS accounting procedures; and
- F. Imposing a 200% charge for the risk assumed by Applicant in drilling and completing the Wells against any working interest owner who does not voluntarily participate in the drilling of the Wells.

.

Respectfully submitted,

HINKLE SHANOR LLP

/s/ Dana S. Hardy

Dana S. Hardy Jaclyn M. McLean Yarithza Peña P.O. Box 2068 Santa Fe, NM 87504-2068 Phone: (505) 982-4554 dhardy@hinklelawfirm.com jmclean@hinklelawfirm.com ypena@hinklelawfirm.com Application of Colgate Production, LLC for Compulsory Pooling, Eddy County, New Mexico. Applicant applies for an order pooling all uncommitted interests in the Wolfcamp formation underlying a 640-acre, more or less, standard horizontal spacing unit comprised of the S/2 of Sections 9 and 10, Township 20 South, Range 28 East, Eddy County, New Mexico ("Unit"). The Unit will be dedicated to the following wells ("Wells"): Koala 9 Fed Com 203H well, which will be drilled from a surface hole location in the SE/4 SE/4 (Unit P) of Section 8, to a bottom hole location in the NE/4 SE/4 (Unit I) of Section 10; and Koala 9 Fed Com 204H well, which will be drilled from a surface hole location in the SE/4 SE/4 (Unit P) of Section 8, to a bottom hole location in the SE/4 SE/4 (Unit P) of Section 10. Also to be considered will be the cost of drilling and completing the Wells and the allocation of the costs, the designation of Permian Resources Operating, LLC (OGRID No. 372165) as operator of the Wells, and a 200% charge for the risk involved in drilling and completing the Wells. The Wells are located approximately 12 miles northeast of Carlsbad, New Mexico.

Colgate Production, LLC Page 13 of 135 Case No. 23645 Exhibit A-2

District I

1625 N. French Dr., Hobbs, NM 88240 Phone: (575) 393-6161 Fax: (575) 393-0720 District II 811 S. First St., Artesia, NM 88210 Phone: (575) 748-1283 Fax: (575) 748-9720 District III 1000 Rio Brazos Road, Aztec, NM 87410 Phone: (505) 334-6178 Fax: (505) 334-6170 District IV

1220 S. St. Francis Dr., Santa Fe, NM 87505 Phone: (505) 476-3460 Fax: (505) 476-3462

State of New Mexico Energy, Minerals & Natural Resources Department OIL CONSERVATION DIVISION 1220 South St. Francis Dr. Santa Fe, NM 87505

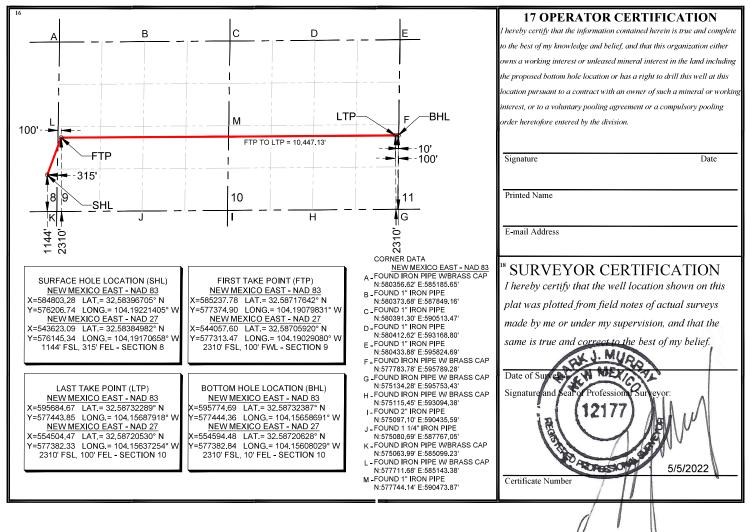
Form C-102 Revised August 1, 2011 Submit one copy to appropriate District Office

AMENDED REPORT

WELL LOCATION AND ACREAGE DEDICATION PLAT

1 /	1 API Number			2 Pool Code 73520	e	^{3 Pool Name} Burton Flat, Wolfcamp, North (Gas)				
4 Property 0	Code	5 Property Name KOALA 9 FED COM							6 Well Number 203H	
7 OGRID 372165		8 Operator Name PERMIAN RESOURCES OPERATING, LLC						9 Elevation 3274.36'		
¹⁰ Surface Location										
UL or lot no.	Section	Township	Range	Lot Idn	Feet from the	North/South line	Feet from the	East/West line	County	
Р	8	20 - S	28- E		1144'	SOUTH	315'	EAST	EDDY	
			11 Bo	ttom Ho	le Location I	f Different Fro	m Surface			
UL or lot no.	Section	Township	Range	Lot Idn	Feet from the	North/South line	Feet from the	East/West line	County	
Ι	10	20 - S	28-E		2310'	SOUTH	10'	EAST	EDDY	
12 Dedicated Acre	s 13 Joint o	or Infill 14 C	Consolidation	Code 15 O	rder No.					

No allowable will be assigned to this completion until all interests have been consolidated or a non-standard unit has been approved by the division.



Released to Imaging: 7/18/2023 4:50:52 PM

District I

1625 N. French Dr., Hobbs, NM 88240 Phone: (575) 393-6161 Fax: (575) 393-0720 District II 811 S. First St., Artesia, NM 88210 Phone: (575) 748-1283 Fax: (575) 748-9720 District III 1000 Rio Brazos Road, Aztec, NM 87410 Phone: (505) 334-6178 Fax: (505) 334-6170 District IV

1220 S. St. Francis Dr., Santa Fe, NM 87505 Phone: (505) 476-3460 Fax: (505) 476-3462

State of New Mexico Energy, Minerals & Natural Resources Department OIL CONSERVATION DIVISION 1220 South St. Francis Dr. Santa Fe, NM 87505


Form C-102 Revised August 1, 2011 Submit one copy to appropriate District Office

AMENDED REPORT

WELL LOCATION AND ACREAGE DEDICATION PLAT

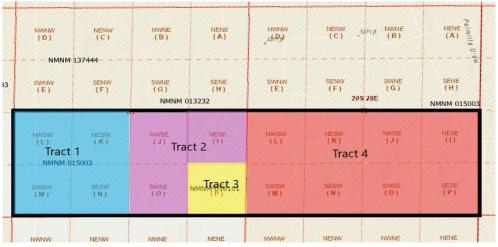
1 API Number			2 Pool Code		e	3 Pool Name				
				73520	Burton Flat, Wolfcamp, North (Gas)				ias)	
4 Property	Code				5 Property	' Name			6	Well Number
					KOALA 9 F	ED COM				204H
7 OGRID	No.				8 Operator	Name				9 Elevation
372165				PER	MIAN RESOURCE	ES ENERGY LLC				3274.12'
	¹⁰ Surface Location									
UL or lot no.	Section	Townshi	p Range	Lot Idn	Feet from the	North/South line	Feet from the	East/Wes	st line	County
Р	8	20-S	28-E		1144'	SOUTH	285'	EAS	Г	EDDY
	" Bottom Hole Location If Different From Surface									
UL or lot no.	Section	Townshi	p Range	Lot Idn	Feet from the	North/South line	Feet from the	East/Wes	st line	County
Р	10	20 - S	28-E		990'	SOUTH	10'	EAS	Г	EDDY
12 Dedicated Acre	s 13 Joint o	t or Infill 14 Consolidation Code 15 Order No.								

No allowable will be assigned to this completion until all interests have been consolidated or a non-standard unit has been approved by the division.



Released to Imaging: 7/18/2023 4:50:52 PM

Koala 203H 204H (S/2)							
WI OWNER	TRACT	NET	WI	FORCE POOL INTEREST			
Colgate Production, LLC	1, 2, 3, 4	617.209	96.44%	Operator - Permian Resources Operating, LLC			
James H. Barnett	2, 3	0.8	0.13%	Yes			
Bonefish, LLC	2, 3	3.2	0.50%	Yes			
Lepakast Properties, LP	2, 3	3.2	0.50%	Yes			
Avant Operating, LLC	2, 3	0.64	0.10%	Yes			
Legion Production Partners, LLC	2, 3	2.24	0.35%	Yes			
Double Cabin Minerals, LLC	2, 3	0.32	0.05%	Yes			
Daniel Energy, Inc.	2, 3	0.8	0.13%	Yes			
Pocahontas Oil Co., Inc.	2, 3	3.2	0.50%	Yes			
Rutter & Wilbanks Corporation	2, 3	3.2	0.50%	Subject to JOA			
Shepherd Oil & Gas, LLC	2, 3	0.51	0.08%	Yes			
Charles W. Seltzer Trust	2, 3	0.51	0.08%	Yes			
Davoil, Inc.	2, 3	0.912	0.14%	Yes			
Devon Energy Production Company, LP	2, 3	1.24929	0.20%	Yes			
Energen Resources Corporation	2, 3	0.3549	0.06%	Yes			
Great Western Drilling Ltd.	2, 3	1.6552	0.26%	Yes			
		640.00	100.00%				



LESSEE OF RECORD	FORCE POOL	TRACT
Chi Energy, Inc.	Yes	2
Dexter Resources	Yes	2
NRM 84-D INCOME LTD	Yes	2
NRM Operating Co	Yes	3

OVERRIDING ROYALTY INTERESTS

Elizabeth S. Shelton Living Trust

Prescott A. Sherman Grandchildren's Trust f/b/o Cristina Elizabeth Shelton

Prescott A. Sherman Grandchildren's Trust f/b/o Amy Shelton Murrell

Katherine A. Swaney

Chi Energy, Inc.

Colgate Production, LLC Case No. 23645 Exhibit A-3

100.00%

.

Elise A. Lambuth
Estate of Katherine E. Carlisle
Eloise R. Carlisle, Estate
Anna E. Alford
Frances K. Alford
Adam C. Swaney
Ann E. Lambuth
James B. Lambuth
John Warner Alford
John A. Lambuth
Emily A. Carlisle
Gene H. Davis
Chi Energy, Inc. f/b/o Chi Royalty Pool
The Wright NM Partners, LP
V. W. Adams and wife, Joan Adams
Estate of Benjamin I. Cooksey
Estate of Suzanne Mitchell
Russell C. Williams
Robert J. Behme
Fred A. Sullivan
Colburn Oil, LP
Anthracite Energy Partners, LLC
Tailwag Resources, LLC

*Parties to be pooled are highlighted in yellow.



300 N. MARIENFELD STREET, SUITE 1000 MIDLAND, TX 79701 **OFFICE** 432.695.4222 **FAX** 432.695.4063

June 28, 2023

Via Certified Mail

Great Western Drilling Ltd. 700 W Louisiana Ave Midland, TX 79701

RE: Koala 9 Fed Com – Well Proposals

Section 9: All, Section 10: All, T20S-R28E, Bone Spring and Wolfcamp Formations Eddy County, New Mexico

To Whom It May Concern:

Permian Resources Operating, LLC ("Permian"), hereby proposes the drilling and completion of the following eleven (16) wells, the Koala 9 Fed Com 111H, 112H, 113H, 114H, 121H, 122H, 123H, 124H, 131H, 132H, 133H, 134H, 201H, 202H, 203H, & 204H at the following approximate locations within Township 20 South, Range 28 East:

1. Koala 9 Fed Com 111H

SHL: At a legal location in the NE/4NE/4 of Section 8
BHL: At a legal location in Lot A of Section 10
FTP: At a legal location in Lot D of Section 9
LTP: At a legal location in Lot A of Section 10
TVD: 6,218'
TMD: Approximately 16,887'
Proration Unit: N2N2 of Sections 9 and 10
Targeted Interval: 1st Bone Spring
Total Cost: See attached AFE

2. Koala 9 Fed Com 112H

SHL: At a legal location in the NE/4NE/4 of Section 8
BHL: At a legal location in Lot H of Section 10
FTP: At a legal location in Lot E of Section 9
LTP: At a legal location in Lot H of Section 10
TVD: 6,218'
TMD: Approximately 16,887'
Proration Unit: S2N2 of Sections 9 and 10
Targeted Interval: 1st Bone Spring
Total Cost: See attached AFE

3. Koala 9 Fed Com 113H

SHL: At a legal location in the SE/4 of Section 8
BHL: At a legal location in Lot I of Section 10
FTP: At a legal location in Lot L of Section 9
LTP: At a legal location in Lot I of Section 10
TVD: 6,304'
TMD: Approximately 16,887'
Proration Unit: N2S2 of Sections 9 and 10
Targeted Interval: 1st Bone Spring
Total Cost: See attached AFE
7(18/2023 4:50:52 PM)

Colgate Production, LLC Case No. 23645 Exhibit A-4

4. Koala 9 Fed Com 114H

SHL: At a legal location in the SE/4 of Section 8
BHL: At a legal location in Lot P of Section 10
FTP: At a legal location in Lot M of Section 9
LTP: At a legal location in Lot P of Section 10
TVD: 6,304'
TMD: Approximately 16,887'
Proration Unit: S2S2 of Sections 9 and 10
Targeted Interval: 1st Bone Spring
Total Cost: See attached AFE

5. Koala 9 Fed Com 121H

SHL: At a legal location in the NE/4NE/4 of Section 8
BHL: At a legal location in Lot A of Section 10
FTP: At a legal location in Lot D of Section 9
LTP: At a legal location in Lot A of Section 10
TVD: 7,293'
TMD: Approximately 17982'
Proration Unit: N2N2 of Sections 9 and 10
Targeted Interval: 2nd Bone Spring
Total Cost: See attached AFE

6. Koala 9 Fed Com 122H

SHL: At a legal location in the NE/4NE/4 of Section 8
BHL: At a legal location in Lot H of Section 10
FTP: At a legal location in Lot E of Section 9
LTP: At a legal location in Lot H of Section 10
TVD: 7293'
TMD: Approximately 17982'
Proration Unit: S2N2 of Sections 9 and 10
Targeted Interval: 2nd Bone Spring
Total Cost: See attached AFE

7. Koala 9 Fed Com 123H

SHL: At a legal location in the SE/4 of Section 8
BHL: At a legal location in Lot I of Section 10
FTP: At a legal location in Lot L of Section 9
LTP: At a legal location in Lot I of Section 10
TVD: 7,329'
TMD: Approximately 17,982'
Proration Unit: N2S2 of Sections 9 and 10
Targeted Interval: 2nd Bone Spring
Total Cost: See attached AFE

8. Koala 9 Fed Com 124H

SHL: At a legal location in the SE/4 of Section 8
BHL: At a legal location in Lot P of Section 10
FTP: At a legal location in Lot M of Section 9
LTP: At a legal location in Lot P of Section 10
TVD: 7329'
TMD: Approximately 17982'
Proration Unit: S2S2 of Sections 9 and 10
Targeted Interval: 2nd Bone Spring
Total Cost: See attached AFE

9. Koala 9 Fed Com 131H

SHL: At a legal location the NE/4NE/4 of Section 8
BHL: At a legal location in Lot A of Section 10
FTP: At a legal location in Lot D of Section 9
LTP: At a legal location in Lot A of Section 10
TVD: 8498'
TMD: Approximately 19207'
Proration Unit: N2N2 of Sections 9 and 10
Targeted Interval: 3rd Bone Spring
Total Cost: See attached AFE

10. Koala 9 Fed Com 132H

SHL: At a legal location the NE/4NE/4 of Section 8 BHL: At a legal location in Lot H of Section 10 FTP: At a legal location in Lot E of Section 9 LTP: At a legal location in Lot H of Section 10 TVD: 8498' TMD: Approximately 19207' Proration Unit: S2N2 of Sections 9 and 10

Targeted Interval: 3rd Bone Spring Total Cost: See attached AFE

11. Koala 9 Fed Com 133H

SHL: At a legal location the SE/4 of Section 8
BHL: At a legal location in Lot I of Section 10
FTP: At a legal location in Lot L of Section 9
LTP: At a legal location in Lot I of Section 10
TVD: 8524'
TMD: Approximately 19207'
Proration Unit: N2S2 of Sections 9 and 10
Targeted Interval: 3rd Bone Spring
Total Cost: See attached AFE

12. Koala 9 Fed Com 134H

SHL: At a legal location in the SE/4 of Section 8
BHL: At a legal location in Lot P of Section 10
FTP: At a legal location in Lot M of Section 9
LTP: At a legal location in Lot P of Section 10
TVD: 8524'
TMD: Approximately 19207'
Proration Unit: S2S2 of Sections 9 and 10
Targeted Interval: 3rd Bone Spring
Total Cost: See attached AFE

13. Koala 9 Fed Com 201H

SHL: At a legal location in the NE/4NE/4 of Section 8
BHL: At a legal location in Lot A of Section 10
FTP: At a legal location in Lot D of Section 9
LTP: At a legal location in Lot A of Section 10
TVD: 8844'
TMD: Approximately 19552'
Targeted Interval: Wolfcamp XY
Total Cost: See attached AFE

14. Koala 9 Fed Com 202H

SHL: At a legal location in the SE/4 of Section 8 BHL: At a legal location in Lot H of Section 10 FTP: At a legal location in Lot E of Section 9 LTP: At a legal location in Lot H of Section 10 TVD: 8844' TMD: Approximately 19552' Targeted Interval: Wolfcamp XY Total Cost: See attached AFE

15. Koala 9 Fed Com 203H

SHL: At a legal location in the SE/4SE/4 of Section 8
BHL: At a legal location in Lot I of Section 10
FTP: At a legal location in Lot L of Section 9
LTP: At a legal location in Lot I of Section 10
TVD: 8854'
TMD: Approximately 19552'
Targeted Interval: Wolfcamp XY
Total Cost: See attached AFE

16. Koala 9 Fed Com 204H

SHL: At a legal location in the SE/4SE/4 of Section 8
BHL: At a legal location in Lot P of Section 10
FTP: At a legal location in Lot M of Section 9
LTP: At a legal location in Lot P of Section 10
TVD: 8854'
TMD: Approximately 19552'
Targeted Interval: Wolfcamp XY
Total Cost: See attached AFE

The locations, TVDs, and targets are approximate and subject to change dependent on surface or subsurface issues encountered. Permian is proposing to drill these wells under the modified terms of the 1989 AAPL Operating Agreement and a form of said Operating Agreement is available upon request. The Operating Agreement has the following general provisions:

- -100%/300%/300% non-consent provisions
- \$10,000/\$1,000 drilling and producing rates
- Permian Resources Operating, LLC named as Operator

Please indicate your election to participate in the drilling and completion of the proposed wells in the space provided below. Please sign and return one copy of this letter, a signed copy of the proposed AFE, a signed copy of the insurance declaration and your geologic well requirements.

In the interest of time, should we not reach an agreement within thirty (30) days of the date of your receipt of this letter, Permian will apply to the New Mexico Oil Conservation Division for compulsory pooling of your interest into a spacing unit for the proposed well. If you do not wish to participate, Permian would be interested in acquiring your interest in the subject lands which is subject to further negotiation.

Thank you for your time and consideration, if you have any questions at all, please don't hesitate to contact me at 432.257.3886 or by email at mark.hajdik@permianres.com.

Respectfully,

Mattlejelik

Mark Hajdik Senior Staff Landman Enclosures

Well Elections: (Please indicate your responses in the spaces below)					
Well(s)	Elect to Participate	Elect to <u>NOT</u> Participate			
Koala 9 Fed Com 111H					
Koala 9 Fed Com 112H					
Koala 9 Fed Com 113H					
Koala 9 Fed Com 114H					
Koala 9 Fed Com 121H					
Koala 9 Fed Com 122H					
Koala 9 Fed Com 123H					
Koala 9 Fed Com 124H					
Koala 9 Fed Com 131H					
Koala 9 Fed Com 132H					
Koala 9 Fed Com 133H					
Koala 9 Fed Com 134H					
Koala 9 Fed Com 201H					
Koala 9 Fed Com 202H					
Koala 9 Fed Com 203H					
Koala 9 Fed Com 204H					

Company Name (If Applicable):

By: _____

Printed Name: _____

Date: _____

Participate / Rejection Declaration

Please return this page to Permian by the date specified in the letter, signed indicating your election to either participate in or reject this insurance program. If you reject the insurance coverage arranged by Permian, then, to the extent that Permian has an obligation to secure any such insurance on your behalf under any applicable agreements or otherwise, Permian will be relieved of such obligation, and Permian will assume that you maintain appropriate levels of insurance and will provide a current Certificate of Insurance upon request. If you fail to make an election within 30 days from receipt of this notice, you will be deemed a participant in the program as detailed on the attached and billed for your percentage participation as such.

- □ I hereby elect to participate in the insurance coverage arranged by Permian Resources Operating, LLC and understand that I will be charged for such participation.
- □ I hereby elect to reject the insurance coverage arranged by Permian Resources Operating, LLC.

Agreed this _____ day of _____, 2023 by:

Company Name (If Applicable):

Signature

Printed Name

Title

.



Authorization for Expenditure

\$3,590,000	
\$4,701,336	
\$717,342	
\$905,000	
\$9,913,678	_
	\$3,590,000 \$4,701,336 \$717,342 \$905,000

AFE Description	9500' Lateral		
Property Name	Koala 9 Fed Com 203H	State	NM
AFE Type	Drill and Complete		
Operator	Permian Resources Operating, LLC	Field	Delaware Basin - NM
Scheduled Spud Date		Estimated TVD (ft)	See Proposal
Target Zone	See Proposal	Estimated MD (ft)	See Proposal
Sub-Target Zone			

Non Operator Approval

Company	
Approved By	
Title	
Date	

Cost Estimate

Account	Description	Total (\$)	Account	Description	Total (\$)
8015.1000	IDC - PERMITS,LICENSES,ETC	\$15,000.00	8015.1100	IDC - STAKING & SURVEYING	\$15,000.00
8015.1200	IDC - LEGAL, TITLE SERVICES	\$13,000.00	8015.1300	IDC - SURFACE DAMAGE / ROW	\$35,000.00
8015.1310	IDC - PERMANENT EASEMENT	\$12,000.00	8015.1400	IDC - ROAD, LOCATIONS, PITS	\$108,333.33
8015.1500	IDC - RIG MOB / TRUCKING	\$100,000.00	8015.1600	IDC - RIG MOB / STANDBY RATE	\$30,000.00
8015.1700	IDC - DAYWORK CONTRACT	\$608,000.00	8015.1800	IDC - FOOTAGE CONTRACT	\$.00
8015.1900	IDC - DIRECTNL DRILL & SURVEY	\$264,000.00	8015.1950	IDC - Lost in hole	\$.00
8015.2000	IDC - CONDUCTOR HOLE & SERVICE	\$45,000.00	8015.2100	IDC - WIRELINE SVCS CASED&OPEN	\$.00
8015.2150	IDC - Drill Bit	\$87,500.00	8015.2200	IDC - TOOLS, STABILIZERS	\$70,000.00
8015.2300	IDC - FUEL / POWER	\$120,250.00	8015.2350	IDC - Fuel/Mud	\$84,000.00
8015.2400	IDC - RIG WATER	\$10,000.00	8015.2500	IDC - MUD/CHEMICALS/ACIDIZING	\$150,000.00
8015.2600	IDC - MUD LOGGING	\$.00	8015.2700	IDC - INSPECTION, TESTING & REPAIR	\$45,000.00
8015.2800	IDC - CORE ANALYSIS	\$.00	8015.2900	IDC - OPEN/CASED HOLE LOGGING	\$.00
8015.3000	IDC - CEMENT SERV/FLOAT EQUIP	\$160,000.00	8015.3100	IDC - CASING CREW & TOOLS	\$50,000.00
8015.3200	IDC - CONTRACT LABOR/ROUSTABOUT	\$15,000.00	8015.3400	IDC - MATERIALS & SUPPLIES	\$5,000.00
8015.3500	IDC - TRUCKING/VACUUM/ TRANSP	\$28,000.00	8015.3600	IDC - SOLIDS CONTROL/ CLOSED LOOP SYSTEM	\$57,200.00
8015.3700	IDC - DISPOSAL	\$117,500.00	8015.3800	IDC - WELLHEAD PREPARE/REPAIR	\$30,500.00
8015.3900	IDC - FISHING TOOLS & SERVICES	\$.00	8015.4100	IDC - RENTAL EQUIPMENT	\$38,000.00
8015.4200	IDC - MANCAMP	\$38,000.00	8015.4300	IDC - WELLSITE SUPERVISION	\$96,000.00
8015.4400	IDC - SUPERVISION/ENGINEERING	\$.00	8015.4600	IDC - SAFETY / ENVIRONMENTAL	\$13,400.00
8015.4800	IDC - OVERHEAD	\$.00	8015.5000	IDC - WELL CONTROL INSURANCE	\$12,521.67
8015.5200	IDC - CONTINGENCY	\$138,663.63			
Account	Description	Total (\$)	Account	Description	Total (\$)
8020.1000	TDC - CASING - CONDUCTOR	\$.00	8020.1100	TDC - CASING - SURFACE	\$33,834.25
8020.1200	TDC - CASING - INTERMEDIATE - 1	\$177,697.81	8020.1300	TDC - CASING - INTERMEDIATE 2	\$.00
8020.1400	TDC - CASING - PRODUCTION	\$700,724.06	8020.1500	TDC - WELLHEAD EQUIPMENT	\$65,875.00
8020.1700	TDC - PACKER/DOWNHOLE TOOLS	\$.00	8020.1800	TDC - CONTINGENCY	\$.00
Account	Description	Total (\$)	Account	Description	Total (\$)
8025.1000	ICC - STAKING & SURVEYING	\$.00	8025.1100	ICC - ROAD, LOCATIONS, PITS	\$10,500.00
8025.1200	ICC - COMPLETION RIG	\$.00	8025.1400	ICC - WIRELINE OPEN/CASED HOLE	\$40,000.00
8025.1500	ICC - FUEL / POWER	\$577,500.00	8025.1600	ICC - COILED TUBING	\$202,346.67
8025.1700	ICC - CEMENTING & SERVICES	\$.00	8025.1800	ICC - WATER DISPOSAL/VACUUM TRUCK	\$16,747.50
8025.1900	ICC - INSPECTION & TESTING	\$.00	8025.2000	ICC - TRUCKING	\$14,375.00
8025.2200	ICC - ELECTRIC LOGGING / PERFORATING	\$492,476.25	8025.2300	ICC - COMPLETION FLUIDS	\$10,000.00
8025.2400	ICC - CASING CREW AND TOOLS	\$.00	8025.2500	ICC - WELL STIMULATION/FRACTUR	\$2,608,020.00
8025.2600	ICC - CONTRACT LABOR/ROUSTABOUT	\$15,000.00	8025.3000	ICC - WATER HANDLING	\$128,571.43
8025,3100	ICC - WELLHEAD/FRACTREE REPAIR	\$40.000.00	8025.3200	ICC - FISHING TOOLS & SERVICES	\$.00

Received by OCD: 7/18/2023 4:47:25 PM

•

8025.3300	ICC - COMMUNICATIONS	\$.00	8025.3400	ICC - RENTAL EQUIPMENT	\$186,678.00
8025.3500	ICC - WELLSITE SUPERVISION	\$51,300.00	8025.3600	ICC - SUPERVISION/ENGINEERING	\$5,000.00
8025.3700	ICC - SAFETY / ENVIRONMENTAL	\$15,000.00	8025.3800	ICC - OVERHEAD	\$10,000.00
8025.4000	ICC - WELL CONTROL INSURANCE	\$.00	8025.4200	ICC - CONTINGENCY	\$.00
8025.3050	ICC - SOURCE WATER	\$230,571.43	8025.4400	ICC - COMPANY LABOR	\$.00
Account	Description	Total (\$)	Account	Description	Total (\$)
8030.1000	TCC - CASING - PRODUCTION		8030.1600	TCC - PROD LINER & EQUIPMENT	
8030.1700	TCC - PACKER/DOWNHOLE TOOLS		8030.2000	TCC - WELLHEAD EQUIPMENT	\$47,250.00
Account	Description	Total (\$)	Account	Description	Total (\$)
8035.1400	FAC - ROAD LOCATIONS PITS	\$41,666.67	8035.1600	FAC - TRANSPORTATION TRUCKING	\$5,000.00
8035.2200	FAC - CONTRACT LABOR / ROUSTAB	\$91,666.67	8035.2400	FAC - SUPERVISION	\$5,833.33
8035.2700	FAC - P-LINE F-LINE LINEPIPE	\$.00	8035.2900	FAC - TANK BATTERY	\$70,000.00
8035.3000	FAC - HEATER TREATER/SEPERATOR	\$135,608.33	8035.3200	FAC - VALVES FITTINGS & PIPE	\$108,333.33
8035.3300	FAC - CIRCULATING TRNSFER PUMP	\$7,500.00	8035.3400	FAC - METER & LACT	\$70,000.00
8035.3600	FAC - ELECTRICAL	\$55,000.00	8035.3700	FAC - COMM TELEMETRY & AUTOMAT	\$55,000.00
8035.3800	FAC - FLARE/COMBUSTER	\$15,833.33	8035.4500	FAC - CONTINGENCY	\$.00
8035.1300	FAC - SURFACE DAMAGE / ROW	\$5,000.00	8035.1500	FAC - MATERIALS & SUPPLIES	\$.00
8035.1700	FAC - RENTAL EQUIPMENT	\$4,166.67	8035.1800	FAC - FUEL / POWER	\$.00
8035.1900	FAC - WATER DISPOSAL / SWD	\$.00	8035.2000	FAC - WASTE DISPOSAL	\$.00
8035.2100	FAC - INSPECTION & TESTING	\$1,000.00	8035.2300	FAC - FRAC TANK RENTAL	\$.00
8035.2500	FAC - CONSULTING SERVICES	\$.00	8035.2600	FAC - INJECTION PUMP	\$.00
8035.3100		\$.00	8035.3500	FAC - COMPRESSOR	\$.00
8035.4000	FAC - SAFETY / ENVIRONMENTAL FAC - INSURANCE	\$733.33	8035.4100	FAC - OVERHEAD FAC - PEMANENT EASEMENT	\$.00
8035.4300 8035.4400	FAC - COMPANY LABOR	\$.00	8035.1310	FAC - PEMANENT EASEMENT	\$.00
				Barra dadha a	T () (A)
Account	Description	Total (\$)	Account		Total (\$)
8036.1000	PLN - PERMITS LICENSES ETC PLN - LEGAL TITLE SERVICES	\$.00	8036.1100 8036.1300	PLN - STAKING & SURVEYING PLN - SURFACE DAMAGE / ROW	\$.00
8036.1200	PLN - PEMANENT EASEMENT	\$.00	8036.1300	PLN - SORFACE DAMAGE / ROW PLN - ROAD LOCATIONS PITS	\$5,000.00
8036,1500	PLN - MATERIALS & SUPPLIES	\$.00	8036.1600	PLN - TRANSPORTATION TRUCKING	\$.00
8036.1700	PLN - RENTAL EQUIPMENT	\$.00	8036.1900	PLN - WATER DISPOSAL / SWD	\$.00
8036.2000	PLN - WASTE DISPOSAL	\$.00	8036.2100	PLN - INSPECTION & TESTING	\$.00
8036.2200	PLN - CONTRACT LABOR	\$.00	8036.2300	PLN - FRAC TANK RENTAL	\$.00
8036.2400	PLN - SUPERVISION	\$.00	8036.2500	PLN - CONSULTING SERVICES	\$.00
8036.2700	PLN - PIPELINE	\$.00	8036.2800	PLN - FLOWLINE	\$40,000.00
8036.2900	PLN - TANK BATTERY	\$.00	8036.3000	PLN - SEPARATOR / SCRUBBER	\$.00
8036.3100	PLN - TREATING EQUIPMENT	\$.00	8036.3200	PLN - VALVES FITTINGS & PIPE	\$.00
8036.3300	PLN - PUMP	\$.00	8036.3400	PLN - METER	\$.00
8036.3500	PLN - COMPRESSOR	\$.00	8036.3600	PLN - ELECTRICAL SUPPLIES	\$.00
8036.3610	PLN - POWER DISTRIBUTION MATERIAL	\$.00	8036.3620	PLN - POWER DISTRIBUTION LABOR	\$.00
8036.3700	PLN - AUTOMATION	\$.00	8036.4000	PLN - SAFETY / ENVIRONMENTAL	\$.00
8036.4300	PLN - INSURANCE	\$.00	8036.4400	PLN - COMPANY LABOR	\$.00
8036.4500	PLN - CONTINGENCY	\$.00			
Account	Description	Total (\$)	Account	Description	Total (\$)
8040.1100	IFC - ROADS LOCATIONS / PITS	\$.00	8040.1200	IFC - COMPLETION RIG	\$30,000.00
8040.1400	IFC - WIRELINE OPEN/CASED HOLE	\$.00	8040.1500	IFC - FUEL / POWER	\$.00
8040.1600	IFC - COILED TUBING	\$.00	8040.1700	IFC - CEMENTING & SERVICES	\$.00
8040.1899	IFC - FRAC WATER RECOVERY	\$250,000.00	8040.1900	IFC - INSPECTION & TESTING	\$5,000.00
8040.2000	IFC - TRUCKING/VACUUM/TRANSP	\$20,000.00	8040.2200	IFC - ELECTRIC LOGGING/PERFORATING	\$.00
8040.2300		\$20,000.00	8040.2400	IFC - CASING CREW AND TOOLS	\$.00
8040.2600	IFC - CONTRACT LABOR/ROUSTABOUT	\$20,000.00	8040.2800	IFC - MATERIAL & SUPPLIES	\$.00
8040.2900	IFC - WELL TESTING / FLOWBACK	\$150,000.00	8040.3100	IFC - WELLHEAD/FRAC TREE REPAIR	\$.00
8040.3200	IFC - FISHING TOOLS & SERVICES	\$.00	8040.3400		\$50,000.00
8040.3500	IFC - WELLSITE SUPERVISION	\$20,000.00	8040.3700	IFC - SAFETY / ENVIRONMENTAL	\$5,000.00
8040.4200	IFC - CONTINGENCY IFC - SWABBING	\$.00	8040.4400 8040.2500	IFC - COMPANY LABOR IFC - WELL STIMULATION/FRACTURE	\$.00
Account	Description	Total (\$)	Account	Description	Total (\$)
8045.1100		\$120,000.00	8045.1200	TFC - SUCKER RODS & ACCESSORY	\$.00
8045.1300	TFC - DOWNHOLE ARTIFICIAL LIFT EQPT	\$25,000.00	8045.1500		\$.00
8045.1600		\$.00	8045.1700		\$10,000.00
8045.1900	TFC - PUMPING UNITS /SURFACE LIFT EQUIPMENT	\$.00	8045.2000		\$40,000.00
9045 2500	TFC - VALVES / CONNECTIONS / FITINGS	\$80,000.00	8045.3100	TFC - MEASURMENT EQUIPMENT	\$30,000.00
8045.2500		¢ 00	8045 3400	TEC - CONTRACTOR LABOR INSTALL	\$20,000,00
8045.2500 8045.3200 8045.3500	TFC - COMM, TELEMETRY & AUTOMATION TFC - CONTINGENCY	\$.00	8045.3400 8045.4400	TFC - CONTRACTOR LABOR INSTALL TFC - COMPANY LABOR	\$30,000.00

.



Authorization for Expenditure

AFE Number		
Drilling Total (\$)	\$3,590,000	
Completion Total (\$)	\$4,701,336	
Facilities Total (\$)	\$717,342	
Flowback Total (\$)	\$905,000	
AFE Total (\$)	\$9,913,678	_

AFE Description	9500' Lateral		
Property Name	Koala 9 Fed Com 204H	State	NM
AFE Type	Drill and Complete		
Operator	Permian Resources Operating, LLC	Field	Delaware Basin - NM
Scheduled Spud Date		Estimated TVD (ft)	See Proposal
Target Zone	See Proposal	Estimated MD (ft)	See Proposal
Sub-Target Zone			

Non Operator Approval

Company	
Approved By	
Title	
Date	

Cost Estimate

Account	Description	Total (\$)	Account	Description	Total (\$)
8015.1000	IDC - PERMITS,LICENSES,ETC	\$15,000.00	8015.1100	IDC - STAKING & SURVEYING	\$15,000.00
8015.1200	IDC - LEGAL, TITLE SERVICES	\$13,000.00	8015.1300	IDC - SURFACE DAMAGE / ROW	\$35,000.00
8015.1310	IDC - PERMANENT EASEMENT	\$12,000.00	8015.1400	IDC - ROAD, LOCATIONS, PITS	\$108,333.33
8015.1500	IDC - RIG MOB / TRUCKING	\$100,000.00	8015.1600	IDC - RIG MOB / STANDBY RATE	\$30,000.00
8015.1700	IDC - DAYWORK CONTRACT	\$608,000.00	8015.1800	IDC - FOOTAGE CONTRACT	\$.00
8015.1900	IDC - DIRECTNL DRILL & SURVEY	\$264,000.00	8015.1950	IDC - Lost in hole	\$.00
8015.2000	IDC - CONDUCTOR HOLE & SERVICE	\$45,000.00	8015.2100	IDC - WIRELINE SVCS CASED&OPEN	\$.00
8015.2150	IDC - Drill Bit	\$87,500.00	8015.2200	IDC - TOOLS, STABILIZERS	\$70,000.00
8015.2300	IDC - FUEL / POWER	\$120,250.00	8015.2350	IDC - Fuel/Mud	\$84,000.00
8015.2400	IDC - RIG WATER	\$10,000.00	8015.2500	IDC - MUD/CHEMICALS/ACIDIZING	\$150,000.00
8015.2600	IDC - MUD LOGGING	\$.00	8015.2700	IDC - INSPECTION, TESTING & REPAIR	\$45,000.00
8015.2800	IDC - CORE ANALYSIS	\$.00	8015.2900	IDC - OPEN/CASED HOLE LOGGING	\$.00
8015.3000	IDC - CEMENT SERV/FLOAT EQUIP	\$160,000.00	8015.3100	IDC - CASING CREW & TOOLS	\$50,000.00
8015.3200	IDC - CONTRACT LABOR/ROUSTABOUT	\$15,000.00	8015.3400	IDC - MATERIALS & SUPPLIES	\$5,000.00
8015.3500	IDC - TRUCKING/VACUUM/ TRANSP	\$28,000.00	8015.3600	IDC - SOLIDS CONTROL/ CLOSED LOOP SYSTEM	\$57,200.00
8015.3700	IDC - DISPOSAL	\$117,500.00	8015.3800	IDC - WELLHEAD PREPARE/REPAIR	\$30,500.00
8015.3900	IDC - FISHING TOOLS & SERVICES	\$.00	8015.4100	IDC - RENTAL EQUIPMENT	\$38,000.00
8015.4200	IDC - MANCAMP	\$38,000.00	8015.4300	IDC - WELLSITE SUPERVISION	\$96,000.00
8015.4400	IDC - SUPERVISION/ENGINEERING	\$.00	8015.4600	IDC - SAFETY / ENVIRONMENTAL	\$13,400.00
8015.4800	IDC - OVERHEAD	\$.00	8015.5000	IDC - WELL CONTROL INSURANCE	\$12,521.67
8015.5200	IDC - CONTINGENCY	\$138,663.63			
Account	Description	Total (\$)	Account	Description	Total (\$)
8020.1000	TDC - CASING - CONDUCTOR	\$.00	8020.1100	TDC - CASING - SURFACE	\$33,834.25
8020.1200	TDC - CASING - INTERMEDIATE - 1	\$177,697.81	8020.1300	TDC - CASING - INTERMEDIATE 2	\$.00
8020.1400	TDC - CASING - PRODUCTION	\$700,724.06	8020.1500	TDC - WELLHEAD EQUIPMENT	\$65,875.00
8020.1700	TDC - PACKER/DOWNHOLE TOOLS	\$.00	8020.1800	TDC - CONTINGENCY	\$.00
Account	Description	Total (\$)	Account	Description	Total (\$)
8025.1000	ICC - STAKING & SURVEYING	\$.00	8025.1100	ICC - ROAD, LOCATIONS, PITS	\$10,500.00
8025.1200	ICC - COMPLETION RIG	\$.00	8025.1400	ICC - WIRELINE OPEN/CASED HOLE	\$40,000.00
8025.1500	ICC - FUEL / POWER	\$577,500.00	8025.1600	ICC - COILED TUBING	\$202,346.67
8025.1700	ICC - CEMENTING & SERVICES	\$.00	8025.1800	ICC - WATER DISPOSAL/VACUUM TRUCK	\$16,747.50
8025.1900	ICC - INSPECTION & TESTING	\$.00	8025.2000	ICC - TRUCKING	\$14,375.00
8025.2200	ICC - ELECTRIC LOGGING / PERFORATING	\$492,476.25	8025.2300	ICC - COMPLETION FLUIDS	\$10,000.00
8025.2400	ICC - CASING CREW AND TOOLS	\$.00	8025.2500	ICC - WELL STIMULATION/FRACTUR	\$2,608,020.00
8025.2600	ICC - CONTRACT LABOR/ROUSTABOUT	\$15,000.00	8025.3000	ICC - WATER HANDLING	\$128,571.43
8025.3100	ICC - WELLHEAD/FRACTREE REPAIR	\$40,000.00	8025.3200	ICC - FISHING TOOLS & SERVICES	\$.00

Received by OCD: 7/18/2023 4:47:25 PM

•

000E 2200	ICC - COMMUNICATIONS	¢ 00	802E 2400	ICC RENTAL FOURMENT	¢196 679 00
8025.3300	ICC - WELLSITE SUPERVISION	\$.00	8025.3400 8025.3600	ICC - RENTAL EQUIPMENT ICC - SUPERVISION/ENGINEERING	\$186,678.00
8025.3700	ICC - SAFETY / ENVIRONMENTAL	\$15,000.00	8025.3800	ICC - OVERHEAD	\$10,000.00
8025.4000	ICC - WELL CONTROL INSURANCE	\$.00	8025.4200		\$.00
8025.3050	ICC - SOURCE WATER	\$230,571.43	8025.4400	ICC - COMPANY LABOR	\$.00
Account	Description	Total (\$)	Account	Description	Total (\$)
8030.1000	TCC - CASING - PRODUCTION		8030.1600	TCC - PROD LINER & EQUIPMENT	
8030.1700	TCC - PACKER/DOWNHOLE TOOLS		8030.2000	TCC - WELLHEAD EQUIPMENT	\$47,250.00
Account	Description	Total (\$)	Account	Description	Total (\$)
8035.1400	FAC - ROAD LOCATIONS PITS	\$41.666.67	8035.1600	FAC - TRANSPORTATION TRUCKING	\$5,000.00
8035.2200	FAC - CONTRACT LABOR / ROUSTAB	\$91,666.67	8035.2400	FAC - SUPERVISION	\$5,833.33
8035.2700	FAC - P-LINE F-LINE LINEPIPE	\$.00	8035.2900	FAC - TANK BATTERY	\$70,000.00
8035.3000	FAC - HEATER TREATER/SEPERATOR	\$135,608.33	8035.3200	FAC - VALVES FITTINGS & PIPE	\$108,333.33
8035.3300	FAC - CIRCULATING TRNSFER PUMP	\$7,500.00	8035.3400	FAC - METER & LACT	\$70,000.00
8035.3600	FAC - ELECTRICAL	\$55,000.00	8035.3700	FAC - COMM TELEMETRY & AUTOMAT	\$55,000.00
8035.3800	FAC - FLARE/COMBUSTER	\$15,833.33	8035.4500	FAC - CONTINGENCY	\$.00
8035.1300	FAC - SURFACE DAMAGE / ROW	\$5,000.00	8035.1500	FAC - MATERIALS & SUPPLIES	\$.00
8035.1700	FAC - RENTAL EQUIPMENT	\$4,166.67	8035.1800	FAC - FUEL / POWER	\$.00
8035.1900	FAC - WATER DISPOSAL / SWD	\$.00	8035.2000	FAC - WASTE DISPOSAL	\$.00
8035.2100	FAC - INSPECTION & TESTING	\$1,000.00	8035.2300	FAC - FRAC TANK RENTAL	\$.00
8035.2500	FAC - CONSULTING SERVICES	\$.00	8035.2600	FAC - INJECTION PUMP	\$.00
8035.3100	FAC - DEHYDRATOR EQUIPMENT	\$.00	8035.3500	FAC - COMPRESSOR	\$.00
8035.4000	FAC - SAFETY / ENVIRONMENTAL	\$733.33	8035.4100	FAC - OVERHEAD	\$.00
8035.4300	FAC - INSURANCE	\$.00	8035.1310	FAC - PEMANENT EASEMENT	\$.00
8035.4400	FAC - COMPANY LABOR	\$.00			
Account	Description	Total (\$)	Account	Description	Total (\$)
8036.1000	PLN - PERMITS LICENSES ETC	\$.00	8036.1100	PLN - STAKING & SURVEYING	\$.00
8036.1200	PLN - LEGAL TITLE SERVICES	\$.00	8036.1300	PLN - SURFACE DAMAGE / ROW	\$5,000.00
8036.1310	PLN - PEMANENT EASEMENT	\$.00	8036.1400	PLN - ROAD LOCATIONS PITS	\$.00
8036.1500	PLN - MATERIALS & SUPPLIES	\$.00	8036.1600	PLN - TRANSPORTATION TRUCKING	\$.00
8036.1700	PLN - RENTAL EQUIPMENT	\$.00	8036.1900	PLN - WATER DISPOSAL / SWD	\$.00
8036.2000	PLN - WASTE DISPOSAL	\$.00	8036.2100	PLN - INSPECTION & TESTING	\$.00
8036.2200	PLN - CONTRACT LABOR	\$.00	8036.2300	PLN - FRAC TANK RENTAL	\$.00
8036.2400	PLN - SUPERVISION	\$.00	8036.2500	PLN - CONSULTING SERVICES	\$.00
8036.2700		\$.00	8036.2800	PLN - FLOWLINE	\$40,000.00
8036.2900		\$.00	8036.3000	PLN - SEPARATOR / SCRUBBER PLN - VALVES FITTINGS & PIPE	\$.00
8036.3300	PLN - TREATING EQUIPMENT PLN - PUMP	\$.00	8036.3400	PLN - VALVES FITTINGS & PIPE PLN - METER	\$.00
8036.3500	PLN - COMPRESSOR	\$.00	8036.3400	PLN - METER PLN - ELECTRICAL SUPPLIES	\$.00
8036.3610	PLN - POWER DISTRIBUTION MATERIAL	\$.00	8036.3620	PLN - POWER DISTRIBUTION LABOR	\$.00
8036.3700	PLN - AUTOMATION	\$.00	8036.4000	PLN - SAFETY / ENVIRONMENTAL	\$.00
8036.4300	PLN - INSURANCE	\$.00	8036.4400	PLN - COMPANY LABOR	\$.00
8036.4500	PLN - CONTINGENCY	\$.00			
Account	Description	Total (\$)	Account	Description	Total (\$)
8040.1100	IFC - ROADS LOCATIONS / PITS	\$.00	8040.1200	IFC - COMPLETION RIG	\$30,000.00
8040.1400	IFC - WIRELINE OPEN/CASED HOLE	\$.00	8040.1500	IFC - FUEL / POWER	\$.00
8040.1600	IFC - COILED TUBING	\$.00	8040.1700	IFC - CEMENTING & SERVICES	\$.00
8040.1899	IFC - FRAC WATER RECOVERY	\$250,000.00	8040.1900	IFC - INSPECTION & TESTING	\$5,000.00
8040.2000	IFC - TRUCKING/VACUUM/TRANSP	\$20,000.00	8040.2200	IFC - ELECTRIC LOGGING/PERFORATING	\$.00
8040.2300	IFC - COMPLETION FLUID	\$20,000.00	8040.2400	IFC - CASING CREW AND TOOLS	\$.00
8040.2600	IFC - CONTRACT LABOR/ROUSTABOUT	\$20,000.00	8040.2800	IFC - MATERIAL & SUPPLIES	\$.00
8040.2900	IFC - WELL TESTING / FLOWBACK	\$150,000.00	8040.3100	IFC - WELLHEAD/FRAC TREE REPAIR	\$.00
8040.3200	IFC - FISHING TOOLS & SERVICES	\$.00	8040.3400	IFC - RENTAL EQUIPMENT	\$50,000.00
8040.3500	IFC - WELLSITE SUPERVISION	\$20,000.00	8040.3700	IFC - SAFETY / ENVIRONMENTAL	\$5,000.00
8040.4200	IFC - CONTINGENCY	\$.00	8040.4400	IFC - COMPANY LABOR	\$.00
8040.4500	IFC - SWABBING	\$.00	8040.2500	IFC - WELL STIMULATION/FRACTURE	\$.00
Account	Description	Total (\$)	Account	Description	Total (\$)
8045.1100	TFC - TUBING	\$120,000.00	8045.1200	TFC - SUCKER RODS & ACCESSORY	\$.00
8045.1300	TFC - DOWNHOLE ARTIFICIAL LIFT EQPT	\$25,000.00	8045.1500	TFC - SUBSURFACE PUMPS	\$.00
8045.1600	TFC - PROD LINER & EQUIPMENT	\$.00	8045.1700	TFC - PACKER/DOWNHOLE TOOLS	\$10,000.00
8045.1900	TFC - PUMPING UNITS /SURFACE LIFT EQUIPMENT	\$.00	8045.2000	TFC - WELLHEAD EQUIPMENT	\$40,000.00
001011000					
8045.2500	TFC - VALVES / CONNECTIONS / FITINGS	\$80,000.00	8045.3100	TFC - MEASURMENT EQUIPMENT	\$30,000.00
	TFC - VALVES / CONNECTIONS / FITINGS TFC - COMM, TELEMETRY & AUTOMATION	\$80,000.00	8045.3100 8045.3400	TFC - MEASURMENT EQUIPMENT TFC - CONTRACTOR LABOR INSTALL	\$30,000.00

Koala Communication Timeline

March 2023 – Initial proposals sent for the Koala Wells

March - July 2023 – Exchanged correspondence and phone calls with various parties providing JOA drafts, interest calculations, and overall development plan updates.

July 2023 – Provided Great Western Drilling their interest and a copy of the requested JOA, have not received feedback or signatures to date. Provided Pocahontas Oil a copy of the JOA. They submitted paperwork intended to participate but have not signed the JOA to date.

July 17, 2023 – Rutter and Wilbanks submitted their executed copy of the JOA

July 2023 to present – Several parties have not responded to the proposals that were received or were planning to participate via the pooling order.

Colgate Production, LLC Case No. 23645 Exhibit A-5

STATE OF NEW MEXICO DEPARTMENT OF ENERGY, MINERALS AND NATURAL RESOURCES OIL CONSERVATION DIVISION

APPLICATION OF COLGATE PRODUCTION, LLC FOR COMPULSORY POOLING, EDDY COUNTY, NEW MEXICO.

CASE NO. 23640 - 23643

APPLICATION OF COLGATE PRODUCTION, LLC FOR COMPULSORY POOLING, EDDY COUNTY, NEW MEXICO.

CASE NO. 23644 & 23645

SELF-AFFIRMED STATEMENT OF CHRISTOPHER CANTIN

I am a geologist with Permian Resources Operating, LLC ("Permian Resources").
 I am over 18 years of age, have personal knowledge of the matters addressed herein, and am competent to provide this Self-Affirmed Statement.

2. I am familiar with the geological matters that pertain to the above-referenced case.

3. **Exhibit B-1** is a regional locator map that identifies the Koala project area, in proximity to the Capitan Reef within the Delaware Basin, for the Bone Spring & Wolfcamp horizontal spacing units that are the subject of these applications.

4. Exhibit B-2 is a cross section location map for the proposed horizontal spacing units within the Bone Spring formation. The approximate wellbore paths for the proposed Koala **9 Fed Com 111H-114H, Koala 9 Fed Com 121H-124H, and Koala 9 Fed Com 131H-134H** wells ("Wells") are represented by black dashed lines. Existing producing wells in the targeted interval are represented by solid lines. This map identifies the cross-section running from A-A' with the cross-section wells' names and a black line in proximity to the proposed Wells. The individual spacing units are outlined in blue boxes and are identified with their respective case numbers.

Colgate Production, LLC Case No. 23645 Exhibit B Received by OCD: 7/18/2023 4:47:25 PM

5. **Exhibit B-3** is a Subsea Structure map on the First Bone Spring formation in TVD subsea with a contour interval of 50 ft. The map identifies the approximate wellbore paths for the proposed First Bone Spring Wells with a Black dashed line. It also identifies the location of the cross-section running from A-A' in proximity to the proposed Wells. The data points are indicated by red triangles. The map demonstrates the formation is gently dipping to the east-southeast in this area. I do not observe any faulting, pinch-outs, or geologic impediments to developing the targeted intervals with horizontal wells.

6. **Exhibit B-4** is a Subsea Structure map on the Base of the Second Bone Spring formation in TVD subsea with a contour interval of 50 ft. The map identifies the approximate wellbore paths for the proposed Second Bone Spring Wells with an orange dashed line. It also identifies the location of the cross-section running from A-A' in proximity to the proposed Wells. The data points are indicated by red triangles. The map demonstrates the formation is gently dipping to the east-southeast in this area. I do not observe any faulting, pinch-outs, or geologic impediments to developing the targeted intervals with horizontal wells.

7. **Exhibit B-5** is a Subsea Structure map on the Third Bone Spring formation in TVD subsea with a contour interval of 50 ft. The map identifies the approximate wellbore paths for the proposed Third Bone Spring Wells with a red dashed line. It also identifies the location of the cross-section running from A-A' in proximity to the proposed Wells. The data points are indicated by red triangles. The map demonstrates the formation is gently dipping to the east-southeast in this area. I do not observe any faulting, pinch-outs, or geologic impediments to developing the targeted intervals with horizontal wells.

8. **Exhibit B-6** identifies two wells penetrating the targeted intervals I used to construct a stratigraphic cross-section from A to A' using the representative wells identified on

Exhibit B-2. It contains gamma ray, resistivity, and porosity logs. The cross section is oriented from west to east and is flattened on top of the Wolfcamp formation. The proposed landing zones for the Wells are labeled on the exhibit. The approximate well-paths for the proposed Wells are indicated by dashed lines to be drilled from east to west across the units. This cross-section demonstrates the target intervals are continuous across the Unit.

9. **Exhibit B-7** is a gun barrel diagram that shows the Koala 9 Fed Com 111H-114H, Koala 9 Fed Com 121H-124H, and Koala 9 Fed Com 131H-134H wells in the Bone Spring formation. The individual spacing units are outlined in blue boxes and include their respective case numbers.

10. Exhibit B-8 is a cross section location map for the proposed horizontal spacing units within the Wolfcamp formation. The approximate wellbore paths for the proposed Koala 9 Fed Com 201H-204H wells ("Wells") are represented by black dashed lines. Existing producing wells in the targeted interval are represented by solid lines. This map identifies the cross-section running from A-A' with the cross-section wells name and a black line in proximity to the proposed Wells. The individual spacing units are outlined in blue boxes and include their respective case numbers.

11. **Exhibit B-9** is a Subsea Structure map on the Wolfcamp formation in TVD subsea with a contour interval of 50 ft. The map identifies the approximate wellbore paths for the proposed Wolfcamp Wells with a purple dashed line. It also identifies the location of the cross-section running from A-A' in proximity to the proposed Wells. The data points are indicated by red triangles. The map demonstrates the formation is gently dipping to the east-southeast in this area. I do not observe any faulting, pinch-outs, or geologic impediments to developing the targeted intervals with horizontal wells. 12. **Exhibit B-10** identifies two wells penetrating the targeted interval I used to construct a stratigraphic cross-section from A to A' using the representative wells identified on Exhibit B-8. It contains gamma ray, resistivity, and porosity logs. The cross section is oriented from west to east and is flattened on top of the Wolfcamp formation. The proposed landing zone for the wells are labeled on the exhibit. The approximate well-paths for the proposed Wells are indicated by dashed lines to be drilled from east to west across the units. This cross-section demonstrates the target intervals are continuous across the Unit.

13. **Exhibit B-11** is a gun barrel diagram that shows the Koala 9 Fed Com 201H-204H wells in the Wolfcamp formation. The individual spacing units are outlined in blue boxes and include their respective case numbers.

14. In my opinion, a lay down orientation for the Wells is appropriate to properly develop the subject acreage because of consistent rock properties throughout the units and is the preferred fracture orientation in this portion of the trend.

15. Based on my geologic study of the area, the targeted interval underlying the units is suitable for development by horizontal wells and the tracts comprising the units will contribute more or less equally to the production of the Wells.

16. In my opinion, the granting of Colgate's application will serve the interests of conservation, the protection of correlative rights, and the prevention of waste.

17. The exhibits attached hereto were either prepared by me or under my supervision or were compiled from company business records.

18. I understand this Self-Affirmed Statement will be used as written testimony in this case. I affirm my testimony above is true and correct and is made under penalty of perjury under

the laws of the State of New Mexico. My testimony is made as of the date identified next to my signature below.

in

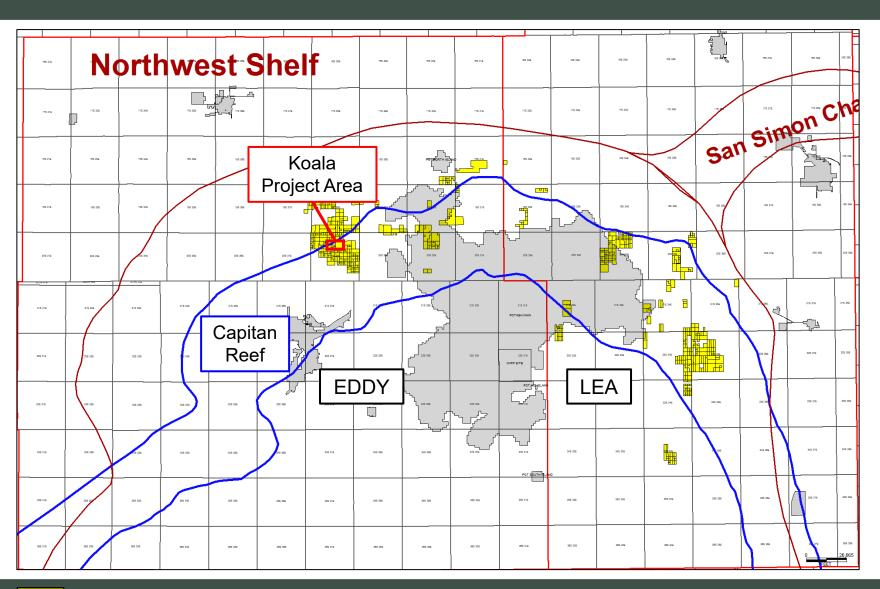
Christopher Cantin

07/17/2023 Date

Received by OCD: 7/18/2023 4:47:25 PM

Regional Locator Map Koala 9 Fed Com

Colgate Production, LLC Case No. 23645 Exhibit B-1





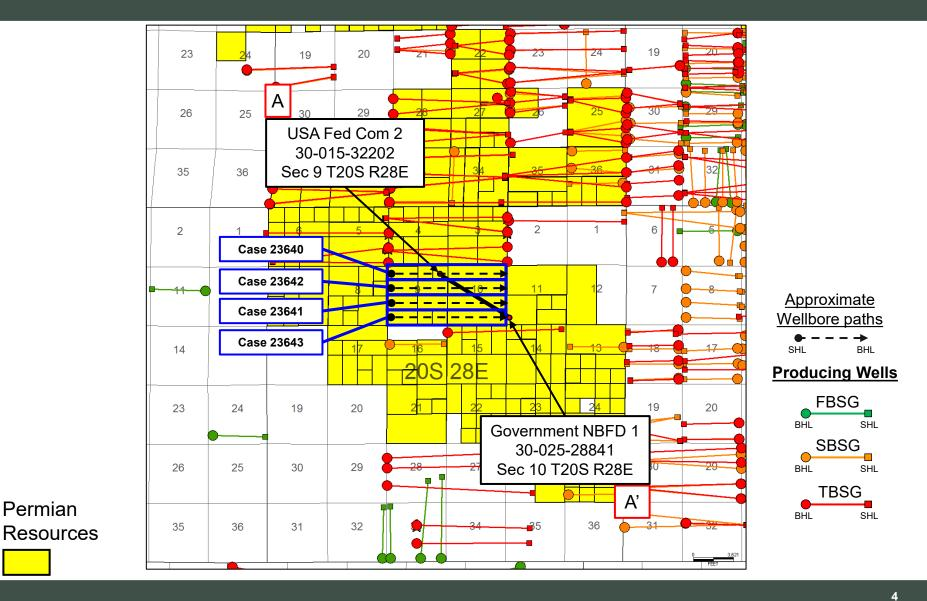


Koala Bone Spring

Cross-Section Locator Map Koala 9 Fed Com Bone Spring

Colgate Production, LLC Case No. 23645 Exhibit B-2



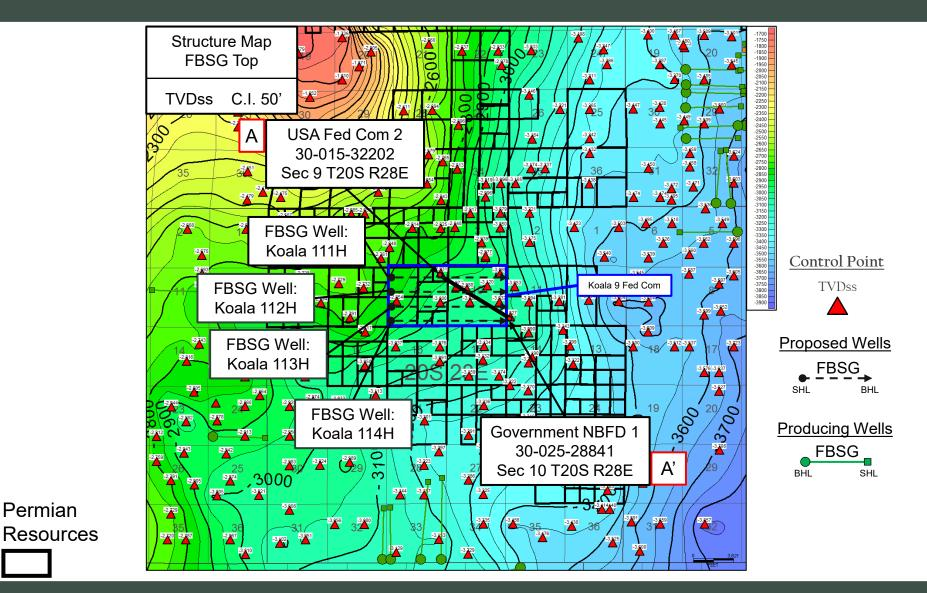


Released to Imaging: 7/18/2023 4:50:52 PM

First Bone Spring – Structure Map Koala 9 Fed Com 111H, 112H, 113H and 114H

Colgate Production, LLC Case No. 23645 **Exhibit B-3**

Page 37 of 135



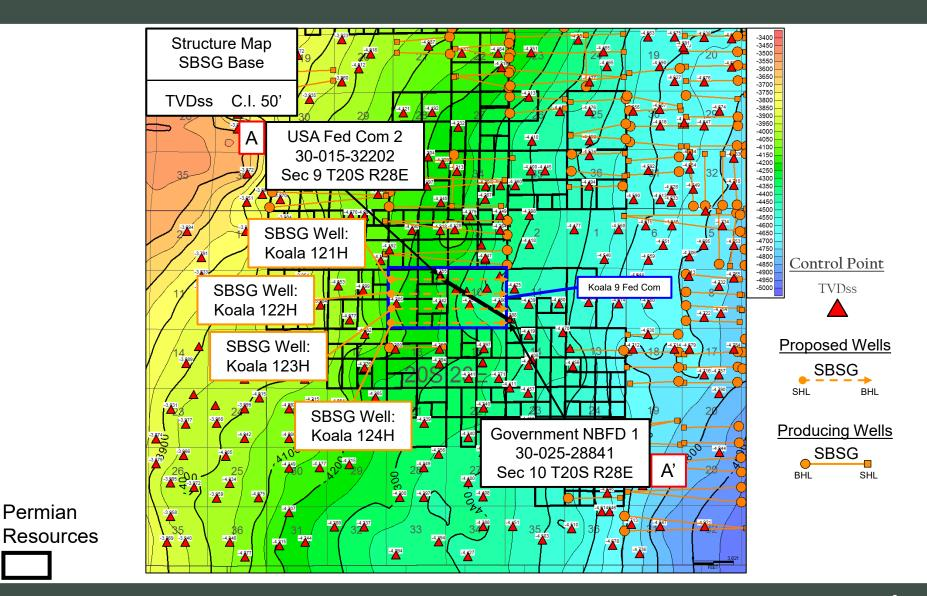
Released to Imaging: 7/18/2023 4:50:52 PM

Permian

Second Bone Spring – Structure Map Koala 9 Fed Com 121H, 122H, 123H, 124H

Colgate Production, LLC Case No. 23645 **Exhibit B-4**

Page 38 of 135

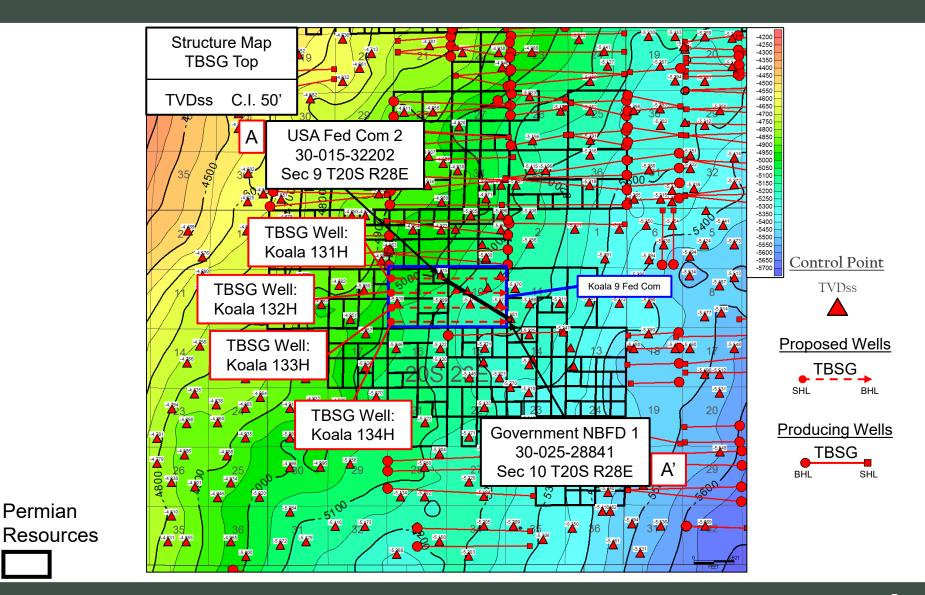


Permian

Third Bone Spring – Structure Map Koala 9 Fed Com 131H, 132H, 133H & 134H

Colgate Production, LLC Case No. 23645 Exhibit B-5

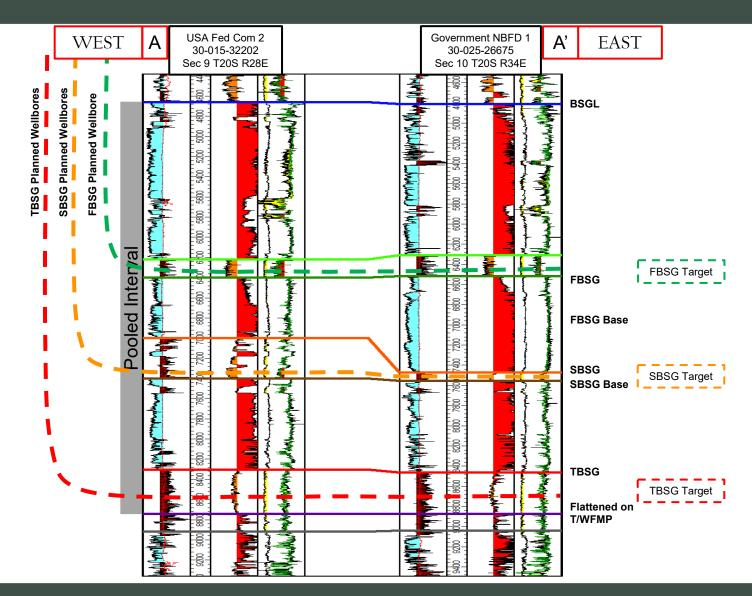




Stratigraphic Cross-Section A-A' Koala 9 Fed Com Bone Spring

Colgate Production, LLC Case No. 23645 Exhibit B-6

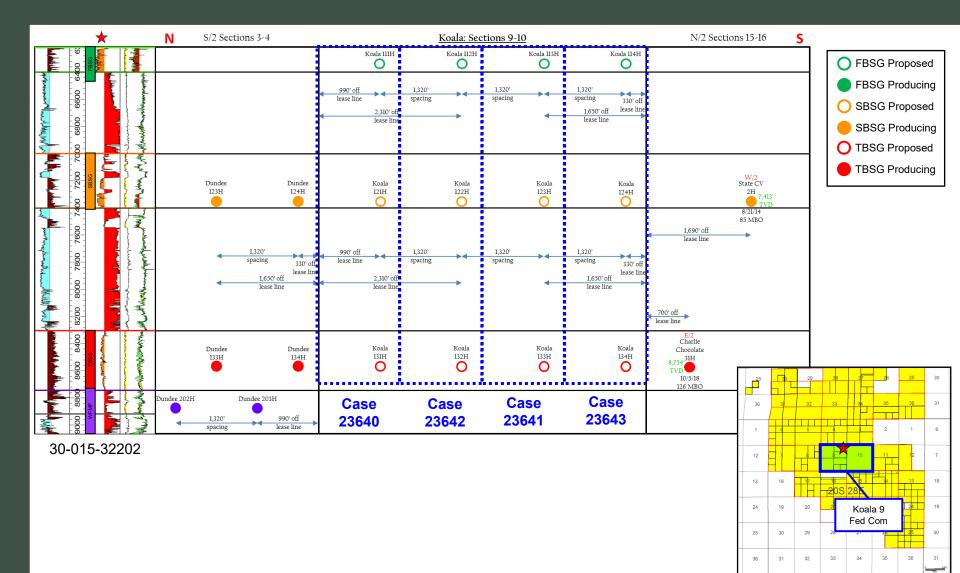




Gun Barrel Development Plan Koala 9 Fed Com Bone Spring

Colgate Production, LLC Case No. 23645 Exhibit B-7

Page 41 of 135



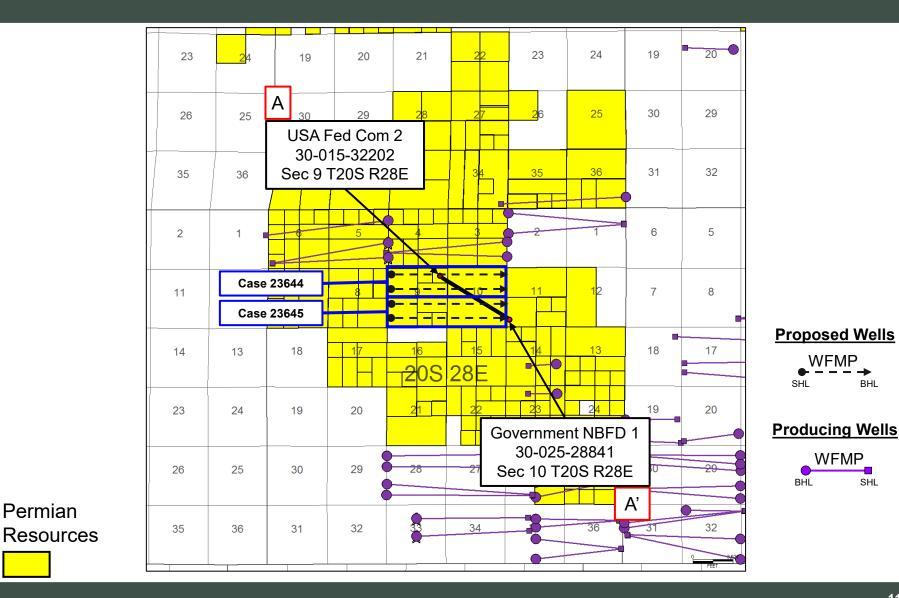


Koala Wolfcamp

Cross-Section Locator Map Koala 9 Fed Com Wolfcamp

Colgate Production, LLC Case No. 23645 **Exhibit B-8**





Permian

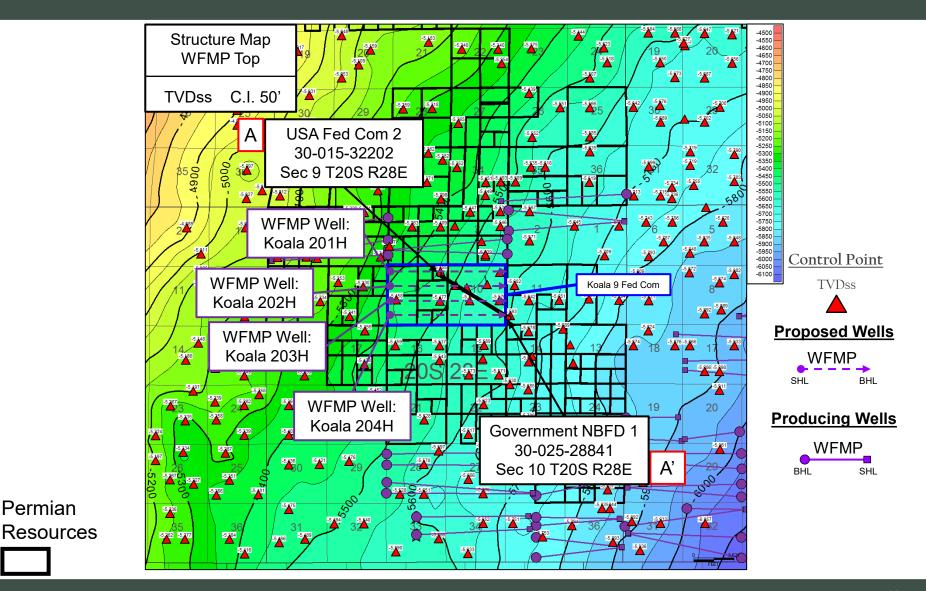
BHL

SHL

Wolfcamp – Structure Map Koala 9 Fed Com 201H, 202H, 203H & 204H

Colgate Production, LLC Case No. 23645 **Exhibit B-9**

Page 44 of 135

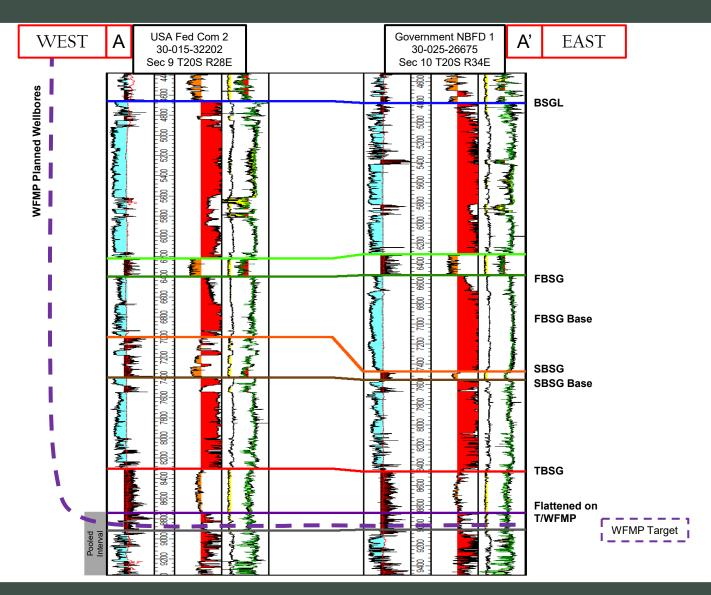


Permian

Received by OCD: 7/18/2023 4:47:25 PM

Stratigraphic Cross-Section A-A' Koala 9 Fed Com Wolfcamp

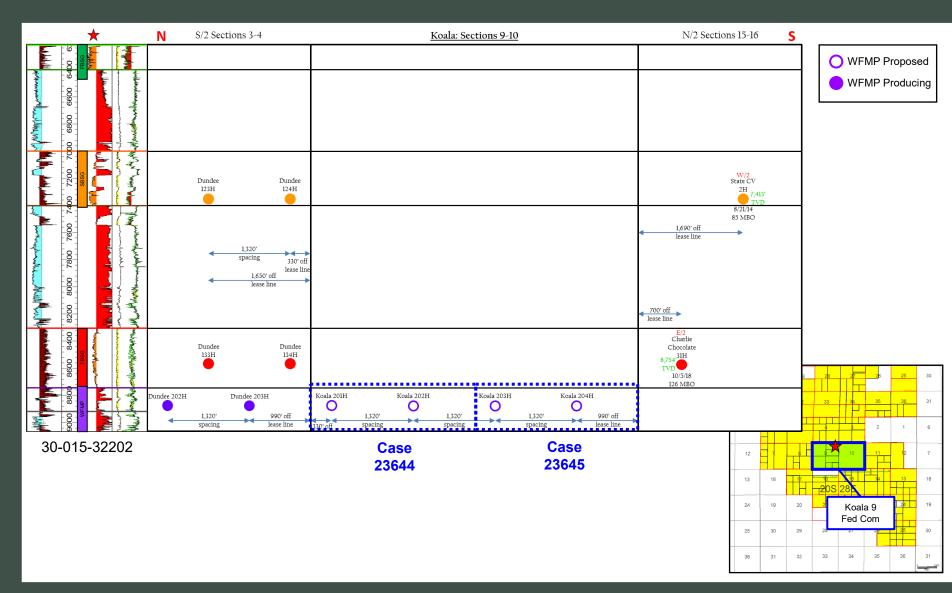
Colgate Production, LLC Case No. 23645 Exhibit B-10 Page 45 of 135



Gun Barrel Development Plan Koala 9 Fed Com Bone Spring

Colgate Production, LLC Case No. 23645 Exhibit B-11





APPLICATION OF COLGATE PRODUCTION, LLC FOR COMPULSORY POOLING, EDDY COUNTY, NEW MEXICO.

CASE NO. 23645

SELF-AFFIRMED STATEMENT OF DANA S. HARDY

1. I am attorney in fact and authorized representative of Colgate Production, LLC, the Applicant herein.

2. I am familiar with the Notice Letter attached as **Exhibit C-1** and caused the Notice Letter, along with the Application in this case, to be sent to the parties set out in the chart attached

as Exhibit C-2.

3. Exhibit C-2 also provides the date each Notice Letter was sent and the date each return was received.

4. Copies of the certified mail green cards and white slips are attached as Exhibit C-3 as supporting documentation for proof of mailing and the information provided on Exhibit C-2.

5. On July 6, 2023, I caused a notice to be published to all interested parties in the Carlsbad Current Argus. An Affidavit of Publication from the Legal Clerk of the Carlsbad Current Argus, along with a copy of the notice publication, is attached as **Exhibit C-4**.

6. I understand this Self-Affirmed Statement will be used as written testimony in the subject cases. I affirm that my testimony above is true and correct and it made under penalty of perjury under the laws of the State of New Mexico. My testimony is made as of the date handwritten next to my signature below.

<u>/s/ Dana S. Hardy</u> Dana S. Hardy July 18, 2023 Date

> Colgate Production, LLC Case No. 23645 Exhibit C



HINKLE SHANOR LLP

ATTORNEYS AT LAW P.O. BOX 2068 SANTA FE, NEW MEXICO 87504 505-982-4554 (FAX) 505-982-8623

June 29, 2023

WRITER: Dana S. Hardy, Partner dhardy@hinklelawfirm.com

<u>VIA CERTIFIED MAIL</u> RETURN RECEIPT REQUESTED

RETURIV RECEILT REQUESTED

TO ALL PARTIES ENTITLED TO NOTICE

Re: Case Nos. 23640 - 23645 – Applications of Colgate Production, LLC for Compulsory Pooling, Eddy County, New Mexico.

To whom it may concern:

This letter is to advise you that the enclosed applications were filed with the New Mexico Oil Conservation Division. The hearing will be conducted on **July 20, 2023**, beginning at 8:15 a.m.

Hearings are currently conducted remotely. To participate in the electronic hearing, see the instructions posted on the OCD Hearings website: <u>https://www.emnrd.nm.gov/ocd/hearing-info/</u>. You are not required to attend this hearing, but as an owner of an interest that may be affected by this application, you may appear and present testimony. Failure to appear at that time and become a party of record will preclude you from challenging the matter at a later date.

Pursuant to Division Rule 19.15.4.13.B, a party who intends to present evidence at the hearing shall file a pre-hearing statement and serve copies on other parties, or the attorneys of parties who are represented by counsel, at least four business days in advance of a scheduled hearing, but in no event later than 5:00 p.m. Mountain Time, on the Thursday preceding the scheduled hearing date. The statement must be submitted through the OCD E-Permitting system (https://wwwapps.emnrd.nm.gov/ocd/ocdpermitting/) or via e-mail to ocd.hearing@emnrd.nm.gov and should include: the names of the parties and their attorneys, a concise statement of the case, the names of all witnesses the party will call to testify at the hearing, the approximate time the party will need to present its case, and identification of any procedural matters that are to be resolved prior to the hearing.

Please contact Mark Hajdik, Senior Staff Landman, at 432-257-3886, if you have questions regarding this matter.

Sincerely,

<u>/s/ Dana S. Hardy</u> Dana S. Hardy

Colgate Production, LLC Case No. 23645 Exhibit C-1

PO BOX 10 ROSWELL, NEW MEXICO 88202

(575) 622-6510

FAX (575) 623-9332

7601 JEFFERSON ST NE · SUITE 180 ALBUQUERQUE, NEW MEXICO 87109 505-858-8320 (FAX) 505-858-8321 PO BOX 2068 SANTA FE, NEW MEXICO 87504 (505) 982-4554 FAX (505) 982-8623

Enclosure



HINKLE SHANOR LLP

ATTORNEYS AT LAW P.O. BOX 2068 SANTA FE, NEW MEXICO 87504 505-982-4554 (FAX) 505-982-8623

June 30, 2023

WRITER: Dana S. Hardy, Partner dhardy@hinklelawfirm.com

<u>VIA CERTIFIED MAIL</u> RETURN RECEIPT REQUESTED

TO ALL PARTIES ENTITLED TO NOTICE

Re: Case Nos. 23640 - 23645 – Applications of Colgate Production, LLC for Compulsory Pooling, Eddy County, New Mexico.

To whom it may concern:

This letter is to advise you that the enclosed applications were filed with the New Mexico Oil Conservation Division. The hearing will be conducted on **July 20, 2023**, beginning at 8:15 a.m.

Hearings are currently conducted remotely. To participate in the electronic hearing, see the instructions posted on the OCD Hearings website: <u>https://www.emnrd.nm.gov/ocd/hearing-info/</u>. You are not required to attend this hearing, but as an owner of an interest that may be affected by this application, you may appear and present testimony. Failure to appear at that time and become a party of record will preclude you from challenging the matter at a later date.

Pursuant to Division Rule 19.15.4.13.B, a party who intends to present evidence at the hearing shall file a pre-hearing statement and serve copies on other parties, or the attorneys of parties who are represented by counsel, at least four business days in advance of a scheduled hearing, but in no event later than 5:00 p.m. Mountain Time, on the Thursday preceding the scheduled hearing date. The statement must be submitted through the OCD E-Permitting system (https://wwwapps.emnrd.nm.gov/ocd/ocdpermitting/) or via e-mail to ocd.hearing@emnrd.nm.gov and should include: the names of the parties and their attorneys, a concise statement of the case, the names of all witnesses the party will call to testify at the hearing, the approximate time the party will need to present its case, and identification of any procedural matters that are to be resolved prior to the hearing.

Please contact Mark Hajdik, Senior Staff Landman, at 432-257-3886, if you have questions regarding this matter.

Sincerely,

<u>/s/ Dana S. Hardy</u> Dana S. Hardy

Enclosure

PO BOX 10 ROSWELL, NEW MEXICO 88202 (575) 622-6510 FAX (575) 623-9332 7601 JEFFERSON ST NE · SUITE 180 ALBUQUERQUE, NEW MEXICO 87109 505-858-8320 (FAX) 505-858-8321

APPLICATION OF COLGATE PRODUCTION, LLC FOR COMPULSORY POOLING, EDDY COUNTY, NEW MEXICO.

CASE NO. 23640-45

WI NOTICE LETTER CHART

PARTY	NOTICE LETTER SENT	RETURN RECEIVED
James H. Barnett	06/29/23	Per USPS Tracking
PO Box 4966		(Last Checked 07/12/23):
Midland, TX 79702		
		07/11/23 – Item in transit
		to next facility.
Bonefish, LLC	06/29/23	07/05/23
200 Sunset Road, Ste D		
El Paso, Tx 79922		No signature.
Charles W. Seltzer Trust u/w/o Helen Joy	06/29/23	07/10/23
Seltzer		
5949 Sherry Lane		
Suite 1175		
Dallas, Texas 75225		
Daniel Energy, Inc.	06/29/23	07/06/23
5932 Henslee Ct,		
Granbury, TX, 76049		
Davoil Inc.	06/29/23	07/10/23
6300 Ridglea Pl # 1208		
Fort Worth, TX 76116		
Devon Energy Production Company, LP	06/29/23	07/10/23
333 W Sheridan Ave		
Oklahoma City, OK 73102		
Energen Resources Corporation	06/29/23	Per USPS Tracking
500 W Texas Ave #1200		(Last Checked 07/12/23):
Midland, TX 79701		,
		07/05/23 – Item
		delivered to front desk,
		mailroom, or reception
		area.
Great Western Drilling Ltd.	06/29/23	07/06/23
700 W Louisiana Ave		
Midland, TX 79701		
Lepakast Properties, LP	06/29/23	07/07/23
550 West Texas Avenue Suite 1000		
Midland, Texas 79701		
McVay Drilling Inc interest	06/29/23	07/10/23
subsequently conveyed to Legion,		
Avant & Double Cabin		
401 E Bender Blvd Hobbs, NM 88241	-	

401 E Bender Blvd Hobbs, NM 88241

Colgate Production, LLC Case No. 23645 Exhibit C-2

APPLICATION OF COLGATE PRODUCTION, LLC FOR COMPULSORY POOLING, EDDY COUNTY, NEW MEXICO.

CASE NO. 23640-45

WI NOTICE LETTER CHART

Pocahantas Oil Co., Inc. 4905 Island Dr. Midland, TX, 79707-1411 Attn: Phillip Lawson	06/29/23	07/06/23
Rutter & Wilbanks Corporation Attn: Bill Rutter PO Box 3186 Midland, TX 79702	06/29/23	Per USPS Tracking (Last Checked 07/12/23): 07/07/23 – Item in transit
		to next facility.
Shauna Seltzer Redwine Trust u/w/o	06/29/23	07/10/23
Helen Joy Seltzer		
5949 Sherry Lane		No signature.
Suite 1175		
Dallas, Texas 75225		

APPLICATION OF COLGATE PRODUCTION, LLC FOR COMPULSORY POOLING, EDDY COUNTY, NEW MEXICO.

CASE NO. 23640-45

ORRI NOTICE LETTER CHART

PARTY	NOTICE LETTER SENT	RETURN RECEIVED
V. W. Adams and wife, Joan Adams	06/29/23	07/10/23
42722 N 3RD Ave		
New River, AZ, 85087		
Anna E. Alford	06/29/23	07/10/23
PO Box 1908		
McCombs, MS 39649		
Frances K. Alford	06/29/23	07/10/23
PO Box 1908		
McCombs, MS 39649		
James L. Alford, Jr.	06/29/23	07/10/23
PO Box 489		
McCombs, MS 39649		
John Warner Alford	06/29/23	07/10/23
9 County Road 154		
Oxford, MS, 38655		
Louis Alford, III	06/29/23	07/10/23
PO Box 1908		
McCombs, MS 39649		
Anthracite Energy Partners, LLC	06/29/23	Per USPS Tracking
3921 Tanforan Ave		(Last Checked 07/13/23):
Midland, TX 79707-1427		
		07/06/23 – Item in transit
		to next facility.
Robert J. Behme	06/29/23	Per USPS Tracking
1809 Woodlawn Dr		(Last Checked 07/13/23):
Washington, IN, 47501		
		07/10/23 – Individual
		picked up at post office.
Emily A. Carlisle	06/29/23	07/10/23
PO Box 1908		
McCombs, MS 39649	0.00/20/22	07/07/22
Chi Energy, Inc.	06/29/23	07/06/23
212 N Main St # 212		
Midland, TX 79701	0.6/20/22	07/07/22
Chi Energy, Inc. f/b/o Chi Royalty Pool	06/29/23	07/06/23
212 N Main St # 212		
Midland, TX 79701		

APPLICATION OF COLGATE PRODUCTION, LLC FOR COMPULSORY POOLING, EDDY COUNTY, NEW MEXICO.

CASE NO. 23640-45

ORRI NOTICE LETTER CHART

Colburn Oil, LP 2612 Hughes St	06/29/23	Per USPS Tracking (Last Checked 07/13/23):
Midland, TX 79705-6124		07/06/23 – Item in transit
		to next facility.
Gene H. Davis	06/29/23	07/07/23
2000 E 12th Ave Unit 31		
Denver, CO, 80206	0.6/00/00	No signature.
Elizabeth S. Shelton Living Trust	06/29/23	07/10/23
315 N Orchard LN		
Covington, LA, 70433	0.6/00/00	
Eloise R. Carlisle, Estate	06/29/23	07/11/23
6408 Forest Hills Dr		
Austin, TX, 78746	0.0100.100	0.5/10/00
Estate of Benjamin I. Cooksey	06/29/23	07/13/23
5761 Whitechapel Dr		
Cincinnati, OH, 45236		No signature.
Estate of Katherine E. Carlisle	06/29/23	Per USPS Tracking
431 Carlisle RD		(Last Checked 07/13/23):
Sarah, MS, 38665		
		07/06/23 – Item returned
		to sender.
Estate of Suzanne Mitchell	06/29/23	07/10/23
1509 State St		
Washington, IN, 47501		
Ann E. Lambuth	06/29/23	07/13/23
PO Box 489		
McCombs, MS 39649		
Elise A. Lambuth	06/29/23	Per USPS Tracking
147 Harber St		(Last Checked 07/13/23):
Ridgeland, MS 39157		
		07/06/23 – Delivered to
		individual at the address.
James B. Lambuth	06/29/23	07/10/23
PO Box 489		
McCombs, MS 39649		
John A. Lambuth	06/29/23	07/10/23
PO Box 489		
McCombs, MS 39649		

APPLICATION OF COLGATE PRODUCTION, LLC FOR COMPULSORY POOLING, EDDY COUNTY, NEW MEXICO.

CASE NO. 23640-45

ORRI NOTICE LETTER CHART

Prescott A. Sherman Grandchildren's Trust f/b/o Amy Shelton Murrell 499 Lackland CT Mount Pleasant, SC, 29464	06/29/23	07/14/23
Prescott A. Sherman Grandchildren's Trust f/b/o Cristina Elizabeth Shelton 315 N Orchard LN Covington, LA, 70433	06/29/23	Per USPS Tracking (Last Checked 07/13/23): 07/08/23 – Delivery attempted.
Fred A. Sullivan 418 R St Bedford, IN, 47421	06/29/23	Per USPS Tracking (Last Checked 07/13/23): 07/12/23 – Item in transit to the destination.
Adam C. Swaney PO Box 489 McCombs, MS 39649	06/29/23	07/10/23
Katherine A. Swaney 10106 Dogwood Ave Palm Beach Gardens, FL 33410	06/29/23	07/10/23
Tailwag Resources, LLC 309 W 7th St STE 915 Fort Worth, TX 76102-6903	06/29/23	07/10/23
Russell C. Williams 912 Brett Cabel Rd Washington, IN, 47501	06/29/23	Per USPS Tracking (Last Checked 07/13/23): 07/11/23 – Item returned to sender.
The Wright NM Partners, LP 212 N Main St # 212 Midland, TX 79701	06/29/23	07/06/23

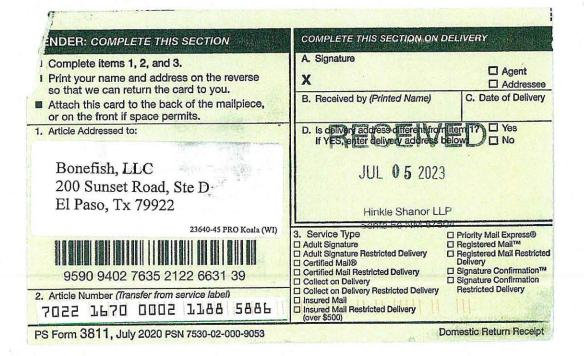
APPLICATION OF COLGATE PRODUCTION, LLC FOR COMPULSORY POOLING, EDDY COUNTY, NEW MEXICO.

CASE NO. 23640-45

RTO NOTICE LETTER CHART

PARTY	NOTICE LETTER SENT	RETURN RECEIVED
Burton Flat Investors, Ltd.	06/30/23	Per USPS Tracking
PO Box 1799		(Last Checked 07/12/23):
Midland, TX 79702		
		07/12/23 – Item in transit
		to the destination.
NRM 84-D Income, Ltd.	06/30/23	Per USPS Tracking
c/o Natural Resource Management		(Last Checked 07/12/23):
Corporation		
2121 San Jacinto Street		07/07/23 – Item in transit
Dallas, TX		to next facility.
NRM Operating Company, LP	06/30/23	Per USPS Tracking
c/o Natural Resource Management		(Last Checked 07/12/23):
Corporation		
2121 San Jacinto Street		07/07/23 – Item in transit
Dallas, TX		to next facility.
Oxy USA Inc.	06/30/23	07/10/23
c/o New Mexico Land Negotiator		
5 Greenway Plaza, Suite 110		
Houston, TX 77046		
Frey N. Rad,	06/30/23	07/10/23
d/b/a Dexter Resources Co.		
PO Box 7015		
Midland, TX 79708		
John R. Seay	06/30/23	07/11/23
2603 Jones Rd Apt 310		
Austin, TX 78745		

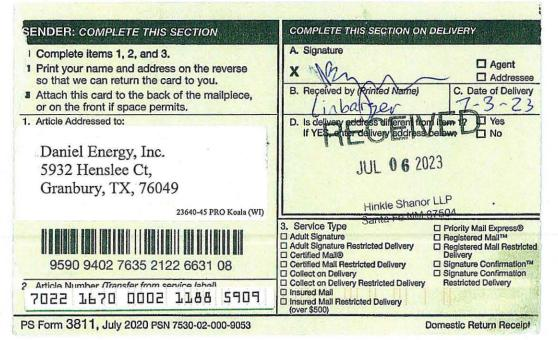
	U.S. Postal Service [™] CERTIFIED MAIL [®] RECEIPT
5886	Domestic Mail Only
2	For delivery information, visit our website at www.usps.com®.
	OFFICIAL USE
-0	Certified Mail Fee
1.1.8.8	Extra Services & Fees (check box, edd fee as appropriate)
	Return Receipt (hardcopy) \$
	Certified Mail Restricted Dalivery
1670 0002	Adult Signature Required \$
-	Adult Signature Restricted Delivery \$
2	\$
무	S Total Postage and Fees
	\$ Sent To
7022	Bonefish LLC
2	S 200 Sunset Road, Ste D El Paso, Tx 79922
	C 23640-45 PRO Koala (WI)
	PS Form 3800, April 2015 PSN 7531-02-000-9047 See Reverse for Instructions

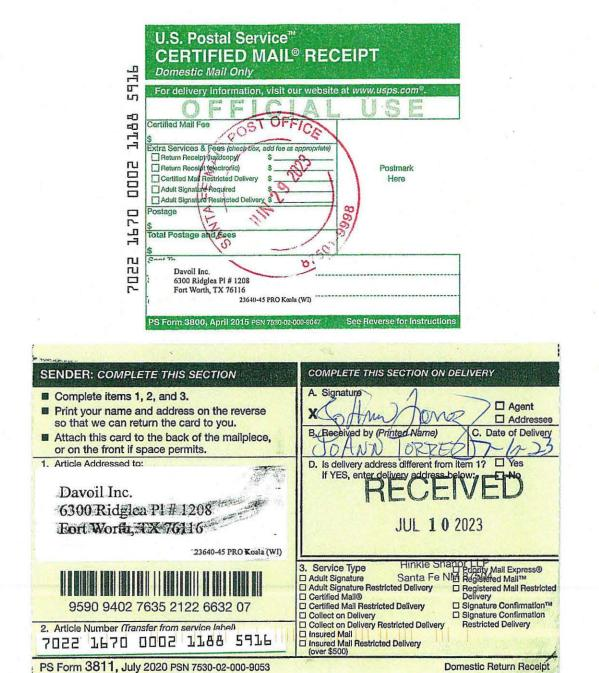


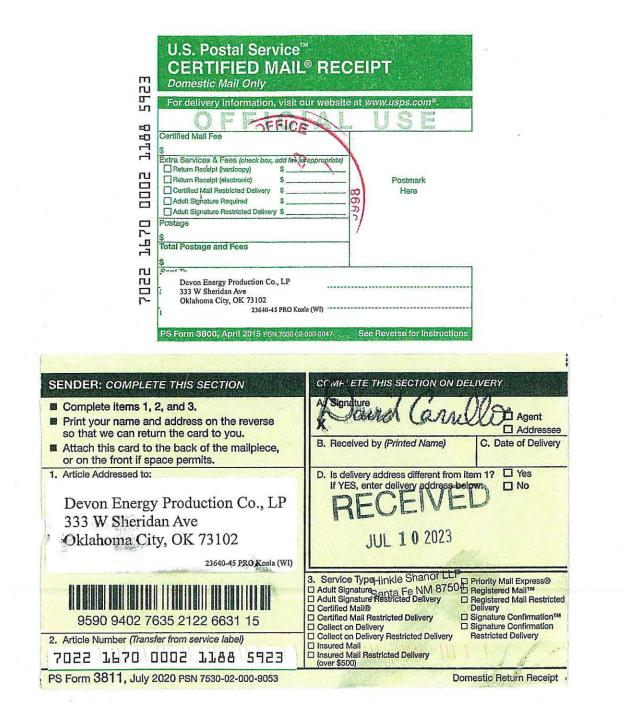
Colgate Production, LLC Case No. 23645 Exhibit C-3

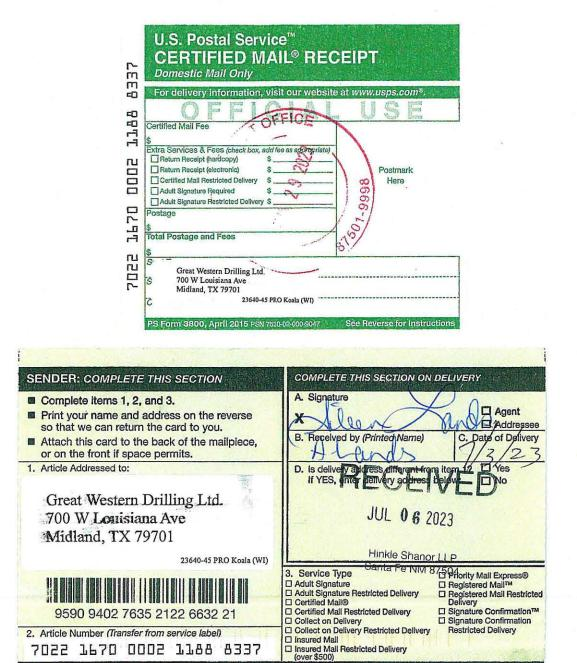








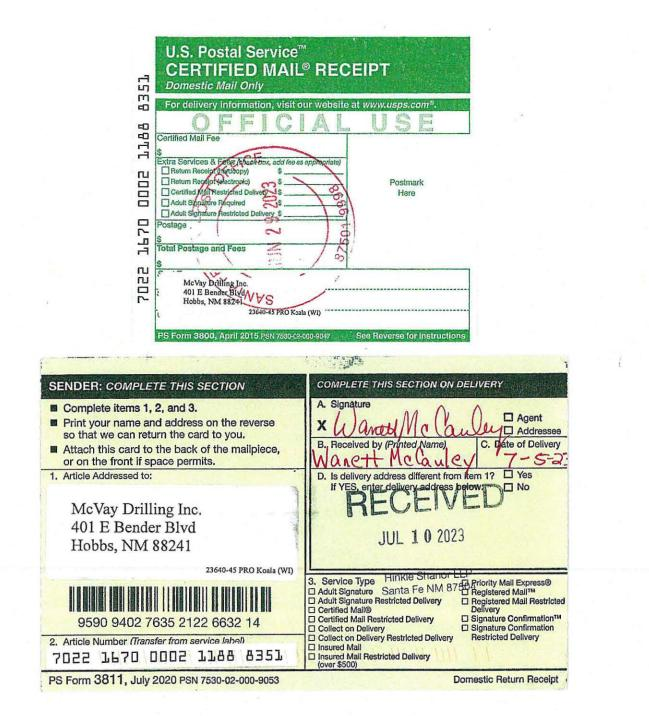




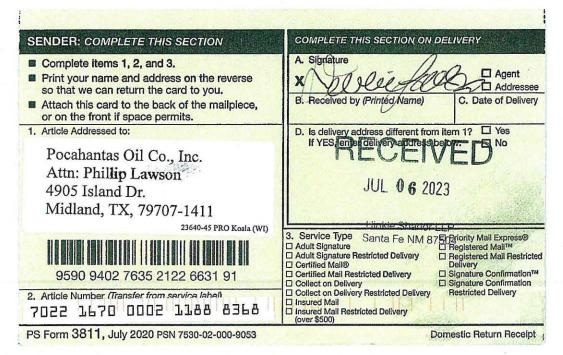
PS Form 3811, July 2020 PSN 7530-02-000-9053

Domestic Return Receipt



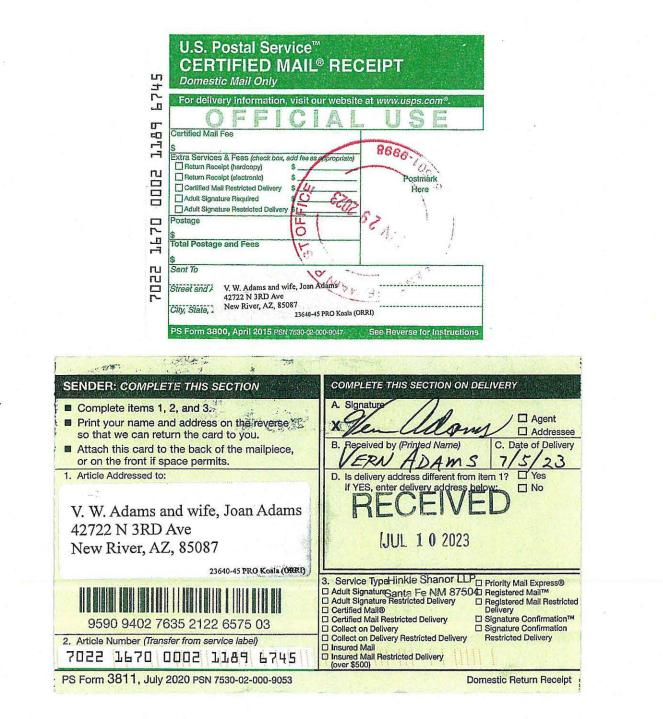


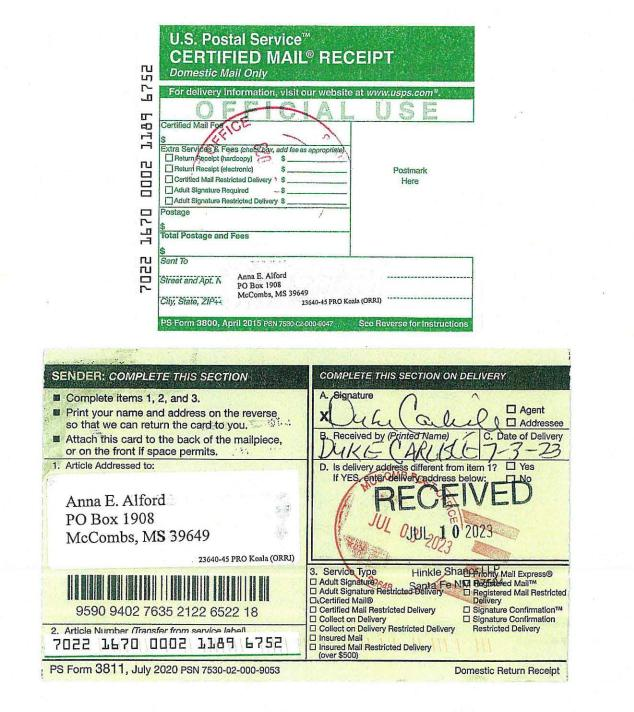


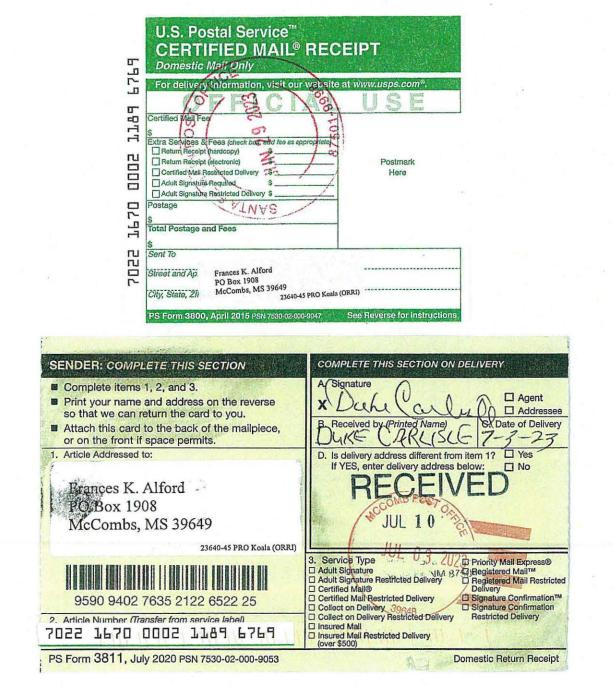


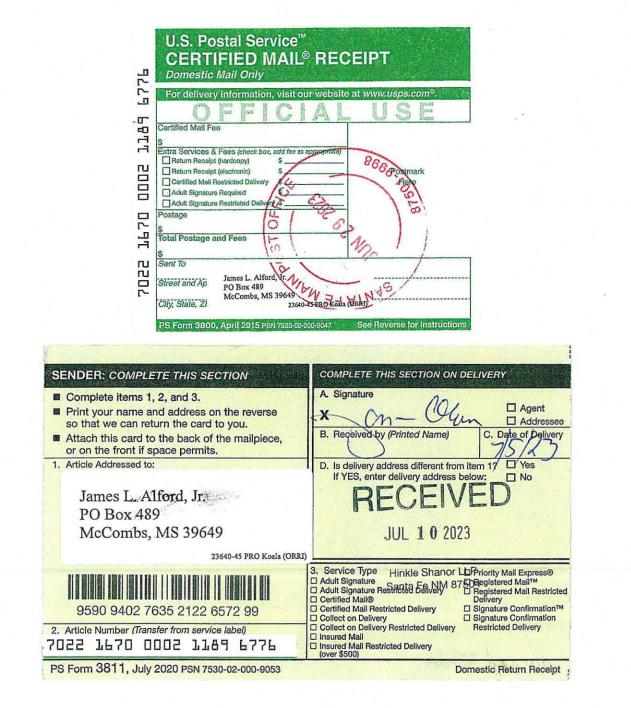


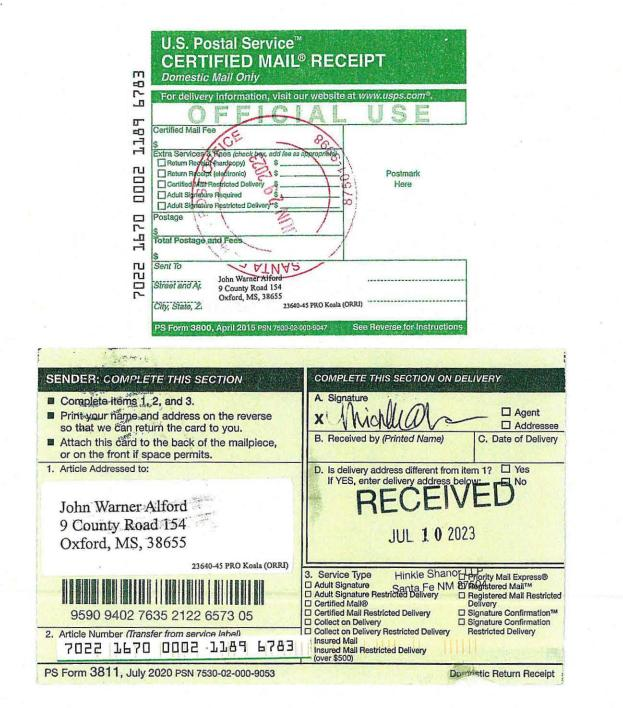


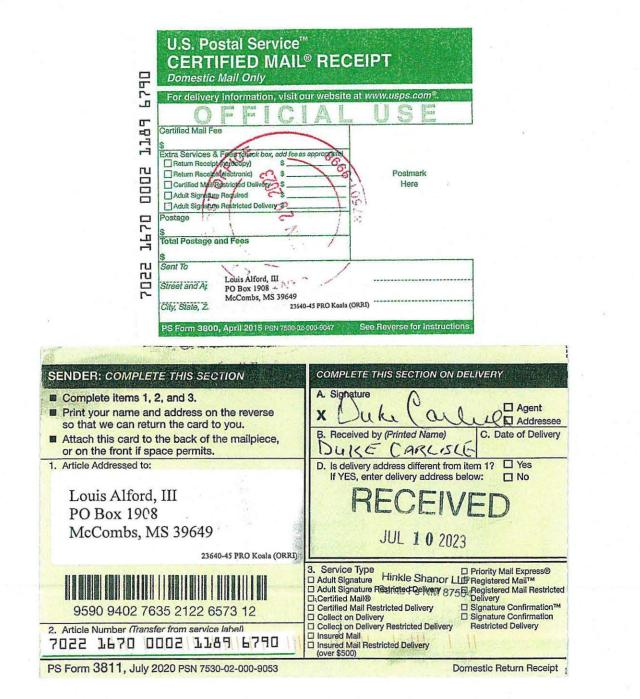


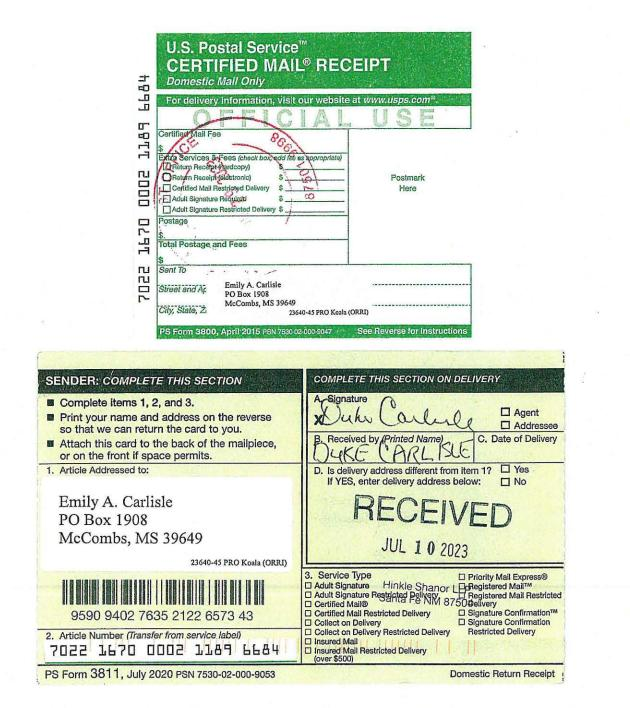






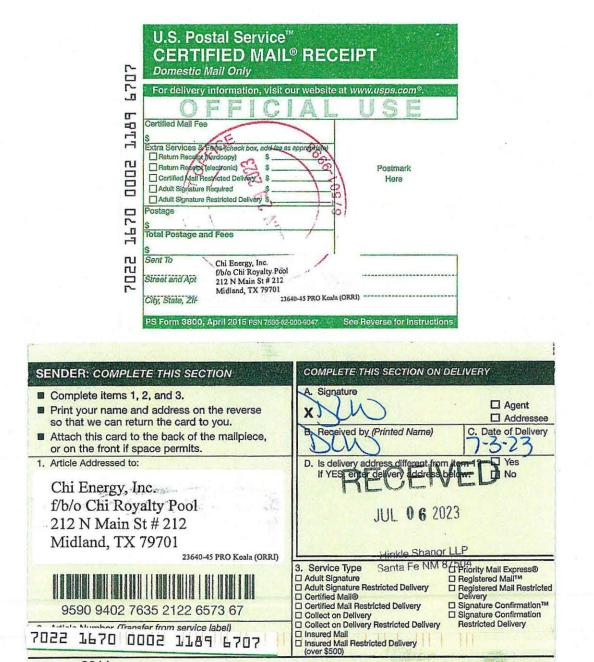






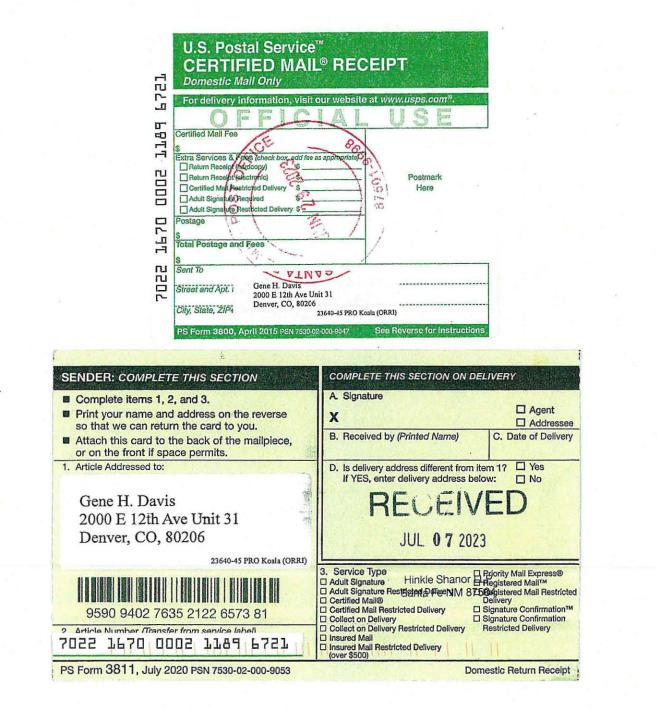


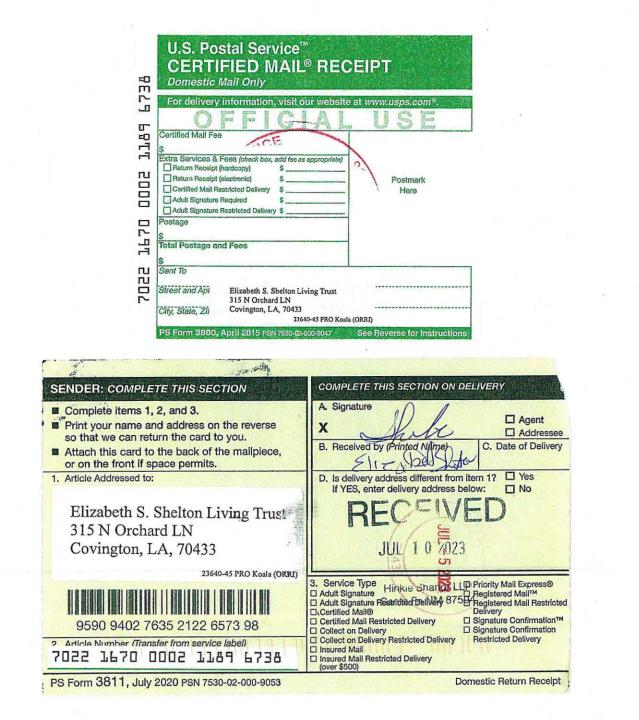




PS Form 3811, July 2020 PSN 7530-02-000-9053

Domestic Return Receipt



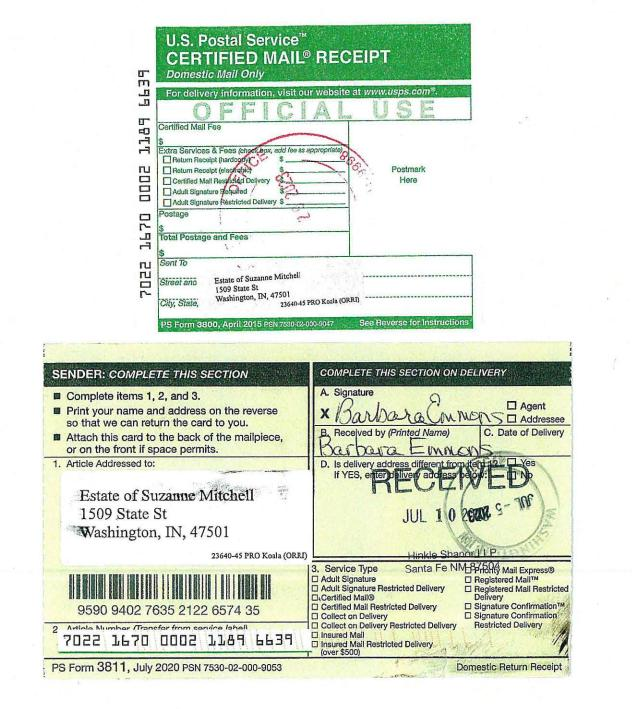


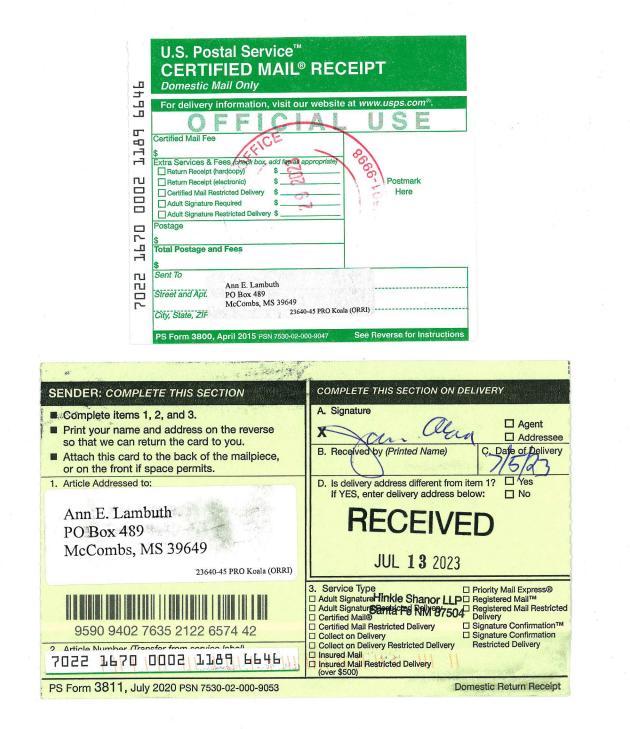


ינחפא פאוו כחחח חכשו	For delivery information, visit or OFFIC Certified Mail Fee \$ Extra Services & Fees (cher bay add fee as Return Receipt (hardcor)) Certified Mail Restricted Delivery Certified Mail Restricted Delivery Adult Signature Required Adult Signature Restricted Delivery Postage	ar website at <i>www.usps.com</i> ®. ALUSE	
 Complete items Print your name a so that we can read the so the so	ETE THIS SECTION 1, 2, and 3. and address on the reverse burn burners and to you.	6 3640-45 PRO Koala (ORRI)	LIVERY
or on the front if 1. Article Addressed to Estate of E 5761 Whit	enjamin I. Cooksey	D. Is delivery address different from its If YES, enter delivery address belo RECEIVE JUL 1 7 2023	em 1? Yes ow: No
7022 J.L.70	7635 2122 6574 11 refer from service label) 0002 1189 4901	Adult Signature Hinkle Shanor LLP Adult Signature Astricted Delivery Certified Mail® Santa Fe MW 87504 Certified Mail Restricted Delivery Collect on Delivery Bestricted Delivery Insured Mail Insured Mail Restricted Delivery (over \$500)	Hegistered Mail Hestricted Delivery Signature Confirmation Mestricted Delivery
PS Form 3811, Jul	y 2020 PSN 7530-02-000-9053	Dom	nestic Return Receipt

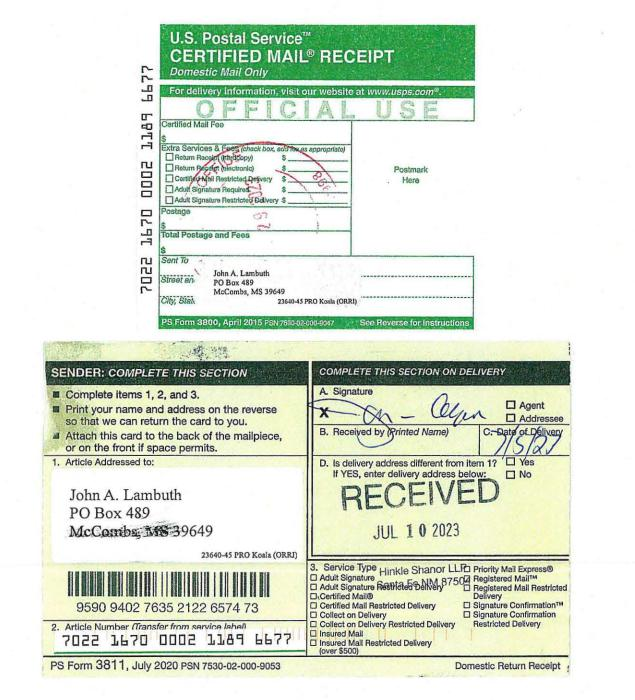
Released to Imaging: 7/18/2023 4:50:52 PM

•

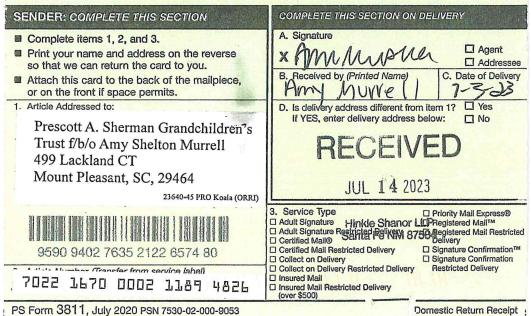




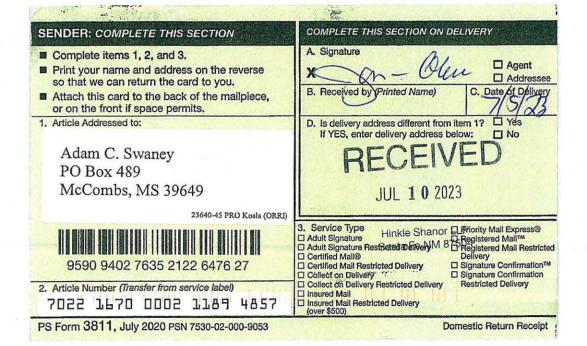


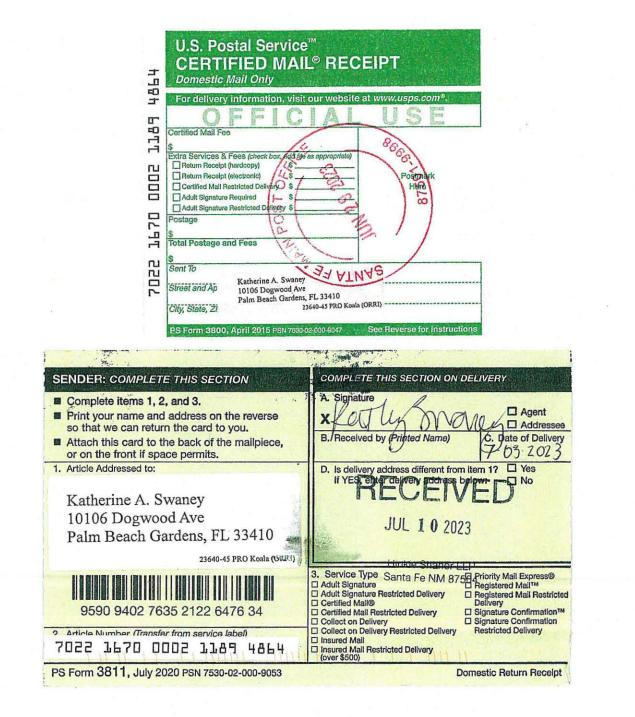




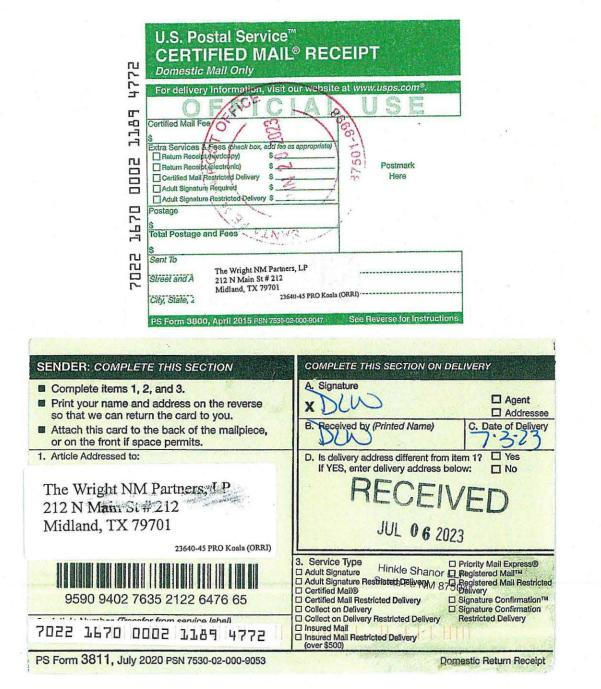


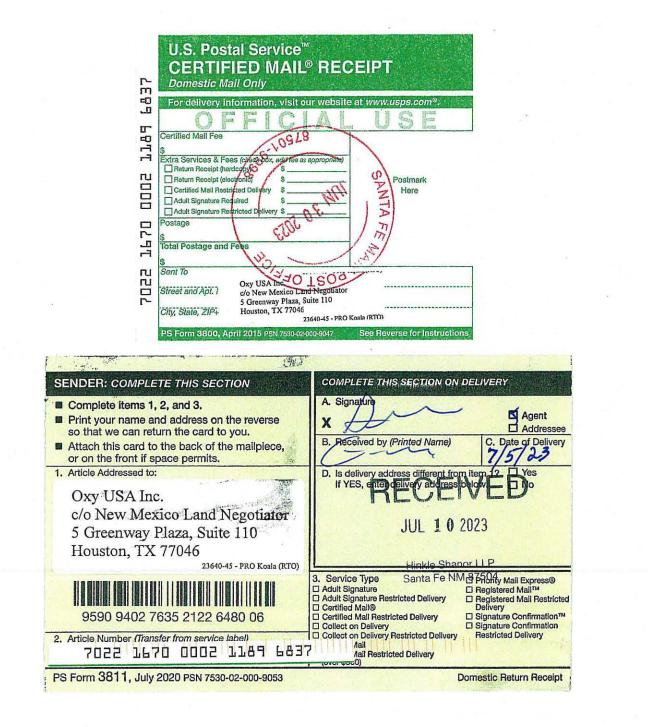
Released to Imaging: 7/18/2023 4:50:52 PM



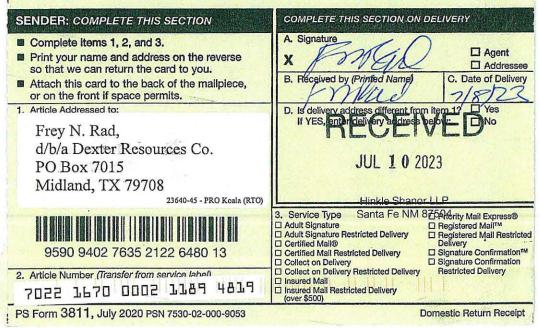


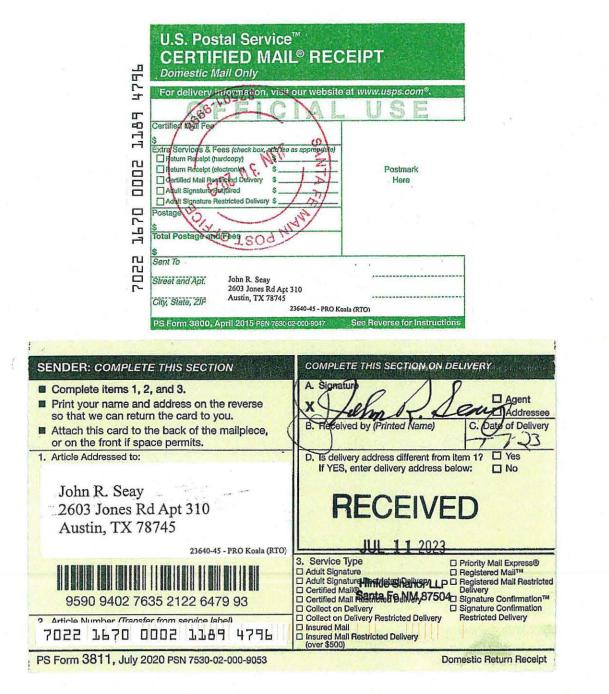












Received by OCD: 7/18/2023 4:47:25 PM

Б	U.S. Postal Service [™] CERTIFIED MAIL [®] RECEIPT Domestic Mail Only OFFICE
1670 0002 1188 5879	For delivery information, visit our website of www.usps.com*. OFFIC USE Certified Mail Fee \$ Beturn Receipt (leadcorne) Beturn Receipt (leadcorne) Certified Mail Restricted Delivery \$ Adult Signature Restricted Delivery \$ Postage \$ Total Postage and Fees
2022	\$ James H. Barnett PO Box 4966 Midland, TX 79702 23640-45 PRO Koala (WI) PS Form 3B00, April 2015 PSN 7580-92-000-9047 See Reverse for Instructions

Tracking Number:

70221670000211885879

Copy Add to Informed Delivery (https://informeddelivery.usps.com/)

Latest Update

Your package is moving within the USPS network and is on track to be delivered to its final destination. It is currently in transit to the next facility.

Get More Out of USPS Tracking:

USPS Tracking Plus[®]

Moving Through Network In Transit to Next Facility July 11, 2023

Arrived at USPS Regional Facility

OKLAHOMA CITY OK DISTRIBUTION CENTER July 8, 2023, 12:37 pm

Insufficient Address

MIDLAND, TX 79704 July 3, 2023, 1:31 pm

Arrived at USPS Regional Facility

MIDLAND TX DISTRIBUTION CENTER July 1, 2023, 7:54 pm

Departed USPS Facility

ALBUQUERQUE, NM 87101 June 30, 2023, 4:00 am

Arrived at USPS Facility

Page 92 of 135

Remove X

eceived	by OCD: 7/18/2023 4:47:25 PM		
	ALBUQUERQUE, NM 87101 June 29, 2023, 10:44 pm		
÷	Hide Tracking History		
	Text & Email Updates		
	USPS Tracking Plus®		
	Product Information		
		See Less 🔨	
Trac	k Another Package		

Enter tracking or barcode numbers

Need More Help?

Contact USPS Tracking support for further assistance.

FAQs

Page 93 of 135

V

 \checkmark

V

Received by OCD: 7/18/2023 4:47:25 PM



Tracking Number:

70221670000211885930

Copy Add to Informed Delivery (https://informeddelivery.usps.com/)

Latest Update

Your item was delivered to the front desk, reception area, or mail room at 10:40 am on July 5, 2023 in MIDLAND, TX 79701.

Get More Out of USPS Tracking:

USPS Tracking Plus[®]

Delivered Delivered, Front Desk/Reception/Mail Room MIDLAND, TX 79701 July 5, 2023, 10:40 am

Redelivery Scheduled for Next Business Day MIDLAND, TX 79701

July 3, 2023, 2:28 pm

In Transit to Next Facility

July 2, 2023

Departed USPS Regional Facility

MIDLAND TX DISTRIBUTION CENTER July 1, 2023, 10:28 pm

Arrived at USPS Regional Facility

MIDLAND TX DISTRIBUTION CENTER July 1, 2023, 7:54 pm

Departed USPS Facility

FAQs >

Remove X

Feedback

ALBUQUERQUE, NM 87101 June 30, 2023, 4:00 am

Arrived at USPS Facility ALBUQUERQUE, NM 87101 June 29, 2023, 10:44 pm

Hide Tracking History

Text & Email Updates	\sim
USPS Tracking Plus®	\checkmark
Product Information	\sim
See Less 🔨	
ack Another Package	

Need More Help?

Contact USPS Tracking support for further assistance.



Tracking Number:

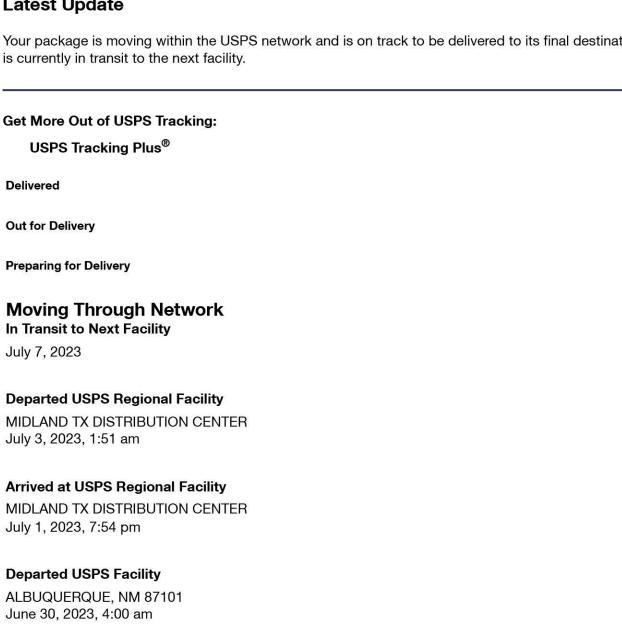
9589071052700104198723

Add to Informed Delivery (https://informeddelivery.usps.com/) Copy

Latest Update

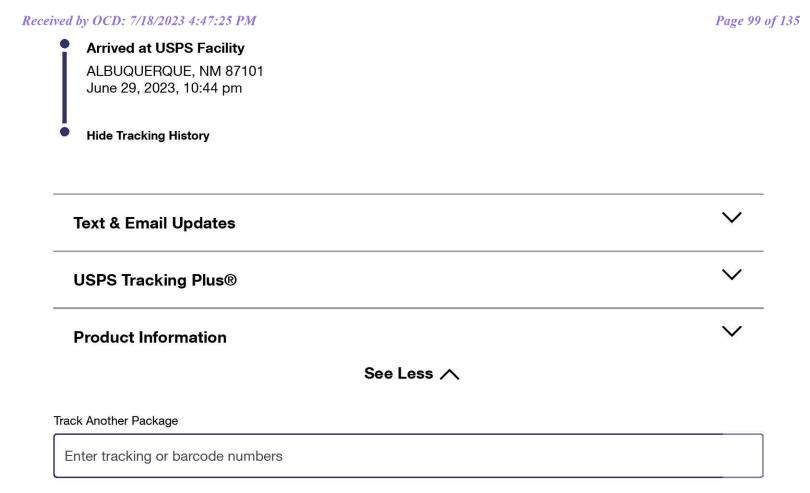
Your package is moving within the USPS network and is on track to be delivered to its final destination. It is currently in transit to the next facility.





Remove X

Feedback



Need More Help?

Contact USPS Tracking support for further assistance.

806	U.S. Postal Service [™] CERTIFIED MAIL [®] RECEIPT Domestic Mail Only
со 	For delivery information, visit our website at www.usps.com®.
	OFEICIAL USE
118	Certified Mail Fee S Extra Services & Fees (check box, add fee as sepropriate)
2000	Return Receipt (nectronic) S Return Receipt (nectronic) S Cortified Mail Restricted Delivery Adult Signature Required Adult Signature Restricted Delivery
1670	Postage A S Total Postage and Fees
	s Car
п п	Sent To
20	Street and Ar. 3921 Tanforan Ave Midland, TX 79707-1427 23640-45 PRO Koala (ORRI)

FAQs >

Remove X

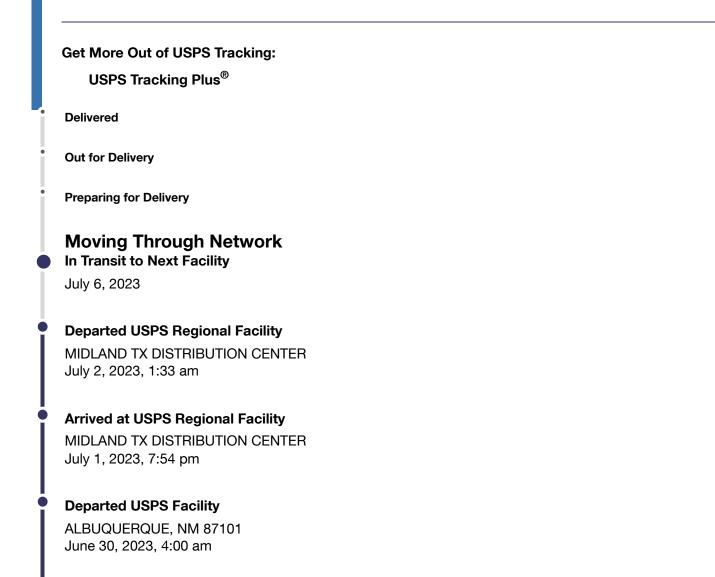
Feedback

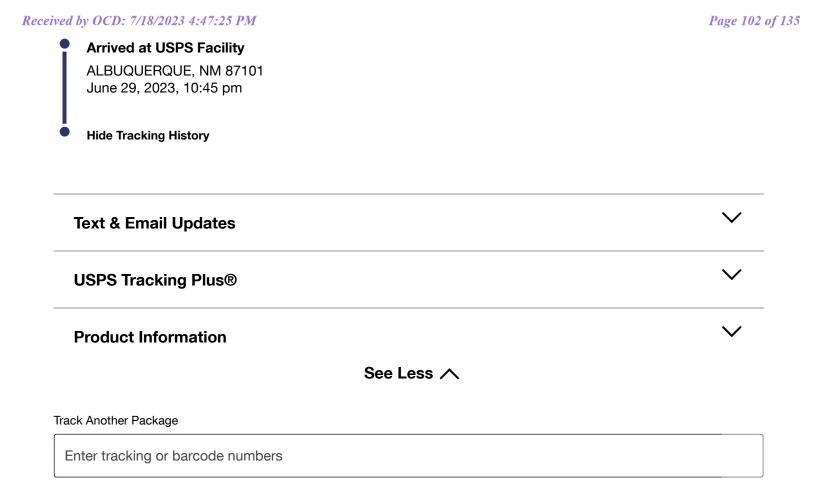
Tracking Number: 70221670000211896806

Copy Add to Informed Delivery (https://informeddelivery.usps.com/)



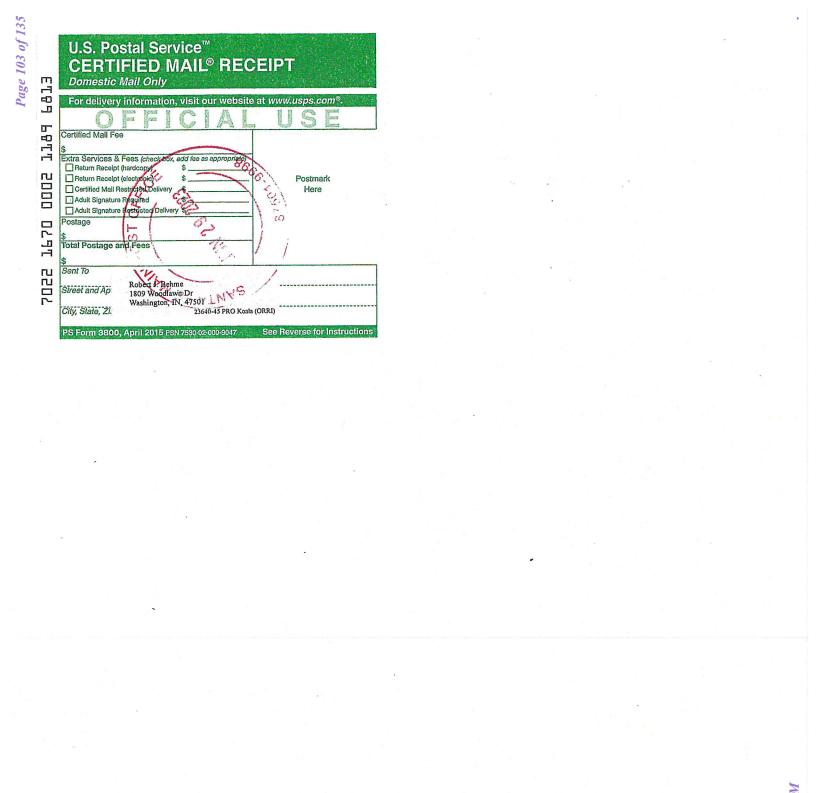
Your package is moving within the USPS network and is on track to be delivered to its final destination. It is currently in transit to the next facility.





Need More Help?

Contact USPS Tracking support for further assistance.



Tracking Number:

70221670000211896813

Copy Add to Informed Delivery (https://informeddelivery.usps.com/)

Latest Update

Your item was picked up at the post office at 1:22 pm on July 10, 2023 in WASHINGTON, IN 47501.

Get More Out of USPS Tracking:

USPS Tracking Plus®

Delivered Delivered, Individual Picked Up at Post Office WASHINGTON, IN 47501 July 10, 2023, 1:22 pm

In Transit to Next Facility July 7, 2023

Departed USPS Regional Facility EVANSVILLE IN DISTRIBUTION CENTER ANNEX July 3, 2023, 6:06 pm

Arrived at USPS Regional Facility

EVANSVILLE IN DISTRIBUTION CENTER ANNEX July 3, 2023, 1:57 pm

Departed USPS Facility ALBUQUERQUE, NM 87101 June 30, 2023, 4:00 am

Arrived at USPS Facility ALBUQUERQUE, NM 87101 FAQs >

Page 104 of 135

Remove X

June 29, 2023, 10:44 pm

Hide Tracking History

Text & Email Updates	\checkmark
USPS Tracking Plus®	\sim
Product Information	\checkmark
See Less 🔨	
Track Another Package	
Enter tracking or barcode numbers	

Need More Help?

Contact USPS Tracking support for further assistance.



Received by OCD: 7/18/2023 4:47:25 PM

Page 106 of 135

FAQs >

Remove X

Feedback

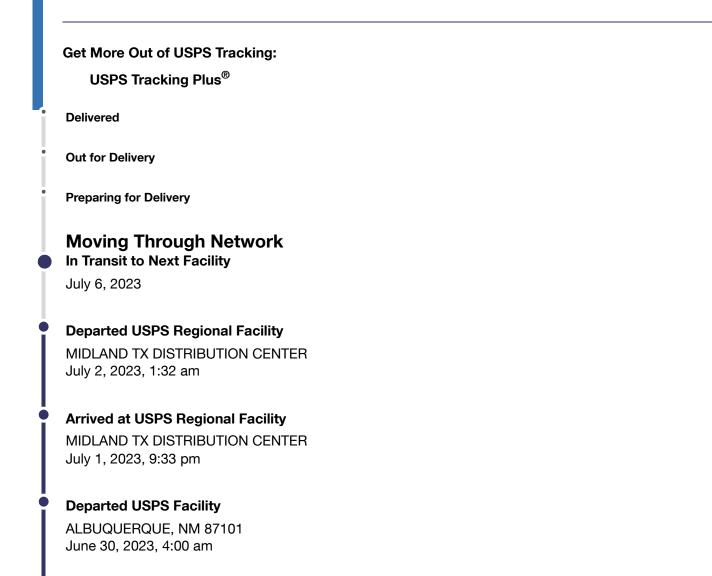
70221670000211896714

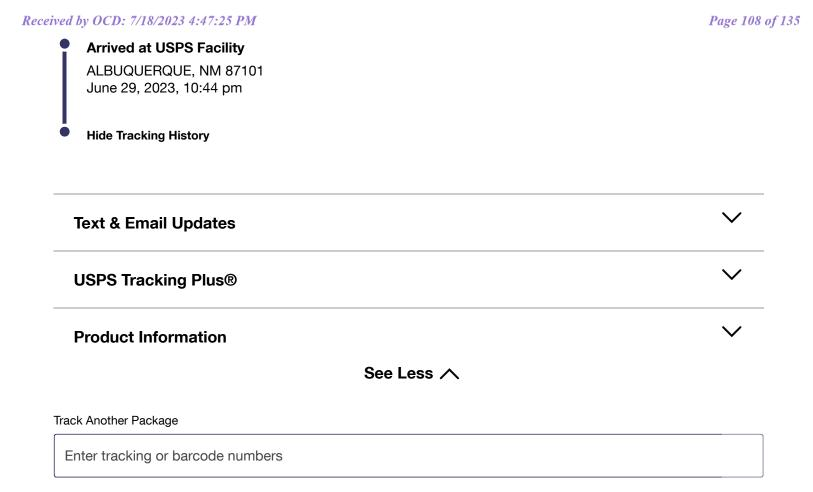
Copy Add to Informed Delivery (https://informeddelivery.usps.com/)



Tracking Number:

Your package is moving within the USPS network and is on track to be delivered to its final destination. It is currently in transit to the next facility.





Need More Help?

Contact USPS Tracking support for further assistance.

4978	U.S. Postal Service [™] CERTIFIED MAIL [®] RECEIPT Domestic Mail Only		
Ŧ	For delivery information, visit our website at www.usps.com®.		
Г	OFFICIAL USE		
110	Certified Mail Fee		
2000	Extra Services % Facs (check bax, add fee as appropriate) Return Receipt (herdcopy) Certified Mail Restricted Delivery S Adult Signature Required Adult Signature Restricted Delivery S		
1670	Postage \$ Total Postage and Fees		
	\$		
2022	Sent To Street and Ap. Estate of Katherine E. Carlisle 431 Carlisle RD Sarah, MS, 38665 23640-45 PRO Koala (ORRI)		
	PS Form 3800 April 2015 PSN 7590.02.000.9047 See Beverse for Instructions		

FAQs >

Remove X

Feedback

Tracking Number:

70221670000211894918

Сору


Add to Informed Delivery (https://informeddelivery.usps.com/)

Latest Update

Your item was returned to the sender on July 6, 2023 at 7:49 am in SARAH, MS 38665 because the addressee was not known at the delivery address noted on the package.

Get More Out of USPS Tracking:

USPS Tracking Plus[®]



Available for Pickup SARAH, MS 38665 July 6, 2023, 7:49 am

Addressee Unknown

SARAH, MS 38665 July 5, 2023, 12:03 pm

Departed USPS Regional Facility

MEMPHIS TN DISTRIBUTION CENTER July 4, 2023, 9:41 pm

In Transit to Next Facility July 3, 2023

Arrived at USPS Regional Facility

See Less 🔨	
Product Information	\checkmark
USPS Tracking Plus®	\sim
Text & Email Updates	\checkmark
Hide Tracking History	
June 29, 2023, 10:44 pm	
Arrived at USPS Facility ALBUQUERQUE, NM 87101	
June 30, 2023, 4:00 am	
Departed USPS Facility ALBUQUERQUE, NM 87101	
July 1, 2023, 12:42 pm	

Need More Help?

Contact USPS Tracking support for further assistance.



-	U.S. Postal Service [™] CERTIFIED MAIL [®] RECEIPT
E E E	Domestic Mail Only
Ц Ц	For delivery information, visit our website at www.usps.com ^o .
Г	Certified Mail Fee
1670 0002 118 ¹	S Extra Services & Fees (check box, add fee as appropriate) Certified (cebr) Certified (kithestriced Delivery \$ Adult Signature Required Adult Signature Required S Total Postage and Fees
7022	Sent To Elise A: Lambuth Street and 147 Harber St Ridgeland, MS 39157 City, State, 23640-45 PRO Koala (ORRI)
	PS Form 3800, April 2015 PSN 7530-02-000-9047 See Reverse for Instructions

Page 112 of 135

FAQs >

Remove X

Feedback

70221670000211896653

Сору

Tracking Number:

Add to Informed Delivery (https://informeddelivery.usps.com/)

Latest Update

Your item was delivered to an individual at the address at 11:45 am on July 6, 2023 in RIDGELAND, MS 39157.

Get More Out of USPS Tracking:

USPS Tracking Plus[®]

Delivered Delivered, Left with Individual RIDGELAND, MS 39157 July 6, 2023, 11:45 am

Redelivery Scheduled RIDGELAND, MS 39157 July 5, 2023

Notice Left (No Authorized Recipient Available)

RIDGELAND, MS 39157 July 3, 2023, 12:56 pm

In Transit to Next Facility July 2, 2023

Arrived at USPS Regional Facility

JACKSON MS DISTRIBUTION CENTER July 1, 2023, 8:19 pm

Departed USPS Facility

ALBUQUERQUE, NM 87101 June 30, 2023, 4:00 am

Arrived at USPS Facility ALBUQUERQUE, NM 87101 June 29, 2023, 10:44 pm

Hide Tracking History

 Text & Email Updates
 \scalar

 USPS Tracking Plus®
 \scalar

 Product Information
 \scalar

 See Less \scalar
 \scalar

 Track Another Package
 \scalar

 Enter tracking or barcode numbers
 \scalar

Need More Help?

Contact USPS Tracking support for further assistance.



FAQs >

Remove X

-eedback

Tracking Number:

70221670000211894833

Сору

Schedule a Redelivery (https://tools.usps.com/redelivery.htm)

Latest Update

This is a reminder to arrange for redelivery of your item before July 17, 2023 or your item will be returned on July 18, 2023. You may arrange redelivery by using the Schedule a Redelivery feature on this page or may pick up the item at the Post Office indicated on the notice.

Get More Out of USPS Tracking:

USPS Tracking Plus[®]

Delivery Attempt: Action Needed Reminder to Schedule Redelivery of your item before July 17, 2023 July 8, 2023

Notice Left (Receptacle Full/Item Oversized) COVINGTON, LA 70433 July 3, 2023, 11:39 am

Departed USPS Regional Facility

NEW ORLEANS LA DISTRIBUTION CENTER July 2, 2023, 11:46 pm

Arrived at USPS Regional Facility

NEW ORLEANS LA DISTRIBUTION CENTER July 2, 2023, 1:40 pm

Departed USPS Regional Facility

SHREVEPORT LA DISTRIBUTION CENTER July 1, 2023, 6:13 pm

Arrived at USPS Regional Facility

	SHREVEPORT LA DISTRIBUTION CENTER July 1, 2023, 5:14 pm	
	Departed USPS Facility ALBUQUERQUE, NM 87101 June 30, 2023, 4:00 am	
	Arrived at USPS Facility ALBUQUERQUE, NM 87101 June 29, 2023, 10:44 pm	
•	Hide Tracking History	
	Text & Email Updates	~
ļ	Schedule Redelivery	\checkmark
	USPS Tracking Plus®	\checkmark
	Product Information	\checkmark
	See Less 🔨	
Frac	k Another Package	
Eı	nter tracking or barcode numbers	

Need More Help?

Contact USPS Tracking support for further assistance.

4840	U.S. Postal Service [™] CERTIFIED MAIL [®] RECEIPT Domestic Mail Only For delivery information, visit our website at www.usps.com [®] .		
1189	Certified MajirFee	USE	
2000 C	Adult Signature Restricted Delivery	Postmark Here	
11670	Postage \$ Total Postage and Pees \$		
2022	Sent To Street anc Fred A. Sullivan 418 R St Bedford, IN, 47421 23640-45 PRO Koala (ORI 23640-45 PRO Koala (ORI PS Form 3800, April 2015 PSN 7550-02-000-8047	See Reverse for Instructions	

Page 118 of 135

FAQs >

Remove X

Feedback

Tracking Number:

70221670000211894840

Copy Add to Informed Delivery (https://informeddelivery.usps.com/)

Latest Update

Your item departed our USPS facility in INDIANAPOLIS IN DISTRIBUTION CENTER on July 12, 2023 at 11:13 am. The item is currently in transit to the destination.

Get More Out of USPS Tracking:

USPS Tracking Plus[®]

Moving Through Network Departed USPS Regional Facility

INDIANAPOLIS IN DISTRIBUTION CENTER July 12, 2023, 11:13 am

Reminder to Schedule Redelivery of your item July 8, 2023

Notice Left (No Authorized Recipient Available)

BEDFORD, IN 47421 July 3, 2023, 5:08 pm

In Transit to Next Facility July 2, 2023

Arrived at USPS Regional Facility INDIANAPOLIS IN DISTRIBUTION CENTER July 2, 2023, 11:48 am

Departed USPS Facility ALBUQUERQUE, NM 87101

 \checkmark

 \checkmark

 \checkmark

June 30, 2023, 4:00 am

Arrived at USPS Facility ALBUQUERQUE, NM 87101 June 29, 2023, 10:44 pm

Hide Tracking History

Text & Email Updates

USPS Tracking Plus®

Product Information

See Less 🔨

Track Another Package

Enter tracking or barcode numbers

Need More Help?

Contact USPS Tracking support for further assistance.

999	U.S. Postal Service [™] CERTIFIED MAIL [®] RECEIPT Domestic Mail Only
5	For delivery information, visit our website at www.usps.com®.
0002 1789	Certified Mail Fee \$ Extra Services & Fees (check box, add fee as appropriate Beturn Receipt (hardcopy) Return Receipt (leactronic) Certified Mail Restricted Delivery Addlt Signature Required \$
5 J670	Adult Signature Restricted Delivery \$ Postage \$ Total Postage and Fees \$
2022	Sent To Street and Apt. N 912 Brett Cabel Rd Washington, IN, 47501 City, State, ZIP+. 23640-45 PRO Koala (ORRI)
	PS Form 3800, April 2015 PSN 7530-02-000-9047 See Beverse for Instructions

Page 121 of 135

Tracking Number:

70221670000211894888

Copy

Add to Informed Delivery (https://informeddelivery.usps.com/)

Latest Update

Your item was returned to the sender on July 11, 2023 at 4:20 pm in WASHINGTON, IN 47501 because it could not be delivered as addressed.

Get More Out of USPS Tracking:

USPS Tracking Plus[®]



Return to Sender

WASHINGTON, IN 47501 July 11, 2023, 4:20 pm

Return to Sender

WASHINGTON, IN 47501 July 11, 2023, 7:57 am

Notice Left (No Authorized Recipient Available)

WASHINGTON, IN 47501 July 8, 2023, 2:46 pm

Out for Delivery

WASHINGTON, IN 47501 July 8, 2023, 7:38 am

Arrived at Post Office

WASHINGTON, IN 47501 July 8, 2023, 7:27 am

Departed USPS Regional Facility

Remove X

EVANSVILLE IN DISTRIBUTION CENTER ANNEX July 7, 2023, 4:47 pm

In Transit to Next Facility

July 6, 2023

Arrived at USPS Regional Facility EVANSVILLE IN DISTRIBUTION CENTER ANNEX July 5, 2023, 12:30 pm

Departed USPS Regional Facility COPPELL TX DISTRIBUTION CENTER July 4, 2023, 12:38 am

Arrived at USPS Regional Facility COPPELL TX DISTRIBUTION CENTER July 2, 2023, 2:08 pm

Departed USPS Regional Facility FORT WORTH TX DISTRIBUTION CENTER July 1, 2023, 9:30 pm

Arrived at USPS Regional Facility FORT WORTH TX DISTRIBUTION CENTER July 1, 2023, 3:43 pm

Hide Tracking History

 Text & Email Updates
 \scalar

 USPS Tracking Plus®
 \scalar

 Product Information
 \scalar

 See Less \scalar
 \scalar

 Track Another Package
 \scalar

Enter tracking or barcode numbers

4789	U.S. Postal Service [™] CERTIFIED MAIL [®] RECEIPT Domestic Mail Only	
5	For delivery information, visit our website a	at www.usps.com®.
	OFELGIAL	USE-
11.89	Certified Mail Fee 6 + 10928	
2000	Extra Services's, Fees (check box, add fee as appropriate) Return Receipt (pardcopy) Return Receipt (dectronic) Certified Mell Restricted Delivery Adult Signature Required Adult Signature Required Adult Signature Required Adult Signature Restricted Delivery's	Postmark Here
1670	Postage \$ Total Postage and Pees	
7022	Sent To Street and Apt. N Street and Apt. N Midland, TX 79702	
	City, State, ZIP+-, 23640-45 - PRO K PS Form 3800, April 2015 PSN 7550-02-000-8047	See Reverse for Instructions

FAQs >

Remove X

Feedback

Tracking Number:

70221670000211894789

Copy

Add to Informed Delivery (https://informeddelivery.usps.com/)

Latest Update

Your item departed our USPS facility in OKLAHOMA CITY OK DISTRIBUTION CENTER on July 12, 2023 at 7:54 am. The item is currently in transit to the destination.

Get More Out of USPS Tracking:

USPS Tracking Plus[®]

Moving Through Network Departed USPS Regional Facility

OKLAHOMA CITY OK DISTRIBUTION CENTER July 12, 2023, 7:54 am

Arrived at USPS Regional Facility

OKLAHOMA CITY OK DISTRIBUTION CENTER July 11, 2023, 8:52 am

Addressee Unknown

MIDLAND, TX 79701 July 5, 2023, 11:06 am

Available for Pickup

MIDLAND, TX 79702 July 3, 2023, 11:04 am

Arrived at Post Office

MIDLAND, TX 79701 July 3, 2023, 10:55 am

V

V

1

MIDLAND TX DISTRIBUTION CENTER July 3, 2023, 1:48 am

Arrived at USPS Regional Facility MIDLAND TX DISTRIBUTION CENTER July 2, 2023, 8:00 pm

In Transit to Next Facility July 2, 2023

Departed USPS Facility

ALBUQUERQUE, NM 87101 June 30, 2023, 11:10 pm

Arrived at USPS Facility

ALBUQUERQUE, NM 87101 June 30, 2023, 10:49 pm

Hide Tracking History

Text & Email Updates

USPS Tracking Plus®

Product Information

See Less 🔨

Track Another Package

Enter tracking or barcode numbers

Need More Help?

Contact USPS Tracking support for further assistance.



Tracking Number:

70221670000211894802

Copy Add to Informed Delivery (https://informeddelivery.usps.com/)

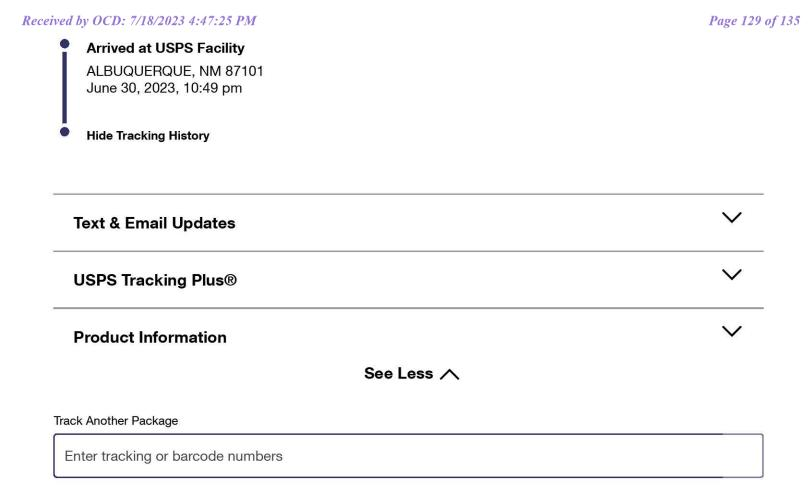
Latest Update

Your package is moving within the USPS network and is on track to be delivered to its final destination. It is currently in transit to the next facility.



FAQs >

Remove X



Need More Help?

Contact USPS Tracking support for further assistance.



Tracking Number:

70221670000211896820

Get More Out of USPS Tracking:

Copy Add to Informed Delivery (https://informeddelivery.usps.com/)

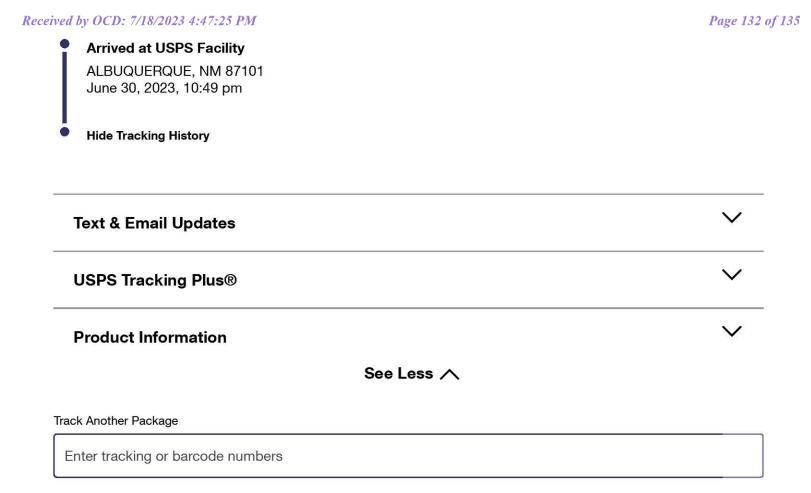
Latest Update

Your package is moving within the USPS network and is on track to be delivered to its final destination. It is currently in transit to the next facility.



FAQs >

Remove X



Need More Help?

Contact USPS Tracking support for further assistance.

Carlsbad Current Argus.

Affidavit of Publication Ad # 0005758063 This is not an invoice

HINKLE SHANOR, LLP POBOX 2068

SANTA FE, NM 87504

I, a legal clerk of the **Carlsbad Current Argus**, a newspaper published daily at the City of Carlsbad, in said county of Eddy, state of New Mexico and of general paid circulation in said county; that the same is a duly qualified newspaper under the laws of the State wherein legal notices and advertisements may be published; that the printed notice attached hereto was published in the regular and entire edition of said newspaper and not in supplement thereof in editions dated as follows:

07/06/2023

Legal Clerk

Subscribed and sworn before me this July 6, 2023:

illen

State of WI, County of Brown NOTARY PUBLIC

-7-5

My commission expires

KATHLEEN ALLEN Notary Public State of Wisconsin

Ad # 0005758063 PO #: 23645 # of Affidavits1

This is not an invoice

Colgate Production, LLC Case No. 23645 Exhibit C-4

This is to notify all interest-ed parties, including James H. Barnett; Bonefish, LLC; Lepakast Properties, LP; McVay Drilling Inc.; Daniel Energy, Inc.; Pocahantas Oil Co., Inc.; Rutter & Wilbanks Corporation: Shaupa Seltzer Energy, Inc.; Pocahantas Oil Co., Inc.; Rutter & Wilbanks Corporation; Shauna Seltzer Redwine Trust u/w/o Helen Joy Seltzer; Charles W. Selt-zer Trust u/w/o Helen Joy Seltzer; Davoil Inc.; Devon Energy Production Compa-ny, LP; Energen Resources Corporation; Great Western Drilling Ltd.; Elizabeth S. Shelton Living Trust; Prescott A. Sherman Grand-children's Trust *fb/o* Cristina Elizabeth Shelton; Prescott A. Sherman Grandchildren's Trust *fb/o* Amy Shelton Murrell; Katherine A. Swaney; Chi Energy, Inc.; Elise A. Lambuth; James L. Alford, Jr.; Estate of Kather-ine E. Carlisle; Eloise R. Carlisle, Estate; Anna E. Al-ford; Louis Alford; All; Fran-ces K. Alford; Adam C. Swaney; Ann E. Lambuth; John Warner Alford; John A. Lambuth; Emily A. Carlisle; Gene H. Davis; Chi Energy, Inc. f/b/o Chi Royalty Pool; The Wright NM Partners, LP; V. W. Adams and wife, Joan Adams; Estate of Benjamin I. V. W. Adams and wife, Joan V. W. Adams and wife, Joan Adams; Estate of Benjamin I. Cooksey; Estate of Suzanne Mitchell; Russell C. Williams; Robert J. Behme; Fred A. Sullivan; Colburn Oil, LP; An-thracite Energy Partners, LLC; Tailwag Resources, LLC; Burton Flat Investors, Ltd.; John R. Seay; NRM 84-D In-come, Ltd. c/o Natural Re-source Management Corpo-ration; Frey N. Rad d/b/a Dexter Resources Co.; NRM Operating Company, LP c/o Natural Resource Manage-ment Corporation; Oxy USA Inc. c/o New Mexico Land Negotiator; and their succes-sors and assigns, that the New Mexico Oil Conserva-tion Division will conduct a hearing on an application Adams; Estate of Benjamin I. tion Division will conduct a hearing on an application submitted by Colgate Pro-duction, LLC (Case No. 23645). The hearing will be conducted remotely on July 20, 2023, beginning at 8:15 a.m. To participate in the electronic hearing, see the instructions posted on the OCD Hearings website for that date: https://www.emnr d.nm.gov/ocd/hearing-info/. d.nm.gov/ocd/hearing-info/. Applicant applies for an order pooling all uncommitted interests in the Wolfcamp formation underlying a 640acre, more or less, standard horizontal spacing unit com-prised of the S/2 of Sections 9 and 10, Township 20 South, Range 28 East, Eddy County, New Mexico ("Uni-t"). The Unit will be dedicat-ed to the following walks t"). The Unit will be dedicat-ed to the following wells ("Wells"): Koala 9 Fed Com 203H well, which will be drilled from a surface hole location in the SE/4 SE/4 (Unit P) of Section 8, to a bottom hole location in the NE/4 SE/4 (Unit I) of Section 10; and Koala 9 Fed Com 204H well, which will be drilled from a surface hole location in the SE/4 SE/4 (Unit P) of Section 8, to a

Page 135 of 135

.

SE/4 SE/4 (Unit P) of Section 10. The completed intervals of the Wells will be orthodox. Also to be considered will be the cost of drilling and completing the Wells and the allocation of the costs, the designation of Permian Resources Operating, LLC (OGRID No. 372165) as operator of the Wells, and a 200% charge for the risk involved in drilling and completing the Wells. The Wells are located approximately 12 miles northeast of Carlsbad, New Mexico. M5758063, Current Argus, July 6, 2023

.