# NM1-35 May 2025 Facility **Inspection Report** and May 2025 Vadose **Zone Monitoring** Report May 30, 2025

Released to Imaging: 6/4/2025 10:30:20 AM





May 30, 2025

Electronic Delivery

Mr. Joseph Kennedy New Mexico Oil Conservation Division Environmental Bureau 1220 South St Francis Dr. Santa Fe, New Mexico 87505

### RE: Lea Land LLC, Surface Waste Management Facility OCD Permit No. NM1-35 Transmittal of May 2025 Facility Inspection Report and May 2025 Vadose Zone Monitoring Report

Dear Mr. Kennedy:

Transmitted herein are copies of the Vadose Zone monitoring report and Facility Inspection Report for monitoring and inspection events conducted at the Lea Land LLC Surface Waste Management Facility in Lea County, New Mexico on May 30, 2025.

No free liquid, methane, hydrogen sulfide, or carbon monoxide were detected in any of the monitoring wells during the vadose zone monitoring event. No issues were identified relative to inspection parameters for the landfill, leachate and stormwater controls at the surface waste management facility.

Thanks very much for your effort to review this document. Please contact me with your questions and comments.

Sincerely,

ay Tilma

Clay Kilmer Sr. Hydrogeologist

Attachment: Lea Land LLC May 30, 2025, Facility Inspection Report Lea Land LLC May 30, 2025, Vadose Zone Monitoring Report

> cc: Stephanie Grantham, President, Lea Land, LLC. Joe Ontiveros, Site Manager, Lea Land LLC I Keith Gordon, P.E., IKG, LLC

> > Clay Kilmer LLC 3312 June Street, Northeast Albuquerque, NM 87111 (505) 235-4482 claykilmer@gmail.com


## Lea Land LLC Surface Waste Management Facility OCD Permit No. NM1-35

Inspectio Date: <u>5.29.25</u> Print Name Others:Signature: Inspection will be in accordance wit	AERONINO DOTIVEROS	
Entrance Sign	Satisfactory Action Required	
Berms and outside pond levees		
Tank Labels		
Sumps		
Pond levels three-foot free board		
Free oil on Pits-Ponds		
Pit and Pond condition	NA	
Pit and Pond marker numbers	NA	
Treatment Plant inspection	NIM	
Solid waste disposal area inspection	NA	
Blowing trash		
Fences and Gates		
Leak detection sumps - Landfill - Liquid present?		
Leak detection sumps - Evaporation Ponds Liquid associate	(Monthly analysis required if yes	s)
Leak detection sumps - Jet Out Pit - Liquid present?	(Monthly analysis required if yes	s)
Leak detection sumps - Stab. & Solid, - Liquid present?	Monthly analysis required if yes	s)
Landfill Leachate Sump	(Monthly analysis required if yes	<u>s)</u>
Vadose Zone Monitoring		
Pond Sludge Depth	+	
*Comments & Repairs:		

#### H<sub>2</sub>S

# READINGS ARE TO BE TAKEN 4 FT DOWNWIND FROM EVAPORATION PONDS

Evaporation Pond (readings in ppm):



\*In the event that a reading of 10 ppm is registered at the Facility, IMPLEMENT THE CONTINGENCY PLAN! Personnel will evacuate the area and operator will monitor H<sub>2</sub>S levels downwind of the Pond. If H<sub>2</sub>S levels reach 20 ppm, the Facility will be closed and notification will be given to the following:

Lea Land Office
New Mexico State Police
Eddy County Sheriff
Lea County Sheriff

575-887-4048 575-392-5580 575-887-1888 575-397-3611


NMOCD Hobbs	575-393-6161
NMOCD Santa Fe	505-476-3440

Receipt & Approval

Name: \_

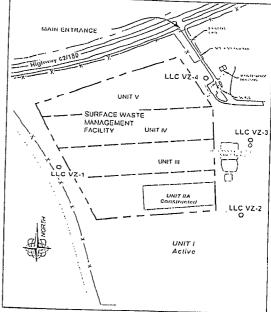
Date: \_\_\_\_

Lea Land LLC Surface Waste Management Facility Lea County, New Mexico



leer Mad

Gas Detection Equipment Monitoring Equipment Used: Date and Time Last Calibrated



			lose Zone Well Va	ipor Data			
Vadose Zone Well Designation	Date	Time	Screen Interval Depth Below Top Casing (feet)	CH₄ Concentration (% LEL)	H₂S (ppm)	O <sub>2</sub> (%)	CO (%)
LLC VZ-1	5.30.25	8:43	27.75 - 37.75		- 0		
LLC VZ-2	5.30.25	9.02	68.38 - 78.38			20.9	6
LLC VZ-3	5.30.25	9:21	£0.57 - 60.57	0	<u> </u>	20.9	0
LLC VZ-4	5.30.25	9:40		0	0	20.9	0
lemental dala	0 23	1.40	40.58 - 50.58	0	0	20.9	C

		Vadose Zo	ne Well Fluid I	Measurements		· · · · · · · · · · · · · · · · · · ·
Vadose Zone Well Designation	Date	Time	Well Diameter (inch)	Total Well Depth Below Top of Casing (feet)	Fluid Level Below Top of Casing (ft)	Comments
LLC VZ-1	5.30.25	8:43	2	37.75	<b></b>	
LLC VZ-2	5.30.25	9:02	2	78,38		· · · · · · · · · · · · · · · · · · ·
LLC VZ-3	6.30.25	9:21	2	60.57	<u> </u>	
LLC VZ-4	5.30.25 6.30.25 5.30.25	9:40	2	50.58	8	
		<u> </u>				

Sante Fe Main Office Phone: (505) 476-3441

General Information Phone: (505) 629-6116

Online Phone Directory https://www.emnrd.nm.gov/ocd/contact-us

# State of New Mexico Energy, Minerals and Natural Resources Oil Conservation Division 1220 S. St Francis Dr. Santa Fe, NM 87505

CONDITIONS

Operator:	OGRID:
LEA LAND, LLC	195376
1300 W Main St	Action Number:
Oklahoma City, OK 73106	469410
	Action Type:
	[C-137] Non-Fee SWMF Submittal (SWMF NON-FEE SUBMITTAL)

#### CONDITIONS

Created By	Condition	Condition Date
joseph.kennedy	None	6/4/2025

Page 5 of 5

Action 469410