Entered July 22, 1975

BEFORE THE OIL CONSERVATION COMMISSION OF THE STATE OF NEW MEXICO

IN THE MATTER OF THE HEARING CALLED BY THE OIL CONSERVATION COMMISSION OF NEW MEXICO FOR THE PURPOSE OF CONSIDERING:

CASE NO. 5518 Order No. R-5065

APPLICATION OF ANADARKO PRODUCTION COMPANY FOR WATERFLOOD PROJECT CONSOLIDATION, WATERFLOOD EXPANSION, AND AN ADMINISTRATIVE PROCEDURE, EDDY COUNTY, NEW MEXICO.

ORDER OF THE COMMISSION

BY THE COMMISSION:

This cause came on for hearing at 9 a.m. on July 2, 1975, at Santa Fe, New Mexico, before Examiner Richard L. Stamets.


NOW, on this 22nd day of July, 1975, the Commission, a quorum being present, having considered the testimony, the record, and the recommendations of the Examiner, and being fully advised in the premises,

FINDS:

- (1) That due public notice having been given as required by law, the Commission has jurisdiction of this cause and the subject matter thereof.
- (2) That the applicant, Anadarko Production Company, is the operator and successor in interest to those certain waterflood projects and waterflood buffer zones heretofore approved by the Commission, as follows:
 - (a) The Anadarko Square Lake Etz Waterflood project.
 - (b) The Anadarko Square Lake Grier No. 2 Waterflood project.

Both of which were approved by Commission Order No. R-3677, dated February 13, 1969.

(c) The Kennedy Oil Company Square Lake Waterflood project, approved by Commission Order No. R-2920, dated June 8, 1965.




-2-Case No. 5518 Order No. R-5065

- (d) The Cima Capitan, Inc., et al., cooperative water-flood project in the Square Lake Pool, approved by Order No. R-2977, dated October 7, 1965, in which project applicant has succeeded to the interests of Western Oil Fields, Inc., and Cima Capitan, Inc.
- (3) That for convenience of operation, reporting, and control of said projects, they should be consolidated into a single project.
- (4) That the applicant seeks to expand said project by the injection of water into the Grayburg and San Andres formations through its Baxter "A" Federal Well No. 1 in Unit O of Section 20 and its Federal "A" Well No. 3 in Unit M of Section 21, both located in Township 16 South, Range 31 East, NMPM, Square Lake Pool, Eddy County, New Mexico.
- (5) That the proposed waterflood project consolidation and expansion should result in the recovery of otherwise unrecoverable oil, thereby preventing waste.
- (6) That the operator should take all steps necessary to ensure that the injected water enters only the proposed injection interval and is not permitted to escape to other formations or onto the surface from injection, production, or plugged and abandoned wells.
- (7) That an administrative procedure should be established whereby additional injection and producing wells at orthodox and unorthodox locations in the project area may be approved without notice and hearing.
- (8) That the subject application should be approved and the project should be governed by the provisions of Rules 701, 702, and 703 of the Commission Rules and Regulations.

IT IS THEREFORE ORDERED:

- (1) That the applicant is hereby authorized to consolidate for purposes of operation and reporting those certain water-flood projects and waterflood buffer zones heretofore approved by the Commission, as follows:
 - (a) The Anadarko Square Lake Etz Waterflood project;
 - (b) The Anadarko Square Lake Grier No. 2 Waterflood project;
 - (c) The Kennedy Oil Company Square Lake Waterflood project; and



-3-Case No. 5518 Order No. R-5065


> (d) The Cima Capitan, Inc., et al., cooperative waterflood project in the Square Lake Pool;

all in Eddy County, New Mexico.

- (2) That the resultant consolidated waterflood project is hereby designated the Anadarko Consolidated Square Lake Waterflood Project and shall be governed by the provisions of Rules 701, 702, and 703 of the Commission Rules and Regulations.
- (3) That the applicant is hereby authorized to expand said Consolidated Square Lake Waterflood Project in the Square Lake Pool by the injection of water into the Grayburg and San Andres formations through the following-described wells in Township 16 South, Range 31 East, NMPM, Eddy County, New Mexico:

LEASE NAME	WELL NO.	UNIT	SECTION
Baxter "A" Federal	1	0	20
Federal "A"	3	M	21

- (4) That injection into each of said wells shall be through internally coated tubing, set in a packer which shall be located as near as practicable to the uppermost perforation; that the casing-tubing annulus of each injection well shall be loaded with an inert fluid and equipped with an approved pressure gauge or attention-attracting leak detection device.
- (5) That the operator shall immediately notify the supervisor of the Commission's Artesia district office of the failure of the tubing or packer in any injection well, the leakage of water of oil from around any producing well, or the leakage of water or oil from any plugged and abandoned well within the project area and shall take such timely steps as may be necessary or required to correct such failure or leakage.
- (6) The Secretary-Director of the Commission is hereby authorized to approve such additional producing wells and injection wells at orthodox and unorthodox locations within the boundaries of the Anadarko Consolidated Square Lake Waterflood Project area as may be necessary to complete an efficient production and injection pattern, provided said wells are drilled no closer than 330 feet to any lease line nor closer than 10 feet to any quarter-quarter section or subdivision inner boundary. To obtain such approval, the project operator shall file proper application with the Commission, which application, if it seeks authorization to convert additional wells to injection or to drill additional production or injection wells shall include the following:



-4-Case No. 5518 Order No. R-5065

- (a) A plat showing the location of proposed well, all wells within the project area, and offset operators, locating wells which offset the project area.
- (b) A schematic drawing of the proposed well which fully describes the casing, tubing, perforated interval, and depth.
- (c) A letter stating that all offset operators to the proposed well have been furnished a complete copy of the application and the date of notification.

The Secretary-Director may approve the proposed well if, within 20 days after receiving the application, no objection to the proposal is received. The Secretary-Director may grant immediate approval, provided waivers of objection are received from all offset operators.

- (7) That monthly progress reports of the waterflood project herein authorized shall be submitted to the Commission in accordance with Rules 704 and 1120 of the Commission Rules and Regulations.
- (8) That jurisdiction of this cause is retained for the entry of such further orders as the Commission may deem necessary.

DONE at Santa Fe, New Mexico, on the day and year hereinabove designated.

STATE OF NEW MEXICO
OIL CONSERVATION COMMISSION

PNIL R. LUCERO, Member

OE D. RAMEY, Member & Secretary

SEAL

dr/

Entered Tovember 10, 1469 A.P.

BEFORE THE OIL CONSERVATION COMMISSION OF THE STATE OF NEW MEXICO

IN THE MATTER OF THE HEARING CALLED BY THE OIL CONSERVATION COMMISSION OF NEW MEXICO FOR THE PURPOSE OF CONSIDERING:

CASE No. 3889 Order No. R-3585-A

APPLICATION OF BTA OIL PRODUCERS FOR THE CREATION OF A NEW POOL AND SPECIAL POOL RULES, LEA AND ROOSEVELT COUNTIES, NEW MEXICO.

ORDER OF THE COMMISSION

BY THE COMMISSION:

This cause came on for hearing at 9 a.m. on November 5, 1969, at Santa Fe, New Mexico, before Examiner Elvis A. Utz.

NOW, on this 10th day of November, 1969, the Commission, a quorum being present, having considered the testimony, the record, and the recommendations of the Examiner, and being fully advised in the premises,

FINDS:

- (1) That due public notice having been given as required by law, the Commission has jurisdiction of this cause and the subject matter thereof.
- (2) That by Order No. R-3585, dated November 21, 1968, temporary Special Rules and Regulations were promulgated for the Middle Allison-Pennsylvanian Pool, Lea and Roosevelt Counties, New Mexico.
- (3) That pursuant to the provisions of Order No. R-3585, this case was reopened to allow the operators in the subject pool to appear and show cause why the Middle Allison-Pennsylvanian Pool should not be developed on less than 160-acre spacing and why the 160-acre proportional factor of 4.77 should or should not be retained.
- (4) That the subject case should be <u>dismissed</u> inasmuch as the Middle Allison-Pennsylvanian Pool was consolidated with the

-2-CASE No. 3889 Order No. R-3585-A

Vada-Pennsylvanian Pool by Order No. R-3818, effective September 1, 1969.

IT IS THEREFORE ORDERED:

- (1) That, effective September 1, 1969, the temporary Special Rules and Regulations governing the Middle Allison-Pennsylvanian Pool, Lea and Roosevelt Counties, New Mexico, promulgated by Order No. R-3585, are hereby <u>abolished</u>, and this case is hereby <u>dismissed</u>.
- (2) That jurisdiction of this cause is retained for the entry of such further orders as the Commission may deem necessary.

DONE at Santa Fe, New Mexico, on the day and year hereinabove designated.

STATE OF NEW MEXICO
OIL CONSERVATION COMMISSION

DAVID F. CARGO, Chairman

ALEX J. RMIJO, Wember

A. L. PORTER, Jr., Member & Secretary

SEAL