Page 1 of 52

Incident ID	nAPP2207748537
District RP	
Facility ID	
Application ID	

Closure

The responsible party must attach information demonstrating they have complied with all applicable closure requirements and any conditions or directives of the OCD. This demonstration should be in the form of a comprehensive report (electronic submittals in .pdf format are preferred) including a scaled site map, sampling diagrams, relevant field notes, photographs of any excavation prior to backfilling, laboratory data including chain of custody documents of final sampling, and a narrative of the remedial activities. Refer to 19.15.29.12 NMAC.

Closure Report Attachment Checklist: Each of the following ite	ms must be included in the closure report.								
A scaled site and sampling diagram as described in 19.15.29.11 NMAC									
Photographs of the remediated site prior to backfill or photos o must be notified 2 days prior to liner inspection)	Photographs of the remediated site prior to backfill or photos of the liner integrity if applicable (Note: appropriate OCD District office must be notified 2 days prior to liner inspection)								
☐ Laboratory analyses of final sampling (Note: appropriate ODC)	District office must be notified 2 days prior to final sampling)								
□ Description of remediation activities									
and regulations all operators are required to report and/or file certain may endanger public health or the environment. The acceptance of a should their operations have failed to adequately investigate and reme human health or the environment. In addition, OCD acceptance of a compliance with any other federal, state, or local laws and/or regulative restore, reclaim, and re-vegetate the impacted surface area to the concaccordance with 19.15.29.13 NMAC including notification to the OC Printed Name:	ediate contamination that pose a threat to groundwater, surface water, C-141 report does not relieve the operator of responsibility for ions. The responsible party acknowledges they must substantially ditions that existed prior to the release or their final land use in CD when reclamation and re-vegetation are complete. Sr. Safety & Environmental Specialist Date: 4/8/2022								
Email: <u>Jeremy_Haass@eogresouces.com</u> Telephone: _	<u>575-748-1471</u>								
OCD Only									
Received by: Robert Hamlet	Date:5/12/2022								
	f liability should their operations have failed to adequately investigate and ater, human health, or the environment nor does not relieve the responsible regulations.								
Closure Approved by: Robert Hamlet	Date: 5/12/2022								
Printed Name: Robert Hamlet	Title: Environmental Specialist - Advanced								







talonlpe.com • 866.742.0742



Closure Report

Luke BAV Federal Com #1 Eddy County, New Mexico Incident # nAPP2207748537 J-3-21S-22E

Prepared For:

EOG Resources, Inc. 104 S. 4th Street Artesia, NM 88210

Prepared By:

Talon/LPE 408 W. Texas Avenue Artesia, New Mexico 88210

April 7, 2022



Mike Bratcher **NMOCD** 1301 W Grand Ave. Artesia, NM 88210

Subject: Closure Report

Luke BAV Federal Com #1 Eddy County, New Mexico Incident # nAPP2207748537

J-3-21S-22E

Dear Mr. Bratcher,

EOG Resources, Inc. contracted Talon/LPE (Talon) to perform soil assessment and remediation services at the above referenced location. The incident description, soil sampling results, remedial actions and closure request is presented herein.

Site Information

The Luke BAV Federal Com #1 is located approximately thirty (30) miles southwest of Artesia, New Mexico. The legal location for this release is Unit Letter J, Section 3, Township 21 South and Range 22 East in Eddy County, New Mexico. More specifically the latitude and longitude for the release are 32.505287 and -104.68875. A Site Location Map is presented in Appendix I.

According to the soil survey provided by the United States Department of Agriculture National Resources Conservation Services, the soil in this area is made up of Kimbrough gravelly loam, 0 to 9 percent slopes. The referenced soil data is presented in Appendix II. Per the New Mexico Bureau of Geology and Mineral Resources, the local geology consists of the Queen and Grayburg formations, and comprised of Residuum weathered from limestone. Drainage courses in this area are typically well drained.

Ground Water and Site Characterization

The New Mexico Office of the State Engineer Database indicates the nearest reported depth to groundwater is 30 feet below ground surface (bgs). See Appendix II for the referenced groundwater depth. Further research of the Bureau of Land Management Karst data indicates that this site is not located within a highly potential Karst area.

Page **1** of **6**

If a release occurs within the following areas, the responsible party must treat the release as if it occurred in an area where the groundwater is less than 50 feet bgs, Table I, New Mexico Oil Conservation Division (NMOCD) Rule 19.15.29 NMAC.

Approximate Dept	h to Groundwater 30	Feet/bgs
□Yes ⊠No	Within 300 feet of any continuously flowing watercourse or any other significant watercourse	
□Yes ⊠No	Within 200 feet of any lakebed, sinkhole or a playa lake	
□Yes ⊠No	Within 300 feet from an occupied permanent residence, school, hospital, institution or church	
∐Yes ⊠No	Within 500 feet of a spring or a private, domestic fresh water well used by less than five households for domestic or stock watering purposes	
□Yes ⊠No	Within 1000 feet of any freshwater well or spring	
∐Yes ⊠No	Within incorporated municipal boundaries or within a defined municipal freshwater well field covered under a municipal ordinance adopted pursuant to Section 3-2703 NMSA 1978	
□Yes ⊠No	Within 300 feet of a wetland	
□Yes ⊠No	Within the area overlying a subsurface mine	
□Yes ⊠No	Within an unstable area	
□Yes ⊠No	Within a 100-year floodplain	

Because the release occurred on a location where the impact occurred on reclaimed pad area, the clean-up criteria for the upper 4 feet of this site per NMAC 19.15.29.13.D is as follows:

	Table I Closure Criteria for Soils Impacted by a Release									
Depth below horizontal extents of release to ground water less than 10,000 mg/l TDS	Constituent	Method	Limit							
≤ 50 feet	Total Chlorides	EPA 300.0 or SM4500 CI B	600 mg/kg							
	TPH (GRO+DRO+MRO)	EPA SW-846 Method 8015M	100 mg/kg							
	BTEX	EPA SW-846 Method 8021B or 8260B	50 mg/kg							
	Benzene	EPA SW-846 Method 8021B or 8260B	10 mg/kg							

Incident Description

During site plug and abandonment activity, EOG personnel noticed historical staining around the wellhead. EOG contracted Talon LPE to assess the site. The foot print of the impacted area measured approximately 50' x 20', therefore a C-141 spill notification was filed with the NMOCD, and is referenced in Appendix III. The site map is presented in Appendix I.

Site Assessment

On March 07, 2022 Talon mobilized personnel to the site to conduct an initial site assessment. The impacted area was mapped utilizing a Trimble Juno 3B, photographed and sampled utilizing a hand auger. All soil samples were properly packaged, preserved, and transported to Cardinal, Laboratories via chain of custody for analysis of Total Chlorides (SM4500Cl-B), TPH (EPA Method 8015M), and BTEX (EPA Method 8021B). Sample locations are shown on the attached Figure 2 (Appendix I) and the results of our sampling event are presented on the following data table.

Table I03/14/2022 Soil Sample Laboratory Results

Sample ID	Sample Date	Depth (BGS)	BTEX mg/kg	Benzene mg/kg	GRO mg/kg	DRO mg/kg	MRO mg/kg	Total TPH mg/kg	CI mg/kg
NMOCD Table 1 Closure Criteria 19.15.29 NMAC		50 mg/kg	10 mg/kg		RO + MRO (= 100 mg/kg	100 mg/kg	600 mg/kg		
S-1	03/07/2022	0.5'	ND	ND	ND	12.7	ND	12.7	25600
S-2	03/07/2022	0.5'	ND	ND	ND	ND	ND	ND	36800
S-3	03/07/2022	0.5'	ND	ND	ND	13.6	11.4	25	864
S-4	03/07/2022	0.5'	ND	ND	ND	ND	ND	ND	112
S-5	03/07/2022	0.5'	ND	ND	ND	ND	ND	ND	336
S-6	3/07/2022	0.5'	ND	ND	ND	13.0	ND	13.0	528

ND=Analyte Not Detected

See Appendix V for the complete report of laboratory results.

On April 01, 2022, based on the laboratory results from the initial site assessment and upon client authorization, Talon personnel and equipment were mobilized to the site to commence remediation of the impacted area. Field titration data was used to guide the excavation. The impacted area was excavated to approximately 3' in depth. Composite soil samples were collected from the bottom and sidewalls of the excavated area, as well as from background locations. All soil samples were properly collected and preserved for transport to Cardinal Laboratories in order to confirm that NMOCD clean-up criteria had been achieved. The confirmation results from the laboratory are tabulated below. Confirmation sample locations are illustrated on Figure 3 (Appendix I).

Table II04/07/2022 Soil Sample Laboratory Results

Sample ID	Sample Date	Depth (BGS)	BTEX mg/kg	Benzene mg/kg	GRO mg/kg	DRO mg/kg	MRO mg/kg	Total TPH mg/kg	Cl mg/kg
NMOCD Table 1 Closure Criteria 19.15.29 NMAC		50 mg/kg	10 mg/kg	DRO + GRO + MRO combined = 100 mg/kg			100 mg/kg	600 mg/kg	
S-1A	4/1/2022	3'	ND	ND	ND	ND	ND	-	288
S-2A	4/1/2022	3'	ND	ND	ND	ND	ND	-	224
S-3A	4/1/2022	3'	ND	ND	ND	ND	ND	-	80
S-4A	4/1/2022	3'	ND	ND	ND	ND	ND	-	80
SW1	4/1/2022		ND	ND	ND	ND	ND	-	96
SW2	4/1/2022		ND	ND	ND	ND	ND	-	64
SW3	4/1/2022		ND	ND	ND	ND	ND	-	160
SW4	4/1/2022		ND	ND	ND	ND	ND	-	208

ND= Analyte Not Detected

SW=Sidewall

See Appendix V for the complete report of laboratory results.

Remedial Actions

- The spill footprint was excavated to depths of 3 feet bgs and to the horizontal extent that all surface staining and hydrocarbon odors were removed. Laboratory analysis confirms that NMOCD closure criteria for soil remediation has been achieved.
- Background (S4 through S6) and sidewall samples were obtained in order to confirm horizontal delineation.
- All contaminated soil was transported to Lea Land, LLC, a NMOCD approved solid waste disposal facility.
- The excavated area was backfilled with clean caliche, compacted and restored to grade.

Closure

Based on this site characterization, remedial action completed, and analytical results, we request that no further actions be required and that closure with regard to this incident be granted.

Should you have any questions or if further information is required, please do not hesitate to contact our office at 575-746-8768.

Respectfully submitted,

Talon/LPE

Rebecca S. Pons Senior Environmental Project Manager

Attachments:

Appendix I Site Plans

Appendix II Groundwater Data, Soil Survey

Appendix III C-141 Forms

Appendix IV Photographic Documentation


Appendix V Laboratory Data




Appendix I

Site Maps









Appendix II

Groundwater Data, & Soil Survey



New Mexico Office of the State Engineer Water Column/Average Depth to Water

(A CLW##### in the POD suffix indicates the POD has been replaced & no longer serves a water right file.) (R=POD has been replaced, O=orphaned, C=the file is

closed)

(quarters are 1=NW 2=NE 3=SW 4=SE)

(quarters are smallest to largest) (NAD83 UTM in meters)

(In feet)

		POD													
		Sub-		Q	Q	Q								•	Water
POD Number	Code	basin	County	64	16	4	Sec	Tws	Rng	X	\mathbf{Y}	DistanceDo	epthWellDep	othWater C	Column
<u>RA 06432</u>		RA	СН		2	3	28	20S	23E	528356	3600600*	4174	1950		
<u>RA 03553</u>		RA	ED				27	20S	23E	530170	3600806*	4393	622	30	592
<u>RA 10444</u>		RA	ED	3	3	2	27	20S	23E	530277	3600916*	4524	1080	675	405
RA 11300 POD1		RA	ED	1	1	4	07	21S	23E	533742	3595158	4719	550	390	160
RA 08051		RA	ED	1	1	4	07	21S	23E	533774	3595066	4777	300	180	120

Average Depth to Water:

318 feet

Minimum Depth:

Maximum Depth:

30 feet 675 feet

Record Count: 5

UTMNAD83 Radius Search (in meters):


Easting (X): 529222.42 Northing (Y): 3596516 Radius: 5000

*UTM location was derived from PLSS - see Help

The data is furnished by the NMOSE/ISC and is accepted by the recipient with the expressed understanding that the OSE/ISC make no warranties, expressed or implied, concerning the accuracy, completeness, reliability, usability, or suitability for any particular purpose of the data.

4/7/22 1:55 PM

WATER COLUMN/ AVERAGE DEPTH TO WATER



Custom Soil Resource Report

Eddy Area, New Mexico

EC—Ector stony loam, 0 to 9 percent slopes

Map Unit Setting

National map unit symbol: 1w4b Elevation: 3,300 to 4,800 feet

Mean annual precipitation: 10 to 18 inches Mean annual air temperature: 58 to 62 degrees F

Frost-free period: 195 to 210 days

Farmland classification: Not prime farmland

Map Unit Composition

Ector and similar soils: 100 percent

Estimates are based on observations, descriptions, and transects of the mapunit.

Description of Ector

Setting

Landform: Hills, ridges

Landform position (two-dimensional): Shoulder, backslope, footslope, toeslope Landform position (three-dimensional): Crest, nose slope, side slope, head slope

Down-slope shape: Convex Across-slope shape: Linear

Parent material: Residuum weathered from limestone

Typical profile

H1 - 0 to 6 inches: very cobbly loam

H2 - 6 to 60 inches: bedrock

Properties and qualities

Slope: 0 to 9 percent

Depth to restrictive feature: 4 to 20 inches to lithic bedrock

Drainage class: Well drained Runoff class: Medium

Capacity of the most limiting layer to transmit water (Ksat): Moderately low to high

(0.06 to 2.00 in/hr)

Depth to water table: More than 80 inches

Frequency of flooding: None Frequency of ponding: None

Calcium carbonate, maximum content: 60 percent

Maximum salinity: Nonsaline to slightly saline (0.0 to 4.0 mmhos/cm)

Sodium adsorption ratio, maximum: 1.0

Available water supply, 0 to 60 inches: Very low (about 0.5 inches)

Interpretive groups

Land capability classification (irrigated): None specified

Land capability classification (nonirrigated): 7s

Hydrologic Soil Group: D

Ecological site: R070DY158NM - Very Shallow

Hydric soil rating: No







Appendix III

NMOCD Correspondence C-141 Forms From: Jeremy Haass To: Rebecca Pons

Subject: FW: [EXTERNAL] Luke BAV Federal Com 1 (nAPP2207748537) Sampling Notification

Thursday, March 31, 2022 2:14:45 PM Date:

Attachments: image001.jpg image002.png

This message originated from an **External Source**. Please use proper judgment and caution when opening attachments, clicking links, or responding to this email.

FYI

From: Tina Huerta <Tina Huerta@eogresources.com>

Sent: Thursday, March 31, 2022 10:34 AM

To: Artesia S&E Spill Remediation <Artesia_S&E_Spill_Remediation@eogresources.com>; Artesia Regulatory < Artesia Regulatory@eogresources.com >

Subject: FW: [EXTERNAL] Luke BAV Federal Com 1 (nAPP2207748537) Sampling Notification

fyi

From: Hamlet, Robert, EMNRD < Robert. Hamlet@state.nm.us >

Sent: Wednesday, March 30, 2022 8:28 AM

To: Tina Huerta < <u>Tina Huerta@eogresources.com</u>>

Cc: Artesia Regulatory < Artesia Regulatory@eogresources.com >; Bratcher, Mike, EMNRD <mike.bratcher@state.nm.us>; Hensley, Chad, EMNRD <<u>Chad.Hensley@state.nm.us</u>>; Velez, Nelson, EMNRD < Nelson. Velez@state.nm.us >; Nobui, Jennifer, EMNRD < Jennifer. Nobui@state.nm.us > Subject: RE: [EXTERNAL] Luke BAV Federal Com 1 (nAPP2207748537) Sampling Notification

CAUTION: This email originated from outside of the organization. Do not click links or open attachments unless you recognize the sender and know the content is safe.

Tina,

Thank you for the notification. Please include a copy of this and all notifications in the remedial and/or closure reports to ensure the notifications are documented in the project file.

Robert Hamlet • Environmental Specialist - Advanced **Environmental Bureau** EMNRD - Oil Conservation Division 811 S. First Street | Artesia, NM 88210 575.909.0302 | robert.hamlet@state.nm.us

http://www.emnrd.state.nm.us/OCD/



From: Tina Huerta < <u>Tina_Huerta@eogresources.com</u>>

Sent: Tuesday, March 29, 2022 3:00 PM

To: Hamlet, Robert, EMNRD < Robert. Hamlet@state.nm.us >; blm_nm_cfo_spill@blm.gov

Cc: Artesia S&E Spill Remediation <<u>Artesia_S&E_Spill_Remediation@eogresources.com</u>>; Artesia Regulatory <<u>Artesia_Regulatory@eogresources.com</u>>

Subject: [EXTERNAL] Luke BAV Federal Com 1 (nAPP2207748537) Sampling Notification

CAUTION: This email originated outside of our organization. Exercise caution prior to clicking on links or opening attachments.

Good afternoon,

EOG Resources, Inc. respectfully submits notification of sampling to be conducted at the below location.

Luke BAV Federal Com #1 J-3-21S-22E Eddy County, NM nAPP2207748537

Sampling will begin at 9:00 a.m. on Friday, April 1, 2022.

Thank you,

Tina Hverta Regulatory Specialist Direct: 575.748.4168 Cell: 575.703.3121

Email: tina huerta@eogresources.com



Artesia Division

District I
1625 N. French Dr., Hobbs, NM 88240
District II
811 S. First St., Artesia, NM 88210
District III
1000 Rio Brazos Road, Aztec, NM 87410
District IV
1220 S. St. Francis Dr., Santa Fe, NM 87505

State of New Mexico Energy Minerals and Natural Resources Department

Oil Conservation Division 1220 South St. Francis Dr. Santa Fe, NM 87505 Form C-141
Revised August 24, 2018
Submit to appropriate OCD District office

Incident ID	nAPP2207748537
District RP	
Facility ID	
Application ID	

Release Notification

Responsible Party

Responsible	Party EOG	Resources, Inc.		OGR	OGRID 7377		
Contact Nam		y Haass		Cont	Contact Telephone 575-748-1471		
Contact ema	il Jeremy_	_Haass@eogres	ources.com	Incid	ent # nAPP2207748537		
Contact mail	ing address	104 S. 4th Stre	et, Artesia, NN	/I 88210			
			Location	of Releas	e Source		
Latitude 32.	505287		(NAD 83 in dec	Longi cimal degrees to	ude104.68875 5 decimal places)		
Site Name Lu	uke BAV F	ederal Com #1		Site	ype Wellhead		
Date Release	Discovered	3/17/2022		API#	30-015-31947		
Unit Letter	Section	Township	Range		County		
J	3	21S	22E	E	ldy		
	Materia	Federal Tr	Nature and	d Volume	pecific justification for the volumes provided below)		
Crude Oil			^{d (bbls)} Unknow		Volume Recovered (bbls)0		
✓ Produced	Water		^{d (bbls)} Unknow		Volume Recovered (bbls) 0	_	
		Is the concentrat	ion of dissolved c >10,000 mg/l?	chloride in the	✓ Yes ☐ No		
Condensa	ite	Volume Release			Volume Recovered (bbls)		
Natural Gas Volume Released (Mcf)					Volume Recovered (Mcf)		
Other (de	scribe)	Volume/Weight	Released (provide	e units)	Volume/Weight Recovered (provide unit	s)	
Cause of Rel	The en	vironmental con	sultant investiga	ating the imp	no release volume is known or can be calcu acted area determined on 03/17/2022 that ost likely crossed the threshold for being a		

Received by OCD: 4/12/2022 11518556 AM
State of New Mexico
Page 2
Oil Conservation Division

- 73	30		- 4	-		_	-	-
$-\nu$	an	a	0	O	~	r.	8	7
	uz	C.	2	4	0	U	U.	
			Œ		/	_	,	

Incident ID NAPP2207748537

District RP
Facility ID
Application ID

Was this a major release as defined by 19.15.29.7(A) NMAC?	If YES, for what reason(s) does the respon	sible party consider this a major release?
☐ Yes ☑ No		
If YES, was immediate no	otice given to the OCD? By whom? To wh	om? When and by what means (phone, email, etc)?
	Initial Ro	esponse
The responsible	party must undertake the following actions immediatel	y unless they could create a safety hazard that would result in injury
✓ The source of the rele	ease has been stopped.	
✓ The impacted area has	s been secured to protect human health and	the environment.
Released materials ha	ave been contained via the use of berms or d	ikes, absorbent pads, or other containment devices.
<u> </u>	ecoverable materials have been removed and	
If all the actions described	d above have <u>not</u> been undertaken, explain v	vhy:
Per 19 15 29 8 B (4) NM	IAC the responsible party may commence re	emediation immediately after discovery of a release. If remediation
has begun, please attach	a narrative of actions to date. If remedial	efforts have been successfully completed or if the release occurred lease attach all information needed for closure evaluation.
		pest of my knowledge and understand that pursuant to OCD rules and
public health or the environr failed to adequately investig	ment. The acceptance of a C-141 report by the Cate and remediate contamination that pose a thre	Contains and perform corrective actions for releases which may endanger CD does not relieve the operator of liability should their operations have at to groundwater, surface water, human health or the environment. In responsibility for compliance with any other federal, state, or local laws
Printed Name: Jeremy	Haass	Title: Sr. Safety & Environmental Specialist
Signature: Ty Hus	55	Date: 3/18/2022
email: jeremy_haass@	@eogresources.com	Telephone: 575-748-1471
OCD Only		
Received by:Jocelyn H	Harimon	Date: 03/21/2022

District I
1625 N. French Dr., Hobbs, NM 88240
Phone: (575) 393-6161 Fax: (575) 393-0720

District II 811 S. First St., Artesia, NM 88210 Phone: (575) 748-1283 Fax: (575) 748-9720

District III 1000 Rio Brazos Rd., Aztec, NM 87410 Phone:(505) 334-6178 Fax:(505) 334-6170

1220 S. St Francis Dr., Santa Fe, NM 87505 Phone:(505) 476-3470 Fax:(505) 476-3462

State of New Mexico Energy, Minerals and Natural Resources Oil Conservation Division 1220 S. St Francis Dr. **Santa Fe, NM 87505**

CONDITIONS

Action 91386

CONDITIONS

Operator:	OGRID:
EOG RESOURCES INC	7377
P.O. Box 2267	Action Number:
Midland, TX 79702	91386
	Action Type:
	[C-141] Release Corrective Action (C-141)

CONDITIONS

Created By	Condition	Condition Date
jharimon	When submitting future reports regarding this release, please submit the calculations used or specific justification for the volumes reported on the initial C-	3/21/2022

	Page 24 of 52
Incident ID	nAPP2207748537
District RP	
Facility ID	
Application ID	

Site Assessment/Characterization

This information must be provided to the appropriate district office no later than 90 days after the release discovery date.

What is the shallowest depth to groundwater beneath the area affected by the release?	(ft bgs)
Did this release impact groundwater or surface water?	☐ Yes ⊠ No
Are the lateral extents of the release within 300 feet of a continuously flowing watercourse or any other significant watercourse?	☐ Yes ⊠ No
Are the lateral extents of the release within 200 feet of any lakebed, sinkhole, or playa lake (measured from the ordinary high-water mark)?	☐ Yes ⊠ No
Are the lateral extents of the release within 300 feet of an occupied permanent residence, school, hospital, institution, or church?	☐ Yes ⊠ No
Are the lateral extents of the release within 500 horizontal feet of a spring or a private domestic fresh water well used by less than five households for domestic or stock watering purposes?	☐ Yes ⊠ No
Are the lateral extents of the release within 1000 feet of any other fresh water well or spring?	☐ Yes ⊠ No
Are the lateral extents of the release within incorporated municipal boundaries or within a defined municipal fresh water well field?	☐ Yes ⊠ No
Are the lateral extents of the release within 300 feet of a wetland?	☐ Yes ⊠ No
Are the lateral extents of the release overlying a subsurface mine?	☐ Yes ⊠ No
Are the lateral extents of the release overlying an unstable area such as karst geology?	☐ Yes ⊠ No
Are the lateral extents of the release within a 100-year floodplain?	☐ Yes ⊠ No
Did the release impact areas not on an exploration, development, production, or storage site?	☐ Yes ⊠ No
Attach a comprehensive report (electronic submittals in .pdf format are preferred) demonstrating the lateral and ver contamination associated with the release have been determined. Refer to 19.15.29.11 NMAC for specifics.	tical extents of soil
Characterization Report Checklist: Each of the following items must be included in the report.	
 Scaled site map showing impacted area, surface features, subsurface features, delineation points, and monitoring well Field data □ Data table of soil contaminant concentration data □ Depth to water determination □ Determination of water sources and significant watercourses within ½-mile of the lateral extents of the release □ Boring or excavation logs □ Photographs including date and GIS information □ Topographic/Aerial maps □ Laboratory data including chain of custody 	ls.

If the site characterization report does not include completed efforts at remediation of the release, the report must include a proposed remediation plan. That plan must include the estimated volume of material to be remediated, the proposed remediation technique, proposed sampling plan and methods, anticipated timelines for beginning and completing the remediation. The closure criteria for a release are contained in Table 1 of 19.15.29.12 NMAC, however, use of the table is modified by site- and release-specific parameters.

Received by OCD: 4/12/2022 11:18:56 AM Form C-141 State of New Mexico Oil Conservation Division Page 4

Page 25 of 52

Incident ID	nAPP2207748537
District RP	
Facility ID	
Application ID	

I hereby certify that the information given above is true and complete to the best of my knowledge and understand that pursuant to OCD rules and regulations all operators are required to report and/or file certain release notifications and perform corrective actions for releases which may endanger public health or the environment. The acceptance of a C-141 report by the OCD does not relieve the operator of liability should their operations have failed to adequately investigate and remediate contamination that pose a threat to groundwater, surface water, human health or the environment. In addition, OCD acceptance of a C-141 report does not relieve the operator of responsibility for compliance with any other federal, state, or local laws and/or regulations.							
	e: _Sr. Safety & Environmental Specialist						
Signature:	Date: <u>4/8/2022</u>						
Email: <u>Jeremy_Haass@eogresouces.com</u> Telephone:	_575-748-1471						
OCD Only							
Received by:	Date:						

Page 26 of 52

Incident ID	nAPP2207748537
District RP	
Facility ID	
Application ID	

Remediation Plan

Remediation Plan Checklist: Each of the following items must be included in the plan.
 Detailed description of proposed remediation technique Scaled sitemap with GPS coordinates showing delineation points Estimated volume of material to be remediated Closure criteria is to Table 1 specifications subject to 19.15.29.12(C)(4) NMAC Proposed schedule for remediation (note if remediation plan timeline is more than 90 days OCD approval is required)
Deferral Requests Only: Each of the following items must be confirmed as part of any request for deferral of remediation.
Contamination must be in areas immediately under or around production equipment where remediation could cause a major facility deconstruction.
Extents of contamination must be fully delineated.
Contamination does not cause an imminent risk to human health, the environment, or groundwater.
I hereby certify that the information given above is true and complete to the best of my knowledge and understand that pursuant to OCD rules and regulations all operators are required to report and/or file certain release notifications and perform corrective actions for releases which may endanger public health or the environment. The acceptance of a C-141 report by the OCD does not relieve the operator of liability should their operations have failed to adequately investigate and remediate contamination that pose a threat to groundwater, surface water, human health or the environment. In addition, OCD acceptance of a C-141 report does not relieve the operator of responsibility for compliance with any other federal, state, or local laws and/or regulations.
Printed Name: Jeremy Haass Title:Sr. Safety & Environmental Specialist
Signature: Date:
Email: <u>Jeremy_Haass@eogresouces.com</u> Telephone: <u>575-748-1471</u>
OCD Only
Received by: Date:
Approved
Signature: Date:

Page 27 of 52

	- "g" - " "J"
Incident ID	nAPP2207748537
District RP	
Facility ID	
Application ID	

Closure

The responsible party must attach information demonstrating they have complied with all applicable closure requirements and any conditions or directives of the OCD. This demonstration should be in the form of a comprehensive report (electronic submittals in .pdf format are preferred) including a scaled site map, sampling diagrams, relevant field notes, photographs of any excavation prior to backfilling, laboratory data including chain of custody documents of final sampling, and a narrative of the remedial activities. Refer to 19.15.29.12 NMAC.

Closure Report Attachment Checklist: Each of the following	items must be included in the closure report.
A scaled site and sampling diagram as described in 19.15.29.	.11 NMAC
Photographs of the remediated site prior to backfill or photos must be notified 2 days prior to liner inspection)	s of the liner integrity if applicable (Note: appropriate OCD District office
☐ Laboratory analyses of final sampling (Note: appropriate OD	OC District office must be notified 2 days prior to final sampling)
☐ Description of remediation activities	
may endanger public health or the environment. The acceptance of should their operations have failed to adequately investigate and re human health or the environment. In addition, OCD acceptance of compliance with any other federal, state, or local laws and/or regul restore, reclaim, and re-vegetate the impacted surface area to the coaccordance with 19.15.29.13 NMAC including notification to the Operation of the Coaccordance with 19.15.29.13 NMAC including notification to the Coaccordance with 19.15.29.13 NMAC including notification with 19.15.29.13 NMAC inclu	lations. The responsible party acknowledges they must substantially onditions that existed prior to the release or their final land use in OCD when reclamation and re-vegetation are complete. itle: _Sr. Safety & Environmental Specialist
OCD Only	
Received by:	Date:
	y of liability should their operations have failed to adequately investigate and e water, human health, or the environment nor does not relieve the responsible l/or regulations.
Closure Approved by:	Date:
Printed Name:	Title:



Appendix IV

Photographic Documentation



Photograph No.1 Description:

Historical impact at wellhead



Photograph No.2 Description:

Pad Impact



Photograph No.3 Description:

Excavation



Photograph No.4 Description:

Excavation looking West





Photograph No.5 Description:

Backfill of excavation



Photograph No.6 Description:

Backfilled to grade



Appendix V

Laboratory Data



March 14, 2022

REBECCA PONS

TALON LPE

408 W. TEXAS AVE.

ARTESIA, NM 88210

RE: LUKE BAV FED COM 001

Enclosed are the results of analyses for samples received by the laboratory on 03/09/22 12:35.

Cardinal Laboratories is accredited through Texas NELAP under certificate number T104704398-21-14. Accreditation applies to drinking water, non-potable water and solid and chemical materials. All accredited analytes are denoted by an asterisk (*). For a complete list of accredited analytes and matrices visit the TCEQ website at www.tceq.texas.gov/field/ga/lab accred certif.html.

Cardinal Laboratories is accreditated through the State of Colorado Department of Public Health and Environment for:

Method EPA 552.2 Haloacetic Acids (HAA-5)
Method EPA 524.2 Total Trihalomethanes (TTHM)
Method EPA 524.4 Regulated VOCs (V1, V2, V3)

Accreditation applies to public drinking water matrices.

Celey D. Keene

This report meets NELAP requirements and is made up of a cover page, analytical results, and a copy of the original chain-of-custody. If you have any questions concerning this report, please feel free to contact me.

Sincerely,

Celey D. Keene

Lab Director/Quality Manager



Analytical Results For:

TALON LPE
REBECCA PONS
408 W. TEXAS AVE.
ARTESIA NM, 88210
Fax To: (575) 745-8905

Received: 03/09/2022 Reported: 03/14/2022

Project Name: LUKE BAV FED COM 001

Project Number: 700438.292.01

Project Location: EOG - EDDY CO NM

Sampling Date: 03/07/2022

Sampling Type: Soil

Sampling Condition: Cool & Intact
Sample Received By: Tamara Oldaker

Sample ID: S - 1 0.5' (H220944-01)

BTEX 8021B	mg/kg		Analyzed By: MS\						
Analyte	Result	Reporting Limit	Analyzed	Method Blank	BS	% Recovery	True Value QC	RPD	Qualifier
Benzene*	<0.050	0.050	03/12/2022	ND	2.03	101	2.00	5.47	
Toluene*	<0.050	0.050	03/12/2022	ND	2.02	101	2.00	5.33	
Ethylbenzene*	<0.050	0.050	03/12/2022	ND	2.02	101	2.00	5.03	
Total Xylenes*	<0.150	0.150	03/12/2022	ND	6.21	104	6.00	5.01	
Total BTEX	<0.300	0.300	03/12/2022	ND					
Surrogate: 4-Bromofluorobenzene (PID	105	% 69.9-14	0						
Chloride, SM4500CI-B	mg/kg		Analyzed By: GM						
Analyte	Result	Reporting Limit	Analyzed	Method Blank	BS	% Recovery	True Value QC	RPD	Qualifier
Chloride	25600	16.0	03/11/2022	ND	400	100	400	3.92	
TPH 8015M	mg,	'kg	Analyze	d By: MS					
Analyte	Result	Reporting Limit	Analyzed	Method Blank	BS	% Recovery	True Value QC	RPD	Qualifier
GRO C6-C10*	<10.0	10.0	03/11/2022	ND	221	110	200	10.2	
DRO >C10-C28*	12.7	10.0	03/11/2022	ND	188	94.2	200	23.1	
EXT DRO >C28-C36	<10.0	10.0	03/11/2022	ND					
Surrogate: 1-Chlorooctane	110 5	% 66.9-13	6						
Surrogate: 1-Chlorooctadecane	113 9	% 59.5-14	2						

A ... - I. ... - - I D. .. MC\

Cardinal Laboratories *=Accredited Analyte

PLEASE NOTE: Liability and Damages. Cardinal's liability and client's exclusive remedy for any claim arising, whether based in contract or tort, shall be limited to the amount paid by client for analyses. All claims, including those for negligence and any other cause whistoever shall be deemed waived unless made in writing and received by Cardinal within thirty (30) days after completion of the applicable service. In no event shall Cardinal be liable for incidental or consequential damages, including, without limitation, business interruptions, loss of use, or loss of profits incurred by client, its subsidiaries, affiliates or successors arising out of or related to the performance of the services hereunder by Cardinal, regardless of whether such claim is based upon any of the above stated reasons or otherwise. Results relate only to the samples identified above. This report shall not be reproduced except in full with written approval of Cardinal Laboratories.

Celey & Freene



Analytical Results For:

TALON LPE
REBECCA PONS
408 W. TEXAS AVE.
ARTESIA NM, 88210
Fax To: (575) 745-8905

Received: 03/09/2022 Sampling Date: 03/07/2022

Reported: 03/14/2022 Sampling Type: Soil

Project Name: LUKE BAV FED COM 001 Sampling Condition: Cool & Intact
Project Number: 700438.292.01 Sample Received By: Tamara Oldaker

Applyzod By: MC\

Project Location: EOG - EDDY CO NM

ma/ka

Sample ID: S - 2 0.5' (H220944-02)

RTFY 8021R

BIEX 8021B	mg/kg		Analyzed By: MS\						
Analyte	Result	Reporting Limit	Analyzed	Method Blank	BS	% Recovery	True Value QC	RPD	Qualifier
Benzene*	<0.050	0.050	03/12/2022	ND	2.03	101	2.00	5.47	
Toluene*	<0.050	0.050	03/12/2022	ND	2.02	101	2.00	5.33	
Ethylbenzene*	<0.050	0.050	03/12/2022	ND	2.02	101	2.00	5.03	
Total Xylenes*	<0.150	0.150	03/12/2022	ND	6.21	104	6.00	5.01	
Total BTEX	<0.300	0.300	03/12/2022	ND					
Surrogate: 4-Bromofluorobenzene (PID	105	% 69.9-14	0						
Chloride, SM4500CI-B	mg/kg		Analyzed By: GM						
Analyte	Result	Reporting Limit	Analyzed	Method Blank	BS	% Recovery	True Value QC	RPD	Qualifier
Chloride	36800	16.0	03/11/2022	ND	400	100	400	3.92	
TPH 8015M	mg/kg		Analyzed By: MS						
Analyte	Result	Reporting Limit	Analyzed	Method Blank	BS	% Recovery	True Value QC	RPD	Qualifier
GRO C6-C10*	<10.0	10.0	03/11/2022	ND	221	110	200	10.2	
DRO >C10-C28*	<10.0	10.0	03/11/2022	ND	188	94.2	200	23.1	
EXT DRO >C28-C36	<10.0	10.0	03/11/2022	ND					
Surrogate: 1-Chlorooctane	110	% 66.9-13	6						
Surrogate: 1-Chlorooctadecane	108	% 59.5-14	2						

Cardinal Laboratories *=Accredited Analyte

PLEASE NOTE: Liability and Damages. Cardinal's liability and client's exclusive remedy for any claim arising, whether based in contract or tort, shall be limited to the amount paid by client for analyses. All claims, including those for negligence and any other cause whistoever shall be deemed waived unless made in writing and received by Cardinal within thirty (30) days after completion of the applicable service. In no event shall Cardinal be liable for incidental or consequential damages, including, without limitation, business interruptions, loss of use, or loss of profits incurred by client, its subsidiaries, affiliates or successors arising out of or related to the performance of the services hereunder by Cardinal, regardless of whether such claim is based upon any of the above stated reasons or otherwise. Results relate only to the samples identified above. This report shall not be reproduced except in full with written approval of Cardinal Laboratories.

Celey D. Kune



Analytical Results For:

TALON LPE
REBECCA PONS
408 W. TEXAS AVE.
ARTESIA NM, 88210
Fax To: (575) 745-8905

 Received:
 03/09/2022
 Sampling Date:
 03/07/2022

 Reported:
 03/14/2022
 Sampling Type:
 Soil

Project Name: LUKE BAV FED COM 001 Sampling Condition: Cool & Intact
Project Number: 700438.292.01 Sample Received By: Tamara Oldaker

Project Location: EOG - EDDY CO NM

Sample ID: S - 3 0.5' (H220944-03)

BTEX 8021B	mg/kg		Analyze	Analyzed By: MS\					
Analyte	Result	Reporting Limit	Analyzed	Method Blank	BS	% Recovery	True Value QC	RPD	Qualifier
Benzene*	<0.050	0.050	03/12/2022	ND	2.03	101	2.00	5.47	
Toluene*	<0.050	0.050	03/12/2022	ND	2.02	101	2.00	5.33	
Ethylbenzene*	<0.050	0.050	03/12/2022	ND	2.02	101	2.00	5.03	
Total Xylenes*	<0.150	0.150	03/12/2022	ND	6.21	104	6.00	5.01	
Total BTEX	<0.300	0.300	03/12/2022	ND					
Surrogate: 4-Bromofluorobenzene (PID	106	% 69.9-14	0						
Chloride, SM4500CI-B	mg/kg		Analyzed By: GM						
Analyte	Result	Reporting Limit	Analyzed	Method Blank	BS	% Recovery	True Value QC	RPD	Qualifier
Chloride	864	16.0	03/11/2022	ND	400	100	400	3.92	
TPH 8015M	mg/kg		Analyzed By: MS						
Analyte	Result	Reporting Limit	Analyzed	Method Blank	BS	% Recovery	True Value QC	RPD	Qualifier
GRO C6-C10*	<10.0	10.0	03/11/2022	ND	221	110	200	10.2	
DRO >C10-C28*	13.6	10.0	03/11/2022	ND	188	94.2	200	23.1	
EXT DRO >C28-C36	11.4	10.0	03/11/2022	ND					
Surrogate: 1-Chlorooctane	92.8	% 66.9-13	6						
Surrogate: 1-Chlorooctadecane	87.5	% 59.5-14	2						

Cardinal Laboratories

*=Accredited Analyte

PLEASE NOTE: Liability and Damages. Cardinal's liability and client's exclusive remedy for any claim arising, whether based in contract or tort, shall be limited to the amount paid by client for analyses. All claims, including those for negligence and any other cause whistoever shall be deemed waived unless made in writing and received by Cardinal within thirty (30) days after completion of the applicable service. In no event shall Cardinal be liable for incidental or consequential damages, including, without limitation, business interruptions, loss of use, or loss of profits incurred by client, its subsidiaries, affiliates or successors arising out of or related to the performance of the services hereunder by Cardinal, regardless of whether such claim is based upon any of the above stated reasons or otherwise. Results relate only to the samples identified above. This report shall not be reproduced except in full with written approval of Cardinal Laboratories.

Celey D. Keine



Analytical Results For:

TALON LPE **REBECCA PONS** 408 W. TEXAS AVE. ARTESIA NM, 88210 Fax To: (575) 745-8905

Received: 03/09/2022 Sampling Date: 03/07/2022

Reported: 03/14/2022 Sampling Type: Soil

Project Name: LUKE BAV FED COM 001 Sampling Condition: Cool & Intact Project Number: 700438.292.01 Sample Received By: Tamara Oldaker

Project Location: EOG - EDDY CO NM

Sample ID: S - 4 0.5' (H220944-04)

BTEX 8021B	mg/kg		Analyzed By: MS\						
Analyte	Result	Reporting Limit	Analyzed	Method Blank	BS	% Recovery	True Value QC	RPD	Qualifier
Benzene*	<0.050	0.050	03/12/2022	ND	2.03	101	2.00	5.47	
Toluene*	<0.050	0.050	03/12/2022	ND	2.02	101	2.00	5.33	
Ethylbenzene*	<0.050	0.050	03/12/2022	ND	2.02	101	2.00	5.03	
Total Xylenes*	<0.150	0.150	03/12/2022	ND	6.21	104	6.00	5.01	
Total BTEX	<0.300	0.300	03/12/2022	ND					
Surrogate: 4-Bromofluorobenzene (PID	106 9	69.9-14	0						
Chloride, SM4500CI-B	mg/kg		Analyzed By: GM						
Analyte	Result	Reporting Limit	Analyzed	Method Blank	BS	% Recovery	True Value QC	RPD	Qualifier
Chloride	112	16.0	03/11/2022	ND	400	100	400	3.92	
TPH 8015M	mg/kg		Analyzed By: MS						
Analyte	Result	Reporting Limit	Analyzed	Method Blank	BS	% Recovery	True Value QC	RPD	Qualifier
GRO C6-C10*	<10.0	10.0	03/14/2022	ND	221	110	200	10.2	
DRO >C10-C28*	<10.0	10.0	03/14/2022	ND	188	94.2	200	23.1	
EXT DRO >C28-C36	<10.0	10.0	03/14/2022	ND					
Surrogate: 1-Chlorooctane	96.9	% 66.9-13	6						
Surrogate: 1-Chlorooctadecane	110 9	6 59.5-14	2						

Cardinal Laboratories *=Accredited Analyte

PLEASE NOTE: Liability and Damages. Cardinal's liability and client's exclusive remedy for any claim arising, whether based in contract or tort, shall be limited to the amount paid by client for analyses. All claims, including those for negligence and any other cause whatsoever shall be deemed waived unless made in writing and received by Cardinal within thirty (30) days after completion of the applicable service. In no event shall Cardinal be liable for incidental or consequential damages, including, without limitation, business interruptions, loss of use, or loss of profits incurred by client, its subsidiaries, affiliates or successors arising out of or related to the performance of the services hereunder by Cardinal, regardless of whether such claim is based upon any of the above stated reasons or otherwise. Results relate only to the samples identified above. This report shall not be reproduced except in full with written approval of Cardinal Laboratories.

Celey D. Keine



Analytical Results For:

TALON LPE **REBECCA PONS** 408 W. TEXAS AVE. ARTESIA NM, 88210 Fax To: (575) 745-8905

Received: 03/09/2022 Sampling Date: 03/07/2022

Reported: 03/14/2022 Sampling Type: Soil

Project Name: LUKE BAV FED COM 001 Sampling Condition: Cool & Intact Project Number: 700438.292.01 Sample Received By: Tamara Oldaker

Project Location: EOG - EDDY CO NM

Sample ID: S - 5 0.5' (H220944-05)

BTEX 8021B	mg/	kg	Analyze	d By: MS\					
Analyte	Result	Reporting Limit	Analyzed	Method Blank	BS	% Recovery	True Value QC	RPD	Qualifier
Benzene*	<0.050	0.050	03/12/2022	ND	2.03	101	2.00	5.47	
Toluene*	<0.050	0.050	03/12/2022	ND	2.02	101	2.00	5.33	
Ethylbenzene*	<0.050	0.050	03/12/2022	ND	2.02	101	2.00	5.03	
Total Xylenes*	<0.150	0.150	03/12/2022	ND	6.21	104	6.00	5.01	
Total BTEX	<0.300	0.300	03/12/2022	ND					
Surrogate: 4-Bromofluorobenzene (PID	105 %	69.9-14	0						
Chloride, SM4500CI-B	mg/	kg	Analyze	d By: GM					
Analyte	Result	Reporting Limit	Analyzed	Method Blank	BS	% Recovery	True Value QC	RPD	Qualifier
Chloride	336	16.0	03/11/2022	ND	400	100	400	3.92	
TPH 8015M	mg/	kg	Analyze	d By: MS					
Analyte	Result	Reporting Limit	Analyzed	Method Blank	BS	% Recovery	True Value QC	RPD	Qualifier
GRO C6-C10*	<10.0	10.0	03/11/2022	ND	221	110	200	10.2	
DRO >C10-C28*	<10.0	10.0	03/11/2022	ND	188	94.2	200	23.1	
EXT DRO >C28-C36	<10.0	10.0	03/11/2022	ND					
Surrogate: 1-Chlorooctane	84.9	% 66.9-13	6						
Surrogate: 1-Chlorooctadecane	78.9	% 59.5-14	2						

Cardinal Laboratories *=Accredited Analyte

PLEASE NOTE: Liability and Damages. Cardinal's liability and client's exclusive remedy for any claim arising, whether based in contract or tort, shall be limited to the amount paid by client for analyses. All claims, including those for negligence and any other cause whatsoever shall be deemed waived unless made in writing and received by Cardinal within thirty (30) days after completion of the applicable service. In no event shall Cardinal be liable for incidental or consequential damages, including, without limitation, business interruptions, loss of use, or loss of profits incurred by client, its subsidiaries, affiliates or successors arising out of or related to the performance of the services hereunder by Cardinal, regardless of whether such claim is based upon any of the above stated reasons or otherwise. Results relate only to the samples identified above. This report shall not be reproduced except in full with written approval of Cardinal Laboratories.

Celey D. Keine



Analytical Results For:

TALON LPE REBECCA PONS 408 W. TEXAS AVE. ARTESIA NM, 88210

Fax To: (575) 745-8905

Received: 03/09/2022 Sampling Date: 03/07/2022

Reported: 03/14/2022 Sampling Type: Soil

Project Name: LUKE BAV FED COM 001 Sampling Condition: Cool & Intact
Project Number: 700438.292.01 Sample Received By: Tamara Oldaker

Project Location: EOG - EDDY CO NM

Sample ID: S - 6 0.5' (H220944-06)

BTEX 8021B	mg	/kg	Analyze	ed By: MS\					
Analyte	Result	Reporting Limit	Analyzed	Method Blank	BS	% Recovery	True Value QC	RPD	Qualifier
Benzene*	<0.050	0.050	03/12/2022	ND	2.02	101	2.00	3.77	QR-03
Toluene*	<0.050	0.050	03/12/2022	ND	2.01	100	2.00	4.41	QR-03
Ethylbenzene*	<0.050	0.050	03/12/2022	ND	2.01	100	2.00	3.79	QR-03
Total Xylenes*	<0.150	0.150	03/12/2022	ND	6.21	103	6.00	2.92	QR-03
Total BTEX	<0.300	0.300	03/12/2022	ND					
Surrogate: 4-Bromofluorobenzene (PID	107	% 69.9-14	0						
Chloride, SM4500CI-B	mg	mg/kg Analyzed By: GM							
Analyte	Result	Reporting Limit	Analyzed	Method Blank	BS	% Recovery	True Value QC	RPD	Qualifier
Chloride	528	16.0	03/11/2022	ND	400	100	400	3.92	
TPH 8015M	mg	/kg	Analyze	ed By: MS					
Analyte	Result	Reporting Limit	Analyzed	Method Blank	BS	% Recovery	True Value QC	RPD	Qualifier
GRO C6-C10*	<10.0	10.0	03/11/2022	ND	221	110	200	10.2	
DRO >C10-C28*	13.0	10.0	03/11/2022	ND	188	94.2	200	23.1	
EXT DRO >C28-C36	<10.0	10.0	03/11/2022	ND					
Surrogate: 1-Chlorooctane	78.1	% 66.9-13	6						
Surrogate: 1-Chlorooctadecane	78.6	% 59.5-14	2						

Cardinal Laboratories

*=Accredited Analyte

PLEASE NOTE: Liability and Damages. Cardinal's liability and client's exclusive remedy for any claim arising, whether based in contract or tort, shall be limited to the amount paid by client for analyses. All claims, including those for negligence and any other cause whistoever shall be deemed waived unless made in writing and received by Cardinal within thirty (30) days after completion of the applicable service. In no event shall Cardinal be liable for incidental or consequential damages, including, without limitation, business interruptions, loss of use, or loss of profits incurred by client, its subsidiaries, affiliates or successors arising out of or related to the performance of the services hereunder by Cardinal, regardless of whether such claim is based upon any of the above stated reasons or otherwise. Results related only to the samples identified above. This report shall not be reproduced except in full with written approval of Cardinal Laboratories.

Celey D. Keene



Notes and Definitions

QR-04 The RPD for the BS/BSD was outside of historical limits.

QR-03 The RPD value for the sample duplicate or MS/MSD was outside of QC acceptance limits due to matrix interference. QC batch

accepted based on LCS and/or LCSD recovery and/or RPD values.

ND Analyte NOT DETECTED at or above the reporting limit

RPD Relative Percent Difference

** Samples not received at proper temperature of 6°C or below.

*** Insufficient time to reach temperature.

- Chloride by SM4500Cl-B does not require samples be received at or below 6°C

Samples reported on an as received basis (wet) unless otherwise noted on report

Cardinal Laboratories *=Accredited Analyte

PLEASE NOTE: Liability and Damages. Cardinal's liability and client's exclusive remedy for any claim arising, whether based in contract or tort, shall be limited to the amount paid by client for analyses. All claims, including those for negligence and any other cause whistoever shall be deemed waived unless made in writing and received by Cardinal within thirty (30) days after completion of the applicable service. In no event shall Cardinal be liable for incidental or consequential damages, including, without limitation, business interruptions, loss of use, or loss of profits incurred by client, its subsidiaries, affiliates or successors arising out of or related to the performance of the services hereunder by Cardinal, regardless of whether such claim is based upon any of the above stated reasons or otherwise. Results relate only to the samples identified above. This report shall not be reproduced except in full with written approval of Cardinal Laboratories.

Celeg & Freene

CARDINAL

CHAIN-OF-CUSTODY AND ANALYSIS REQUEST

101 East Marland, Hobbs, NM 88240 (575) 393-2326 FAX (575) 393-2476

	I alon LPE	8/1/170	
Project Manager:	Crows	P.O. #:	ANALYSIS REQUEST
Address: 408 W.	W. Texas Ave	Company:	
city: Artesia	State: NM Zip: 88210	Attn:	
Phone #: 575.746.8768	746.8768 Fax #:	Address:	
Project #: 780	18438/292.61 Project Owner:	City:	
Project Name:	MIC BAV Fed Con CO)	State: Zip:	
Project Location:	EDD4	#	
Sampler Name:	N David	יוכוק אי	
FOR LARTISE ONLY	X. TARTE	Fax #:	
ON CAB CONCT	MATRIX	PRESERV. SAMPLING	
3	IERS /ATER		- = Y +\.
H4210944	(G)RAB C # CONTAI GROUND WASTEW SOIL DIL	SLUDGE DTHER: ACID/BAS DE / COO DTHER:	BT
3-	0.1 0.5	7	
16) O	2:35	
- (V.C. 00 71	04:6	
N	いいてつご	£ .	
6	N. 10 0:51		
		W 2:55	S X X X X
PLEASE NOTE: Liability and	PLEASE NOTE: Liability and Damages, Cardina's liability and client's exclusive remedy for any set.		
service. In no event shall Care affiliates or suppessors arising Relinguise hed Ry.	service, In no event shall Cardinal be liable for incidental or other cause whatsoever shall be deemed walved unless made in writing and received by Cardinal within 30 days after completion of the applicable affiliates or suggested arising out of or related to the performance of services hereunded by Cardinal, tegardless of whether such claim is based upon any of the above stand reserved. Relinguished By:	and received by Cardinal within 30 days after completion ris, loss of use, or loss of profits incurred by client, its substitution is based upon any of the above stated rescore or other lists because or other lists and the second or other lists a	for the difference of the applicable of the appl
\\ \\ \\ \\ \\ \\ \\ \\ \\ \\ \\ \\ \\	Times 25	Phone Result: Fax Result:	tesult: ☐ Yes ☐ No Add'I Phone #: Ult: ☐ Yes ☐ No Add'I Fax #:
Relinquished By:		Address	Ashare
Delivered By: (Circle One) Sampler - UPS - Bus - Other	- Bus - Other: 14 c #1/3 Sample Condition	dition CHECKED BY: (Initials)	
† Cardinal c	# 1	o (575) 393-2326	

Page 9 of 9



April 07, 2022

REBECCA PONS

TALON LPE

408 W. TEXAS AVE.

ARTESIA, NM 88210

RE: LUKE BAV FED COM 001

Enclosed are the results of analyses for samples received by the laboratory on 04/04/22 9:00.

Cardinal Laboratories is accredited through Texas NELAP under certificate number T104704398-21-14. Accreditation applies to drinking water, non-potable water and solid and chemical materials. All accredited analytes are denoted by an asterisk (*). For a complete list of accredited analytes and matrices visit the TCEQ website at www.tceq.texas.gov/field/ga/lab_accred_certif.html.

Cardinal Laboratories is accreditated through the State of Colorado Department of Public Health and Environment for:

Method EPA 552.2 Haloacetic Acids (HAA-5)
Method EPA 524.2 Total Trihalomethanes (TTHM)
Method EPA 524.4 Regulated VOCs (V1, V2, V3)

Accreditation applies to public drinking water matrices.

Celey D. Keine

This report meets NELAP requirements and is made up of a cover page, analytical results, and a copy of the original chain-of-custody. If you have any questions concerning this report, please feel free to contact me.

Sincerely,

Celey D. Keene

Lab Director/Quality Manager



Analytical Results For:

TALON LPE
REBECCA PONS
408 W. TEXAS AVE.
ARTESIA NM, 88210
Fax To: (575) 745-8905

Received: 04/04/2022 Reported: 04/07/2022

Project Name: LUKE BAV FED COM 001 Project Number: 700438.291.01

Project Location: EOG - EDDY CO NM

Sampling Date: 04/01/2022

Sampling Type: Soil

Sampling Condition: Cool & Intact
Sample Received By: Shalyn Rodriguez

Sample ID: S - 1 A 3' (H221324-01)

BTEX 8021B	mg,	/kg	Analyze	d By: MS\					
Analyte	Result	Reporting Limit	Analyzed	Method Blank	BS	% Recovery	True Value QC	RPD	Qualifier
Benzene*	<0.050	0.050	04/05/2022	ND	2.17	109	2.00	7.52	
Toluene*	<0.050	0.050	04/05/2022	ND	2.16	108	2.00	8.38	
Ethylbenzene*	<0.050	0.050	04/05/2022	ND	2.14	107	2.00	7.55	
Total Xylenes*	<0.150	0.150	04/05/2022	ND	6.63	111	6.00	7.31	
Total BTEX	<0.300	0.300	04/05/2022	ND					
Surrogate: 4-Bromofluorobenzene (PID	105	% 69.9-14	0						
Chloride, SM4500CI-B	mg/kg		Analyze	d By: AC					
Analyte	Result	Reporting Limit	Analyzed	Method Blank	BS	% Recovery	True Value QC	RPD	Qualifier
Chloride	288	16.0	04/05/2022	ND	432	108	400	3.77	
TPH 8015M	mg,	/kg	Analyze	d By: MS					
Analyte	Result	Reporting Limit	Analyzed	Method Blank	BS	% Recovery	True Value QC	RPD	Qualifier
GRO C6-C10*	<10.0	10.0	04/05/2022	ND	178	89.2	200	0.584	QM-07
DRO >C10-C28*	<10.0	10.0	04/05/2022	ND	202	101	200	6.22	
EXT DRO >C28-C36	<10.0	10.0	04/05/2022	ND					
Surrogate: 1-Chlorooctane	71.2	% 66.9-13	6						
Surrogate: 1-Chlorooctadecane	70.8	% 59.5-14	2						

Cardinal Laboratories *=Accredited Analyte

PLEASE NOTE: Liability and Damages. Cardinal's liability and client's exclusive remedy for any claim arising, whether based in contract or tort, shall be limited to the amount paid by client for analyses. All claims, including those for negligence and any other cause whistoever shall be deemed waived unless made in writing and received by Cardinal within thirty (30) days after completion of the applicable service. In no event shall Cardinal be liable for incidental or consequential damages, including, without limitation, business interruptions, loss of use, or loss of profits incurred by client, its subsidiaries, affiliates or successors arising out of or related to the performance of the services hereunder by Cardinal, regardless of whether such claim is based upon any of the above stated reasons or otherwise. Results related only to the samples identified above. This report shall not be reproduced except in full with written approval of Cardinal Laboratories.

Celey D. Keine



Analytical Results For:

TALON LPE
REBECCA PONS
408 W. TEXAS AVE.
ARTESIA NM, 88210
Fax To: (575) 745-8905

Received: 04/04/2022 Sampling Date: 04/01/2022

Reported: 04/07/2022 Sampling Type: Soil
Project Name: LUKE BAV FED COM 001 Sampling Condition: Coo

Project Name: LUKE BAV FED COM 001 Sampling Condition: Cool & Intact
Project Number: 700438.291.01 Sample Received By: Shalyn Rodriguez

Project Location: EOG - EDDY CO NM

Sample ID: S - 2 A 3' (H221324-02)

BTEX 8021B	mg	/kg	Analyze	d By: MS\					
Analyte	Result	Reporting Limit	Analyzed	Method Blank	BS	% Recovery	True Value QC	RPD	Qualifier
Benzene*	<0.050	0.050	04/05/2022	ND	2.17	109	2.00	7.52	
Toluene*	<0.050	0.050	04/05/2022	ND	2.16	108	2.00	8.38	
Ethylbenzene*	<0.050	0.050	04/05/2022	ND	2.14	107	2.00	7.55	
Total Xylenes*	<0.150	0.150	04/05/2022	ND	6.63	111	6.00	7.31	
Total BTEX	<0.300	0.300	04/05/2022	ND					
Surrogate: 4-Bromofluorobenzene (PID	105	% 69.9-14	0						
Chloride, SM4500CI-B	mg,	/kg	Analyze	d By: AC					
Analyte	Result	Reporting Limit	Analyzed	Method Blank	BS	% Recovery	True Value QC	RPD	Qualifier
Chloride	224	16.0	04/05/2022	ND	432	108	400	3.77	
TPH 8015M	mg,	/kg	Analyze	d By: MS					
Analyte	Result	Reporting Limit	Analyzed	Method Blank	BS	% Recovery	True Value QC	RPD	Qualifier
GRO C6-C10*	<10.0	10.0	04/05/2022	ND	178	89.2	200	0.584	
DRO >C10-C28*	<10.0	10.0	04/05/2022	ND	202	101	200	6.22	
EXT DRO >C28-C36	<10.0	10.0	04/05/2022	ND					
Surrogate: 1-Chlorooctane	76.5	% 66.9-13	6						
Surrogate: 1-Chlorooctadecane	75.6	% 59.5-14	2						

Cardinal Laboratories *=Accredited Analyte

PLEASE NOTE: Liability and Damages. Cardinal's liability and client's exclusive remedy for any claim arising, whether based in contract or tort, shall be limited to the amount paid by client for analyses. All claims, including those for negligence and any other cause whistoever shall be deemed waived unless made in writing and received by Cardinal within thirty (30) days after completion of the applicable service. In no event shall Cardinal be liable for incidental or consequential damages, including, without limitation, business interruptions, loss of use, or loss of profits incurred by client, its subsidiaries, affiliates or successors arising out of or related to the performance of the services hereunder by Cardinal, regardless of whether such claim is based upon any of the above stated reasons or otherwise. Results relate only to the samples identified above. This report shall not be reproduced except in full with written approval of Cardinal Laboratories.

Celey & Keene



Analytical Results For:

TALON LPE **REBECCA PONS** 408 W. TEXAS AVE. ARTESIA NM, 88210 Fax To: (575) 745-8905

Received: 04/04/2022 Sampling Date: 04/01/2022 Reported: 04/07/2022 Sampling Type: Soil

Project Name: LUKE BAV FED COM 001 Sampling Condition: Cool & Intact Project Number: 700438.291.01 Sample Received By: Shalyn Rodriguez

Project Location: EOG - EDDY CO NM

Sample ID: S - 3 A 3' (H221324-03)

BTEX 8021B	mg/	kg	Analyze	d By: MS\					
Analyte	Result	Reporting Limit	Analyzed	Method Blank	BS	% Recovery	True Value QC	RPD	Qualifier
Benzene*	<0.050	0.050	04/05/2022	ND	2.17	109	2.00	7.52	
Toluene*	<0.050	0.050	04/05/2022	ND	2.16	108	2.00	8.38	
Ethylbenzene*	<0.050	0.050	04/05/2022	ND	2.14	107	2.00	7.55	
Total Xylenes*	<0.150	0.150	04/05/2022	ND	6.63	111	6.00	7.31	
Total BTEX	<0.300	0.300	04/05/2022	ND					
Surrogate: 4-Bromofluorobenzene (PID	105 %	69.9-14	0						
Chloride, SM4500Cl-B	mg/	kg	Analyze	d By: AC					
Analyte	Result	Reporting Limit	Analyzed	Method Blank	BS	% Recovery	True Value QC	RPD	Qualifier
Chloride	80.0	16.0	04/05/2022	ND	432	108	400	3.77	
TPH 8015M	mg/	kg	Analyze	d By: MS					
Analyte	Result	Reporting Limit	Analyzed	Method Blank	BS	% Recovery	True Value QC	RPD	Qualifier
GRO C6-C10*	<10.0	10.0	04/05/2022	ND	178	89.2	200	0.584	
DRO >C10-C28*	<10.0	10.0	04/05/2022	ND	202	101	200	6.22	
EXT DRO >C28-C36	<10.0	10.0	04/05/2022	ND					
Surrogate: 1-Chlorooctane	76.8	% 66.9-13	6						
Surrogate: 1-Chlorooctadecane	77.5	% 59.5-14	2						

Cardinal Laboratories *=Accredited Analyte

PLEASE NOTE: Liability and Damages. Cardinal's liability and client's exclusive remedy for any claim arising, whether based in contract or tort, shall be limited to the amount paid by client for analyses. All claims, including those for negligence and any other cause whatsoever shall be deemed waived unless made in writing and received by Cardinal within thirty (30) days after completion of the applicable service. In no event shall Cardinal be liable for incidental or consequential damages, including, without limitation, business interruptions, loss of use, or loss of profits incurred by client, its subsidiaries, affiliates or successors arising out of or related to the performance of the services hereunder by Cardinal, regardless of whether such claim is based upon any of the above stated reasons or otherwise. Results relate only to the samples identified above. This report shall not be reproduced except in full with written approval of Cardinal Laboratories.

Celey D. Keine



Analytical Results For:

TALON LPE
REBECCA PONS
408 W. TEXAS AVE.
ARTESIA NM, 88210
Fax To: (575) 745-8905

 Received:
 04/04/2022
 Sampling Date:
 04/01/2022

 Reported:
 04/07/2022
 Sampling Type:
 Soil

Project Name: LUKE BAV FED COM 001 Sampling Condition: Cool & Intact
Project Number: 700438.291.01 Sample Received By: Shalyn Rodriguez

Project Location: EOG - EDDY CO NM

Sample ID: S - 4 A 3' (H221324-04)

BTEX 8021B	mg	/kg	Analyze	d By: MS\					
Analyte	Result	Reporting Limit	Analyzed	Method Blank	BS	% Recovery	True Value QC	RPD	Qualifier
Benzene*	<0.050	0.050	04/05/2022	ND	2.17	109	2.00	7.52	
Toluene*	<0.050	0.050	04/05/2022	ND	2.16	108	2.00	8.38	
Ethylbenzene*	<0.050	0.050	04/05/2022	ND	2.14	107	2.00	7.55	
Total Xylenes*	<0.150	0.150	04/05/2022	ND	6.63	111	6.00	7.31	
Total BTEX	<0.300	0.300	04/05/2022	ND					
Surrogate: 4-Bromofluorobenzene (PID	105	% 69.9-14	0						
Chloride, SM4500CI-B	mg,	mg/kg Analyzed By: AC							
Analyte	Result	Reporting Limit	Analyzed	Method Blank	BS	% Recovery	True Value QC	RPD	Qualifier
Chloride	80.0	16.0	04/05/2022	ND	432	108	400	3.77	
TPH 8015M	mg,	/kg	Analyze	ed By: MS					
Analyte	Result	Reporting Limit	Analyzed	Method Blank	BS	% Recovery	True Value QC	RPD	Qualifier
GRO C6-C10*	<10.0	10.0	04/05/2022	ND	178	89.2	200	0.584	
DRO >C10-C28*	<10.0	10.0	04/05/2022	ND	202	101	200	6.22	
EXT DRO >C28-C36	<10.0	10.0	04/05/2022	ND					
Surrogate: 1-Chlorooctane	78.6	% 66.9-13	6						
Surrogate: 1-Chlorooctadecane	79.4	% 59.5-14	22						

Cardinal Laboratories *=Accredited Analyte

PLEASE NOTE: Liability and Damages. Cardinal's liability and client's exclusive remedy for any claim arising, whether based in contract or tort, shall be limited to the amount paid by client for analyses. All claims, including those for negligence and any other cause whistoever shall be deemed waived unless made in writing and received by Cardinal within thirty (30) days after completion of the applicable service. In no event shall Cardinal be liable for incidental or consequential damages, including, without limitation, business interruptions, loss of use, or loss of profits incurred by client, its subsidiaries, affiliates or successors arising out of or related to the performance of the services hereunder by Cardinal, regardless of whether such claim is based upon any of the above stated reasons or otherwise. Results related only to the samples identified above. This report shall not be reproduced except in full with written approval of Cardinal Laboratories.

Celey D. Keene



Analytical Results For:

TALON LPE **REBECCA PONS** 408 W. TEXAS AVE. ARTESIA NM, 88210

Fax To: (575) 745-8905

Received: 04/04/2022 Sampling Date: 04/01/2022 Reported: 04/07/2022 Sampling Type: Soil

Project Name: LUKE BAV FED COM 001 Sampling Condition: Cool & Intact Project Number: 700438.291.01 Sample Received By: Shalyn Rodriguez

Applyzod By: MC\

Project Location: EOG - EDDY CO NM

ma/ka

Sample ID: SW 1 (H221324-05)

RTFY 8021R

BIEX 8021B	mg	/ kg	Analyze	a By: MS\					
Analyte	Result	Reporting Limit	Analyzed	Method Blank	BS	% Recovery	True Value QC	RPD	Qualifier
Benzene*	<0.050	0.050	04/05/2022	ND	2.17	109	2.00	7.52	
Toluene*	<0.050	0.050	04/05/2022	ND	2.16	108	2.00	8.38	
Ethylbenzene*	<0.050	0.050	04/05/2022	ND	2.14	107	2.00	7.55	
Total Xylenes*	<0.150	0.150	04/05/2022	ND	6.63	111	6.00	7.31	
Total BTEX	<0.300	0.300	04/05/2022	ND					
Surrogate: 4-Bromofluorobenzene (PID	105	% 69.9-14	0						
Chloride, SM4500CI-B	mg	/kg	Analyzed By: AC						
Analyte	Result	Reporting Limit	Analyzed	Method Blank	BS	% Recovery	True Value QC	RPD	Qualifier
Chloride	96.0	16.0	04/05/2022	ND	432	108	400	3.77	
TPH 8015M	mg	/kg	Analyze	d By: MS					
Analyte	Result	Reporting Limit	Analyzed	Method Blank	BS	% Recovery	True Value QC	RPD	Qualifier
GRO C6-C10*	<10.0	10.0	04/05/2022	ND	178	89.2	200	0.584	
DRO >C10-C28*	<10.0	10.0	04/05/2022	ND	202	101	200	6.22	
EXT DRO >C28-C36	<10.0	10.0	04/05/2022	ND					
Surrogate: 1-Chlorooctane	72.8	% 66.9-13	6						
Surrogate: 1-Chlorooctadecane	72.2	% 59.5-14	2						

Cardinal Laboratories *=Accredited Analyte

PLEASE NOTE: Liability and Damages. Cardinal's liability and client's exclusive remedy for any claim arising, whether based in contract or tort, shall be limited to the amount paid by client for analyses. All claims, including those for negligence and any other cause whatsoever shall be deemed waived unless made in writing and received by Cardinal within thirty (30) days after completion of the applicable service. In no event shall Cardinal be liable for incidental or consequential damages, including, without limitation, business interruptions, loss of use, or loss of profits incurred by client, its subsidiaries, affiliates or successors arising out of or related to the performance of the services hereunder by Cardinal, regardless of whether such claim is based upon any of the above stated reasons or otherwise. Results relate only to the samples identified above. This report shall not be reproduced except in full with written approval of Cardinal Laboratories.

Celey D. Keine



Analytical Results For:

TALON LPE
REBECCA PONS
408 W. TEXAS AVE.
ARTESIA NM, 88210
Fax To: (575) 745-8905

Received: 04/04/2022 Reported: 04/07/2022

Project Name: LUKE BAV FED COM 001
Project Number: 700438.291.01

Project Location: EOG - EDDY CO NM

Sampling Date: 04/01/2022

Sampling Type: Soil

Sampling Condition: Cool & Intact
Sample Received By: Shalyn Rodriguez

Sample ID: SW 2 (H221324-06)

BTEX 8021B	mg	/kg	Analyze	d By: MS\					
Analyte	Result	Reporting Limit	Analyzed	Method Blank	BS	% Recovery	True Value QC	RPD	Qualifier
Benzene*	<0.050	0.050	04/05/2022	ND	2.17	109	2.00	7.52	
Toluene*	<0.050	0.050	04/05/2022	ND	2.16	108	2.00	8.38	
Ethylbenzene*	<0.050	0.050	04/05/2022	ND	2.14	107	2.00	7.55	
Total Xylenes*	<0.150	0.150	04/05/2022	ND	6.63	111	6.00	7.31	
Total BTEX	<0.300	0.300	04/05/2022	ND					
Surrogate: 4-Bromofluorobenzene (PID	105	% 69.9-14	0						
Chloride, SM4500CI-B	mg,	mg/kg Analyzed By: AC							
Analyte	Result	Reporting Limit	Analyzed	Method Blank	BS	% Recovery	True Value QC	RPD	Qualifier
Chloride	64.0	16.0	04/05/2022	ND	432	108	400	3.77	
TPH 8015M	mg	/kg	Analyze	ed By: MS					
Analyte	Result	Reporting Limit	Analyzed	Method Blank	BS	% Recovery	True Value QC	RPD	Qualifier
GRO C6-C10*	<10.0	10.0	04/05/2022	ND	178	89.2	200	0.584	
DRO >C10-C28*	<10.0	10.0	04/05/2022	ND	202	101	200	6.22	
EXT DRO >C28-C36	<10.0	10.0	04/05/2022	ND					
Surrogate: 1-Chlorooctane	74.2	% 66.9-13	6						
Surrogate: 1-Chlorooctadecane	76.2	% 59.5-14	22						

Cardinal Laboratories *=Accredited Analyte

PLEASE NOTE: Liability and Damages. Cardinal's liability and client's exclusive remedy for any claim arising, whether based in contract or tort, shall be limited to the amount paid by client for analyses. All claims, including those for negligence and any other cause whistoever shall be deemed waived unless made in writing and received by Cardinal within thirty (30) days after completion of the applicable service. In no event shall Cardinal be liable for incidental or consequential damages, including, without limitation, business interruptions, loss of use, or loss of profits incurred by client, its subsidiaries, affiliates or successors arising out of or related to the performance of the services hereunder by Cardinal, regardless of whether such claim is based upon any of the above stated reasons or otherwise. Results related only to the samples identified above. This report shall not be reproduced except in full with written approval of Cardinal Laboratories.

Celey D. Keine



04/01/2022

Soil

Analytical Results For:

TALON LPE
REBECCA PONS
408 W. TEXAS AVE.
ARTESIA NM, 88210
Fax To: (575) 745-8905

Received: 04/04/2022 Sampling Date:
Reported: 04/07/2022 Sampling Type:

Project Name: LUKE BAV FED COM 001 Sampling Condition: Cool & Intact
Project Number: 700438.291.01 Sample Received By: Shalyn Rodriguez

Project Location: EOG - EDDY CO NM

Sample ID: SW 3 (H221324-07)

BTEX 8021B	mg	/kg	Analyze	d By: MS\					
Analyte	Result	Reporting Limit	Analyzed	Method Blank	BS	% Recovery	True Value QC	RPD	Qualifier
Benzene*	<0.050	0.050	04/05/2022	ND	2.17	109	2.00	7.52	
Toluene*	<0.050	0.050	04/05/2022	ND	2.16	108	2.00	8.38	
Ethylbenzene*	<0.050	0.050	04/05/2022	ND	2.14	107	2.00	7.55	
Total Xylenes*	<0.150	0.150	04/05/2022	ND	6.63	111	6.00	7.31	
Total BTEX	<0.300	0.300	04/05/2022	ND					
Surrogate: 4-Bromofluorobenzene (PID	104	% 69.9-14	0						
Chloride, SM4500Cl-B	mg/kg Analyz		Analyze	d By: AC					
Analyte	Result	Reporting Limit	Analyzed	Method Blank	BS	% Recovery	True Value QC	RPD	Qualifier
Chloride	160	16.0	04/05/2022	ND	432	108	400	3.77	
TPH 8015M	mg	/kg	Analyze	d By: MS					
Analyte	Result	Reporting Limit	Analyzed	Method Blank	BS	% Recovery	True Value QC	RPD	Qualifier
GRO C6-C10*	<10.0	10.0	04/05/2022	ND	178	89.2	200	0.584	
DRO >C10-C28*	<10.0	10.0	04/05/2022	ND	202	101	200	6.22	
EXT DRO >C28-C36	<10.0	10.0	04/05/2022	ND					
Surrogate: 1-Chlorooctane	74.0	% 66.9-13	6						
Surrogate: 1-Chlorooctadecane	73.5	% 59.5-14	2						

Cardinal Laboratories *=Accredited Analyte

PLEASE NOTE: Liability and Damages. Cardinal's liability and client's exclusive remedy for any claim arising, whether based in contract or tort, shall be limited to the amount paid by client for analyses. All claims, including those for negligence and any other cause whistoever shall be deemed waived unless made in writing and received by Cardinal within thirty (30) days after completion of the applicable service. In no event shall Cardinal be liable for incidental or consequential damages, including, without limitation, business interruptions, loss of use, or loss of profits incurred by client, its subsidiaries, affiliates or successors arising out of or related to the performance of the services hereunder by Cardinal, regardless of whether such claim is based upon any of the above stated reasons or otherwise. Results related only to the samples identified above. This report shall not be reproduced except in full with written approval of Cardinal Laboratories.

Celey D. Keine



Analytical Results For:

TALON LPE **REBECCA PONS** 408 W. TEXAS AVE. ARTESIA NM, 88210 Fax To: (575) 745-8905

Received: 04/04/2022 Sampling Date: 04/01/2022 Reported: 04/07/2022 Sampling Type: Soil

Project Name: LUKE BAV FED COM 001 Sampling Condition: Cool & Intact Sample Received By: Project Number: 700438.291.01 Shalyn Rodriguez

Project Location: EOG - EDDY CO NM

Sample ID: SW 4 (H221324-08)

BTEX 8021B	mg/	kg	Analyze	d By: MS\					
Analyte	Result	Reporting Limit	Analyzed	Method Blank	BS	% Recovery	True Value QC	RPD	Qualifier
Benzene*	<0.050	0.050	04/05/2022	ND	2.17	109	2.00	7.52	
Toluene*	<0.050	0.050	04/05/2022	ND	2.16	108	2.00	8.38	
Ethylbenzene*	<0.050	0.050	04/05/2022	ND	2.14	107	2.00	7.55	
Total Xylenes*	<0.150	0.150	04/05/2022	ND	6.63	111	6.00	7.31	
Total BTEX	<0.300	0.300	04/05/2022	ND					
Surrogate: 4-Bromofluorobenzene (PID	105 9	69.9-14	0						
Chloride, SM4500CI-B	mg/kg		Analyzed By: AC						
Analyte	Result	Reporting Limit	Analyzed	Method Blank	BS	% Recovery	True Value QC	RPD	Qualifier
Chloride	208	16.0	04/05/2022	ND	432	108	400	0.00	QM-07
TPH 8015M	mg/	kg	Analyze	d By: MS					
Analyte	Result	Reporting Limit	Analyzed	Method Blank	BS	% Recovery	True Value QC	RPD	Qualifier
GRO C6-C10*	<10.0	10.0	04/05/2022	ND	178	89.2	200	0.584	
DRO >C10-C28*	<10.0	10.0	04/05/2022	ND	202	101	200	6.22	
EXT DRO >C28-C36	<10.0	10.0	04/05/2022	ND					
Surrogate: 1-Chlorooctane	75.8	% 66.9-13	6						
Surrogate: 1-Chlorooctadecane	76.6	% 59.5-14	2						

Cardinal Laboratories *=Accredited Analyte

PLEASE NOTE: Liability and Damages. Cardinal's liability and client's exclusive remedy for any claim arising, whether based in contract or tort, shall be limited to the amount paid by client for analyses. All claims, including those for negligence and any other cause whatsoever shall be deemed waived unless made in writing and received by Cardinal within thirty (30) days after completion of the applicable service. In no event shall Cardinal be liable for incidental or consequential damages, including, without limitation, business interruptions, loss of use, or loss of profits incurred by client, its subsidiaries, affiliates or successors arising out of or related to the performance of the services hereunder by Cardinal, regardless of whether such claim is based upon any of the above stated reasons or otherwise. Results relate only to the samples identified above. This report shall not be reproduced except in full with written approval of Cardinal Laboratories.

Celey D. Keine



Notes and Definitions

QM-07 The spike recovery was outside acceptance limits for the MS and/or MSD. The batch was accepted based on acceptable LCS

recovery.

ND Analyte NOT DETECTED at or above the reporting limit

RPD Relative Percent Difference

** Samples not received at proper temperature of 6°C or below.

*** Insufficient time to reach temperature.

- Chloride by SM4500Cl-B does not require samples be received at or below 6°C

Samples reported on an as received basis (wet) unless otherwise noted on report

Cardinal Laboratories *=Accredited Analyte

PLEASE NOTE: Liability and Damages. Cardinal's liability and client's exclusive remedy for any claim arising, whether based in contract or tort, shall be limited to the amount paid by client for analyses. All claims, including those for negligence and any other cause whistoever shall be deemed waived unless made in writing and received by Cardinal within thirty (30) days after completion of the applicable service. In no event shall Cardinal be liable for incidental or consequential damages, including, without limitation, business interruptions, loss of use, or loss of profits incurred by client, its subsidiaries, affiliates or successors arising out of or related to the performance of the services hereunder by Cardinal, regardless of whether such claim is based upon any of the above stated reasons or otherwise. Results relate only to the samples identified above. This report shall not be reproduced except in full with written approval of Cardinal Laboratories.

Celey D. Keene



Company Name: Talon LPE

101 East Marland, Hobbs, NM 88240 (575) 393-2326 FAX (575) 393-2476

CHAIN-OF-CUSTODY AND ANALYSIS REQUEST

Received By: Circle One A Sc	SW 3	(G)RAB OR (C)OMP. # CONTAINERS GROUNDWATER WASTEWATER SOIL OIL SLUDGE	Project Manager: Address: 408 W. Texas Ave City: Artesia Phone #: 575.746.8768 Project #: 100438_241.01 Project Name: Cuke BAU Fed County Project Location: CODY Sampler Name: A. RALLA MATTGAN-SE.
A CHECKED BY: (Initials) Add Phone #: Phone Result: Yes No Add Phone Phone Phone	10:00 10:05 10	OTHER: ACID/BASE: ICE/COOL OTHER: TIME TIME TOTAL	ANALYSIS REQUEST Company: Attn: Address: City: State: Zip: Phone #:

District I
1625 N. French Dr., Hobbs, NM 88240
Phone: (575) 393-6161 Fax: (575) 393-0720

District II 811 S. First St., Artesia, NM 88210 Phone:(575) 748-1283 Fax:(575) 748-9720

District III 1000 Rio Brazos Rd., Aztec, NM 87410 Phone:(505) 334-6178 Fax:(505) 334-6170

1220 S. St Francis Dr., Santa Fe, NM 87505 Phone:(505) 476-3470 Fax:(505) 476-3462

State of New Mexico Energy, Minerals and Natural Resources Oil Conservation Division 1220 S. St Francis Dr. **Santa Fe, NM 87505**

CONDITIONS

Action 97825

CONDITIONS

Operator:	OGRID:
EOG RESOURCES INC	7377
P.O. Box 2267	Action Number:
Midland, TX 79702	97825
	Action Type:
	[C-141] Release Corrective Action (C-141)

CONDITIONS

Created E	4	Condition Date
rhamle	We have received your closure report and final C-141 for Incident #NAPP2207748537 LUKE BAV FEDERAL COM #1, thank you. This closure is approved.	5/12/2022