Page 3

Oil Conservation Division

		Page 1 of	50
Incident I	D	NAPP2318438389	
District R	Р		
Facility II)		
Applicatio	on ID		

Site Assessment/Characterization

This information must be provided to the appropriate district office no later than 90 days after the release discovery date.

What is the shallowest depth to groundwater beneath the area affected by the release?	<u>22</u> (ft bgs)
Did this release impact groundwater or surface water?	🗌 Yes 🛛 No
Are the lateral extents of the release within 300 feet of a continuously flowing watercourse or any other significant watercourse?	🗌 Yes 🛛 No
Are the lateral extents of the release within 200 feet of any lakebed, sinkhole, or playa lake (measured from the ordinary high-water mark)?	🗌 Yes 🛛 No
Are the lateral extents of the release within 300 feet of an occupied permanent residence, school, hospital, institution, or church?	🗌 Yes 🛛 No
Are the lateral extents of the release within 500 horizontal feet of a spring or a private domestic fresh water well used by less than five households for domestic or stock watering purposes?	🗌 Yes 🛛 No
Are the lateral extents of the release within 1000 feet of any other fresh water well or spring?	🗌 Yes 🛛 No
Are the lateral extents of the release within incorporated municipal boundaries or within a defined municipal fresh water well field?	🗌 Yes 🛛 No
Are the lateral extents of the release within 300 feet of a wetland?	🗌 Yes 🛛 No
Are the lateral extents of the release overlying a subsurface mine?	🗌 Yes 🛛 No
Are the lateral extents of the release overlying an unstable area such as karst geology?	🗌 Yes 🛛 No
Are the lateral extents of the release within a 100-year floodplain?	🗌 Yes 🗌 No
Did the release impact areas not on an exploration, development, production, or storage site?	🖂 Yes 🗌 No

Attach a comprehensive report (electronic submittals in .pdf format are preferred) demonstrating the lateral and vertical extents of soil contamination associated with the release have been determined. Refer to 19.15.29.11 NMAC for specifics.

Characterization Report Checklist: Each of the following items must be included in the report.

- Scaled site map showing impacted area, surface features, subsurface features, delineation points, and monitoring wells.
- Field data
- Data table of soil contaminant concentration data
- \boxtimes Depth to water determination
- Determination of water sources and significant watercourses within ¹/₂-mile of the lateral extents of the release
- \boxtimes Boring or excavation logs
- Photographs including date and GIS information
- Topographic/Aerial maps
- Laboratory data including chain of custody

If the site characterization report does not include completed efforts at remediation of the release, the report must include a proposed remediation plan. That plan must include the estimated volume of material to be remediated, the proposed remediation technique, proposed sampling plan and methods, anticipated timelines for beginning and completing the remediation. The closure criteria for a release are contained in Table 1 of 19.15.29.12 NMAC, however, use of the table is modified by site- and release-specific parameters.

Received by OCD	: 8/31/2023 10:15:16 AM State of New Mexico			Page 2 of 5
			Incident ID	NAPP2318438389
Page 4	Oil Conservation Division		District RP	
			Facility ID	
			Application ID	
regulations all op public health or the failed to adequate addition, OCD ac and/or regulations	Connor Walker	ations and perfo D does not relie o groundwater, ponsibility for c	rm corrective actions for relevente the operator of liability sh surface water, human health	eases which may endanger ould their operations have or the environment. In
Signature:	Cano Avalle	Dat	e: <u>8/31/23</u>	
email:	cwalker@mewbourne.com	Tel	lephone <u>:806-202-5281</u>	L
OCD Only Received by: _S	helly Wells	Date:	8/31/2023	

Oil Conservation Division

Incident ID	NAPP2318438389
District RP	
Facility ID	
Application ID	

Page 3 of 50

Closure

The responsible party must attach information demonstrating they have complied with all applicable closure requirements and any conditions or directives of the OCD. This demonstration should be in the form of a comprehensive report (electronic submittals in .pdf format are preferred) including a scaled site map, sampling diagrams, relevant field notes, photographs of any excavation prior to backfilling, laboratory data including chain of custody documents of final sampling, and a narrative of the remedial activities. Refer to 19.15.29.12 NMAC.

Closure Report Attachment Checklist: Each of the following items must be included in the closure report. A scaled site and sampling diagram as described in 19.15.29.11 NMAC Photographs of the remediated site prior to backfill or photos of the liner integrity if applicable (Note: appropriate OCD District office must be notified 2 days prior to liner inspection) Laboratory analyses of final sampling (Note: appropriate ODC District office must be notified 2 days prior to final sampling) Description of remediation activities I hereby certify that the information given above is true and complete to the best of my knowledge and understand that pursuant to OCD rules and regulations all operators are required to report and/or file certain release notifications and perform corrective actions for releases which may endanger public health or the environment. The acceptance of a C-141 report by the OCD does not relieve the operator of liability should their operations have failed to adequately investigate and remediate contamination that pose a threat to groundwater, surface water, human health or the environment. In addition, OCD acceptance of a C-141 report does not relieve the operator of responsibility for compliance with any other federal, state, or local laws and/or regulations. The responsible party acknowledges they must substantially restore, reclaim, and re-vegetate the impacted surface area to the conditions that existed prior to the release or their final land use in accordance with 19.15.29.13 NMAC including notification to the OCD when reclamation and re-vegetation are complete. Printed Name: Connor Walker Title: Sr. Engineer Signature: _____ Date: 8/31/23 email: _____ cwalker@mewbourne.com Telephone: 806-202-5281 **OCD Only** Received by: <u>Shelly Wells</u> Date: <u>8/31/2023</u> Closure approval by the OCD does not relieve the responsible party of liability should their operations have failed to adequately investigate and remediate contamination that poses a threat to groundwater, surface water, human health, or the environment nor does not relieve the responsible party of compliance with any other federal, state, or local laws and/or regulations. Closure Approved by: _____ Date: _____ Title: _____ Printed Name:



Forni #4

API# 30-015-34256

NAPP2318438389

Final Remediation Report



2525 NW County Rd

Hobbs, NM 88240 (575) 392-9996

Released to Imaging: 1/24/2024 8:06:26 AM

Introduction

This report represents the results of remediation activities at the Forni #4 well-site release. On behalf of Mewbourne Oil Company (Mewbourne), Diamondback Disposal Services, Inc. (Diamondback) was tasked with the cleanup and remediation of release NAPP2318438389. The release occurred in Unit Letter G, Section 15, Township 22S, Range 27E at coordinates 32.395729, -104.174709. The remediation was performed in general accordance with the New Mexico Oil Conservation Division (NMOCD) and 19.15.29 of the New Mexico Administrative Code (NMAC) effective date August 14, 2018.

<u>Overview</u>

The spill site was located on a well-site within private land. This spill had minor encroachment onto agricultural land consisting of an active crop. The spill was the result of mechanical failure in an above ground storage tank (AST). Approximately 113 barrels of produce water was lost with 63 barrels recovered. All figures were calculated based on current AST level and total capacity.

Upon review of the site characteristics and a search of a groundwater database maintained by The New Mexico Office of the State Engineer (NMOSE) a survey was conducted to determine the average depth to groundwater within a one (1) mile radius of the release site and identify any registered water wells within a $\frac{1}{2}$ mile radius of the release site. Point of Diversion C 02242 was identified and found to have a depth of 22ft to groundwater. Therefore table 1 NMAC 19.15.29.12 closure criteria for groundwater less that 50ft (See Table Below) will be utilized.

Table 1 NMAC 19.15.29.12					
Closure Criteria for Soils Impacted by a Release					
<50 Feet	Chloride	600 mg/kg			
	TPH (GRO+DRO+MRO)	100 mg/kg			
	BTEX	50 mg/kg			
	Benzene	10 mg/kg			

Remediation Activities

Between the dates of July 3rd, 2023 and July 17th, 2023 Diamondback excavated approximately 312 cubic yards (cy) of impacted material, loaded and transported it to R-360 Halfway Facility for disposal. Depth of excavation ranges from 1-foot BGS to 2-feet BGS. Between the dates of July 3rd, 2023 and July 17th, 2023 the site was sampled to determine the RRAL's had been met. Five-point composite samples were collected, every 200 square feet of side wall and 200 square feet of floor area, packaged and delivered to a third-party lab, with chain of custody for testing as per regulatory standards. (See attached analytical). At the location where the floor sample results exceeded allowed levels of CL the area was over excavated and re-sampled. Upon review of analytical, all wall and floor samples proved to be below table 1 RRAL's for site closure. Being that Table 1 Closure Criteria for groundwater 50' BGS, all restoration and reclamation limits have been met.

On July 14th, 2023 back-filling began and ran through July 17th. Approximately 260 cy of material was obtained from a local source. Backfill was placed in a manner that will promote compaction, prevent storm water run-off and erosion and allow for vegetation to grow in affected off location area.


Conclusion

Upon review of all analytical data provided by the third-party independent lab, results indicated that all recommended remediation action levels and restoration/reclamation criteria were met for all excavated areas. On behalf of Mewbourne Oil Company, we respectfully request the NMOCD grant closure approval for the Forni #4 NAPP2318438389.

.

Walls	"W"
-------	-----

						Mewbourne	Oil Company No. 004						
						waii Samp	le Summary						
SAMPLE ID	LAB ID NUMBER	SAMPLE DEPTH	SAMPLE TYPE	SAMPLE DATE	BENZENE	TOLUENE (mg/kg)	ETHYL-BENZENE (mg/kg)	TOTAL XYLENES (mg/kg)	TOTAL BTEX (mg/kg)	GRO C6-C10 (mg/kg)	EXT DRO C28-C36 (mg/kg)	TOTAL TPH C6-C36 (mg/kg)	CHLORIDE
W01 Wall	H233430-02	0.1'	Comp	7/5/23	< 0.050	< 0.050	< 0.050	<0.150	< 0.300	<10.00	<10.0	<10.0	288
W02 Wall	H233454-06	0-1'	Comp	7/6/23	< 0.050	< 0.050	< 0.050	< 0.150	< 0.300	<10.0	<10.0	<10.0	128
W03 Wall	H233504-06	0-2'	Comp	7/10/23	< 0.050	< 0.050	< 0.050	<0.150	< 0.300	<10.0	<10.0	<10.0	160
W04 Wall	H233504-05	0-2'	Comp	7/10/23	< 0.050	< 0.050	< 0.050	<0.150	<0.300	<10.0	<10.0	<10.0	512
W05 Wall	H233504-07	0-2'	Comp	7/10/23	< 0.050	< 0.050	< 0.050	<0.150	< 0.300	<10.0	<10.0	<10.0	320
•													
						Floor Sam	ple Summary						
SAMPLE ID	LAB ID NUMBER	SAMPLE DEPTH	SAMPLE TYPE	SAMPLE DATE	BENZENE	TOLUENE (ma/ka)	ETHYL-BENZENE (ma/ka)	TOTAL XYLENES (mg/kg)	TOTAL BTEX (ma/ka)	GRO C6-C10 (ma/ka)	EXT DRO C28-C36 (ma/ka)	TOTAL TPH C6-C36 (mg/kg)	CHLORIDE
B01 Floor	H233410-01	1'	Comp	7/3/23	< 0.050	< 0.050	< 0.050	<0.150	<0.300	<10.0	<10.0	<10.0	224
B02 Floor	H233410-02	1'	Comp	7/3/23	< 0.050	< 0.050	< 0.050	<0.150	< 0.300	<10.0	<10.0	<10.0	256
B03 Floor	H233210-03	1'	Comp	7/3/23	< 0.050	< 0.050	< 0.050	<0.150	< 0.300	<10.0	<10.0	<10.0	208
B04 Floor	H233410-04	1'	Comp	7/3/23	< 0.050	< 0.050	< 0.050	<0.150	< 0.300	<10.0	<10.0	<10.0	240
B05 Floor	H233410-05	1'	Comp	7/3/23	< 0.050	< 0.050	< 0.050	<0.150	< 0.300	<10.0	<10.0	<10.0	192
B06 Floor	H233430-01	1'	Comp	7/5/23	< 0.050	< 0.050	< 0.050	<0.150	< 0.300	<10.0	<10.0	<10.0	160
B07 Floor	H233454-01	1'	Comp	7/6/23	< 0.050	< 0.050	< 0.050	< 0.150	< 0.300	<10.0	20.7	20.7	272
B08 Floor	H233454-02	1'	Comp	7/6/23	< 0.050	< 0.050	<0.050	<0.150	< 0.300	<10.0	<10.0	<10.0	64
B09 Floor	H233454-03	1'	Comp	7/6/23	< 0.050	< 0.050	< 0.050	<0.150	< 0.300	<10.0	<10.0	<10.0	208
B10 Floor	H233454-04	1'	Comp	7/6/23	< 0.050	< 0.050	< 0.050	<0.150	< 0.300	<10.0	<10.0	<10.0	128
B11 Floor	H233454-05	1'	Comp	7/6/23	< 0.050	< 0.050	< 0.050	<0.150	< 0.300	<10.0	<10.0	<10.0	304
B12 Floor	H233504-01	1'	Comp	7/10/23	<0.050	< 0.050	< 0.050	<0.150	< 0.300	<10.0	<10.0	<10.0	64
B13 Floor	H233504-02	1'	Comp	7/10/23	<0.050	< 0.050	< 0.050	<0.150	< 0.300	<10.0	<10.0	<10.0	80
B14 Floor	H233504-04	1'	Comp	7/10/23	<0.050	< 0.050	< 0.050	<0.150	< 0.300	<10.0	<10.0	<10.0	80
B15 Floor	H233504-03	1'	Comp	7/10/23	< 0.050	< 0.050	< 0.050	<0.150	< 0.300	<10.0	<10.0	<10.0	192
B16 Floor	H233504-08	Surface	Comp	7/10/2023	<0.050	<0.050	< 0.050	<0.150	< 0.300	<10.0	<10.0	<10.0	640
B16 Floor	H233694-01	6"	Comp	7/17/2023	< 0.050	< 0.050	< 0.050	<0.150	< 0.300	<10.0	<10.0	<10.0	64
B17 Floor	H233504-09	1'5"	Comp	7/10/23	< 0.050	< 0.050	< 0.050	< 0.150	< 0.300	<10.0	<10.0	<10.0	144



Sample Maps

Mewbourne Oil NAPP2318438389 Forni No. 004 Released to Imaging: 1/24/2024 8:06:26 AM



Diamondback Disposal Services, Inc P.O. Box 2491 Hobbs, NM 88241 575-392-9996 District I 1625 N. French Dr., Hobbs, NM 88240 District II 811 S. First St., Artesia, NM 88210 District III 1000 Rio Brazos Road, Aztec, NM 87410 District IV 1220 S. St. Francis Dr., Santa Fe, NM 87505 State of New Mexico Energy Minerals and Natural Resources Department

Oil Conservation Division 1220 South St. Francis Dr. Santa Fe, NM 87505 Page 9 lof 50

Incident ID	NAPP2318438389
District RP	
Facility ID	
Application ID	

Release Notification

Responsible Party

Responsible Party Mewbourne Oil Company	OGRID 14744			
Contact Name Connor Walker	Contact Telephone 806-202-5281			
Contact email cwalker@mewbourne.com	Incident # (assigned by OCD) nAPP2318438389			
Contact mailing address 4801 Business Park Blvd, Hobbs, NM 88240				

Location of Release Source

Latitude 32.395729

(NAD 83 in decimal degrees to 5 decimal places)

Site Name: Forni #4	Site Type: Well
Date Release Discovered: 6/21/2023	API# (if applicable) 30-015-34256

Unit Letter	Section	Township	Range	County
G	15	22S	27E	Eddy

Surface Owner: State Federal Tribal Private (Name: <u>Bindel, Gytha P.</u>)

Nature and Volume of Release

Material(s) Released (Select all that apply and attach calculations or specific justification for the volumes provided below)					
Crude Oil	Volume Released (bbls)	Volume Recovered (bbls)			
Produced Water	Volume Released (bbls) 113	Volume Recovered (bbls) 63			
	Is the concentration of dissolved chloride in the produced water >10,000 mg/l?	Yes No			
Condensate	Volume Released (bbls)	Volume Recovered (bbls)			
Natural Gas	Volume Released (Mcf)	Volume Recovered (Mcf)			
Other (describe)	Volume/Weight Released (provide units)	Volume/Weight Recovered (provide units)			

Cause of Release

Mechanical failure causing the tank to rupture.

eived by OCD: 8/31/202	310:15:1614M State of New Mexico		Page 10
III (-141		Incident ID	NAPP2318438389
e 2	Oil Conservation Division	District RP	
		Facility ID	
		Application ID	
release as defined by 19.15.29.7(A) NMAC? ⊠ Yes □ No	The release was greater than 25 bbls.		
	otice given to the OCD? By whom? To whom? Wh Broom to <u>ocd.enviro@state.nm.us</u> on 6/21/2023 @ 5		email, etc)?

Initial Response

The responsible party must undertake the following actions immediately unless they could create a safety hazard that would result in injury

 \boxtimes The source of the release has been stopped.

The impacted area has been secured to protect human health and the environment.

Released materials have been contained via the use of berms or dikes, absorbent pads, or other containment devices.

 \square All free liquids and recoverable materials have been removed and managed appropriately.

If all the actions described above have not been undertaken, explain why:

Per 19.15.29.8 B. (4) NMAC the responsible party may commence remediation immediately after discovery of a release. If remediation has begun, please attach a narrative of actions to date. If remedial efforts have been successfully completed or if the release occurred within a lined containment area (see 19.15.29.11(A)(5)(a) NMAC), please attach all information needed for closure evaluation.

I hereby certify that the information given above is true and complete to the best of my knowledge and understand that pursuant to OCD rules and regulations all operators are required to report and/or file certain release notifications and perform corrective actions for releases which may endanger public health or the environment. The acceptance of a C-141 report by the OCD does not relieve the operator of liability should their operations have failed to adequately investigate and remediate contamination that pose a threat to groundwater, surface water, human health or the environment. In addition, OCD acceptance of a C-141 report does not relieve the operator of responsibility for compliance with any other federal, state, or local laws and/or regulations.

Printed Name:	Connor Wal	ker

Signature:

email: cwalker@mewbourne.com

Title: Sr. Engineer

Telephone: 806-202-5281

OCD Only

Received by: <u>Shelly Wells</u> Date: <u>7/3/2023</u>

District I 1625 N. French Dr., Hobbs, NM 88240 Phone:(575) 393-6161 Fax:(575) 393-0720 District II

811 S. First St., Artesia, NM 88210 Phone:(575) 748-1283 Fax:(575) 748-9720

District III

1000 Rio Brazos Rd., Aztec, NM 87410 Phone:(505) 334-6178 Fax:(505) 334-6170 District IV

1220 S. St Francis Dr., Santa Fe, NM 87505 Phone: (505) 476-3470 Fax: (505) 476-3462

State of New Mexico Energy, Minerals and Natural Resources Oil Conservation Division 1220 S. St Francis Dr. Santa Fe, NM 87505

CONDITIONS

Operator:	OGRID:
MEWBOURNE OIL CO	14744
P.O. Box 5270	Action Number:
Hobbs, NM 88241	235478
	Action Type:
	[C-141] Release Corrective Action (C-141)
CONDITIONS	

Created By Condition scwells None

Page 11 bf 50

CONDITIONS

Action 235478

Condition Date 7/3/2023



New Mexico Office of the State Engineer **Point of Diversion Summary**

					urters are 1arters ar				W 4=SE) t)	(NAD8	33 UT	M in meters)	
Well Tag	POD	Number		Q6	4 Q16	Q4	Sec	Tws	Rng		Х	Y	
	C 02	2242		1	1	4	15	22S	27E	5771	86	3584336 🌍	
Driller Lic	ense:			Drill	er Con	npan	y:						
Driller Naı	me:	BILL HE	ELLYER										
Drill Start	Date:			Drill	Finish	Dat	e:	1	2/31/19	47	Plu	ıg Date:	
Log File D	ate:			PCW	/ Rcv I	Date:					So	urce:	Shallow
Pump Type	e:			Pipe	Discha	arge S	Size	:			Est	timated Yield:	3500 GPM
Casing Size		20.00		Dept	h Well	:		1	50 feet		De	pth Water:	22 feet
-												_	
	Mete	r Numbe	r:	4695			1	Meter	Make:		W	ATER SPEC	
			umber:)				Multip	lier:	1.	0000	
	Numl	ber of Dia	als:	4			1	Meter	Type:		D	iversion	
	Unit o	of Measu	re:	Acre-F	eet]	Returi	n Flow 1	Percent:			
	Usage	e Multipl							ng Freq				
Meter I	Reading	gs (in Acı											
Read	l Date	Year	Mtr R	eading	Flag	R	dr (Comm	ient			Mtr	Amount Onlin
05/15	5/2001	2001		0	А	m	S						0
07/27	7/2001	2001		83	А	m	s						82.590
09/24	4/2001	2001		237	А	SS	5						154.180
11/06	6/2001	2001		237	А	m	s						0
04/09	9/2002	2002		237	А	Μ	В						0
06/18	8/2002	2002		494	А	Μ	S						257.410
09/05	5/2002	2002		601	А	m	s						107.090
10/28	8/2002	2002		648	А	m	S						46.640
01/22	2/2003	2002		648	А	m	S						0
04/09	9/2003	2003		660	А	m	s						12.370
06/17	7/2003	2003		810	А	m	S						149.720
08/21	1/2003	2003		1033	А	ab)						223.480
10/28	8/2003	2003		1121	А	T	W						87.520
01/08	8/2004	2003		1121	А	ab)						0
04/22	2/2004	2004		1198	А	T	W						77.350
07/19	9/2004	2004		1249	А	T	W						50.710
10/21	1/2004	2004		1275	А	T	W						25.710
01/03	3/2005	2004		1275	А	T	W						0
04/05	5/2005	2005		1275	А	JV	V						0
07/07	7/2005	2005		1275	А	JV	V						0
01/09	9/2006	2005		1275	А	T	W						0
02/14	4/2006	2005		1275	А	m	S						0
04/13	3/2006	2006		1275	А	tw	7						0
07/13	3/2006	2006		1275	А	tw	7						0
11/15	5/2006	2006		1275	А	tw	7						0

Respired by 200 River 8/31/2023 10:15:16 AM nm.us/ReportDispatcher?type=PODGHTML&name=PodGroundSummaryHTML.jrxml&Dagg=13.of 50
--

Meter Reading	şs in (Kilo	watt Hours)					
-	e Multiplie				Reading Frequency:		
	of Measure		vatt H	ours	Return Flow Percent:		
Num	ber of Dial	ls: 5			Meter Type:	Power Child	
		umber: 55045			Meter Multiplier:	1.0000	
Mete	r Number:	: 5413			Meter Make:	ELECTRIC	
		2015		0			
		2013		6.090			
		2012		271.270			
		2011		280.220			
		2010		235.400			
		2009		14.110			
		2008		14.110			
		2007		0 35.040			
		2006		0			
		2005		0			
		2004 2005		153.770			
		2003 2004		473.090 153.770			
		2002					
		2001		411.140			
		2001		236.770			
* **YTD Met	or Amour	te. Voor		Amount			
07/21/2015	2015	2117	А	tw			0
12/19/2014	2014	2117	Α	tw			6.090
02/11/2014	2014	2111		tw			0
10/29/2013	2013	2111		tw			271.270
02/28/2013	2012	1840		tw			141.560
07/24/2012	2012	1698		tw			117.690
04/16/2012	2012	1580		tw			20.970
01/24/2012	2011	1559		tw			0
11/01/2011	2011	1559		tw			112.040
08/04/2011	2011	1447		tw			123.360
12/28/2010	2010	1324		tw			0
10/13/2010	2010	1324		tw			0
07/13/2010	2010	1324		tw			0
01/09/2010	2009	1324		tw			3.560
06/02/2009	2009	1320		tw			10.550
01/22/2009	2008	1310		tw			0
10/09/2008	2008	1310		tw			7.000
07/22/2008	2008	1303		tw			28.040
05/01/2008	2008	1275		tw			0
01/09/2008	2007	1275		tw			0
10/08/2007	2007	1275		tw			0
07/11/2007	2007	1275	Α	tw			0

Received by QCD 8/31	²⁰
----------------------	---

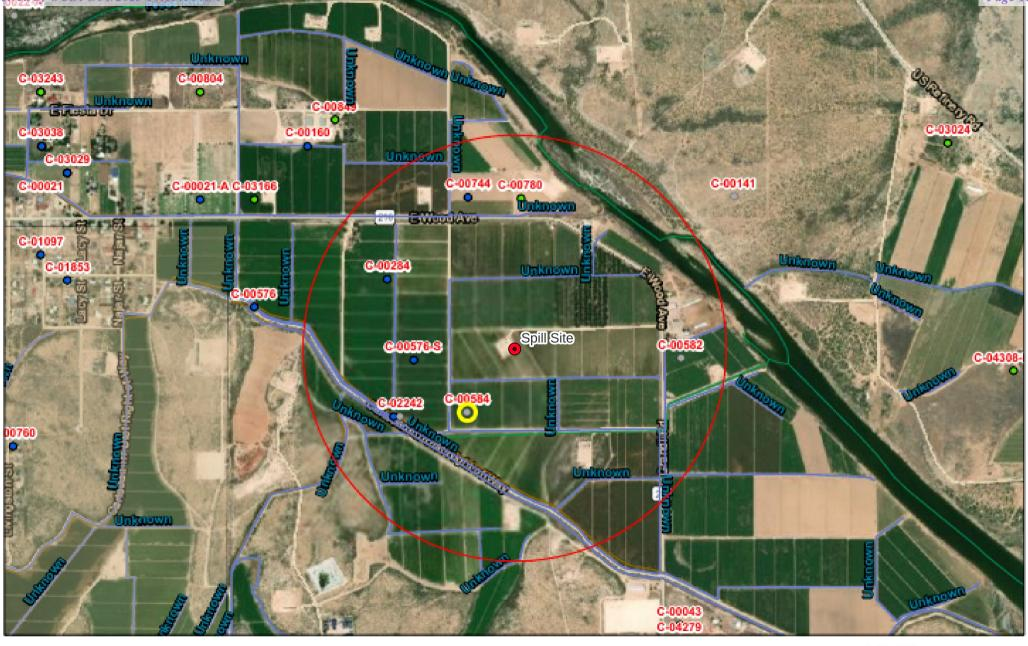
The data is furnished by the NMOSE/ISC and is accepted by the recipient with the expressed understanding that the OSE/ISC make no warranties, expressed or implied, concerning the accuracy, completeness, reliability, usability, or suitability for any particular purpose of the data.

7/11/23 6:45 AM

POINT OF DIVERSION SUMMARY


.

Received by OCD: 8/31/2023 10:15:16 AM



7/11/2023, 6:51:49 AM





Esri, HERE, IPC, U.S. Department of Energy Office of Legacy Management, Esri, HERE, Garmin, IPC, Masar

Released to Imaging: 1/24/2024 8:06:26 AM

RE: [EXTERNAL] Forni No. 4 nAPP2318438389

From: "Enviro, OCD, EMNRD" < OCD.Enviro@emnrd.nm.gov>

To: Jason Owsley <jasono@diamondbacknm.com>

Cc: "Bratcher, Michael, EMNRD" < mike.bratcher@emnrd.nm.gov>, "Hamlet, Robert, EMNRD" < Robert.Hamlet@emnrd.nm.gov>

Date: Tue, 11 Jul 2023 21:11:45 +0000 (07/11/2023 03:11:45 PM)

Jason,

The OCD has received your notification. Include a copy of this and all notifications in the remedial and/or closure reports to ensure the notifications are documented in the project file.

JH

Jocelyn Harimon • Environmental Specialist Environmental Bureau EMNRD - Oil Conservation Division 1220 South St. Francis Drive | Santa Fe, NM 87505 (505)469-2821 | Jocelyn.Harimon@emnrd.nm.gov http:// www.emnrd.nm.gov



From: Jason Owsley <jasono@diamondbacknm.com> Sent: Monday, July 10, 2023 5:44 PM To: Enviro, OCD, EMNRD <OCD.Enviro@emnrd.nm.gov> Subject: [EXTERNAL] Forni No. 4 nAPP2318438389

CAUTION: This email originated outside of our organization. Exercise caution prior to clicking on links or opening attachments.

Good Morning

Please let this serve as a 48 hour notice to complete confirmation sampling at the Mewbourne Oil Company Forni No. 004, located at 32.39576, -104.17488 nAPP2318438389. Sampling will take place at 8:00 am on Thursday July, 13th, 2023. If you need further information please feel free to reach out.

Jason Owsley Phone (575)602-5998 Email: Jasono@diamondbacknm.com Received by OCD: 8/31/2023 10:15:16 AM



2525 NW County Rd. Hobbs, NM 88240

.

•

		Wall Sa	mple Field	Notes		
Sample ID	Soil	Water	<u>Ratio</u>	AgNO3	Cl Result	Depth
W1	11.3	30	2.65	0.17	451	0-1'
W2	11.2	30	2.68	0.10	268	0-1'
W3	11.96	31.2	2.61	0.26	678	0-2'
W4	11.14	30.1	2.70	0.16	432	0-2'
W5	11.3	30.2	2.67	0.48	1282	0-2'
W5-5	11.3	33	2.92	1.99	5810	Composite
W5-1	11.07	30.8	2.78	1.99	5535	Composite
W5-2	11.9	30	2.52	0.02	50	Composite
W5-3	11.7	30	2.56	0.14	359	Composite
W5-4	11.1	33	2.97	0.24	713	Composite
W5-5	11	31.6	2.87	0.33	948	Composite
W5-6	11.8	30.1	2.55	0.20	510	Composite
W5-7	11.91	30.02	2.52	0.24	605	Composite
W5-8	11.6	32.8	2.83	0.48	1357	Composite
W- Random	12.5	28.6	2.29	0.02	46	0-2'
W3	11.08	30.3	2.73	0.04	109	0-2'
W5	12.9	29.9	2.32	0.08	185	
		<u>Floor Sa</u>	ample Field	Notes		
Sample ID	<u>Soil</u>	<u>Water</u>	<u>Ratio</u>	<u>AgNO3</u>	<u>Cl Result</u>	<u>Depth</u>
B1	11.3	30.2	2.67	0.14	374	1'
B2	11	30.3	2.75	0.13	358	1′
В3	11.1	30.2	2.72	0.12	326	1′
B4	11.2	30	2.68	0.15	402	1′
B5	11	30.3	2.75	0.17	468	1′
В6	11.01	30.3	2.75	0.10	275	1′
В7	11.1	30.2	2.72	0.17	462	1'
B8	11	30	2.73	0.09	245	1′
В9	11.1	30.2	2.72	0.08	218	1′
B10	11.3	30	2.65	0.05	133	1′
B11	11	30	2.73	0.15	409	1′

•

			-		-	
B12	11	30.2	2.75	0.83	2278	1′
B13	11.7	30.2	2.58	0.89	2297	1′
B15	11.1	30.1	2.71	0.25	678	1′
B16	11.2	30	2.68	1.30	3481	1′
B16	11.3	30.2	2.67	0.07	187	2′
B12	11	30	2.73	0.07	191	2′
B13	11.3	30	2.65	0.07	186	2′
B14-1	11.2	30.2	2.70	1.47	3963	Composite
B14-2	11.2	30.2	2.70	0.03	81	Composite
B14-3	11.1	30.2	2.72	0.10	272	Composite
B14-4	11.1	30.3	2.73	0.06	164	Composite
B14-5	11.2	30.3	2.71	0.10	270	Composite
B14	11.2	30.2	2.70	0.05	135	2'3"
B16	11.3	31.2	2.76	0.14	386	Surface
	<u>Sc</u>	ratch Samp	les Used fo	r Delineation		
Sample ID	<u>Soil</u>	<u>Water</u>	<u>Ratio</u>	AgNO3	<u>Cl Result</u>	<u>Depth</u>
sp1 Pastor	11.3	30.2	2.67	0.14	374	1
c	1110	50.2	2.07	-	5/4	1
Sp2	11	30.3		0.13		
Sp2 Sp3						1
	11	30.3	2.75 2.72	0.13 0.12	358 326	1
Sp3	11 11.1	30.3 30.2	2.75 2.72	0.13 0.12	358 326	1 1 1
Sp3 Sp4	11 11.1 11.2	30.3 30.2 30	2.75 2.72 2.68	0.13 0.12 0.15	358 326 402 468	1 1 1 1
Sp3 Sp4 Sp5	11 11.1 11.2 11	30.3 30.2 30 30.3	2.75 2.72 2.68 2.75 2.40	0.13 0.12 0.15 0.17	358 326 402 468	1 1 1 1 w
Sp3 Sp4 Sp5 SC6	11 11.1 11.2 11 12.2	30.3 30.2 30 30 30.3 29.24	2.75 2.72 2.68 2.75 2.40	0.13 0.12 0.15 0.17 0.48	358 326 402 468 1150	1 1 1 w w
Sp3 Sp4 Sp5 SC6 SC7	11 11.1 11.2 11 12.2 11.97	30.3 30.2 30 30.3 29.24 30.76	2.75 2.72 2.68 2.75 2.40 2.57	0.13 0.12 0.15 0.17 0.48 0.67	358 326 402 468 1150 1721 1305	1 1 1 w w
Sp3 Sp4 Sp5 SC6 SC7 SC8	11 11.1 11.2 11 12.2 11.97 11.01	30.3 30.2 30 30.3 29.24 30.76 30.57 29.12	2.75 2.72 2.68 2.75 2.40 2.57 2.78	0.13 0.12 0.15 0.17 0.48 0.67 0.47	358 326 402 468 1150 1721 1305	1 1 1 w w w w w w
Sp3 Sp4 Sp5 SC6 SC7 SC8 SC9	11 11.1 11.2 11 12.2 11.97 11.01 12.55	30.3 30.2 30 30.3 29.24 30.76 30.57 29.12	2.75 2.72 2.68 2.75 2.40 2.57 2.78 2.32 2.32 2.45	0.13 0.12 0.15 0.17 0.48 0.67 0.47 0.20	358 326 402 468 1150 1721 1305 859	1 1 1 w w w w w w w w w
Sp3 Sp4 Sp5 SC6 SC7 SC8 SC9 SC10	11 11.1 11.2 11 12.2 11.97 11.01 12.55 11.58	30.3 30.2 30 30.3 29.24 30.76 30.57 29.12 28.42	2.75 2.72 2.68 2.75 2.40 2.57 2.78 2.32 2.32 2.45 2.29	0.13 0.12 0.15 0.17 0.48 0.67 0.47 0.20 0.35	358 326 402 468 1150 1721 1305 859 320	1 1 1 w w w w w w w w w w w
Sp3 Sp4 Sp5 SC6 SC7 SC8 SC9 SC10 SC11	11 11.1 11.2 11 12.2 11.97 11.01 12.55 11.58 12.63	30.3 30.2 30 30.3 29.24 30.76 30.57 29.12 28.42 28.89	2.75 2.72 2.68 2.75 2.40 2.57 2.78 2.32 2.32 2.45 2.29 2.48	0.13 0.12 0.15 0.17 0.48 0.67 0.47 0.20 0.35 0.14 0.08	358 326 402 468 1150 1721 1305 859 320 199	1 1 1 w w w w w w w w w w w w w w
Sp3 Sp4 Sp5 SC6 SC7 SC8 SC9 SC10 SC11 SC12	11 11.1 11.2 11 12.2 11.97 11.01 12.55 11.58 12.63 12.56	30.3 30.2 30 30.3 29.24 30.76 30.57 29.12 28.42 28.42 28.89 31.18	2.75 2.72 2.68 2.75 2.40 2.57 2.78 2.32 2.45 2.29 2.48 2.58	0.13 0.12 0.15 0.17 0.48 0.67 0.47 0.20 0.35 0.14 0.08 0.10	358 326 402 468 1150 1721 1305 859 320 199 258	1 1 1 w w w w w w w w w w w w w w w



July 10, 2023

JUSTIN ROBERTS

DIAMONDBACK DISPOSAL SERVICE INC.

P. O. BOX 2491

HOBBS, NM 88241

RE: FORNI NO. 004

Enclosed are the results of analyses for samples received by the laboratory on 07/05/23 16:45.

Cardinal Laboratories is accredited through Texas NELAP under certificate number T104704398-22-15. Accreditation applies to drinking water, non-potable water and solid and chemical materials. All accredited analytes are denoted by an asterisk (*). For a complete list of accredited analytes and matrices visit the TCEQ website at www.tceq.texas.gov/field/ga/lab_accred_certif.html.

Cardinal Laboratories is accreditated through the State of Colorado Department of Public Health and Environment for:

Method EPA 552.2	Haloacetic Acids (HAA-5)
Method EPA 524.2	Total Trihalomethanes (TTHM)
Method EPA 524.4	Regulated VOCs (V1, V2, V3)

Accreditation applies to public drinking water matrices.

This report meets NELAP requirements and is made up of a cover page, analytical results, and a copy of the original chain-of-custody. If you have any questions concerning this report, please feel free to contact me.

Sincerely,

Celey D. Keine

Celey D. Keene Lab Director/Quality Manager



DIAMONDBACK DISPOSAL SERVICE INC. JUSTIN ROBERTS P. O. BOX 2491 HOBBS NM, 88241 Fax To: (575) 392-9376

Received:	07/05/2023	Sampling Date:	07/05/2023
Reported:	07/10/2023	Sampling Type:	Soil
Project Name:	FORNI NO. 004	Sampling Condition:	Cool & Intact
Project Number:	MOC - 466	Sample Received By:	Tamara Oldaker
Project Location:	MEWBOURNE - EDDY COUNTY		

Sample ID: B 6 @ 1' (H233430-01)

BTEX 8021B	mg,	/kg	Analyze	d By: JH/					
Analyte	Result	Reporting Limit	Analyzed	Method Blank	BS	% Recovery	True Value QC	RPD	Qualifie
Benzene*	<0.050	0.050	07/06/2023	ND	2.00	100	2.00	2.61	
Toluene*	<0.050	0.050	07/06/2023	ND	1.92	95.9	2.00	1.00	
Ethylbenzene*	<0.050	0.050	07/06/2023	ND	2.08	104	2.00	1.06	
Total Xylenes*	<0.150	0.150	07/06/2023	ND	6.30	105	6.00	1.58	
Total BTEX	<0.300	0.300	07/06/2023	ND					
Surrogate: 4-Bromofluorobenzene (PID	117 9	% 71.5-13	4						
Chloride, SM4500Cl-B	mg,	/kg	Analyze	d By: AC					
Analyte	Result	Reporting Limit	Analyzed	Method Blank	BS	% Recovery	True Value QC	RPD	Qualifier
Chloride	160	16.0	07/06/2023	ND	432	108	400	0.00	
TPH 8015M	mg,	/kg	Analyze	d By: MS					
Analyte	Result	Reporting Limit	Analyzed	Method Blank	BS	% Recovery	True Value QC	RPD	Qualifier
GRO C6-C10*	<10.0	10.0	07/06/2023	ND	235	118	200	10.7	
DRO >C10-C28*	<10.0	10.0	07/06/2023	ND	214	107	200	13.5	
EXT DRO >C28-C36	<10.0	10.0	07/06/2023	ND					
Surrogate: 1-Chlorooctane	113 9	% 48.2-13	4						
Surrogate: 1-Chlorooctadecane	111 9	% 49.1-14	0						

Cardinal Laboratories

*=Accredited Analyte

Celeg D. Keine

Celey D. Keene, Lab Director/Quality Manager



DIAMONDBACK DISPOSAL SERVICE INC. JUSTIN ROBERTS P. O. BOX 2491 HOBBS NM, 88241 Fax To: (575) 392-9376

Received:	07/05/2023	Sampling Date:	07/05/2023
Reported:	07/10/2023	Sampling Type:	Soil
Project Name:	FORNI NO. 004	Sampling Condition:	Cool & Intact
Project Number:	MOC - 466	Sample Received By:	Tamara Oldaker
Project Location:	MEWBOURNE - EDDY COUNTY		

Sample ID: W1 BGS 0-1' (H233430-02)

BTEX 8021B	mg/	/kg	Analyze	d By: JH/					
Analyte	Result	Reporting Limit	Analyzed	Method Blank	BS	% Recovery	True Value QC	RPD	Qualifier
Benzene*	<0.050	0.050	07/06/2023	ND	2.00	100	2.00	2.61	
Toluene*	<0.050	0.050	07/06/2023	ND	1.92	95.9	2.00	1.00	
Ethylbenzene*	<0.050	0.050	07/06/2023	ND	2.08	104	2.00	1.06	
Total Xylenes*	<0.150	0.150	07/06/2023	ND	6.30	105	6.00	1.58	
Total BTEX	<0.300	0.300	07/06/2023	ND					
Surrogate: 4-Bromofluorobenzene (PID	115 9	% 71.5-13	4						
Chloride, SM4500Cl-B	mg/	/kg	Analyze	d By: AC					
Analyte	Result	Reporting Limit	Analyzed	Method Blank	BS	% Recovery	True Value QC	RPD	Qualifier
Chloride	288	16.0	07/06/2023	ND	432	108	400	0.00	
TPH 8015M	mg/	/kg	Analyze	d By: MS					
Analyte	Result	Reporting Limit	Analyzed	Method Blank	BS	% Recovery	True Value QC	RPD	Qualifier
GRO C6-C10*	<10.0	10.0	07/06/2023	ND	235	118	200	10.7	
DRO >C10-C28*	<10.0	10.0	07/06/2023	ND	214	107	200	13.5	
EXT DRO >C28-C36	<10.0	10.0	07/06/2023	ND					
Surrogate: 1-Chlorooctane	124 9	% 48.2-13	4						
Surrogate: 1-Chlorooctadecane	119 9	% 49.1-14	8						

Cardinal Laboratories

*=Accredited Analyte

Celeg D. Keine

Celey D. Keene, Lab Director/Quality Manager



Notes and Definitions

S-04	The surrogate recovery for this sample is outside of established control limits due to a sample matrix effect.
QM-07	The spike recovery was outside acceptance limits for the MS and/or MSD. The batch was accepted based on acceptable LCS recovery.
ND	Analyte NOT DETECTED at or above the reporting limit
RPD	Relative Percent Difference
**	Samples not received at proper temperature of 6°C or below.
***	Insufficient time to reach temperature.
-	Chloride by SM4500Cl-B does not require samples be received at or below 6°C
	Samples reported on an as received basis (wet) unless otherwise noted on report

Cardinal Laboratories

*=Accredited Analyte

Celez D. Keine

Celey D. Keene, Lab Director/Quality Manager



Page 24 of 50

Received by OCD: 8/31/2023 10:15:16 AM

CHAIN-OF-CUSTODY AND ANALYSIS REQUEST

Page 5 of 5

101 East Marland, Hobbs, NM 88240 (575) 393-2326 FAX (575) 393-2476

Company Name: Disconcel Breck	BILL TO	ANALYSIS REQUEST
Project Manager: Juson O/Justin Robert	S P.O. #:	
Address:	Company: Micuborre	
City: Holdes State: N.U. Zip: 882	10 Attn: Conner wulker	
Phone #: 575 3912 9996 Fax #:	Address:	
Project #: MOC #4(do Project Owner:	City:	
Project Name:	State: Zip:	
Project Location: Forgi #4	Phone #:	
Sampler Name: Tree, Quesser Rea	Fax #:	
	IATRIX PRESERV. SAMPLING	
Lab I.D. Sample I.D. 1/2333430 B 6 X (1) X (2) (2) (2) (3) (2) (3) (2) (3) (2) (3) (3) (4) (2) (5) (2) (3) (3) (4) (3) (5) (3) (1) (3) (3) (3) (4) (4) (5) (5) (1) (1) (2) (2) (3) (3) (4) (4) (5) (4) (7) (7) (8) (7) (9) (1) (1) (1) (1) (2) (1) (2) (1) (2) (1) (2) (1) (3) (1) (4) (1) (1) (1) (2) (1) </th <th>NIT TAD VERSES OF SOIL SUPERIES OF SOULTSUPERIES OF SOIL SUPERIES OF SOULTSUPERIES OF SOULTSUPART OF SOULTSUPERIES OF SOULTSUPERIES OF SOULTSUPERIES OF SOULTSU</th> <th></th>	NIT TAD VERSES OF SOIL SUPERIES OF SOULTSUPERIES OF SOIL SUPERIES OF SOULTSUPERIES OF SOULTSUPART OF SOULTSUPERIES OF SOULTSUPERIES OF SOULTSUPERIES OF SOULTSU	
PLEASE NOTE: Liability and Damages. Cardinal's liability and client's exclusive remedy for any claim arising whether analyses. All claims including those for negligence and any other cause whatsoever shall be deemed waived unless m service. In no event shall Cardinal be liable for incidental or consequental damages, including without limitation, busine	de in writing and received by Cardinal within 30 days after completion of	the applicable
affiliates or successors arising out of or related to the performance of services hereunder by Cardinal, regardless of wh		ise.
Relinquished By: 7/5/23 Time: 4, 45		s are emailed. Please provide Email address:
Las Variables A	Jas Jas	on Vessinia Conner
Refinquished By: Sost Quescle Time: 4:45	ara Aldaber *	Sample ID change per Customer.
Delivered By: (Circle One) Observed Temp. °C 4,7 Sam	ole Condition CHECKED BY: Turnarou	
Sampler - UPS - Bus - Other: Corrected Temp. °C 4	res Yes Yes Thermome	ter ID #113 Factor -0.6°C

† Cardinal cannot accept verbal changes. Please email changes to celey.keene@cardinallabsnm.com



July 11, 2023

JUSTIN ROBERTS DIAMONDBACK DISPOSAL SERVICE INC.

P. O. BOX 2491

HOBBS, NM 88241

RE: FORNI NO. 004

Enclosed are the results of analyses for samples received by the laboratory on 07/06/23 16:37.

Cardinal Laboratories is accredited through Texas NELAP under certificate number T104704398-22-15. Accreditation applies to drinking water, non-potable water and solid and chemical materials. All accredited analytes are denoted by an asterisk (*). For a complete list of accredited analytes and matrices visit the TCEQ website at www.tceq.texas.gov/field/ga/lab_accred_certif.html.

Cardinal Laboratories is accreditated through the State of Colorado Department of Public Health and Environment for:

Method EPA 552.2	Haloacetic Acids (HAA-5)
Method EPA 524.2	Total Trihalomethanes (TTHM)
Method EPA 524.4	Regulated VOCs (V1, V2, V3)

Accreditation applies to public drinking water matrices.

This report meets NELAP requirements and is made up of a cover page, analytical results, and a copy of the original chain-of-custody. If you have any questions concerning this report, please feel free to contact me.

Sincerely,

Celey D. Keine

Celey D. Keene Lab Director/Quality Manager



DIAMONDBACK DISPOSAL SERVICE INC. JUSTIN ROBERTS P. O. BOX 2491 HOBBS NM, 88241 Fax To: (575) 392-9376

Received:	07/06/2023	Sampling Date:	07/06/2023
Reported:	07/11/2023	Sampling Type:	Soil
Project Name:	FORNI NO. 004	Sampling Condition:	Cool & Intact
Project Number:	MOC - 466	Sample Received By:	Tamara Oldaker
Project Location:	MEWBOURNE - EDDY COUNTY		

Sample ID: B 7 @ 1' (H233454-01)

BTEX 8021B	mg,	/kg	Analyze	d By: MS					
Analyte	Result	Reporting Limit	Analyzed	Method Blank	BS	% Recovery	True Value QC	RPD	Qualifie
Benzene*	<0.050	0.050	07/07/2023	ND	1.89	94.3	2.00	1.06	
Toluene*	<0.050	0.050	07/07/2023	ND	1.96	98.2	2.00	1.94	
Ethylbenzene*	<0.050	0.050	07/07/2023	ND	1.99	99.6	2.00	3.20	
Total Xylenes*	<0.150	0.150	07/07/2023	ND	5.85	97.5	6.00	3.44	
Total BTEX	<0.300	0.300	07/07/2023	ND					
Surrogate: 4-Bromofluorobenzene (PID	107 5	% 71.5-13	4						
Chloride, SM4500Cl-B	mg,	/kg	Analyze	d By: AC					
Analyte	Result	Reporting Limit	Analyzed	Method Blank	BS	% Recovery	True Value QC	RPD	Qualifier
Chloride	272	16.0	07/07/2023	ND	448	112	400	3.64	
TPH 8015M	mg,	/kg	Analyze	d By: MS					
Analyte	Result	Reporting Limit	Analyzed	Method Blank	BS	% Recovery	True Value QC	RPD	Qualifie
GRO C6-C10*	<10.0	10.0	07/07/2023	ND	185	92.4	200	16.1	
DRO >C10-C28*	20.7	10.0	07/07/2023	ND	194	97.2	200	16.8	
EXT DRO >C28-C36	<10.0	10.0	07/07/2023	ND					
Surrogate: 1-Chlorooctane	92.8	% 48.2-13	4						
Surrogate: 1-Chlorooctadecane	<i>98.3</i>	% 49.1-14	0						

Cardinal Laboratories

*=Accredited Analyte

Celeg D. Keine

Celey D. Keene, Lab Director/Quality Manager



DIAMONDBACK DISPOSAL SERVICE INC. JUSTIN ROBERTS P. O. BOX 2491 HOBBS NM, 88241 Fax To: (575) 392-9376

Received:	07/06/2023	Sampling Date:	07/06/2023
Reported:	07/11/2023	Sampling Type:	Soil
Project Name:	FORNI NO. 004	Sampling Condition:	Cool & Intact
Project Number:	MOC - 466	Sample Received By:	Tamara Oldaker
Project Location:	MEWBOURNE - EDDY COUNTY		

Sample ID: B 8 @ 1' (H233454-02)

BTEX 8021B	mg/	/kg	Analyze	d By: MS					
Analyte	Result	Reporting Limit	Analyzed	Method Blank	BS	% Recovery	True Value QC	RPD	Qualifier
Benzene*	<0.050	0.050	07/07/2023	ND	1.89	94.3	2.00	1.06	
Toluene*	<0.050	0.050	07/07/2023	ND	1.96	98.2	2.00	1.94	
Ethylbenzene*	<0.050	0.050	07/07/2023	ND	1.99	99.6	2.00	3.20	
Total Xylenes*	<0.150	0.150	07/07/2023	ND	5.85	97.5	6.00	3.44	
Total BTEX	<0.300	0.300	07/07/2023	ND					
Surrogate: 4-Bromofluorobenzene (PID	103 9	% 71.5-13	4						
Chloride, SM4500Cl-B	mg/	/kg	Analyze	d By: AC					
Analyte	Result	Reporting Limit	Analyzed	Method Blank	BS	% Recovery	True Value QC	RPD	Qualifier
Chloride	64.0	16.0	07/07/2023	ND	448	112	400	3.64	
TPH 8015M	mg/	/kg	Analyze	d By: MS					
Analyte	Result	Reporting Limit	Analyzed	Method Blank	BS	% Recovery	True Value QC	RPD	Qualifier
GRO C6-C10*	<10.0	10.0	07/07/2023	ND	185	92.4	200	16.1	
DRO >C10-C28*	<10.0	10.0	07/07/2023	ND	194	97.2	200	16.8	
EXT DRO >C28-C36	<10.0	10.0	07/07/2023	ND					
Surrogate: 1-Chlorooctane	129 9	% 48.2-13	4						
Surrogate: 1-Chlorooctadecane	138 9	% 49.1-14	8						

Cardinal Laboratories

*=Accredited Analyte

Celeg D. Keine

Celey D. Keene, Lab Director/Quality Manager



DIAMONDBACK DISPOSAL SERVICE INC. JUSTIN ROBERTS P. O. BOX 2491 HOBBS NM, 88241 Fax To: (575) 392-9376

Received:	07/06/2023	Sampling Date:	07/06/2023
Reported:	07/11/2023	Sampling Type:	Soil
Project Name:	FORNI NO. 004	Sampling Condition:	Cool & Intact
Project Number:	MOC - 466	Sample Received By:	Tamara Oldaker
Project Location:	MEWBOURNE - EDDY COUNTY		

Sample ID: B 9 @ 1' (H233454-03)

BTEX 8021B	mg/	′kg	Analyze	d By: MS					
Analyte	Result	Reporting Limit	Analyzed	Method Blank	BS	% Recovery	True Value QC	RPD	Qualifier
Benzene*	<0.050	0.050	07/07/2023	ND	1.89	94.3	2.00	1.06	
Toluene*	<0.050	0.050	07/07/2023	ND	1.96	98.2	2.00	1.94	
Ethylbenzene*	<0.050	0.050	07/07/2023	ND	1.99	99.6	2.00	3.20	
Total Xylenes*	<0.150	0.150	07/07/2023	ND	5.85	97.5	6.00	3.44	
Total BTEX	<0.300	0.300	07/07/2023	ND					
Surrogate: 4-Bromofluorobenzene (PID	102 9	% 71.5-13	4						
Chloride, SM4500Cl-B	mg/	′kg	Analyze	d By: AC					
Analyte	Result	Reporting Limit	Analyzed	Method Blank	BS	% Recovery	True Value QC	RPD	Qualifier
Chloride	208	16.0	07/07/2023	ND	448	112	400	3.64	
TPH 8015M	mg/	′kg	Analyze	d By: MS					
Analyte	Result	Reporting Limit	Analyzed	Method Blank	BS	% Recovery	True Value QC	RPD	Qualifier
GRO C6-C10*	<10.0	10.0	07/07/2023	ND	185	92.4	200	16.1	
DRO >C10-C28*	<10.0	10.0	07/07/2023	ND	194	97.2	200	16.8	
EXT DRO >C28-C36	<10.0	10.0	07/07/2023	ND					
Surrogate: 1-Chlorooctane	107 9	% 48.2-13	4						
Surrogate: 1-Chlorooctadecane	115 9	% 49.1-14	8						

Cardinal Laboratories

*=Accredited Analyte

Celeg D. Keine

Celey D. Keene, Lab Director/Quality Manager



DIAMONDBACK DISPOSAL SERVICE INC. JUSTIN ROBERTS P. O. BOX 2491 HOBBS NM, 88241 Fax To: (575) 392-9376

Received:	07/06/2023	Sampling Date:	07/06/2023
Reported:	07/11/2023	Sampling Type:	Soil
Project Name:	FORNI NO. 004	Sampling Condition:	Cool & Intact
Project Number:	MOC - 466	Sample Received By:	Tamara Oldaker
Project Location:	MEWBOURNE - EDDY COUNTY		

Sample ID: B 10 @ 1' (H233454-04)

BTEX 8021B	mg/	′kg	Analyze	d By: MS					
Analyte	Result	Reporting Limit	Analyzed	Method Blank	BS	% Recovery	True Value QC	RPD	Qualifier
Benzene*	<0.050	0.050	07/07/2023	ND	1.89	94.3	2.00	1.06	
Toluene*	<0.050	0.050	07/07/2023	ND	1.96	98.2	2.00	1.94	
Ethylbenzene*	<0.050	0.050	07/07/2023	ND	1.99	99.6	2.00	3.20	
Total Xylenes*	<0.150	0.150	07/07/2023	ND	5.85	97.5	6.00	3.44	
Total BTEX	<0.300	0.300	07/07/2023	ND					
Surrogate: 4-Bromofluorobenzene (PID	102 9	% 71.5-13	4						
Chloride, SM4500Cl-B	mg/	′kg	Analyze	d By: AC					
Analyte	Result	Reporting Limit	Analyzed	Method Blank	BS	% Recovery	True Value QC	RPD	Qualifier
Chloride	128	16.0	07/07/2023	ND	448	112	400	3.64	
TPH 8015M	mg/	′kg	Analyze	d By: MS					
Analyte	Result	Reporting Limit	Analyzed	Method Blank	BS	% Recovery	True Value QC	RPD	Qualifier
GRO C6-C10*	<10.0	10.0	07/07/2023	ND	185	92.4	200	16.1	
DRO >C10-C28*	<10.0	10.0	07/07/2023	ND	194	97.2	200	16.8	
EXT DRO >C28-C36	<10.0	10.0	07/07/2023	ND					
Surrogate: 1-Chlorooctane	97.2	% 48.2-13	4						
Surrogate: 1-Chlorooctadecane	103 9	% 49.1-14	8						

Cardinal Laboratories

*=Accredited Analyte

Celeg D. Keine

Celey D. Keene, Lab Director/Quality Manager



DIAMONDBACK DISPOSAL SERVICE INC. JUSTIN ROBERTS P. O. BOX 2491 HOBBS NM, 88241 Fax To: (575) 392-9376

Received:	07/06/2023	Sampling Date:	07/06/2023
Reported:	07/11/2023	Sampling Type:	Soil
Project Name:	FORNI NO. 004	Sampling Condition:	Cool & Intact
Project Number:	MOC - 466	Sample Received By:	Tamara Oldaker
Project Location:	MEWBOURNE - EDDY COUNTY		

Sample ID: B 11 @ 1' (H233454-05)

BTEX 8021B	mg/	′kg	Analyze	d By: MS					
Analyte	Result	Reporting Limit	Analyzed	Method Blank	BS	% Recovery	True Value QC	RPD	Qualifier
Benzene*	<0.050	0.050	07/07/2023	ND	1.89	94.3	2.00	1.06	
Toluene*	<0.050	0.050	07/07/2023	ND	1.96	98.2	2.00	1.94	
Ethylbenzene*	<0.050	0.050	07/07/2023	ND	1.99	99.6	2.00	3.20	
Total Xylenes*	<0.150	0.150	07/07/2023	ND	5.85	97.5	6.00	3.44	
Total BTEX	<0.300	0.300	07/07/2023	ND					
Surrogate: 4-Bromofluorobenzene (PID	103 9	% 71.5-13	4						
Chloride, SM4500Cl-B	mg/	′kg	Analyze	d By: AC					
Analyte	Result	Reporting Limit	Analyzed	Method Blank	BS	% Recovery	True Value QC	RPD	Qualifier
Chloride	304	16.0	07/07/2023	ND	448	112	400	3.64	
TPH 8015M	mg/	′kg	Analyze	d By: MS					
Analyte	Result	Reporting Limit	Analyzed	Method Blank	BS	% Recovery	True Value QC	RPD	Qualifier
GRO C6-C10*	<10.0	10.0	07/07/2023	ND	185	92.4	200	16.1	
DRO >C10-C28*	<10.0	10.0	07/07/2023	ND	194	97.2	200	16.8	
EXT DRO >C28-C36	<10.0	10.0	07/07/2023	ND					
Surrogate: 1-Chlorooctane	110 9	48.2-13	4						
Surrogate: 1-Chlorooctadecane	119 9	% 49.1-14	8						

Cardinal Laboratories

*=Accredited Analyte

Celeg D. Keine

Celey D. Keene, Lab Director/Quality Manager



DIAMONDBACK DISPOSAL SERVICE INC. JUSTIN ROBERTS P. O. BOX 2491 HOBBS NM, 88241 Fax To: (575) 392-9376

Received:	07/06/2023	Sampling Date:	07/06/2023
Reported:	07/11/2023	Sampling Type:	Soil
Project Name:	FORNI NO. 004	Sampling Condition:	Cool & Intact
Project Number:	MOC - 466	Sample Received By:	Tamara Oldaker
Project Location:	MEWBOURNE - EDDY COUNTY		

Sample ID: W2 BGS 0-1' (H233454-06)

BTEX 8021B	mg,	/kg	Analyze	d By: MS					
Analyte	Result	Reporting Limit	Analyzed	Method Blank	BS	% Recovery	True Value QC	RPD	Qualifier
Benzene*	<0.050	0.050	07/07/2023	ND	1.89	94.3	2.00	1.06	
Toluene*	<0.050	0.050	07/07/2023	ND	1.96	98.2	2.00	1.94	
Ethylbenzene*	<0.050	0.050	07/07/2023	ND	1.99	99.6	2.00	3.20	
Total Xylenes*	<0.150	0.150	07/07/2023	ND	5.85	97.5	6.00	3.44	
Total BTEX	<0.300	0.300	07/07/2023	ND					
Surrogate: 4-Bromofluorobenzene (PID	102	% 71.5-13	4						
Chloride, SM4500Cl-B	mg,	/kg	Analyze	d By: AC					
Analyte	Result	Reporting Limit	Analyzed	Method Blank	BS	% Recovery	True Value QC	RPD	Qualifier
Chloride	128	16.0	07/07/2023	ND	448	112	400	3.64	
TPH 8015M	mg,	/kg	Analyze	d By: MS					
Analyte	Result	Reporting Limit	Analyzed	Method Blank	BS	% Recovery	True Value QC	RPD	Qualifier
GRO C6-C10*	<10.0	10.0	07/07/2023	ND	185	92.4	200	16.1	
DRO >C10-C28*	<10.0	10.0	07/07/2023	ND	194	97.2	200	16.8	
EXT DRO >C28-C36	<10.0	10.0	07/07/2023	ND					
Surrogate: 1-Chlorooctane	104	% 48.2-13	4						
Surrogate: 1-Chlorooctadecane	112 9	% 49.1-14	8						

Cardinal Laboratories

*=Accredited Analyte

Celeg D. Keine

Celey D. Keene, Lab Director/Quality Manager



Notes and Definitions

QM-07	The spike recovery was outside acceptance limits for the MS and/or MSD. The batch was accepted based on acceptable LCS recovery.
ND	Analyte NOT DETECTED at or above the reporting limit
RPD	Relative Percent Difference
**	Samples not received at proper temperature of 6°C or below.
***	Insufficient time to reach temperature.
-	Chloride by SM4500CI-B does not require samples be received at or below 6°C
	Samples reported on an as received basis (wet) unless otherwise noted on report

Cardinal Laboratories

*=Accredited Analyte

Celeg D. Keine

Celey D. Keene, Lab Director/Quality Manager



Page 33 of 50

Received by OCD: 8/31/2023 10:15:16 AM

CHAIN-OF-CUSTODY AND ANALYSIS REQUEST

101 East Marland, Hobbs, NM 88240 (575) 393-2326 FAX (575) 393-2476

Company Name: Dice	march Back Dis	1							I	3 //	LL TO)	3				ANA	ALYS	IS R	EQUI	TPE	Real Providence	-
Project Manager: 50	march Back Displashin Roberts							P.O.	#:						1	T	T	T					- I.
Address: 2525 W	W County Rd							Com	pany:	A	lesto	intro 0	1										
City: Moons	State N/M	Zij	p: <	182	40	>		Attn	Pou	10	or 1.2	urne alker											
Phone #:	Fax #:								ress:		ar w	cill'											
Project #:	Project Owne	er:						City:															
Project Name:								State			Zip:		1						1.				
Project Location: For	n: # 4						-	Phor	ne #:				1										
Sampler Name: 50SC	Duchada						F	ax a	¥:											1			
FOR LAB USE ONLY			Г		MA	TRIX		P	RESER	V.	SAM	IPLING	1				1		1				
Lab I.D. 5 <i>H</i> 233454 1 B7e1' 2 B8 C1 3 B9 C1 4 B1001 5 B1101 6 W2 B6	1 1 /	CCCC (G)RAB OR (C)OMP	· + CONTAINERS	GROUNDWATER		OIL	SLUDGE	ACID/BASE		CITER :	DATE	TIME 11:42 11:44 11:44 3:14 3:14 3:18	10	BT EX	14113								
service. In no event shall Cardinal be liable for	nal's liability and client's exclusive remedy for an once and any other cause whatsoever shall be d incidental or consequental damages, including to the performance of services hereunder by Cr Date: 76/23 Time: 4:374 Date: Time: Observed Temp. °C Corrected Temp. °C	Rec		ed By	nade in ess inte hether s inter i i i i i i i i i i i i i i	writing	and rec ns, loss im is ba	eived b of use, ised up	y Cardinal or loss of p	CED	o BY:	Completion of the ient, its subsidiarie isons or otherwise Verbal Res All Results REMARKS	e applicable es, sult: are em SON : - V Time: I Time:	□ Yes ailed. Ør	Please	sult		Seff	ia (only) Samp Obs	10/ (ole Conc erved T	lition	

† Cardinal cannot accept verbal changes. Please email changes to celey.keene@cardinallabsnm com



July 14, 2023

JUSTIN ROBERTS DIAMONDBACK DISPOSAL SERVICE INC.

P. O. BOX 2491

HOBBS, NM 88241

RE: FORNI NO. 004

Enclosed are the results of analyses for samples received by the laboratory on 07/11/23 8:21.

Cardinal Laboratories is accredited through Texas NELAP under certificate number T104704398-22-15. Accreditation applies to drinking water, non-potable water and solid and chemical materials. All accredited analytes are denoted by an asterisk (*). For a complete list of accredited analytes and matrices visit the TCEQ website at www.tceq.texas.gov/field/qa/lab_accred_certif.html.

Cardinal Laboratories is accreditated through the State of Colorado Department of Public Health and Environment for:

Method EPA 552.2	Haloacetic Acids (HAA-5)
Method EPA 524.2	Total Trihalomethanes (TTHM)
Method EPA 524.4	Regulated VOCs (V1, V2, V3)

Accreditation applies to public drinking water matrices.

This report meets NELAP requirements and is made up of a cover page, analytical results, and a copy of the original chain-of-custody. If you have any questions concerning this report, please feel free to contact me.

Sincerely,

Celey D. Keine

Celey D. Keene Lab Director/Quality Manager



DIAMONDBACK DISPOSAL SERVICE INC. JUSTIN ROBERTS P. O. BOX 2491 HOBBS NM, 88241 Fax To: (575) 392-9376

Received:	07/11/2023	Sampling Date:	07/10/2023
Reported:	07/14/2023	Sampling Type:	Soil
Project Name:	FORNI NO. 004	Sampling Condition:	Cool & Intact
Project Number:	MOC - 466	Sample Received By:	Shalyn Rodriguez
Project Location:	MEWBOURNE - EDDY COUNTY		

Sample ID: B 12 @ 1' (H233504-01)

BTEX 8021B	mg/	/kg	Analyze	d By: JH/					
Analyte	Result Reporting Limit		Analyzed	Method Blank	BS	% Recovery	True Value QC	RPD	Qualifie
Benzene*	<0.050	0.050	07/12/2023	ND	1.93	96.7	2.00	9.15	
Toluene*	<0.050	0.050	07/12/2023	ND	1.87	93.6	2.00	8.92	
Ethylbenzene*	<0.050	0.050	07/12/2023	ND	2.03	102	2.00	8.86	
Total Xylenes*	<0.150	0.150	07/12/2023	ND	6.12	102	6.00	8.76	
Total BTEX	<0.300	0.300	07/12/2023	ND					
Surrogate: 4-Bromofluorobenzene (PID	117 9	% 71.5-13	4						
Chloride, SM4500Cl-B	mg/	/kg	Analyzed By: AC						
Analyte	Result	Reporting Limit	Analyzed	Method Blank	BS	% Recovery	True Value QC	RPD	Qualifier
Chloride	64.0	16.0	07/12/2023	ND	432	108	400	3.64	
TPH 8015M	mg/	/kg	Analyze	d By: MS					
Analyte	Result	Reporting Limit	Analyzed	Method Blank	BS	% Recovery	True Value QC	RPD	Qualifier
GRO C6-C10*	<10.0	10.0	07/12/2023	ND	176	87.9	200	0.981	
DRO >C10-C28*	<10.0	10.0	07/12/2023	ND	180	90.1	200	0.460	
EXT DRO >C28-C36	<10.0	10.0	07/12/2023	ND					
Surrogate: 1-Chlorooctane	123 9	% 48.2-13	4						
Surrogate: 1-Chlorooctadecane	139 9	% 49.1-14	8						

Cardinal Laboratories

*=Accredited Analyte

Celeg D. Keine

Celey D. Keene, Lab Director/Quality Manager



DIAMONDBACK DISPOSAL SERVICE INC. JUSTIN ROBERTS P. O. BOX 2491 HOBBS NM, 88241 Fax To: (575) 392-9376

Received:	07/11/2023	Sampling Date:	07/10/2023
Reported:	07/14/2023	Sampling Type:	Soil
Project Name:	FORNI NO. 004	Sampling Condition:	Cool & Intact
Project Number:	MOC - 466	Sample Received By:	Shalyn Rodriguez
Project Location:	MEWBOURNE - EDDY COUNTY		

Sample ID: B 13 @ 2' (H233504-02)

BTEX 8021B	mg/	′kg	Analyze	d By: JH/					
Analyte	Result	Reporting Limit	Analyzed	Method Blank	BS	% Recovery	True Value QC	RPD	Qualifier
Benzene*	<0.050	0.050	07/12/2023	ND	1.93	96.7	2.00	9.15	
Toluene*	<0.050	0.050	07/12/2023	ND	1.87	93.6	2.00	8.92	
Ethylbenzene*	<0.050	0.050	07/12/2023	ND	2.03	102	2.00	8.86	
Total Xylenes*	<0.150	0.150	07/12/2023	ND	6.12	102	6.00	8.76	
Total BTEX	<0.300	0.300	07/12/2023	ND					
Surrogate: 4-Bromofluorobenzene (PID	120 9	% 71.5-13	4						
Chloride, SM4500Cl-B	mg/kg		Analyzed By: AC						
Analyte	Result	Reporting Limit	Analyzed	Method Blank	BS	% Recovery	True Value QC	RPD	Qualifier
Chloride	80.0	16.0	07/12/2023	ND	432	108	400	3.64	
TPH 8015M	mg/	′kg	Analyze	d By: MS					
Analyte	Result	Reporting Limit	Analyzed	Method Blank	BS	% Recovery	True Value QC	RPD	Qualifier
GRO C6-C10*	<10.0	10.0	07/12/2023	ND	176	87.9	200	0.981	
DRO >C10-C28*	<10.0	10.0	07/12/2023	ND	180	90.1	200	0.460	
EXT DRO >C28-C36	<10.0	10.0	07/12/2023	ND					
Surrogate: 1-Chlorooctane	110 9	48.2-13	4						
Surrogate: 1-Chlorooctadecane	127 9	% 49.1-14	8						

Cardinal Laboratories

*=Accredited Analyte

Celeg D. Keine

Celey D. Keene, Lab Director/Quality Manager



DIAMONDBACK DISPOSAL SERVICE INC. JUSTIN ROBERTS P. O. BOX 2491 HOBBS NM, 88241 Fax To: (575) 392-9376

Received:	07/11/2023	Sampling Date:	07/10/2023
Reported:	07/14/2023	Sampling Type:	Soil
Project Name:	FORNI NO. 004	Sampling Condition:	Cool & Intact
Project Number:	MOC - 466	Sample Received By:	Shalyn Rodriguez
Project Location:	MEWBOURNE - EDDY COUNTY		

Sample ID: B 15 @ 1' (H233504-03)

BTEX 8021B	mg/	/kg	Analyze	d By: JH/					
Analyte	Result	Reporting Limit	Analyzed	Method Blank	BS	% Recovery	True Value QC	RPD	Qualifier
Benzene*	<0.050	0.050	07/12/2023	ND	1.93	96.7	2.00	9.15	
Toluene*	<0.050	0.050	07/12/2023	ND	1.87	93.6	2.00	8.92	
Ethylbenzene*	<0.050	0.050	07/12/2023	ND	2.03	102	2.00	8.86	
Total Xylenes*	<0.150	0.150	07/12/2023	ND	6.12	102	6.00	8.76	
Total BTEX	<0.300	0.300	07/12/2023	ND					
Surrogate: 4-Bromofluorobenzene (PID	119 9	% 71.5-13	4						
Chloride, SM4500Cl-B	mg/	/kg	Analyze	d By: AC					
Analyte	Result	Reporting Limit	Analyzed	Method Blank	BS	% Recovery	True Value QC	RPD	Qualifier
Chloride	192	16.0	07/12/2023	ND	432	108	400	3.64	
TPH 8015M	mg/	/kg	Analyze	d By: MS					
Analyte	Result	Reporting Limit	Analyzed	Method Blank	BS	% Recovery	True Value QC	RPD	Qualifier
GRO C6-C10*	<10.0	10.0	07/12/2023	ND	176	87.9	200	0.981	
DRO >C10-C28*	<10.0	10.0	07/12/2023	ND	180	90.1	200	0.460	
EXT DRO >C28-C36	<10.0	10.0	07/12/2023	ND					
Surrogate: 1-Chlorooctane	120 9	% 48.2-13	4						
Surrogate: 1-Chlorooctadecane	136 9	% 49.1-14	8						

Cardinal Laboratories

*=Accredited Analyte

Celeg D. Keine

Celey D. Keene, Lab Director/Quality Manager



DIAMONDBACK DISPOSAL SERVICE INC. JUSTIN ROBERTS P. O. BOX 2491 HOBBS NM, 88241 Fax To: (575) 392-9376

Received:	07/11/2023	Sampling Date:	07/10/2023
Reported:	07/14/2023	Sampling Type:	Soil
Project Name:	FORNI NO. 004	Sampling Condition:	Cool & Intact
Project Number:	MOC - 466	Sample Received By:	Shalyn Rodriguez
Project Location:	MEWBOURNE - EDDY COUNTY		

Sample ID: B 14 @ 2'5" (H233504-04)

BTEX 8021B	mg/	kg	Analyze	d By: JH/					
Analyte	Result	Reporting Limit	Analyzed	Method Blank	BS	% Recovery	True Value QC	RPD	Qualifier
Benzene*	<0.050	0.050	07/12/2023	ND	1.93	96.7	2.00	9.15	
Toluene*	<0.050	0.050	07/12/2023	ND	1.87	93.6	2.00	8.92	
Ethylbenzene*	<0.050	0.050	07/12/2023	ND	2.03	102	2.00	8.86	
Total Xylenes*	<0.150	0.150	07/12/2023	ND	6.12	102	6.00	8.76	
Total BTEX	<0.300	0.300	07/12/2023	ND					
Surrogate: 4-Bromofluorobenzene (PID	119 9	% 71.5-13	4						
Chloride, SM4500Cl-B	mg/	kg	Analyze	d By: AC					
Analyte	Result	Reporting Limit	Analyzed	Method Blank	BS	% Recovery	True Value QC	RPD	Qualifier
Chloride	80.0	16.0	07/12/2023	ND	432	108	400	3.64	
TPH 8015M	mg/	kg	Analyze	d By: MS					
Analyte	Result	Reporting Limit	Analyzed	Method Blank	BS	% Recovery	True Value QC	RPD	Qualifier
GRO C6-C10*	<10.0	10.0	07/12/2023	ND	176	87.9	200	0.981	
DRO >C10-C28*	<10.0	10.0	07/12/2023	ND	180	90.1	200	0.460	
EXT DRO >C28-C36	<10.0	10.0	07/12/2023	ND					
Surrogate: 1-Chlorooctane	122 9	48.2-13	4						
Surrogate: 1-Chlorooctadecane	137 9	% 49.1-14	8						

Cardinal Laboratories

*=Accredited Analyte

Celeg D. Keine

Celey D. Keene, Lab Director/Quality Manager



DIAMONDBACK DISPOSAL SERVICE INC. JUSTIN ROBERTS P. O. BOX 2491 HOBBS NM, 88241 Fax To: (575) 392-9376

Received:	07/11/2023	Sampling Date:	07/10/2023
Reported:	07/14/2023	Sampling Type:	Soil
Project Name:	FORNI NO. 004	Sampling Condition:	Cool & Intact
Project Number:	MOC - 466	Sample Received By:	Shalyn Rodriguez
Project Location:	MEWBOURNE - EDDY COUNTY		

Sample ID: W 4 BGS 0-2' (H233504-05)

BTEX 8021B	mg/	′kg	Analyze	d By: JH/					
Analyte	Result	Reporting Limit	Analyzed	Method Blank	BS	% Recovery	True Value QC	RPD	Qualifier
Benzene*	<0.050	0.050	07/12/2023	ND	1.93	96.7	2.00	9.15	
Toluene*	<0.050	0.050	07/12/2023	ND	1.87	93.6	2.00	8.92	
Ethylbenzene*	<0.050	0.050	07/12/2023	ND	2.03	102	2.00	8.86	
Total Xylenes*	<0.150	0.150	07/12/2023	ND	6.12	102	6.00	8.76	
Total BTEX	<0.300	0.300	07/12/2023	ND					
Surrogate: 4-Bromofluorobenzene (PID	118 9	% 71.5-13	4						
Chloride, SM4500Cl-B	mg/	′kg	Analyze	d By: AC					
Analyte	Result	Reporting Limit	Analyzed	Method Blank	BS	% Recovery	True Value QC	RPD	Qualifier
Chloride	512	16.0	07/12/2023	ND	432	108	400	3.64	
TPH 8015M	mg/	′kg	Analyze	d By: MS					
Analyte	Result	Reporting Limit	Analyzed	Method Blank	BS	% Recovery	True Value QC	RPD	Qualifier
GRO C6-C10*	<10.0	10.0	07/12/2023	ND	176	87.9	200	0.981	
DRO >C10-C28*	<10.0	10.0	07/12/2023	ND	180	90.1	200	0.460	
EXT DRO >C28-C36	<10.0	10.0	07/12/2023	ND					
Surrogate: 1-Chlorooctane	120 9	% 48.2-13	4						
Surrogate: 1-Chlorooctadecane	136 9	% 49.1-14	8						

Cardinal Laboratories

*=Accredited Analyte

Celeg D. Keine

Celey D. Keene, Lab Director/Quality Manager



DIAMONDBACK DISPOSAL SERVICE INC. JUSTIN ROBERTS P. O. BOX 2491 HOBBS NM, 88241 Fax To: (575) 392-9376

Received:	07/11/2023	Sampling Date:	07/10/2023
Reported:	07/14/2023	Sampling Type:	Soil
Project Name:	FORNI NO. 004	Sampling Condition:	Cool & Intact
Project Number:	MOC - 466	Sample Received By:	Shalyn Rodriguez
Project Location:	MEWBOURNE - EDDY COUNTY		

Sample ID: W 3 BGS 0-2' (H233504-06)

BTEX 8021B	mg/	/kg	Analyze	d By: JH/					
Analyte	Result	Reporting Limit	Analyzed	Method Blank	BS	% Recovery	True Value QC	RPD	Qualifier
Benzene*	<0.050	0.050	07/12/2023	ND	1.93	96.7	2.00	9.15	
Toluene*	<0.050	0.050	07/12/2023	ND	1.87	93.6	2.00	8.92	
Ethylbenzene*	<0.050	0.050	07/12/2023	ND	2.03	102	2.00	8.86	
Total Xylenes*	<0.150	0.150	07/12/2023	ND	6.12	102	6.00	8.76	
Total BTEX	<0.300	0.300	07/12/2023	ND					
Surrogate: 4-Bromofluorobenzene (PID	119 9	% 71.5-13	4						
Chloride, SM4500Cl-B	mg/	/kg	Analyze	d By: AC					
Analyte	Result	Reporting Limit	Analyzed	Method Blank	BS	% Recovery	True Value QC	RPD	Qualifier
Chloride	160	16.0	07/12/2023	ND	432	108	400	3.64	
TPH 8015M	mg/	/kg	Analyze	d By: MS					
Analyte	Result	Reporting Limit	Analyzed	Method Blank	BS	% Recovery	True Value QC	RPD	Qualifier
GRO C6-C10*	<10.0	10.0	07/12/2023	ND	176	87.9	200	0.981	
DRO >C10-C28*	<10.0	10.0	07/12/2023	ND	180	90.1	200	0.460	
EXT DRO >C28-C36	<10.0	10.0	07/12/2023	ND					
Surrogate: 1-Chlorooctane	123 9	% 48.2-13	4						
Surrogate: 1-Chlorooctadecane	140 \$	% 49.1-14	8						

Cardinal Laboratories

*=Accredited Analyte

Celeg D. Keine

Celey D. Keene, Lab Director/Quality Manager



DIAMONDBACK DISPOSAL SERVICE INC. JUSTIN ROBERTS P. O. BOX 2491 HOBBS NM, 88241 Fax To: (575) 392-9376

Received:	07/11/2023	Sampling Date:	07/10/2023
Reported:	07/14/2023	Sampling Type:	Soil
Project Name:	FORNI NO. 004	Sampling Condition:	Cool & Intact
Project Number:	MOC - 466	Sample Received By:	Shalyn Rodriguez
Project Location:	MEWBOURNE - EDDY COUNTY		

Sample ID: W 5 BGS 0-2' (H233504-07)

BTEX 8021B	mg/	kg	Analyze	d By: JH/					
Analyte	Result	Reporting Limit	Analyzed	Method Blank	BS	% Recovery	True Value QC	RPD	Qualifier
Benzene*	<0.050	0.050	07/12/2023	ND	1.93	96.7	2.00	9.15	
Toluene*	<0.050	0.050	07/12/2023	ND	1.87	93.6	2.00	8.92	
Ethylbenzene*	<0.050	0.050	07/12/2023	ND	2.03	102	2.00	8.86	
Total Xylenes*	<0.150	0.150	07/12/2023	ND	6.12	102	6.00	8.76	
Total BTEX	<0.300	0.300	07/12/2023	ND					
Surrogate: 4-Bromofluorobenzene (PID	120 9	% 71.5-13	4						
Chloride, SM4500Cl-B	mg/	kg	Analyze	d By: AC					
Analyte	Result	Reporting Limit	Analyzed	Method Blank	BS	% Recovery	True Value QC	RPD	Qualifier
Chloride	320	16.0	07/12/2023	ND	432	108	400	3.64	
TPH 8015M	mg/	kg	Analyze	d By: MS					
Analyte	Result	Reporting Limit	Analyzed	Method Blank	BS	% Recovery	True Value QC	RPD	Qualifier
GRO C6-C10*	<10.0	10.0	07/12/2023	ND	176	87.9	200	0.981	
DRO >C10-C28*	<10.0	10.0	07/12/2023	ND	180	90.1	200	0.460	
EXT DRO >C28-C36	<10.0	10.0	07/12/2023	ND					
Surrogate: 1-Chlorooctane	111 9	<i>48.2-13</i>	4						
Surrogate: 1-Chlorooctadecane	129 9	% 49.1-14	8						

Cardinal Laboratories

*=Accredited Analyte

Celeg D. Keine

Celey D. Keene, Lab Director/Quality Manager



DIAMONDBACK DISPOSAL SERVICE INC. JUSTIN ROBERTS P. O. BOX 2491 HOBBS NM, 88241 Fax To: (575) 392-9376

Received:	07/11/2023	Sampling Date:	07/10/2023
Reported:	07/14/2023	Sampling Type:	Soil
Project Name:	FORNI NO. 004	Sampling Condition:	Cool & Intact
Project Number:	MOC - 466	Sample Received By:	Shalyn Rodriguez
Project Location:	MEWBOURNE - EDDY COUNTY		

Sample ID: B 16 SURFACE (H233504-08)

BTEX 8021B	mg/	/kg	Analyze	d By: JH/					
Analyte	Result	Reporting Limit	Analyzed	Method Blank	BS	% Recovery	True Value QC	RPD	Qualifier
Benzene*	<0.050	0.050	07/12/2023	ND	1.93	96.7	2.00	9.15	
Toluene*	<0.050	0.050	07/12/2023	ND	1.87	93.6	2.00	8.92	
Ethylbenzene*	<0.050	0.050	07/12/2023	ND	2.03	102	2.00	8.86	
Total Xylenes*	<0.150	0.150	07/12/2023	ND	6.12	102	6.00	8.76	
Total BTEX	<0.300	0.300	07/12/2023	ND					
Surrogate: 4-Bromofluorobenzene (PID	118 9	% 71.5-13	4						
Chloride, SM4500Cl-B	mg,	/kg	Analyze	d By: AC					
Analyte	Result	Reporting Limit	Analyzed	Method Blank	BS	% Recovery	True Value QC	RPD	Qualifier
Chloride	640	16.0	07/12/2023	ND	432	108	400	3.64	
TPH 8015M	mg,	/kg	Analyze	d By: MS					
Analyte	Result	Reporting Limit	Analyzed	Method Blank	BS	% Recovery	True Value QC	RPD	Qualifier
GRO C6-C10*	<10.0	10.0	07/12/2023	ND	176	87.9	200	0.981	
DRO >C10-C28*	<10.0	10.0	07/12/2023	ND	180	90.1	200	0.460	
EXT DRO >C28-C36	<10.0	10.0	07/12/2023	ND					
Surrogate: 1-Chlorooctane	127	% 48.2-13	4						
Surrogate: 1-Chlorooctadecane	148	% 49.1-14	8						

Cardinal Laboratories

*=Accredited Analyte

Celez D. Keine

Celey D. Keene, Lab Director/Quality Manager



DIAMONDBACK DISPOSAL SERVICE INC. JUSTIN ROBERTS P. O. BOX 2491 HOBBS NM, 88241 Fax To: (575) 392-9376

Received:	07/11/2023	Sampling Date:	07/10/2023
Reported:	07/14/2023	Sampling Type:	Soil
Project Name:	FORNI NO. 004	Sampling Condition:	Cool & Intact
Project Number:	MOC - 466	Sample Received By:	Shalyn Rodriguez
Project Location:	MEWBOURNE - EDDY COUNTY		

Sample ID: B 17 @ 1'5" (H233504-09)

BTEX 8021B	mg/	kg	Analyze	d By: JH/					
Analyte	Result	Reporting Limit	Analyzed	Method Blank	BS	% Recovery	True Value QC	RPD	Qualifier
Benzene*	<0.050	0.050	07/12/2023	ND	1.93	96.7	2.00	9.15	
Toluene*	<0.050	0.050	07/12/2023	ND	1.87	93.6	2.00	8.92	
Ethylbenzene*	<0.050	0.050	07/12/2023	ND	2.03	102	2.00	8.86	
Total Xylenes*	<0.150	0.150	07/12/2023	ND	6.12	102	6.00	8.76	
Total BTEX	<0.300	0.300	07/12/2023	ND					
Surrogate: 4-Bromofluorobenzene (PID	120 \$	% 71.5-13	4						
Chloride, SM4500Cl-B	mg/	kg	Analyze	d By: AC					
Analyte	Result	Reporting Limit	Analyzed	Method Blank	BS	% Recovery	True Value QC	RPD	Qualifier
Chloride	144	16.0	07/12/2023	ND	432	108	400	3.64	
TPH 8015M	mg/	kg	Analyze	d By: MS					
Analyte	Result	Reporting Limit	Analyzed	Method Blank	BS	% Recovery	True Value QC	RPD	Qualifier
GRO C6-C10*	<10.0	10.0	07/12/2023	ND	202	101	200	6.68	
DRO >C10-C28*	<10.0	10.0	07/12/2023	ND	193	96.7	200	8.00	
EXT DRO >C28-C36	<10.0	10.0	07/12/2023	ND					
Surrogate: 1-Chlorooctane	124 9	48.2-13	4						
Surrogate: 1-Chlorooctadecane	142 9	% 49.1-14	8						

Cardinal Laboratories

*=Accredited Analyte

Celeg D. Keine

Celey D. Keene, Lab Director/Quality Manager



Notes and Definitions

S-04	The surrogate recovery for this sample is outside of established control limits due to a sample matrix effect.
QR-03	The RPD value for the sample duplicate or MS/MSD was outside of QC acceptance limits due to matrix interference. QC batch accepted based on LCS and/or LCSD recovery and/or RPD values.
QM-07	The spike recovery was outside acceptance limits for the MS and/or MSD. The batch was accepted based on acceptable LCS recovery.
BS-3	Blank spike recovery outside of lab established statistical limits, but still within method limits. Data is not adversely affected.
ND	Analyte NOT DETECTED at or above the reporting limit
RPD	Relative Percent Difference
**	Samples not received at proper temperature of 6°C or below.
***	Insufficient time to reach temperature.
-	Chloride by SM4500CI-B does not require samples be received at or below 6°C
	Samples reported on an as received basis (wet) unless otherwise noted on report

Cardinal Laboratories

*=Accredited Analyte

Celeg D. Keine

Celey D. Keene, Lab Director/Quality Manager

CARDINAL Laboratories

Page 45 of 50

Received by OCD: 8/31/2023 10:15:16 AM

CHAIN-OF-CUSTODY AND ANALYSIS REQUEST

101 East Marland, Hobbs, NM 88240 (575) 393-2326 FAX (575) 393-2476

Company Name	e: Downerd Back Disp							1			BII	LL TO	18 26 6		-			ANA	LYS	IS R	EQUE	ST			
Project Manage	er: Sustin Roberts	-						Ρ.	0. #	ŧ															
Address: 25	525 NW County Rel							C	omp	any	: N	lewbe	ourne								80				
City: Habhs	Staten	Zi	p:	885	240							- Wa	1									1.1			·
)392-9994 Fax #:								ddre																
Project #: N		ner:						Ci	ity:																
	FORN. #4							St	tate:			Zip:		1											
	m: Eddy County							PI	hone	e #:				1											
Sampler Name	: Soce Queralo				1			Fa	ax #:					1			- 			195					
FOR LAB USE ONLY			Т		M	ATR	IX		PR	ESE	RV.	SAM	PLING	1		1				1					
		- CHING		2 m												1									
	그 그 아파는 것이 봐요. 우리	C C	DO	ATE	LER										5	1							1		
Lab I.D.	Sample I.D.	OR	DINI	MON	WA		ш		ASE	OOL					4	K					1				1
		(G)RAB OR COMP	# CONTAINERS	GROUNDWATER	WASTEWATER	-	SLUDGE	OTHER :	ACID/BASE	ICE / COOL	OTHER			è	12	1 4	4						1.0		
H233504		0	#	GR 1	NA.	SOIL	5 J	0	AC	0 1	0	DATE	TIME		1 -		4	-	+ .	+					+-
1 5	BIZei	C	ł	(-	-		1		7/10	10:14	(1	1	-		-	-	-			- /-	-
18 m y 5 y 7 800	B13 @2'.	C	ł	1)		-	1)	-	1	10:16	1	14	1	-	-		-				7	
2	BISOI	C	1.	-		1	-	-		(-	5	10:18	1	1	1	-		-	-					-
4	81402'5"	e	1			1	-	-	-	!		{	10:54			1	-	-		-	-				-
5	W24 BGSO-2'	0	1			1	+	-	1	!		1	12:14	(, '	1			-	-	-				
4	W3B650-21	-12		1			-	+	-	-		5	3:04 3:06		1	1			1	-	-	-			-
6	W 3 BGS 0-21					1	-		1	ł		5	3:08			1	+		-	1	-				1
8	B16 Syrface 3 Det 5"	6	1,	1		1	-	-		1		5	3:18	1	1	1	-			1	2				
	Briero	P	Ť	+		(-		1		-	- 1	3.10		1	Ľ	-				1				+
PLEASE NOTE: Liability a	and Damages. Cardinal's liability and client's exclusive remedy	for any cla	aim ar	rising whe	ether ba	sed in a	contrac	t or to	ort, shal	ll be lim	nited to	o the amount pa	aid by the client fo	r the		-		-	_	-			1		
service. In no event shall (ding those for negligence and any other cause whatsoever sha Cardinal be liable for incidental or consequental damages, incl	uding with	out lin	nitation, b	business	interru	ptions	loss	of use,	or loss	s of pro	ofits incurred by	client, its subsidia	ne applica iries,	ible										
affiliates or successors aris	sing out of or related to the performance of services hereunder By: Date: 7/10/2	by Cardin		eived		ner suc	h clain	n is da	ised up	on any	of the	e above stated r	Verbal Re		□ Ye] No		I Phon						
5		-3	\leq	20	~	i	~			2	. /	~	All Result	s are e	mailed	. Plea	se pro	ovide Er	nail ad	dress:	11	n			
Desel	Legend Time: Ny: Date:		0	hived	d	K	9	V	L		\sim	X	Sasa	en C	2 Y	25.	nje	t l'e	> NN	or,	Sett	F			
Relinguished E			ece	iveu	Dy.							0													
	Time:												E-	- V					/		1				
Delivered By: (0	Circle One) Observed Temp.	-0:	7		Samp			tion	-			ED BY: als)	Turnarou				ndard h			eria (o Intact	nly) San t Ol	nple Co bserve			
Sampler - UPS -	Bus - Other: Corrected Temp.				EN	es E	Ye			G	R	413)	Thermomer Correction	ter ID Factor	#113 7	#14	0,				es				
FORM-000	0 R 3.3 07/10/22		-			NO	N	0	-	V			Conection	actor	0.00		3				10 00	orrecte	u remp		

† Cardinal cannot accept verbal changes. Please email changes to celey.keene@cardinallabsnm.com



July 21, 2023

JUSTIN ROBERTS DIAMONDBACK DISPOSAL SERVICE INC. P. O. BOX 2491

HOBBS, NM 88241

RE: FORNI NO. 004

Enclosed are the results of analyses for samples received by the laboratory on 07/17/23 16:05.

Cardinal Laboratories is accredited through Texas NELAP under certificate number T104704398-22-15. Accreditation applies to drinking water, non-potable water and solid and chemical materials. All accredited analytes are denoted by an asterisk (*). For a complete list of accredited analytes and matrices visit the TCEQ website at www.tceq.texas.gov/field/ga/lab_accred_certif.html.

Cardinal Laboratories is accreditated through the State of Colorado Department of Public Health and Environment for:

Method EPA 552.2	Haloacetic Acids (HAA-5)
Method EPA 524.2	Total Trihalomethanes (TTHM)
Method EPA 524.4	Regulated VOCs (V1, V2, V3)

Accreditation applies to public drinking water matrices.

This report meets NELAP requirements and is made up of a cover page, analytical results, and a copy of the original chain-of-custody. If you have any questions concerning this report, please feel free to contact me.

Sincerely,

Celey D. Keine

Celey D. Keene Lab Director/Quality Manager



DIAMONDBACK DISPOSAL SERVICE INC. JUSTIN ROBERTS P. O. BOX 2491 HOBBS NM, 88241 Fax To: (575) 392-9376

Received:	07/17/2023	Sampling Date:	07/17/2023
Reported:	07/21/2023	Sampling Type:	Soil
Project Name:	FORNI NO. 004	Sampling Condition:	Cool & Intact
Project Number:	MOC - 466	Sample Received By:	Tamara Oldaker
Project Location:	MEWBOURNE - EDDY COUNTY		

Sample ID: B 16 @ 6" (H233694-01)

BTEX 8021B	mg/	/kg	Analyze	d By: MS					
Analyte	Result	Reporting Limit	Analyzed	Method Blank	BS	% Recovery	True Value QC	RPD	Qualifie
Benzene*	<0.050	0.050	07/20/2023	ND	1.86	92.8	2.00	3.10	
Toluene*	<0.050	0.050	07/20/2023	ND	1.94	97.0	2.00	5.46	
Ethylbenzene*	<0.050	0.050	07/20/2023	ND	1.93	96.6	2.00	7.71	
Total Xylenes*	<0.150	0.150	07/20/2023	ND	5.76	96.0	6.00	9.85	
Total BTEX	<0.300	0.300	07/20/2023	ND					
Surrogate: 4-Bromofluorobenzene (PID	111 9	% 71.5-13	4						
Chloride, SM4500Cl-B	mg/	/kg	Analyze	d By: AC					
Analyte	Result	Reporting Limit	Analyzed	Method Blank	BS	% Recovery	True Value QC	RPD	Qualifie
Chloride	64.0	16.0	07/18/2023	ND	448	112	400	3.64	
TPH 8015M	mg/	/kg	Analyze	d By: MS					
Analyte	Result	Reporting Limit	Analyzed	Method Blank	BS	% Recovery	True Value QC	RPD	Qualifie
GRO C6-C10*	<10.0	10.0	07/19/2023	ND	175	87.6	200	17.6	
DRO >C10-C28*	<10.0	10.0	07/19/2023	ND	172	85.8	200	10.1	
EXT DRO >C28-C36	<10.0	10.0	07/19/2023	ND					
Surrogate: 1-Chlorooctane	114 9	% 48.2-13	4						
Surrogate: 1-Chlorooctadecane	120 9	% 49.1-14	0						

Cardinal Laboratories

*=Accredited Analyte

Celeg D. Keine

Celey D. Keene, Lab Director/Quality Manager



Notes and Definitions

S-04	The surrogate recovery for this sample is outside of established control limits due to a sample matrix effect.
BS-3	Blank spike recovery outside of lab established statistical limits, but still within method limits. Data is not adversely affected.
ND	Analyte NOT DETECTED at or above the reporting limit
RPD	Relative Percent Difference
**	Samples not received at proper temperature of 6°C or below.
***	Insufficient time to reach temperature.
-	Chloride by SM4500Cl-B does not require samples be received at or below 6°C
	Samples reported on an as received basis (wet) unless otherwise noted on report

Cardinal Laboratories

*=Accredited Analyte

Celez D. Keine

Celey D. Keene, Lab Director/Quality Manager



CHAIN-OF-CUSTODY AND ANALYSIS REQUEST

	(575) 393-2	rland, Hobbs, NM 2326 FAX (575) 39	8824 3-247	0 6																					L	
Company Name: Dia	amondBack Disposals								Τ		BI	LL TO					ANAL	YSIS	REO	IEST						
Project Manager: Ju	stin Roberts								P.0	. #:																_
Address: 2525 NW C	County RD								Cor	npa	ny: M	ewbourne														
City: Hobbs	State:	NM ZIP: 88240							-			Walker														
Phone #: (575)-392-9	9996								Add	res	s:															
Project #:	MOC-466								City	:				_												
Project Name:	Forni no 004								Stat			Zip:		_												
Project Location:	NM							-	Pho	ne #	¥:			_												
Sampler Name:	Jason Owsley								Fax	#:				_												
FOR LAB USE ONLY	~			T		MA	TRIX		I IP	RES	ERV.	SAMP	LING	_												
Lab I.D.			đ.				Τ																			
H233694	Sample I.I	D.	(G)RAB OR (C)OMP	# CONTAINERS	GROUNDWATER	WASTEWATER SOIL	OIL	SLUDGE	OTHER :		ICE / COOL OTHER :	DATE	ТІМЕ	C		EXT TPH	BTEX									
/	B16 @ 6"		с	1		X	Ĭ				x	7/17/23	1:20 PM			x	X		+		+-	+	<u> </u>		<u> </u>	┝
									\square				,				a		-	-	+	+		+	<u>. </u>	╀
																			-		+	+	<u> </u>	+	<u> </u>	⊢
			_																		+	+	<u> </u>	+	<u> </u>	┢
			+							_											1			-		t
			+	-			+		\square	+	-												14 19 - 19 - 19 - 19 - 19 - 19 - 19 - 19 -			F
			+	-		_	+		\square	+	+		_													Γ
Z			+				+		\vdash	+	+		_	_	+											
Y			+			-	+		\vdash	+	+				+				-		-					
EASE NOTE: Liability and Damages.	Cardinal's liability and client's exclusive remedy Cardinal be liable for incidental or consequ	for any claim arising whether based	in contract	or tort, sh	hall be lim	nited to the a	amount	paid by t	the client f	or the	analyses	All claims includi	ing those for negliger	nce and any ot	her caus	se whatsoe	ver shall be dee	med waived	lupless ma	de in writin	and resei	l Card	inel within Of			
ates or successors arising out of	Cardinal be liable for incidental or consequ or related to the performance of services h	ental damages, including without hereunder by Cardinal, regardless	of whethe	i, busine er such c	ss interr laim is t	uptions, lo based upor	ss of us n any of	se, or lo	oss of pro	fits inc d reas	curred by ions or ot	client, its subsidiari herwise.	ies,								and recen	ved by Cardi	inai within 30) days aftei	completion of	fthe
elinquished By:	2	Date: 1-17.23 Time: 1/205	0	eiveo	h	la	4	1	Ma		1	4	Verbal Re All Result yesenial@	s are ema	l Yes iled. backr	Please	No provide E / Justin /	mail add Connor	iress: J	Phone # asonO(⊉diamo	ndbackr	nm.com/	1		
Plinquished By:		Date: Time:	Rec	eived	By:					B	2		REMARKS	3:							-					
Vivered By: (Circle On Impler - UPS - Bus -		Dbserved Temp. °C Corrected Temp. °C	1.6	٤	Co	mple C ol Int Yes	act	tion		1		KED BY: tials)	Turnaround Tin Rush	Cool Ir	ntact	Observe	Bacteria (only) \$ d Temp. °C		dition					14		
і́са ралівоз FORM-006 R 3.2 ¥						No 🗌	No			2	7¢	>_	Thermometer Correction F	er ID _#113 Factor -0.5	#/	40 T9.1	2/17/23	3			-	orrected Ten	np. °C			
FORM-006 R 3.2		nnot accept verbal	chang	es. P	leas	e emai	il ch	ange	es to	cele	v kee	ne@cardina	allabenm co	m												

4 Page 4 of

District I 1625 N. French Dr., Hobbs, NM 88240 Phone:(575) 393-6161 Fax:(575) 393-0720 District II

811 S. First St., Artesia, NM 88210 Phone:(575) 748-1283 Fax:(575) 748-9720

District III 1000 Rio Brazos Rd., Aztec, NM 87410 Phone:(505) 334-6178 Fax:(505) 334-6170

District IV 1220 S. St Francis Dr., Santa Fe, NM 87505 Phone: (505) 476-3470 Fax: (505) 476-3462

State of New Mexico Energy, Minerals and Natural Resources Oil Conservation Division 1220 S. St Francis Dr. Santa Fe, NM 87505

CONDITIONS

Operator:	OGRID:
MEWBOURNE OIL CO	14744
P.O. Box 5270	Action Number:
Hobbs, NM 88241	260699
	Action Type:
	[C-141] Release Corrective Action (C-141)
CONDITIONS	

Created By	Condition	Condition Date
rhamlet	We have received your Remediation Closure Report for Incident #NAPP2318438389 FORNI #4, thank you. This Remediation Closure Report is approved. Areas reasonably needed for production or subsequent drilling operations will need to be reclaimed and revegetated as soon as they are no longer reasonably needed. A report for reclamation and revegetation including pictures of the contoured backfilled excavation surface and a thorough discussion on reseeding mixture, vegetation ratio, timelines, etc, will need to be submitted and approved prior to this incident receiving the final status of "Restoration Complete".	1/24/2024

.

CONDITIONS

Action 260699