District I
1625 N. French Dr., Hobbs, NM 88240
District II
811 S. First St., Artesia, NM 88210
District III
1000 Rio Brazos Road, Aztec, NM 87410
District IV
1220 S. St. Francis Dr., Santa Fe, NM 87505

State of New Mexico Energy Minerals and Natural Resources Department

Oil Conservation Division 1220 South St. Francis Dr. Santa Fe, NM 87505 Form C-141 Revised August 24, 2018 Submit to appropriate OCD District office

Incident ID	NAPP2319533826
District RP	
Facility ID	
Application ID	

Volume/Weight Recovered (provide units)

Release Notification

Responsible Party

Responsible Party: Enterprise Field Services, LLC				OGRID: 2	41602
Contact Nam	ne: Thomas	Long		Contact T	elephone: 505-599-2286
Contact ema	il: tjlong@e j	prod.com		Incident #	(assigned by OCD) nAPP2319533826
Contact mail 87401	ing address:	614 Reilly Ave,	Farmington, NM	· '	
			Location of	of Release S	ource
Latitude 36.6	60446		Longitude <u>-1</u>	08.15716	(NAD 83 in decimal degrees to 5 decimal places)
Site Name G	allegos Ca	nyon Unit # 89E	DK	Site Type	Natural Gas Gathering Pipeline
Date Release Discovered: 07/12/2023		Serial Number (if applicable): N/A			
Unit Letter	Section	Township	Range	Cour	nty
F	6	27N	12W	San Juan	
Surface Owner	_		ibal Private (Note that apply and attach co	Volume of 1	
Crude Oil Volume Released (bbls)			Volume Recovered (bbls)		
Produced Water Volume Released (bbls)			Volume Recovered (bbls)		
		produced water >			☐ Yes ☐ No
☐ Condensate Volume Released (bbls): Estimated 5		ed 5-10 BBLs	Volume Recovered (bbls): None		
Natural Gas Volume Released (Mcf): 1.0 MCF				Volume Recovered (Mcf): None	

Cause of Release On July 12, 2023, Enterprise had a release of natural gas and natural gas liquids from the Gallegos Canyon Unit #89E DK pipeline. The pipeline was isolated, depressurized, locked and tagged out. No fire nor injuries occurred. No liquids were observed on the ground surface. The release was located in a small ephemeral wash (blue line on a TOPO). Repairs and remediation were completed on August 8, 2023. The final excavation dimensions measured approximately 24 feet long by 15 feet wide by 6 feet deep. A total of 192 cubic yards of hydrocarbon impacted soil was excavated and transported to a New Mexico Oil Conservation Division (NMOCD) approved land farm. A third party closure report is included with this "Final" C-141.

Volume/Weight Released (provide units):

Other (describe)

Page 2 of 58

	1 180 2 0 1
Incident ID	NAPP2319533826
District RP	
Facility ID	
Application ID	

Closure

The responsible party must attach information demonstrating they have complied with all applicable closure requirements and any conditions or directives of the OCD. This demonstration should be in the form of a comprehensive report (electronic submittals in .pdf format are preferred) including a scaled site map, sampling diagrams, relevant field notes, photographs of any excavation prior to backfilling, laboratory data including chain of custody documents of final sampling, and a narrative of the remedial activities. Refer to 19.15.29.12 NMAC.

Closure Report Attachment Checklist: Each of the following items must be included in the closure report.

A scaled site and sampling diagram as desc	cribed in 19.15.29.11 NMAC					
□ Photographs of the remediated site prior to backfill or photos of the liner integrity if applicable (Note: appropriate OCD District office must be notified 2 days prior to liner inspection)						
☐ Laboratory analyses of final sampling (Note: appropriate ODC District office must be notified 2 days prior to final sampling)						
Description of remediation activities						
and regulations all operators are required to report may endanger public health or the environment. should their operations have failed to adequately human health or the environment. In addition, Compared to the environment of the environmen	ort and/or file certain release notificate. The acceptance of a C-141 report by investigate and remediate contamina OCD acceptance of a C-141 report do I laws and/or regulations. The response area to the conditions that exist	nsible party acknowledges they must substantially ed prior to the release or their final land use in				
Printed Name: Thomas Long	Title: Senior Envir	onmental Scientist				
Signature:	Date	10-16-2023				
email: tjlong@eprod.com	Telephone <u>: (505) 59</u>	9-2286				
OCD Only						
Received by: Shelly Wells	Date: <u>1</u> (0/16/2023				
	oundwater, surface water, human heal	their operations have failed to adequately investigate and th, or the environment nor does not relieve the responsible				
Closure Approved by:	lez Date:	02/02/2024				
Printed Name: Nelson Velez	Title:	Environmental Specialist - Adv				



CLOSURE REPORT

Property:

Gallegos Canyon Unit #89 E DK (07/12/23)

Unit Letter F, S6 T27N R12W San Juan County, New Mexico

New Mexico EMNRD OCD Incident ID No. NAPP2319533826

October 10, 2023

Ensolum Project No. 05A1226255

Prepared for:

Enterprise Field Services, LLC

614 Reilly Avenue Farmington, NM 87401 Attn: Mr. Thomas Long

Prepared by:

Ranee Deechilly Project Manager Kyle Summers Senior Managing Geologist

TABLE OF CONTENTS

1.0	1.1	i S				
2.0	CLOS	URE CRITERIA1				
3.0	SOIL	REMEDIATION ACTIVITIES				
4.0	SOIL	SAMPLING PROGRAM3				
5.0	SOIL	LABORATORY ANALYTICAL METHODS				
6.0	SOIL	DATA EVALUATION4				
7.0	RECL	AMATION4				
8.0	FINDI	NGS AND RECOMMENDATION4				
9.0	9.1 S 9.2 L	DARDS OF CARE, LIMITATIONS, AND RELIANCE 5 Standard of Care 5 Limitations 5 Reliance 5				
		LIST OF APPENDICES				
Appei	ndix A	 Figures Figure 1: Topographic Map Figure 2: Site Vicinity Map Figure 3: Site Map with Soil Analytical Results 				
Appei	ndix B	 Siting Figures and Documentation Figure A: 1.0 Mile Radius Water Well/POD Location Map Figure B: Cathodic Protection Well Recorded Depth to Water Figure C: 300 Foot Radius Watercourse and Drainage Identification Figure D: 300 Foot Radius Occupied Structure Identification Figure E: Water Well and Natural Spring Location Figure F: Wetlands Figure G: Mines, Mills, and Quarries Figure H: 100-Year Flood Plain Map 				
Appei	ndix C	- Executed C-138 Solid Waste Acceptance Form				
Appendix D –		- Photographic Documentation				
Appei	ndix E	- Regulatory Correspondence				
Appendix F - Table 1 - Soil A		 Table 1 - Soil Analytical Summary 				
Appendix G -		Laboratory Data Sheets & Chain of Custody Documentation				



1.0 INTRODUCTION

1.1 Site Description & Background

Operator:	Enterprise Field Services, LLC / Enterprise Products Operating LLC (Enterprise)
Site Name: Gallegos Canyon Unit #89 E DK (07/12/23) (Site)	
NM EMNRD OCD Incident ID No.	NAPP2319533826
Location:	36.60446° North, 108.15716° West Unit Letter F, Section 6, Township 27 North, Range 12 West San Juan County, New Mexico
Property:	Navajo Nation
Regulatory:	Navajo Nation Environmental Protection Agency (NNEPA) and New Mexico (NM) Energy, Minerals and Natural Resources Department (EMNRD) Oil Conservation Division (OCD)

On July 12, 2023, a third party notified Enterprise of a possible release of natural gas on the Gallegos Canyon Unit #89 E DK pipeline. Enterprise personnel verified a leak and subsequently isolated and locked the pipeline out of service. On July 24, 2023, Enterprise initiated activities to repair the pipeline and remediate potential petroleum hydrocarbon impact.

A Topographic Map depicting the location of the Site is included as Figure 1, and a Site Vicinity Map is included as Figure 2 in Appendix A.

1.2 Project Objective

The primary objective of the closure activities was to reduce constituent of concern (COC) concentrations in the on-site soils to below the applicable NM EMNRD OCD closure criteria.

2.0 CLOSURE CRITERIA

The Site is subject to regulatory oversight by the NNEPA and the NM EMNRD OCD. Ensolum, LLC (Ensolum) referenced 19.15.29 New Mexico Administrative Code (NMAC), which establishes investigation and abatement action requirements for oil and gas release sites that are subject to reporting and/or corrective action, during the evaluation and remediation of the Site. The appropriate closure criteria for sites are determined using the siting requirements outlined in Paragraph (4) of Subsection C of 19.15.29.12 NMAC. Ensolum utilized the general site characteristics and information available from NM state agency databases and federal agency geospatial databases to determine the appropriate closure criteria for the Site. Supporting figures and documentation associated with the following Siting bullets are provided in **Appendix B**.

- The NM Office of the State Engineer (OSE) tracks the usage and assignment of water rights and water well installations and records this information in the Water Rights Reporting System (WRRS) database. Water wells and other points of diversion (PODs) are each assigned POD numbers in the database (which is searchable and includes an interactive map). No PODs were identified in the same Public Land Survey System (PLSS) section as the Site or in the adjacent PLSS sections (Figure A, Appendix B).
- Two cathodic protection wells (CPWs) were identified in the NM EMNRD OCD imaging database in the adjacent PLSS sections. These CPWs are depicted on Figure B (Appendix B). Documentation for the cathodic protection well located near the Navajo D #1 well location



indicates a depth to water of 180 feet bgs. This cathodic protection well is located approximately 0.88 miles northwest of the Site and is approximately 98 feet higher in elevation than the Site. Documentation for the cathodic protection well located near the Gallegos Canyon Unit 137E well location indicates a depth to water between 170 feet and 180 feet bgs. This cathodic protection well is located approximately 1.26 miles northwest of the Site and is approximately 105 feet higher in elevation than the Site.

- The Site is located within 300 feet of a NM EMNRD OCD-defined continuously flowing watercourse or significant watercourse (**Figure C**, **Appendix B**).
- The Site is not located within 200 feet of a lakebed, sinkhole, or playa lake.
- The Site is not located within 300 feet of a permanent residence, school, hospital, institution, or church (Figure D, Appendix B).
- No springs, or private domestic freshwater wells used by less than five households for domestic or stock watering purposes were identified within 500 feet of the Site (Figure E, Appendix B).
- No freshwater wells or springs were identified within 1,000 feet of the Site (Figure E, Appendix B).
- The Site is not located within incorporated municipal boundaries or within a defined municipal fresh water well field covered under a municipal ordinance adopted pursuant to New Mexico Statutes Annotated (NMSA) 1978, Section 3-27-3.
- Based on information identified in the U.S. Fish & Wildlife Service National Wetlands Inventory Wetlands Mapper, the Site is not within 300 feet of a wetland (**Figure F**, **Appendix B**).
- Based on information identified in the NM Mining and Minerals Division's Geographic Information System (GIS) Maps and Mine Data database, the Site is not within an area overlying a subsurface mine (**Figure G**, **Appendix B**).
- The Site is not located within an unstable area per Paragraph (6) of Subsection U of 19.15.2.7 NMAC.
- Based on information provided by the Federal Emergency Management Agency (FEMA)
 National Flood Hazard Layer (NFHL) geospatial database, the Site is not within a 100-year
 floodplain (Figure H, Appendix B).

Based on available information Enterprise estimates the depth to water at the Site to be less than 50 feet bgs, resulting in a Tier I ranking. Applicable closure criteria for soils remaining in place at the Site include:

Tier I Closure Criteria for Soils Impacted by a Release					
Constituent ¹	Method	Limit			
Chloride	EPA 300.0 or SM4500 CI B	600 mg/kg			
TPH (GRO+DRO+MRO) ²	EPA SW-846 Method 8015	100 mg/kg			
BTEX ³	EPA SW-846 Method 8021 or 8260	50 mg/kg			
Benzene	EPA SW-846 Method 8021 or 8260	10 mg/kg			

¹ – Constituent concentrations are in milligrams per kilogram (mg/kg).

³ – Benzene, Toluene, Ethylbenzene, and Total Xylenes (BTEX).



² – Total Petroleum Hydrocarbons (TPH). Gasoline Range Organics (GRO). Diesel Range Organics (DRO). Motor Oil/Lube Oil Range Organics (MRO).

Page 3

3.0 SOIL REMEDIATION ACTIVITIES

On July 24, 2023, Enterprise initiated activities to repair the pipeline and remediate petroleum hydrocarbon impact resulting from the release. During the remediation and corrective action activities, West States Energy Contractors Inc, provided heavy equipment and labor support, while Ensolum provided environmental consulting support.

The final excavation measured approximately 24 feet long and 15 feet wide at the maximum extents. The maximum depth of the excavation measured approximately 6 feet bgs. The lithology encountered during the completion of remediation activities consisted primarily of silty sand underlain by weathered sandstone.

Approximately 192 cubic yards (yd³) of petroleum hydrocarbon-affected soils were transported to the Envirotech, Inc., (Envirotech) landfarm in San Juan County, NM for disposal/remediation. The executed C-138 solid waste acceptance form is provided in **Appendix C**. The excavation was backfilled with imported fill and then contoured to the surrounding topography.

Figure 3 is a map that identifies approximate soil sample locations and depicts the approximate dimensions of the excavation with respect to the pipeline (**Appendix A**). Photographic documentation of the field activities is included in **Appendix D**.

4.0 SOIL SAMPLING PROGRAM

Ensolum field screened the soil samples from the excavation utilizing a calibrated Dexsil PetroFLAG® hydrocarbon analyzer system and a photoionization detector (PID) fitted with a 10.6 eV lamp to guide excavation extents.

Ensolum's soil sampling program included the collection of six composite soil samples (S-1 through S-6) from the excavation for laboratory analysis. The composite samples were comprised of five aliquots each and represent an estimated 200 square foot (ft²) sample area or less per guidelines outlined in Section D of 19.15.29.12 NMAC. Hand tools were utilized to obtain fresh aliquots from each area of the excavation. Regulatory correspondence is provided in **Appendix E**.

Sampling Event

On August 8, 2023, sampling was performed at the Site. The NNEPA and NM EMNRD OCD were notified of the sampling event although no representatives were present during sampling activities. Composite soil sample S-1 (6') and S-2 (6') were collected from the floor of the excavation. Composite soil samples S-3 (0' to 6'), S-4 (0' to 6'), S-5 (0' to 6'), and S-6 (0'-6') were collected from the walls of the excavation.

All soil samples were collected and placed in laboratory-prepared glassware. The containers were labeled and sealed using the laboratory-supplied labels and custody seals and were stored on ice in a cooler. The samples were relinquished to the courier for Hall Environmental Analysis Laboratory of Albuquerque, NM, under proper chain-of-custody procedures.

5.0 SOIL LABORATORY ANALYTICAL METHODS

The composite soil samples were analyzed for BTEX using Environmental Protection Agency (EPA) SW-846 Method 8021; TPH GRO/DRO/MRO using EPA SW-846 Method 8015; and chlorides using EPA Method 300.0.



Page 4

The laboratory analytical results are summarized in **Table 1** (**Appendix F**). The laboratory data sheets and executed chain-of-custody forms are provided in **Appendix G**.

6.0 SOIL DATA EVALUATION

Ensolum compared the benzene, BTEX, TPH, and chloride laboratory analytical results or laboratory practical quantitation limits (PQLs) / reporting limits (RLs) associated with the composite soil samples (S-1 through S-6) to the applicable NM EMNRD OCD closure criteria. The laboratory analytical results are summarized in **Table 1** (**Appendix F**).

- The laboratory analytical results for all composite soil samples indicate benzene is not present at concentrations greater than the laboratory PQLs/RLs, which are less than the NM EMNRD OCD closure criteria of 10 mg/kg.
- The laboratory analytical results for composite soil samples S-1, S-3, S-4, and S-5 indicate total BTEX concentrations of 0.13 mg/kg, 0.076 mg/kg, 0.22 mg/kg, and 0.076 mg/kg, respectively, which are less than the NM EMNRD OCD closure criteria of 50 mg/kg. The laboratory analytical results for all other composite soil samples indicate total BTEX is not present at concentrations greater than the laboratory PQLs/RLs, which are less than the NM EMNRD OCD closure criteria of 50 mg/kg.
- The laboratory analytical results for composite soil samples S-1 through S-6 indicate combined TPH GRO/DRO/MRO concentrations ranging from 11 mg/kg (S-2) to 19 mg/kg (S-4), which is less than the New Mexico EMNRD OCD closure criteria of 100 mg/kg.
- The laboratory analytical results for all composite soil samples indicate chloride is not present at concentrations greater than the laboratory PQLs/RLs, which are less than the New Mexico EMNRD OCD closure criteria of 600 mg/kg.

7.0 RECLAMATION

The excavation was backfilled with imported fill and then contoured to the surrounding topography.

8.0 FINDINGS AND RECOMMENDATION

- Six composite soil samples were collected from the Site. Based on laboratory analytical results, no benzene, total BTEX, chloride, or TPH GRO/DRO/MRO exceedances were identified in the soils remaining at the Site.
- Approximately 192 yd³ of petroleum hydrocarbon-affected soils were transported to the Envirotech landfarm for disposal/remediation. The excavation was backfilled with imported fill and then contoured to the surrounding topography.

Based on field observations and laboratory analytical results, no additional investigation or corrective action appears warranted at this time.



Page 5

9.0 STANDARDS OF CARE, LIMITATIONS, AND RELIANCE

9.1 Standard of Care

Ensolum's services were performed in accordance with standards customarily provided by a firm rendering the same or similar services in the area during the same time period. Ensolum makes no warranties, express or implied, as to the services performed hereunder. Additionally, Ensolum does not warrant the work of third parties supplying information used in the report (e.g., laboratories, regulatory agencies, or other third parties).

9.2 Limitations

Findings, conclusions, and recommendations resulting from these services are based upon information derived from the on-Site activities and other services performed under this scope of work, and it should be noted that this information is subject to change over time. Certain indicators of the presence of hazardous substances, petroleum products, or other constituents may have been latent, inaccessible, unobservable, or not present during these services, and Ensolum cannot represent that the Site contains no hazardous substances, toxic materials, petroleum products, or other latent conditions beyond those identified during the investigation. Environmental conditions at other areas or portions of the Site may vary from those encountered at actual sample locations. Ensolum's findings and recommendation are based solely upon data available to Ensolum at the time of these services.

9.3 Reliance

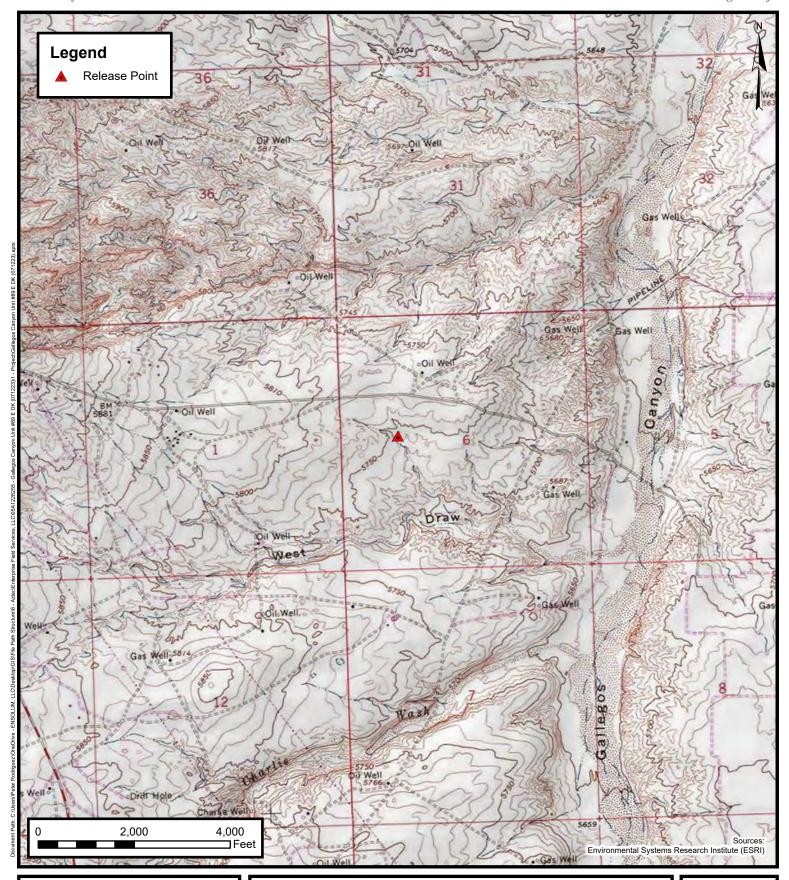
This report has been prepared for the exclusive use of Enterprise, and any authorization for use or reliance by any other party (except a governmental entity having jurisdiction over the Site) is prohibited without the express written authorization of Enterprise and Ensolum. Any unauthorized distribution or reuse is at the client's sole risk. Notwithstanding the foregoing, reliance by authorized parties will be subject to the terms, conditions, and limitations stated in the Closure Report and Ensolum's Master Services Agreement. The limitation of liability defined in the agreement is the aggregate limit of Ensolum's liability to the client.





APPENDIX A

Figures





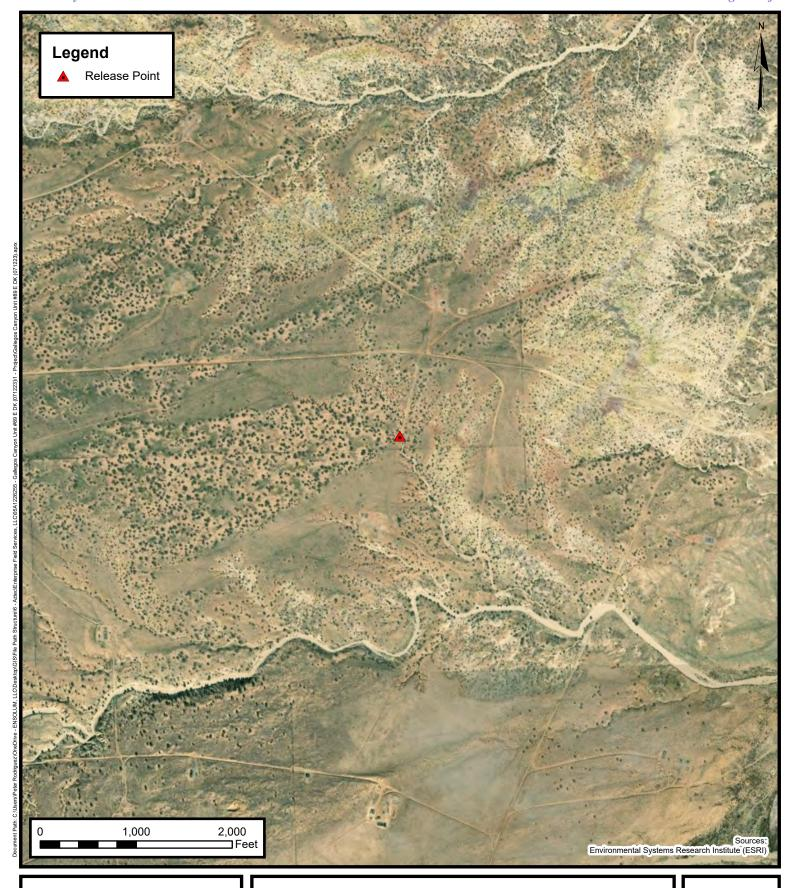
Topographic Map

Enterprise Field Services, LLC Gallegos Canyon Unit #89 E DK (07/12/23) Project Number: 05A1226255

Unit Letter F, S6 T27N R12W, San Juan County, New Mexico 36.60446, -108.15716

FIGURE

1





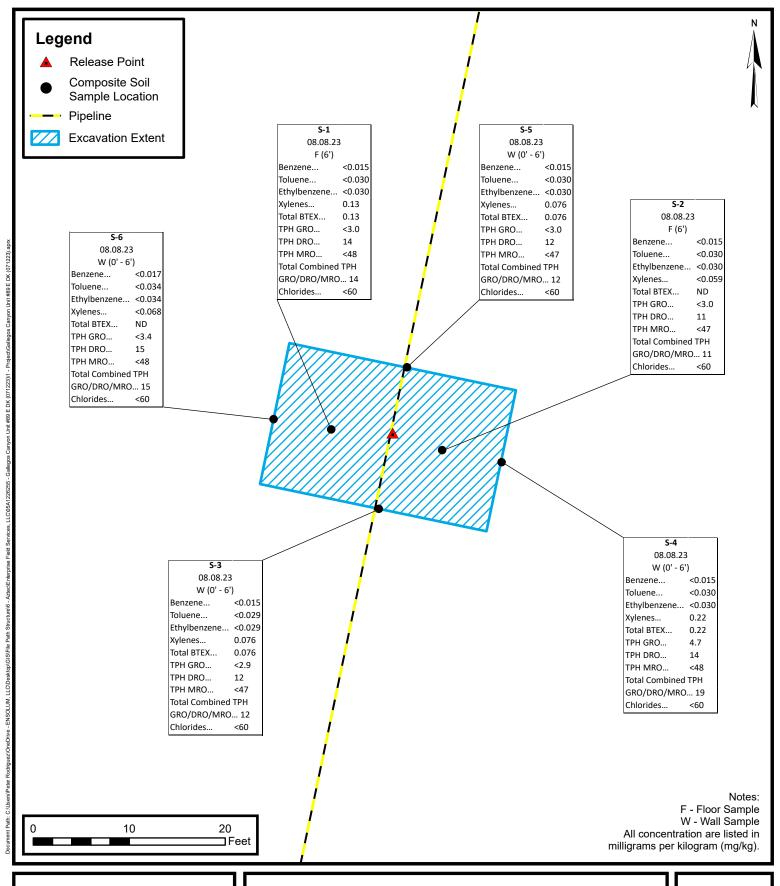
Site Vicinity Map

Enterprise Field Services, LLC Gallegos Canyon Unit #89 E DK (07/12/23) Project Number: 05A1226255

Unit Letter F, S6 T27N R12W, San Juan County, New Mexico 36.60446, -108.15716

FIGURE

2





Site Map with Soil Analytical Results

Enterprise Field Services, LLC Gallegos Canyon Unit #89 E DK (07/12/23) Project Number: 05A1226255

Unit Letter F, S6 T27N R12W, San Juan County, New Mexico 36.60446, -108.15716

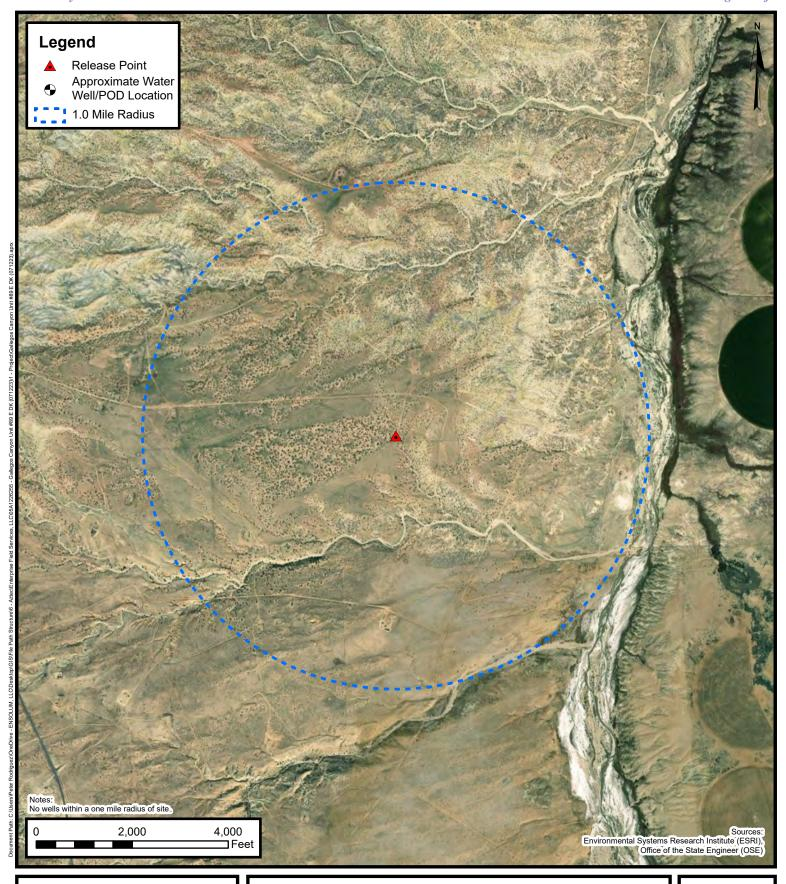
| | | | | | | | |

FIGURE



APPENDIX B

Siting Figures and Documentation





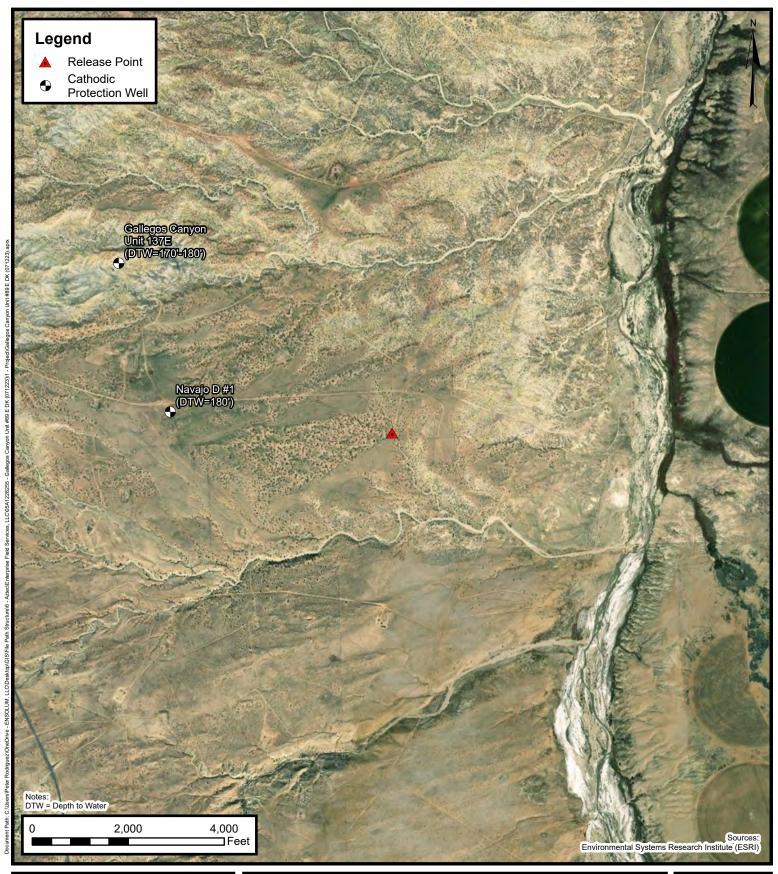
1.0 Mile Radius Water Well/POD Location Map

Enterprise Field Services, LLC Gallegos Canyon Unit #89 E DK (07/12/23) Project Number: 05A1226255

Unit Letter F, S6 T27N R12W, San Juan County, New Mexico 36.60446, -108.15716

FIGURE

A





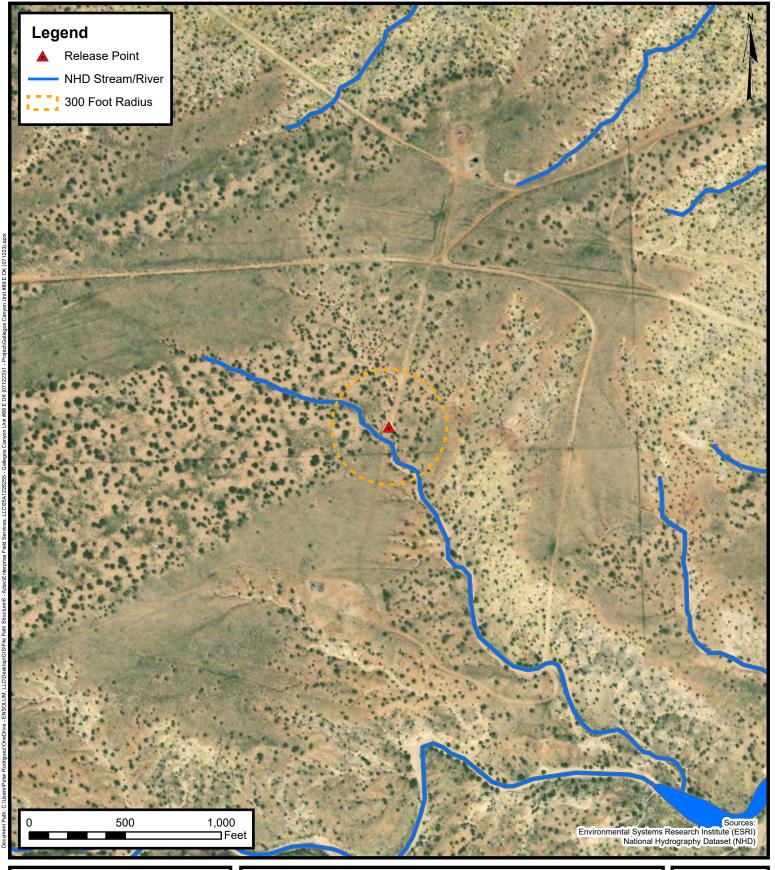
Cathodic Protection Well Recorded Depth to Water Enterprise Field Services, LLC

Enterprise Field Services, LLC Gallegos Canyon Unit #89 E DK (07/12/23) Project Number: 05A1226255

Unit Letter F, S6 T27N R12W, San Juan County, New Mexico 36.60446, -108.15716

FIGURE

B





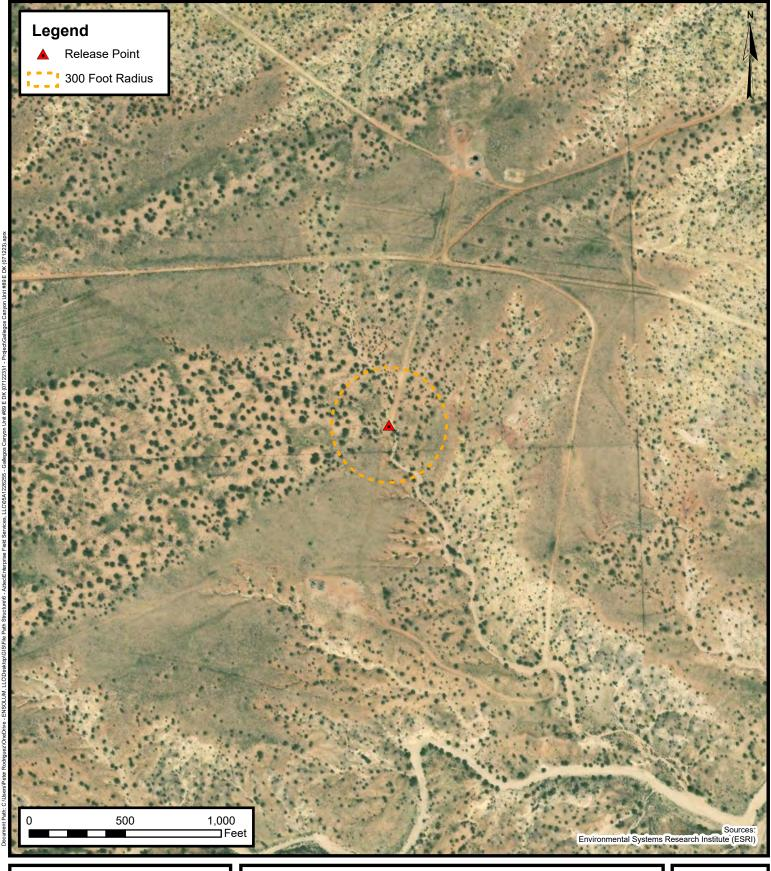
300 Foot Radius Watercourse and Drainage Identification

Enterprise Field Services, LLC Gallegos Canyon Unit #89 E DK (07/12/23) Project Number: 05A1226255

Unit Letter F, S6 T27N R12W, San Juan County, New Mexico 36.60446, -108.15716

FIGURE

C





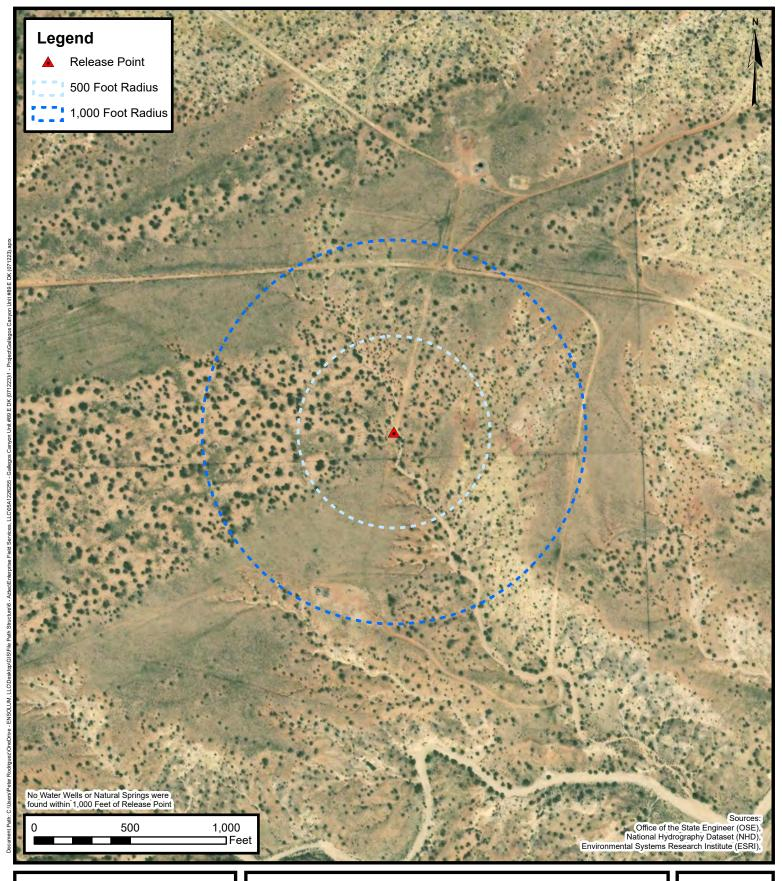
300 Foot Radius Occupied Structure Identification

Enterprise Field Services, LLC Gallegos Canyon Unit #89 E DK (07/12/23) Project Number: 05A1226255

Unit Letter F, S6 T27N R12W, San Juan County, New Mexico 36.60446, -108.15716

FIGURE

D





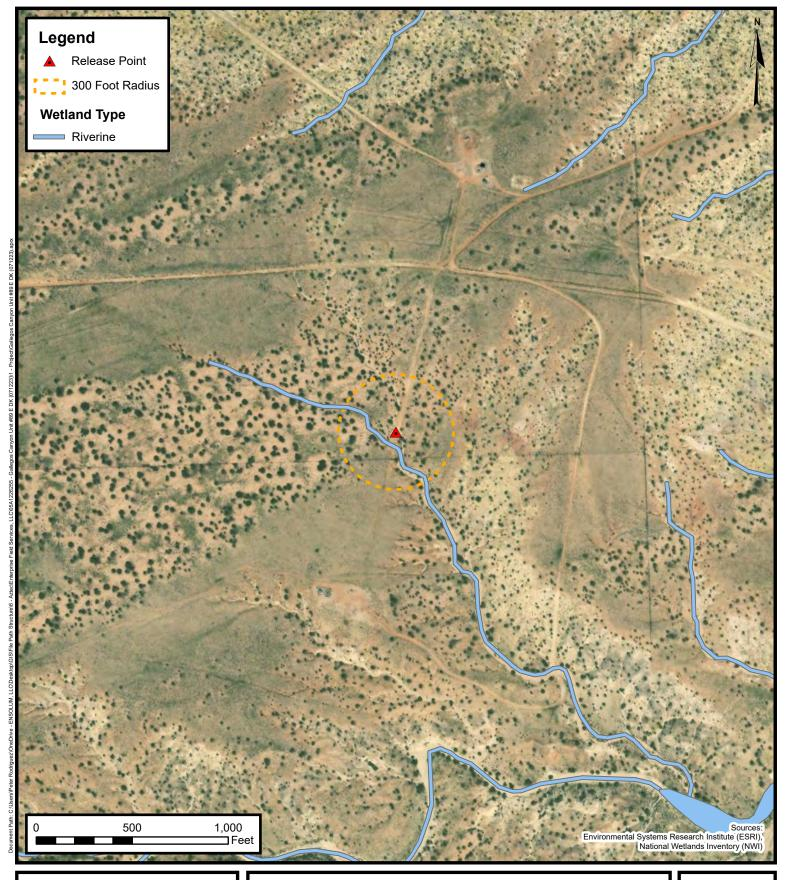
Water Well and Natural Spring Location

Enterprise Field Services, LLC Gallegos Canyon Unit #89 E DK (07/12/23) Project Number: 05A1226255

Unit Letter F, S6 T27N R12W, San Juan County, New Mexico 36.60446, -108.15716

FIGURE

E





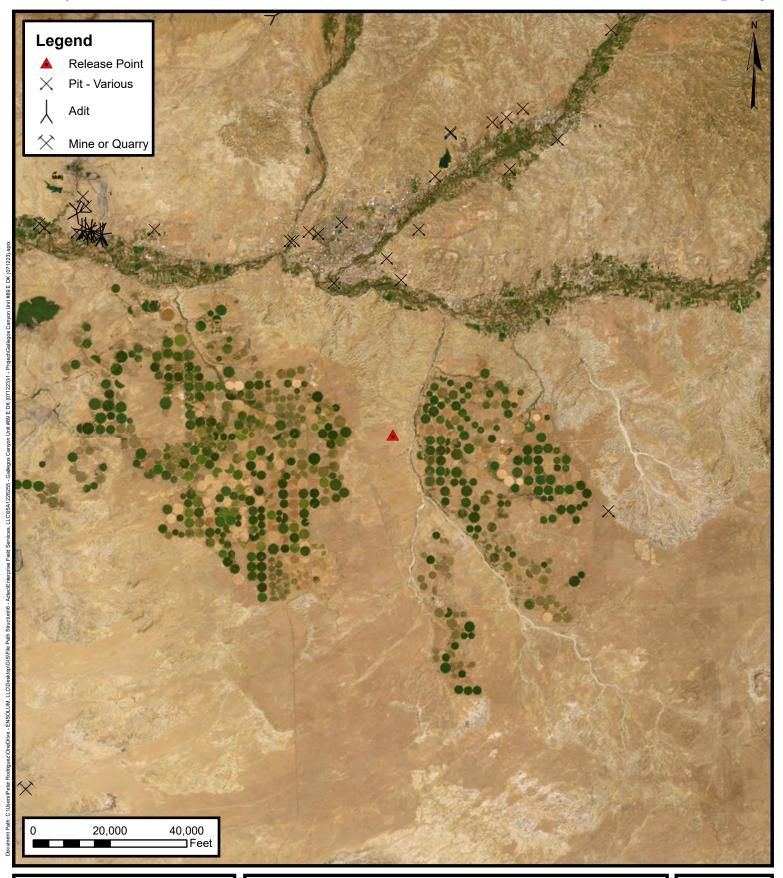
Wetlands

Enterprise Field Services, LLC Gallegos Canyon Unit #89 E DK (07/12/23) Project Number: 05A1226255

Unit Letter F, S6 T27N R12W, San Juan County, New Mexico 36.60446, -108.15716

FIGURE **F**

Released to Imaging: 2/2/2024 1:11:07 PM

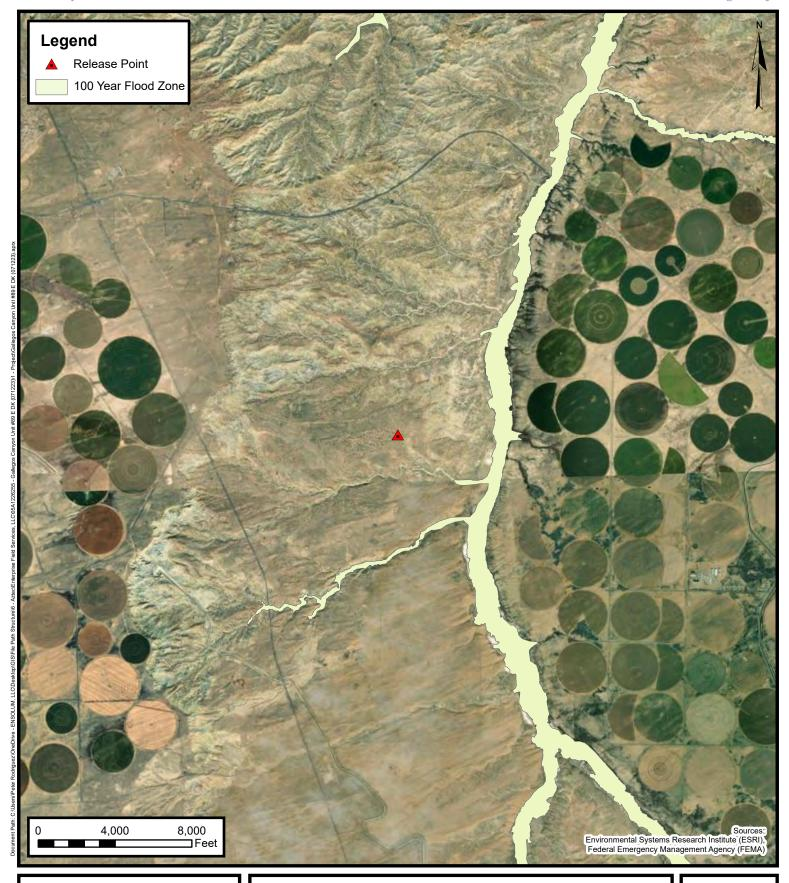




Enterprise Field Services, LLC Gallegos Canyon Unit #89 E DK (07/12/23) Project Number: 05A1226255

Unit Letter F, S6 T27N R12W, San Juan County, New Mexico 36.60446, -108.15716

FIGURE





100-Year Flood Plain Map

Enterprise Field Services, LLC Gallegos Canyon Unit #89 E DK (07/12/23) Project Number: 05A1226255

Unit Letter F, S6 T27N R12W, San Juan County, New Mexico 36.60446, -108.15716

FIGURE

H



No records found.

PLSS Search:

Section(s): 6, 5, 7, 8 **Township:** 27N **Range:** 12W



No records found.

PLSS Search:

Section(s): 1, 12 Township: 27N Range: 13W

The data is furnished by the NMOSE/ISC and is accepted by the recipient with the expressed understanding that the OSE/ISC make no warranties, expressed or implied, concerning the accuracy, completeness, reliability, or suitability for any particular purpose of the data.



No records found.

PLSS Search:

Section(s): 36 Township: 28N Range: 13W

The data is furnished by the NMOSE/ISC and is accepted by the recipient with the expressed understanding that the OSE/ISC make no warranties, expressed or implied, concerning the accuracy, completeness, reliability, usability, or suitability for any particular purpose of the data.



No records found.

PLSS Search:

Section(s): 31, 32 Township: 28N Range: 12W

DATA SHEET FOR DEEP GROUND BED CATHODIC PROTECTION WELLS NORTHWESTERN NEW MEXICO 3286 30-045-26194

(Submit 3 copies to OCD Aztec Office)

	30-10 43-661
Operator FPF5 Location: Unit M Sec.	36 Twp 28 Rng (3
Name of Well/Wells or Pipeline Serviced Gullegios Canyan Un	it 1375
	F
Elevation Completion Date //-/2.97 Total Depth	_ Land Type *_077967
Casing, Sizes, Types & Depths 8 90 - P.V.C. 20'	
If Casing is cemented, show amounts & types used 35x 7ip 14pc	, 162-
If Cement or Bentonite Plugs have been placed, show depths & amounts used _	
Depths & thickness of water zones with description of water when possible: Fresh, Clear, Salty, Sulphur, Etc. 170-180-Week.	DECEIVED MAR - 2 1998
Depths gas encountered:	OIL CON. DIV.
Type & amount of coke breeze used: 4100 115 Loresco Sw.	
Depths anodes placed: 205-370	1
Depths vent pipes placed: 370	*
Vent pipe perforations: 180	
Remarks:	,

If any of the above data is unavailable, please indicate so. Copies of all logs, including Drillers Log, Water Analyses & Well Bore Schematics should be submitted when available. Unplugged abandoned wells are to be included.

^{*} Land Type may be shown: F-Federal; I-Indian; S-State; P-Fee. If Federal or Indian, add Lease Number.

DEEP WELL GROUNDBED DATA

DATE: November 11, 1997

COMPANY: EPFS/Amoco

COUNTY: San Juan STATE: Texas

CONTRACT NO: A96-24

UNIT NO: CPS 95532 WO 3475

LOCATION: G.C.U. #137E

GROUNDBED: DEPTH / FT: 400'

DIA / INCH: 7 7/8"

ANODES: (15) 2 x 60 SHA-2

CASING:

DEPTH / FT: 20'

SIZE: 8"

DEPTH	DRILLERS LOG	RESIS	RESISTIVITY		DEPTH TO	BEFORE	AFTER
IN FEET		OHMS	AMPS	ANODE NUMBER	ANODE TOP	COKE	COKE
5	Casing				1000	JUILE	CORL
10							
15							
20							<u> </u>
25	Sandstone		1	<u> </u>			
30					<u> </u>		· · · · · ·
35			 	 			
40	i		 	 			
45			· · · · · · · · · · · · · · · · · · ·	 			,
50							····
55				†			
60					 		
65			†	1	 		
70				 			
75	Shale			 			
80	3		 	 	 -		
85			<u> </u>				
90				 	 		
95			 		<u> </u>		
100	i i		 	 			
105	Gray Sandston						
110	City Canadian				ļ		
115							
120				 			
125			f	 			-
130							<u> </u>
135							
140					-		
145	-						
150			0.2	 	 		<u> </u>
155			0.2		 		
160	· · · · · · · · · · · · · · · · · · ·		0.3	 			
165			0.2		 	<u> </u>	1
170	(Wet)		0.2		 		···
175	(**************************************		0.2	 	 		1
180			0.2	 	+		<u>_</u>
185			0.3 0.3 0.5	 	 		
190	<u>i</u>		0.5	 	 		
195	<u> </u>		0.9	 		<u> </u>	
200	<u> </u>		1.4	 	 		
205	Sandy Shale		2.0	15	205	4.0	0.0
210	Sandy Shale		2.0	15	205	1.9	8.8
210	Januy Shale		Z.U	<u> </u>			

JOB # TDM1350

THE LOFTIS COMPANY

DEPTH	DRILLERS LOG RESISTIVITY		STIVITY	ANODE	DEPTH TO	BEFORE	AFTER
IN FEET		OHMS	AMPS	NUMBER	ANODE TOP	COKE	COKE
215	Sandy Shale		1.7	14	215	2.0	8.6
220	!		1.9				
225	1		1.8	13	225	2.1	6.5
230	1		1.7				
235	1		1.9	12	235	1.8	6.1
240			1.8				
245			1.9	11	245	2.1	6.8
250			1.9				
255	1		1.8	10	255	2.0	7.3
260			1.9				
265			1.6	9	265	2.0	6.6
270			2.0				
275			1.9	8	275	1.9	6.5
280	-		2.1				1
285			1.9	7	285	1.9	6.3
290			2.1				
295	!		1.9	6	295	2.0	5.9
300	1		1.9				
305			1.7	5	305	2.0	6.2
310			2.2				
315			1.9	4	315	2.0	5.9
320			1.4				
325			1.0	1			
330			1.0	<u> </u>			
335			1.2	†			
340			1.4				+
345			1.5	1			
350			1.6	3	350	1.6	4.6
355			1.6	† · · · · · ·			
360			1.7	2	360	1.8	5.9
365			1.7	 			
370	i		1.8	1	370	1.8	5.1
375			1.6		1		
380			1.4	<u> </u>			<u>-</u>
385			1.5		1		
390			 		1		,
395	!				† · · · · · · · · · · · · · · · · · · ·		
400	Shale					,	,
.30	3.10.0			 			

#1 30-045-06868

DATA SHEET FOR DEEP GROUND BED CATHODIC PROTECTION WELLS NORTHWESTERN NEW MEXICO

Operator Meni Dian On Location: Unit F Sec. 1 Twp 37Rng 13
Name of Well/Wells or Pipeline Serviced Navajo Del
•
Elevation 5844 Completion Date 5-10-93 Total Depth 397 Land Type F
Casing Strings, Sizes, Types & Depths Set 100 of 8" cosing with 22 sacks of Cement:
If Casing Strings are cemented, show amounts & types used 32 sacks
If Cement or Bentonite Plugs have been placed, show depths & amounts used Cement place from 130' to 100'
Depths & thickness of water zones with description of water: Fresh, Clear, Salty, Sulphur, Etc. 180 and 2003 clear
Depths gas encountered: 340
Ground bed depth with type & amount of coke breeze used: 397 with
Depths anodes placed: 4/13 of 380 and 415 15 of 1905!
Depths vent pipes placed: Bottom to surface
Vent pipe perforations: Up to 160' MEGELVEM
Remarks:
JAN 31 1994
OIL CON. DIV. DIST. 3 If any of the above data is unavailable, please indicate so. Copies of all

If any of the above data is unavailable, please indicate so. Copies of all logs, including Drillers Log, Water Analyses & Well Bore Schematics should be submitted when available. Unplugged abandoned wells are to be included.

Land Type may be shown: F-Federal; I-Indian; S-State; P-Fee. If Federal or Indian, add Lease Number.



1115 Farmington Avenue - Farmington , NM 87401 (505) 325-1085

Lab	Sample	No.:	₩93-156

Standard A.P.I. Water Analysis Report

Collected By:	R. Smith
Collection Date:	10-May-93
Collection Time:	unknown
County:	San Juan State: NM
Analyst:	K. Lambdin & S. Spencer

Seem Spen

Remarks: Attn: Bill Donahue Ground Bed

6561 4

Company: Meridian Oil Inc.

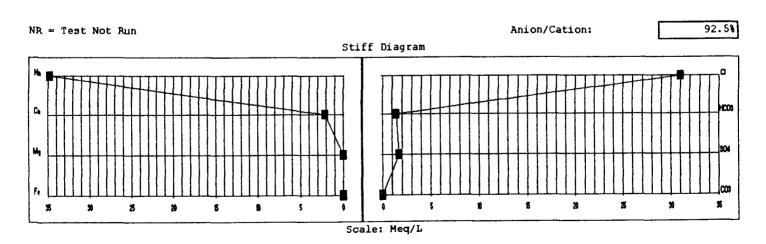
Location: (F) Sec. 1-T27-R13

Well Name: Navajo D #1

Formation: Dakota

PARAMETER	4# 20#	Comment	PARAMETER	as ice
Sodium , Na	800 mg/l		Chloride , Cl	1,099 mg/l
Potassium, K	0 mg/l	<5		
Calcium , Ca	42 mg/l		Sulfate, SO4	82 mg/l
			Hydroxide, OH	0 mg/l
Magnesium , Mg	0 mg/l	<1	Carbonate, CO3	0 mg/l
Iron, Fe (Total)	0.0 mg/l	NR	Bicarbonate,HCO3	88 mg/l
Hydrogen Sulfide	0 mg/l	NR	Resistivity	2.577 ohm-m
			(@25 Degrees C)	
рĦ	7.28 Units		Conductivity	3,880 uS
			Specific Gravity	1.001 Units
TDS	2,710 mg/l		(0 60 Degrees F)	

Remarks: None.





APPENDIX C

Executed C-138 Solid Waste Acceptance Form

District I
1625 N. French Dr., Hobbs, NM 88240
District II
1301 W. Grand Avenue, Artesia, NM 88210
District III
1000 Rio Brazos Road, Aztec, NM 87410
District IV
1220 S. St. Francis Dr., Santa Fe, NM 87505

State of New Mexico
Energy Minerals and Natural Resources
Oil Conservation Division
1220 South St. Francis Dr.
Santa Fe, NM 87505

Form C-138 Revised 08/01/11

*Surface Waste Management Facility Operator and Generator shall maintain and make this documentation available for Division inspection.

REQUEST FOR APPROVAL TO ACCEPT SOLID WASTE

1. Generator Name and Address: Enterprise Field Services, LLC, 614 Reilly Ave, Farmington NM 87401	PayKey:AM14058 PM: ME Eddleman AFE: N66900
2. Originating Site: GCU #89E DK	
3. Location of Material (Street Address, City, State or ULSTR): UL F Section 6 T27N R12W; 36.60446, -108.15716	Aug 2023
4. Source and Description of Waste: Source: Remediation activities associated with a natural gas pipeline leak. Description: Hydrocarbon/Condensate impacted soil associated natural gas pipeline release. Estimated Volume _50 yd³ / bbls Known Volume (to be entered by the operator at the en	d of the haul) 192 (d³/ bbls
5. GENERATOR CERTIFICATION STATEMENT OF WAR. 1, Thomas Long , representative or authorized agent for Enterprise Products Operat Generator Signature	
certify that according to the Resource Conservation and Recovery Act (RCRA) and the US E regulatory determination, the above described waste is: (Check the appropriate classification	
RCRA Exempt: Oil field wastes generated from oil and gas exploration and produce exempt waste. **Operator Use Only: Waste Acceptance Frequency Monthly	
RCRA Non-Exempt: Oil field waste which is non-hazardous that does not exceed the characteristics established in RCRA regulations, 40 CFR 261.21-261.24, or listed hazard subpart D, as amended. The following documentation is attached to demonstrate the about the appropriate items)	lous waste as defined in 40 CFR, part 261,
☐ MSDS Information ☐ RCRA Hazardous Waste Analysis ☐ Process Knowledge	☐ Other (Provide description in Box 4)
GENERATOR 19.15.36.15 WASTE TESTING CERTIFICATION STATEM	MENT FOR LANDFARMS
I, Thomas Long 7-27-2023, representative for Enterprise Products Operating auth Generator Signature the required testing/sign the Generator Waste Testing Certification.	norizes Envirotech, Inc. to complete
I, Greg Crabba, representative for Envirotech, Inc. representative samples of the oil field waste have been subjected to the paint filter test and te have been found to conform to the specific requirements applicable to landfarms pursuant to of the representative samples are attached to demonstrate the above-described waste conform 19.15.36 NMAC.	Section 15 of 19.15.36 NMAC. The results
5. Transporter: Enterprise subcontractors. M+R, L4L	
OCD Permitted Surface Waste Management Facility	CTC 5212
Name and Facility Permit #: Envirotech Inc. Soil Remediation Facility * Permit #: NI Address of Facility: Hilltop, NM Method of Treatment and/or Disposal: Evaporation Injection Treating Plant Landfarm	M 01-0011 Landfill
Waste Acceptance Status: APPROVED DENIED	(Must Be Maintained As Permanent Record)
SIGNATURE: TELEPHONE NO.:	DATE: 8(2/3)



APPENDIX D

Photographic Documentation

SITE PHOTOGRAPHS

Closure Report Enterprise Field Services, LLC Gallegos Canyon Unit #89 E DK (07/12/23) Ensolum Project No. 05A1226255



Photograph 1

Photograph Description: View of the inprocess excavation activities.



Photograph 2

Photograph Description: View of the final excavation.



Photograph 3

Photograph Description: View of the site after initial restoration.



SITE PHOTOGRAPHS

Closure Report Enterprise Field Services, LLC Gallegos Canyon Unit #89 E DK (07/12/23) Ensolum Project No. 05A1226255



Photograph 4

Photograph Description: View of the site after initial restoration.





APPENDIX E

Regulatory Correspondence

From: <u>Kyle Summers</u>
To: <u>Ranee Deechilly</u>

Subject: FW: Gallegos Canyon Unit #89E DK - UL F Section 6 T27N R12W; 36.60446, -108.15716: NMOCD Incident #

nAPP2319533826

Date: Monday, August 7, 2023 9:36:47 AM

Attachments: image003.png

image004.png image005.png



Kyle Summers Principal 903-821-5603 Ensolum, LLC

in f ¥

From: nnepawq@frontiernet.net <nnepawq@frontiernet.net>

Sent: Monday, August 7, 2023 9:10 AM

To: 'Long, Thomas' <tjlong@eprod.com>; 'Velez, Nelson, EMNRD' <Nelson.Velez@state.nm.us>

Subject: RE: Gallegos Canyon Unit #89E DK - UL F Section 6 T27N R12W; 36.60446, -108.15716:

NMOCD Incident # nAPP2319533826

[**EXTERNAL EMAIL**]

Hi Tom,

NNEPA grants permission to sample at the Gallegos Canyon Unit #89 DK site tomorrow.

--Steve

Steve Austin Senior Hydrologist NNEPA WQ/NPDES Program 505-368-1037

From: Long, Thomas <<u>tilong@eprod.com</u>>

Sent: Monday, August 7, 2023 8:12 AM

To: Steve Austin <nnepawq@frontiernet.net>; Velez, Nelson, EMNRD <nelson.Velez@state.nm.us>

Cc: Stone, Brian < bmstone@eprod.com >; Kyle Summers < ksummers@ensolum.com >

Subject: FW: Gallegos Canyon Unit #89E DK - UL F Section 6 T27N R12W; 36.60446, -108.15716:

NMOCD Incident # nAPP2319533826

Nelson/Steve,

This email is a notification and a variance request. Enterprise is requesting a variance for required 48 hour notification per 19.15.29.12D (1a) NMAC. Enterprise would like to collect soil samples for laboratory analysis tomorrow August 8, 2023 at 11:00 a.m. at Gallegos Canyon Unit #89E DK excavation. Please acknowledge acceptance of this variance request. If you have any questions, please call or email.

Thomas J. Long
Senior Environmental Scientist
Enterprise Products Company
614 Reilly Ave.
Farmington, New Mexico 87401
505-599-2286 (office)
505-215-4727 (Cell)
tilong@eprod.com



From: Long, Thomas

Sent: Wednesday, July 12, 2023 5:12 PM

To: 'Velez, Nelson, EMNRD' < Nelson. Velez@state.nm.us >; 'Steve Austin'

<nnepawg@frontiernet.net>

Cc: Stone, Brian < bmstone@eprod.com>

Subject: Gallegos Canyon Unit #89E DK - UL F Section 6 T27N R12W; 36.60446, -108.15716

Steve/Nelson,

This email is a notification that Enterprise had are release of natural gas on the Gallegos Canyon Unit #89E DK today. The release is located in a small wash (blue line on a topo map). No liquids were overserved on the ground surface. The pipeline is currently being depressurized, isolated, locked at tagged out. No fires nor injuries. No emergency service responded. I will keep you informed as to the schedule of the repairs and remediation. If you have any questions, please call or email.

Thomas J. Long
Senior Environmental Scientist
Enterprise Products Company
614 Reilly Ave.
Farmington, New Mexico 87401
505-599-2286 (office)
505-215-4727 (Cell)
tjlong@eprod.com



This message (including any attachments) is confidential and intended for a specific individual and purpose. If you are not the intended recipient, please notify the sender immediately and delete this message.



APPENDIX F

Table 1 – Soil Analytical Summary



TABLE 1 Gallegos Canyon Unit #89 E DK (07/12/23) SOIL ANALYTICAL SUMMARY

Sample I.D.	Date	Sample Type C- Composite G - Grab	Sample Depth (feet)	Benzene (mg/kg)	Toluene (mg/kg)	Ethylbenzene (mg/kg)	Xylenes (mg/kg)	Total BTEX ¹ (mg/kg)	TPH GRO (mg/kg)	TPH DRO (mg/kg)	TPH MRO (mg/kg)	Total Combined TPH (GRO/DRO/MRO) ¹ (mg/kg)	Chloride (mg/kg)
	Depa nservation Div	neral & Natural I rtment rision Closure C ier I)		10	NE	NE	NE	50	NE	NE	NE	100	600
						Excavation Com	posite Soil Sa	mples					
S-1	08.08.23	С	6	<0.015	<0.030	<0.030	0.13	0.13	<3.0	14	<48	14	<60
S-2	08.08.23	С	6	<0.015	<0.030	<0.030	<0.059	ND	<3.0	11	<47	11	<60
S-3	08.08.23	С	0 to 6	<0.015	<0.029	<0.029	0.076	0.076	<2.9	12	<47	12	<60
S-4	08.08.23	С	0 to 6	<0.015	<0.030	<0.030	0.22	0.22	4.7	14	<48	19	<60
S-5	08.08.23	С	0 to 6	<0.015	<0.030	<0.030	0.076	0.076	<3.0	12	<47	12	<60
S-6	08.08.23	С	0 to 6	<0.017	<0.034	< 0.034	<0.068	ND	<3.4	15	<48	15	<60

Note: Concentrations in bold and yellow exceed the applicable NM EMNRD Closure Criteria

NA = Not Analyzed

NE = Not established

mg/kg = milligrams per kilogram

BTEX = Benzene, Toluene, Ethylbenzene, and Xylenes

TPH = Total Petroleum Hydrocarbons

GRO = Gasoline Range Organics

DRO = Diesel Range Organics

MRO = Motor Oil/Lube Oil Range Organics

^{1 =} Total combined concentrations are rounded to two (2) significant figures to match the laboratory resolution of the individual constituents.

ND = Not Detected above the Practical Quantitation Limits (PQLs) or Reporting Limits (RLs)



APPENDIX G

Laboratory Data Sheets & Chain of Custody Documentation



Hall Environmental Analysis Laboratory 4901 Hawkins NE Albuquerque, NM 87109 TEL: 505-345-3975 FAX: 505-345-4107 Website: www.hallenvironmental.com

August 14, 2023

Kyle Summers

ENSOLUM

606 S. Rio Grande Suite A

Aztec, NM 87410

TEL: (903) 821-5603

FAX:

RE: Gallegos Canyon 89 OrderNo.: 2308466

Dear Kyle Summers:

Hall Environmental Analysis Laboratory received 6 sample(s) on 8/9/2023 for the analyses presented in the following report.

These were analyzed according to EPA procedures or equivalent. To access our accredited tests please go to www.hallenvironmental.com or the state specific web sites. In order to properly interpret your results, it is imperative that you review this report in its entirety. See the sample checklist and/or the Chain of Custody for information regarding the sample receipt temperature and preservation. Data qualifiers or a narrative will be provided if the sample analysis or analytical quality control parameters require a flag. When necessary, data qualifiers are provided on both the sample analysis report and the QC summary report, both sections should be reviewed. All samples are reported, as received, unless otherwise indicated. Lab measurement of analytes considered field parameters that require analysis within 15 minutes of sampling such as pH and residual chlorine are qualified as being analyzed outside of the recommended holding time.

Please don't hesitate to contact HEAL for any additional information or clarifications.

ADHS Cert #AZ0682 -- NMED-DWB Cert #NM9425 -- NMED-Micro Cert #NM0901

Sincerely,

Andy Freeman

Laboratory Manager

Indes

4901 Hawkins NE

Albuquerque, NM 87109

CLIENT: ENSOLUM

Analytical Report

Lab Order **2308466**Date Reported: **8/14/2023**

Hall Environmental Analysis Laboratory, Inc.

Client Sample ID: S-1

 Project:
 Gallegos Canyon 89
 Collection Date: 8/8/2023 11:00:00 AM

 Lab ID:
 2308466-001
 Matrix: SOIL
 Received Date: 8/9/2023 7:35:00 AM

Result **RL Qual Units DF** Date Analyzed Batch Analyses **EPA METHOD 300.0: ANIONS** Analyst: RBC Chloride ND 60 mg/Kg 20 8/9/2023 12:30:55 PM 76760 **EPA METHOD 8015M/D: DIESEL RANGE ORGANICS** Analyst: **mb** Diesel Range Organics (DRO) 9.6 mg/Kg 8/9/2023 9:35:50 AM 76750 Motor Oil Range Organics (MRO) ND 48 mg/Kg 1 8/9/2023 9:35:50 AM 76750 Surr: DNOP 91.3 8/9/2023 9:35:50 AM 76750 69-147 %Rec **EPA METHOD 8015D: GASOLINE RANGE** Analyst: JJP ND Gasoline Range Organics (GRO) 8/9/2023 11:51:34 AM GS98834 3.0 mg/Kg 1 Surr: BFB 115 %Rec 8/9/2023 11:51:34 AM GS98834 15-244 **EPA METHOD 8021B: VOLATILES** Analyst: JJP ND 0.015 8/9/2023 11:51:34 AM BS98834 Benzene mg/Kg Toluene ND 0.030 mg/Kg 8/9/2023 11:51:34 AM BS98834 Ethylbenzene ND 0.030 mg/Kg 1 8/9/2023 11:51:34 AM BS98834 Xylenes, Total 0.13 0.060 mg/Kg 8/9/2023 11:51:34 AM BS98834 Surr: 4-Bromofluorobenzene BS98834 114 39.1-146 %Rec 8/9/2023 11:51:34 AM

Refer to the QC Summary report and sample login checklist for flagged QC data and preservation information.

Qualifiers:

- Value exceeds Maximum Contaminant Level.
- D Sample Diluted Due to Matrix
- H Holding times for preparation or analysis exceeded
- ND Not Detected at the Reporting Limit
- PQL Practical Quanitative Limit
- S % Recovery outside of standard limits. If undiluted results may be estimated.
- B Analyte detected in the associated Method Blank
- E Above Quantitation Range/Estimated Value
- J Analyte detected below quantitation limits
- P Sample pH Not In Range
- RL Reporting Limit

Page 1 of 11

Lab Order **2308466**

Date Reported: 8/14/2023

Hall Environmental Analysis Laboratory, Inc.

CLIENT: ENSOLUM Client Sample ID: S-2

 Project:
 Gallegos Canyon 89
 Collection Date: 8/8/2023 11:05:00 AM

 Lab ID:
 2308466-002
 Matrix: SOIL
 Received Date: 8/9/2023 7:35:00 AM

Analyses	Result	RL	Qual Units	DF	Date Analyzed	Batch
EPA METHOD 300.0: ANIONS					Analys	t: RBC
Chloride	ND	60	mg/Kg	20	8/9/2023 12:43:19 PM	76760
EPA METHOD 8015M/D: DIESEL RANGE O	RGANICS				Analys	t: mb
Diesel Range Organics (DRO)	11	9.3	mg/Kg	1	8/9/2023 9:46:53 AM	76750
Motor Oil Range Organics (MRO)	ND	47	mg/Kg	1	8/9/2023 9:46:53 AM	76750
Surr: DNOP	95.7	69-147	%Rec	1	8/9/2023 9:46:53 AM	76750
EPA METHOD 8015D: GASOLINE RANGE					Analys	t: JJP
Gasoline Range Organics (GRO)	ND	3.0	mg/Kg	1	8/9/2023 12:15:03 PM	GS98834
Surr: BFB	99.0	15-244	%Rec	1	8/9/2023 12:15:03 PM	GS98834
EPA METHOD 8021B: VOLATILES					Analys	t: JJP
Benzene	ND	0.015	mg/Kg	1	8/9/2023 12:15:03 PM	BS98834
Toluene	ND	0.030	mg/Kg	1	8/9/2023 12:15:03 PM	BS98834
Ethylbenzene	ND	0.030	mg/Kg	1	8/9/2023 12:15:03 PM	BS98834
Xylenes, Total	ND	0.059	mg/Kg	1	8/9/2023 12:15:03 PM	BS98834
Surr: 4-Bromofluorobenzene	108	39.1-146	%Rec	1	8/9/2023 12:15:03 PM	BS98834

Refer to the QC Summary report and sample login checklist for flagged QC data and preservation information.

Qualifiers:

- * Value exceeds Maximum Contaminant Level.
- D Sample Diluted Due to Matrix
- H Holding times for preparation or analysis exceeded
- ND Not Detected at the Reporting Limit
- PQL Practical Quanitative Limit
- S % Recovery outside of standard limits. If undiluted results may be estimated.
- B Analyte detected in the associated Method Blank
- E Above Quantitation Range/Estimated Value
- J Analyte detected below quantitation limits
- P Sample pH Not In Range
- RL Reporting Limit

Page 2 of 11

Lab Order 2308466

Hall Environmental Analysis Laboratory, Inc. Date Reported: 8/14/2023

CLIENT: ENSOLUM Client Sample ID: S-3

Project: Gallegos Canyon 89 **Collection Date: 8/8/2023 11:10:00 AM** 2308466-003 Lab ID: Matrix: SOIL **Received Date: 8/9/2023 7:35:00 AM**

Analyses	Result	RL (Qual Units	DF	Date Analyzed	Batch
EPA METHOD 300.0: ANIONS					Analys	t: RBC
Chloride	ND	60	mg/Kg	20	8/9/2023 12:55:43 PM	76760
EPA METHOD 8015M/D: DIESEL RANGE OR	GANICS				Analys	t: mb
Diesel Range Organics (DRO)	12	9.3	mg/Kg	1	8/9/2023 9:57:34 AM	76750
Motor Oil Range Organics (MRO)	ND	47	mg/Kg	1	8/9/2023 9:57:34 AM	76750
Surr: DNOP	97.0	69-147	%Rec	1	8/9/2023 9:57:34 AM	76750
EPA METHOD 8015D: GASOLINE RANGE					Analys	t: JJP
Gasoline Range Organics (GRO)	ND	2.9	mg/Kg	1	8/9/2023 12:38:32 PM	GS98834
Surr: BFB	106	15-244	%Rec	1	8/9/2023 12:38:32 PM	GS98834
EPA METHOD 8021B: VOLATILES					Analys	t: JJP
Benzene	ND	0.015	mg/Kg	1	8/9/2023 12:38:32 PM	BS98834
Toluene	ND	0.029	mg/Kg	1	8/9/2023 12:38:32 PM	BS98834
Ethylbenzene	ND	0.029	mg/Kg	1	8/9/2023 12:38:32 PM	BS98834
Xylenes, Total	0.076	0.059	mg/Kg	1	8/9/2023 12:38:32 PM	BS98834
Surr: 4-Bromofluorobenzene	115	39.1-146	%Rec	1	8/9/2023 12:38:32 PM	BS98834

Refer to the QC Summary report and sample login checklist for flagged QC data and preservation information.

Qualifiers:

- Value exceeds Maximum Contaminant Level.
- D Sample Diluted Due to Matrix
- H Holding times for preparation or analysis exceeded
- ND Not Detected at the Reporting Limit
- PQL Practical Quanitative Limit
- % Recovery outside of standard limits. If undiluted results may be estimated.
- Analyte detected in the associated Method Blank
- Е Above Quantitation Range/Estimated Value
- Analyte detected below quantitation limits
- Sample pH Not In Range
- RL Reporting Limit

Page 3 of 11

Date Reported: 8/14/2023

Lab Order 2308466

Hall Environmental Analysis Laboratory, Inc.

CLIENT: ENSOLUM Client Sample ID: S-4

Project: Gallegos Canyon 89 **Collection Date: 8/8/2023 11:15:00 AM** 2308466-004 Lab ID: Matrix: SOIL **Received Date: 8/9/2023 7:35:00 AM**

Analyses	Result	RL	Qual Units	DF	Date Analyzed	Batch
EPA METHOD 300.0: ANIONS					Analys	: RBC
Chloride	ND	60	mg/Kg	20	8/9/2023 1:32:57 PM	76760
EPA METHOD 8015M/D: DIESEL RANGE ORG	SANICS				Analys	t: mb
Diesel Range Organics (DRO)	14	9.6	mg/Kg	1	8/9/2023 10:08:15 AM	76750
Motor Oil Range Organics (MRO)	ND	48	mg/Kg	1	8/9/2023 10:08:15 AM	76750
Surr: DNOP	98.1	69-147	%Rec	1	8/9/2023 10:08:15 AM	76750
EPA METHOD 8015D: GASOLINE RANGE					Analys	t: JJP
Gasoline Range Organics (GRO)	4.7	3.0	mg/Kg	1	8/9/2023 1:02:07 PM	GS98834
Surr: BFB	129	15-244	%Rec	1	8/9/2023 1:02:07 PM	GS98834
EPA METHOD 8021B: VOLATILES					Analys	t: JJP
Benzene	ND	0.015	mg/Kg	1	8/9/2023 1:02:07 PM	BS98834
Toluene	ND	0.030	mg/Kg	1	8/9/2023 1:02:07 PM	BS98834
Ethylbenzene	ND	0.030	mg/Kg	1	8/9/2023 1:02:07 PM	BS98834
Xylenes, Total	0.22	0.060	mg/Kg	1	8/9/2023 1:02:07 PM	BS98834
Surr: 4-Bromofluorobenzene	114	39.1-146	%Rec	1	8/9/2023 1:02:07 PM	BS98834

Refer to the QC Summary report and sample login checklist for flagged QC data and preservation information.

Qualifiers:

- Value exceeds Maximum Contaminant Level.
- D Sample Diluted Due to Matrix
- H Holding times for preparation or analysis exceeded
- ND Not Detected at the Reporting Limit
- PQL Practical Quanitative Limit
- % Recovery outside of standard limits. If undiluted results may be estimated.
- Analyte detected in the associated Method Blank
- Е Above Quantitation Range/Estimated Value
- Analyte detected below quantitation limits
- Sample pH Not In Range
- RL Reporting Limit

Page 4 of 11

Lab Order 2308466

Date Reported: 8/14/2023

Hall Environmental Analysis Laboratory, Inc.

CLIENT: ENSOLUM Client Sample ID: S-5

 Project:
 Gallegos Canyon 89
 Collection Date: 8/8/2023 11:20:00 AM

 Lab ID:
 2308466-005
 Matrix: SOIL
 Received Date: 8/9/2023 7:35:00 AM

Analyses	Result	RL Q	Qual Units	DF	Date Analyzed	Batch
EPA METHOD 300.0: ANIONS					Analys	t: RBC
Chloride	ND	60	mg/Kg	20	8/9/2023 1:45:22 PM	76760
EPA METHOD 8015M/D: DIESEL RANGE ORG	SANICS				Analys	t: mb
Diesel Range Organics (DRO)	12	9.4	mg/Kg	1	8/9/2023 10:18:58 AM	76750
Motor Oil Range Organics (MRO)	ND	47	mg/Kg	1	8/9/2023 10:18:58 AM	76750
Surr: DNOP	98.0	69-147	%Rec	1	8/9/2023 10:18:58 AM	76750
EPA METHOD 8015D: GASOLINE RANGE					Analys	t: JJP
Gasoline Range Organics (GRO)	ND	3.0	mg/Kg	1	8/9/2023 1:25:36 PM	GS98834
Surr: BFB	104	15-244	%Rec	1	8/9/2023 1:25:36 PM	GS98834
EPA METHOD 8021B: VOLATILES					Analys	t: JJP
Benzene	ND	0.015	mg/Kg	1	8/9/2023 1:25:36 PM	BS98834
Toluene	ND	0.030	mg/Kg	1	8/9/2023 1:25:36 PM	BS98834
Ethylbenzene	ND	0.030	mg/Kg	1	8/9/2023 1:25:36 PM	BS98834
Xylenes, Total	0.076	0.060	mg/Kg	1	8/9/2023 1:25:36 PM	BS98834
Surr: 4-Bromofluorobenzene	110	39.1-146	%Rec	1	8/9/2023 1:25:36 PM	BS98834

Refer to the QC Summary report and sample login checklist for flagged QC data and preservation information.

Qualifiers:

- * Value exceeds Maximum Contaminant Level.
- D Sample Diluted Due to Matrix
- H Holding times for preparation or analysis exceeded
- ND Not Detected at the Reporting Limit
- PQL Practical Quanitative Limit
- S % Recovery outside of standard limits. If undiluted results may be estimated.
- B Analyte detected in the associated Method Blank
- E Above Quantitation Range/Estimated Value
 J Analyte detected below quantitation limits
- P Sample pH Not In Range
- RL Reporting Limit

Page 5 of 11

Lab Order 2308466

Hall Environmental Analysis Laboratory, Inc. Date Reported: 8/14/2023

CLIENT: ENSOLUM Client Sample ID: S-6

Project: Gallegos Canyon 89 Collection Date: 8/8/2023 11:25:00 AM Lab ID: 2308466-006 Matrix: SOIL Received Date: 8/9/2023 7:35:00 AM

Result **RL Qual Units DF** Date Analyzed Batch Analyses **EPA METHOD 300.0: ANIONS** Analyst: RBC Chloride ND 60 mg/Kg 20 8/9/2023 1:57:46 PM 76760 **EPA METHOD 8015M/D: DIESEL RANGE ORGANICS** Analyst: **mb** Diesel Range Organics (DRO) 15 9.6 mg/Kg 8/9/2023 10:29:42 AM 76750 Motor Oil Range Organics (MRO) ND 48 mg/Kg 1 8/9/2023 10:29:42 AM 76750 Surr: DNOP 97.9 69-147 %Rec 8/9/2023 10:29:42 AM 76750 **EPA METHOD 8015D: GASOLINE RANGE** Analyst: JJP ND Gasoline Range Organics (GRO) 8/9/2023 1:49:12 PM GS98834 3.4 mg/Kg 1 Surr: BFB 105 %Rec 8/9/2023 1:49:12 PM GS98834 15-244 **EPA METHOD 8021B: VOLATILES** Analyst: JJP ND 0.017 8/9/2023 1:49:12 PM BS98834 Benzene mg/Kg Toluene ND 0.034 mg/Kg 8/9/2023 1:49:12 PM BS98834 Ethylbenzene ND 0.034 mg/Kg 1 8/9/2023 1:49:12 PM BS98834 Xylenes, Total ND 0.068 mg/Kg 8/9/2023 1:49:12 PM BS98834 Surr: 4-Bromofluorobenzene 8/9/2023 1:49:12 PM BS98834 111 39.1-146 %Rec

Refer to the QC Summary report and sample login checklist for flagged QC data and preservation information.

Qualifiers:

- Value exceeds Maximum Contaminant Level.
- D Sample Diluted Due to Matrix
- Н Holding times for preparation or analysis exceeded
- ND Not Detected at the Reporting Limit
- Practical Quanitative Limit
- % Recovery outside of standard limits. If undiluted results may be estimated.
- Analyte detected in the associated Method Blank
- Е Above Quantitation Range/Estimated Value
- Analyte detected below quantitation limits
- Sample pH Not In Range
- Reporting Limit

Page 6 of 11

Hall Environmental Analysis Laboratory, Inc.

WO#: **2308466**

14-Aug-23

Client: ENSOLUM

Project: Gallegos Canyon 89

Sample ID: MB-76760 SampType: MBLK TestCode: EPA Method 300.0: Anions

Client ID: PBS Batch ID: 76760 RunNo: 98846

Prep Date: **8/9/2023** Analysis Date: **8/9/2023** SeqNo: **3602186** Units: **mg/Kg**

Analyte Result PQL SPK value SPK Ref Val %REC LowLimit HighLimit %RPD RPDLimit Qual

Chloride ND 1.5

Sample ID: LCS-76760 SampType: LCS TestCode: EPA Method 300.0: Anions

Client ID: LCSS Batch ID: 76760 RunNo: 98846

Prep Date: 8/9/2023 Analysis Date: 8/9/2023 SeqNo: 3602187 Units: mg/Kg

Analyte Result PQL SPK value SPK Ref Val %REC LowLimit HighLimit %RPD RPDLimit Qual

Chloride 14 1.5 15.00 0 95.1 90 110

Qualifiers:

Value exceeds Maximum Contaminant Level.

D Sample Diluted Due to Matrix

H Holding times for preparation or analysis exceeded

ND Not Detected at the Reporting Limit

PQL Practical Quantitative Limit

S % Recovery outside of standard limits. If undiluted results may be estimated.

B Analyte detected in the associated Method Blank

E Above Quantitation Range/Estimated Value

J Analyte detected below quantitation limits

P Sample pH Not In Range

RL Reporting Limit

Page 7 of 11

Hall Environmental Analysis Laboratory, Inc.

Result

44

15

PQL

10

2308466 14-Aug-23

WO#:

Client: ENSOLUM

Project: Gallegos Canyon 89

Sample ID: MB-76750	SampT	SampType: MBLK			TestCode: EPA Method 8015M/D: Diesel Range Organics							
Client ID: PBS	Batch	n ID: 767	750	F	RunNo: 9	3827						
Prep Date: 8/9/2023	Analysis D	Date: 8/9	9/2023	5	SeqNo: 30	600533	Units: mg/K	(g				
Analyte	Result	PQL	SPK value	SPK Ref Val	%REC	LowLimit	HighLimit	%RPD	RPDLimit	Qual		
Diesel Range Organics (DRO)	ND	10										
Motor Oil Range Organics (MRO)	ND	50										
Surr: DNOP	9.4		10.00		94.1	69	147					
Sample ID: LCS-76750	SampT	ype: LC	s	Tes	tCode: El	PA Method	8015M/D: Die	sel Range	Organics			
Client ID: LCSS	Batch	n ID: 76750		F	RunNo: 9	3827						
Prep Date: 8/9/2023	Analysis D	Analysis Date: 8/9/2023		SeqNo: 3600534 Units: mg/Kg								

Suii. DNOP	4.5		5.000		90.6	69	147			
Sample ID: 2308466-001AMS	Samp ¹	Гуре: МS	5	Tes	tCode: EF	PA Method	8015M/D: Die	sel Range	Organics	
Client ID: S-1	Batc	h ID: 76 7	750	F	RunNo: 98829					
Prep Date: 8/9/2023	Analysis [Date: 8/	9/2023		SeqNo: 30	600787	Units: mg/k	(g		
Analyte	Result	PQL	SPK value	SPK Ref Val	%REC	LowLimit	HighLimit	%RPD	RPDLimit	Qual
Diesel Range Organics (DRO)	60	9.8	48.83	13.91	93.7	54.2	135			
Surr: DNOP	4.4		4.883		89.3	69	147			

0

%REC

88.3

വറ ഒ

LowLimit

61.9

ഒവ

HighLimit

130

1/17

%RPD

RPDLimit

Qual

SPK value SPK Ref Val

50.00

5 000

Sample ID: 2308466-001AMSD	SampT	ype: MS	D	TestCode: EPA Method 8015M/D: Diesel Range Organics							
Client ID: S-1	Batch	ID: 767	7 50	F	RunNo: 98	3829					
Prep Date: 8/9/2023 Analysis Date: 8/9/2023				8	SeqNo: 36	600788	Units: mg/K	g			
Analyte	Result	PQL	SPK value	SPK Ref Val	%REC	LowLimit	HighLimit	%RPD	RPDLimit	Qual	
Diesel Range Organics (DRO)	61	9.7	48.50	13.91	98.0	54.2	135	2.89	29.2		
Surr. DNOP	45		4 850		92.4	69	147	0	Λ		

Qualifiers:

Analyte

Surry DMOD

Diesel Range Organics (DRO)

Value exceeds Maximum Contaminant Level.

D Sample Diluted Due to Matrix

H Holding times for preparation or analysis exceeded

ND Not Detected at the Reporting Limit

PQL Practical Quanitative Limit

S % Recovery outside of standard limits. If undiluted results may be estimated.

B Analyte detected in the associated Method Blank

E Above Quantitation Range/Estimated Value

J Analyte detected below quantitation limits

P Sample pH Not In Range

RL Reporting Limit

Page 8 of 11

Hall Environmental Analysis Laboratory, Inc.

14-Aug-23

2308466

WO#:

Client: ENSOLUM

Project: Gallegos Canyon 89

Sample ID: 2.5ug gro Ics	SampType:	LCS	TestCode: EPA Method 8015D: Gasoline Range						
Client ID: LCSS	Batch ID:	GS98834	F	RunNo: 988	34				
Prep Date:	Analysis Date:	8/9/2023	9	SeqNo: 360	0708	Units: mg/K	g		
Analyte	Result PC	QL SPK value	SPK Ref Val	%REC	LowLimit	HighLimit	%RPD	RPDLimit	Qual
Gasoline Range Organics (GRO)	23	5.0 25.00	0	92.1	70	130			
Surr: BFB	2000	1000		202	15	244			
Sample ID: mb	SampType:	MBLK	Tes	tCode: EPA	Method	8015D: Gasol	ine Range	ı	
Client ID: PBS	Batch ID:	GS98834	F	RunNo: 988	34				
Prep Date:	Analysis Date:	8/9/2023	5	SeqNo: 360	0709	Units: mg/K	g		
Analyte	Result PC	QL SPK value	SPK Ref Val	%REC I	LowLimit	HighLimit	%RPD	RPDLimit	Qual
Gasoline Range Organics (GRO)	ND	5.0							
Surr: BFB	970	1000		97.4	15	244			
Sample ID: Ics-76742	SampType:	LCS	Tes	tCode: EPA	Method	8015D: Gasol	ine Range	1	
Client ID: LCSS	Batch ID:	76742	F	RunNo: 988	34				
Prep Date: 8/8/2023	Analysis Date:	8/9/2023	(SeqNo: 360	2041	Units: %Rec			
Analyte	Result PC	QL SPK value	SPK Ref Val	%REC	LowLimit	HighLimit	%RPD	RPDLimit	Qual
Surr: BFB	2000	1000		196	15	244			
Sample ID: mb-76742	SampType:	MBLK	Tes	tCode: EPA	Method	8015D: Gasol	ine Range		
Client ID: PBS	Batch ID:	76742	F	RunNo: 988	34				
Prep Date: 8/8/2023	Analysis Date:	8/9/2023	9	SeqNo: 360 :	2042	Units: %Rec			

Comple ID: 00	00.400.004	CompTimo: MO		Too	tCada: EE	A M - 411	0045D 0!	D		
Surr: BFB		940	1000		94.5	15	244			
Analyte	Re	esult PQL	SPK value	SPK Ref Val	%REC	LowLimit	HighLimit	%RPD	RPDLimit	Qual
Prep Date: 8	3/8/2023 An	alysis Date: 8/9	9/2023	5	SeqNo: 36	02042	Units: %Rec			
Client ID: PE	3S	Batch ID: 767	/42	F	RunNo: 98	834				

Sample ID: 2308466-001ams	6	TestCode: EPA Method 8015D: Gasoline Range								
Client ID: S-1	Batc	h ID: GS	98834	F	RunNo: 98	8834				
Prep Date: Analysis Date: 8/9/2023				5	SeqNo: 3602068 Units: mg/Kg					
Analyte	Result	PQL	SPK value	SPK Ref Val	%REC	LowLimit	HighLimit	%RPD	RPDLimit	Qual
Gasoline Range Organics (GRO)	16	3.0	15.03	2.850	84.3	70	130			
Surr: BFB	1300		601.3		212	15	244			

Sample ID: 2308466-001amse	d Samp∃	Гуре: М	SD	Tes	tCode: El	line Range	1					
Client ID: S-1	Batc	h ID: GS	98834	F	RunNo: 9	8834						
Prep Date:	Analysis [Date: 8/ 9	9/2023	5	SeqNo: 30	602069	Units: mg/Kg					
Analyte	Result	PQL	SPK value	SPK Ref Val	%REC	LowLimit	HighLimit	%RPD	RPDLimit	Qual		
Gasoline Range Organics (GRO)	16	3.0	15.03	2.850	85.3	70	130	1.00	20			
Surr: BFB	1300		601.3		217	15	244	0	0			

Qualifiers:

- Value exceeds Maximum Contaminant Level.
- D Sample Diluted Due to Matrix
- Н Holding times for preparation or analysis exceeded
- Not Detected at the Reporting Limit
- PQL Practical Quanitative Limit
- % Recovery outside of standard limits. If undiluted results may be estimated.
- Analyte detected in the associated Method Blank
- Above Quantitation Range/Estimated Value
- Analyte detected below quantitation limits
- Sample pH Not In Range
- Reporting Limit

Page 9 of 11

Hall Environmental Analysis Laboratory, Inc.

WO#: **2308466** *14-Aug-23*

Client: ENSOLUM

Project: Gallegos Canyon 89

Sample ID: 100ng btex lcs	Samp	SampType: LCS TestCode: EPA Method					8021B: Volat	iles		
Client ID: LCSS	Bato	Batch ID: BS98834			RunNo: 98					
Prep Date:	Analysis Date: 8/9/2023			SeqNo: 3600712 Uni			Units: mg/Kg			
Analyte	Result	PQL	SPK value	SPK Ref Val	%REC	LowLimit	HighLimit	%RPD	RPDLimit	Qual
Benzene	1.1	0.025	1.000	0	109	70	130			
Toluene	1.1	0.050	1.000	0	108	70	130			
Ethylbenzene	1.1	0.050	1.000	0	109	70	130			
Xylenes, Total	3.3	0.10	3.000	0	110	70	130			
Surr: 4-Bromofluorobenzene	1.1		1.000		111	39.1	146			
Sample ID: mb	SampType: MBLK			Tes	TestCode: EPA Method 8021B: Volatiles					
Client ID: PBS	Batch ID: BS98834			RunNo: 98834						

Sample ID: mb	Samp	Type: ME	BLK	Tes	tCode: El	PA Method	8021B: Volati	les		
Client ID: PBS	Batc	h ID: BS	98834	F	RunNo: 9	8834				
Prep Date:	Analysis [Date: 8/9	9/2023	5	SeqNo: 30	600714	Units: mg/K	g		
Analyte	Result	PQL	SPK value	SPK Ref Val	%REC	LowLimit	HighLimit	%RPD	RPDLimit	Qual
Benzene	ND	0.025								
Toluene	ND	0.050								
Ethylbenzene	ND	0.050								
Xylenes, Total	ND	0.10								
Surr: 4-Bromofluorobenzene	1.1		1.000		111	39.1	146			

Sample ID: LCS-76742	SampT	ype: LC	S	Tes	tCode: EF	PA Method	8021B: Volati	les		
Client ID: LCSS	Batch	1D: 76	742	F	RunNo: 98	3834				
Prep Date: 8/8/2023	Analysis D	ate: 8/	9/2023	5	SeqNo: 36	602074	Units: %Rec			
Analyte	Result	PQL	SPK value	SPK Ref Val	%REC	LowLimit	HighLimit	%RPD	RPDLimit	Qual
Surr: 4-Bromofluorobenzene	1.1		1.000		108	39.1	146			

Sample ID: mb-76742	SampT	уре: МЕ	BLK	Tes	tCode: EF	PA Method	8021B: Volati	les		
Client ID: PBS	Batch	ID: 76 7	742	F	RunNo: 98	8834				
Prep Date: 8/8/2023	Analysis Date: 8/9/2023			SeqNo: 3602075 Unit			Units: %Rec	:		
Analyte	Result	PQL	SPK value	SPK Ref Val	%REC	LowLimit	HighLimit	%RPD	RPDLimit	Qual
Surr: 4-Bromofluorobenzene	11		1 000		106	39.1	146			

Sample ID: 2308466-002ams	Samp	уре: МЅ	3	TestCode: EPA Method 8021B: Volatiles						
Client ID: S-2	Batch ID: BS98834			RunNo: 98834						
Prep Date:	Analysis Date: 8/9/2023			SeqNo: 3602105			Units: mg/K	g		
Analyte	Result	PQL	SPK value	SPK Ref Val	%REC	LowLimit	HighLimit	%RPD	RPDLimit	Qual
Benzene	0.62	0.015	0.5949	0	104	70	130			
Toluene	0.63	0.030	0.5949	0.008329	104	70	130			
Ethylbenzene	0.63	0.030	0.5949	0.007496	104	70	130			
Xylenes, Total	1.9	0.059	1.785	0.04188	106	70	130			

Qualifiers:

- Value exceeds Maximum Contaminant Level.
- D Sample Diluted Due to Matrix
- H Holding times for preparation or analysis exceeded
- ND Not Detected at the Reporting Limit
- PQL Practical Quanitative Limit
- S % Recovery outside of standard limits. If undiluted results may be estimated.
- B Analyte detected in the associated Method Blank
- E Above Quantitation Range/Estimated Value
- J Analyte detected below quantitation limits
- P Sample pH Not In Range
- RL Reporting Limit

Page 10 of 11

Hall Environmental Analysis Laboratory, Inc.

0.64

WO#: **2308466**

0

14-Aug-23

Client: ENSOLUM

Surr: 4-Bromofluorobenzene

Project: Gallegos Canyon 89

Sample ID: 2308466-002ams SampType: MS TestCode: EPA Method 8021B: Volatiles

Client ID: **S-2** Batch ID: **BS98834** RunNo: **98834**

Prep Date: Analysis Date: 8/9/2023 SeqNo: 3602105 Units: mg/Kg

0.5949

Analyte SPK value SPK Ref Val %REC HighLimit %RPD **RPDLimit** Qual Result PQL LowLimit Surr: 4-Bromofluorobenzene 0.64 0.5949 108 39.1 146

Sample ID: 2308466-002amsd SampType: MSD TestCode: EPA Method 8021B: Volatiles Client ID: S-2 Batch ID: **BS98834** RunNo: 98834 Prep Date: Analysis Date: 8/9/2023 SeqNo: 3602106 Units: mg/Kg SPK Ref Val %REC HighLimit %RPD **RPDLimit** Analyte Result PQL SPK value LowLimit Qual Benzene 0.61 0.015 0.5949 103 70 130 0.883 20 Toluene 0.62 0.030 0.5949 0.008329 102 70 130 1.60 20 Ethylbenzene 0.63 0.030 0.5949 0.007496 104 70 130 0.550 20 Xylenes, Total 2.0 0.059 1.785 107 70 130 0.584 20 0.04188

107

39.1

146

0

Qualifiers:

- Value exceeds Maximum Contaminant Level.
- D Sample Diluted Due to Matrix
- H Holding times for preparation or analysis exceeded
- ND Not Detected at the Reporting Limit
- PQL Practical Quanitative Limit
- S % Recovery outside of standard limits. If undiluted results may be estimated.
- B Analyte detected in the associated Method Blank
- E Above Quantitation Range/Estimated Value
- J Analyte detected below quantitation limits
- P Sample pH Not In Range
- RL Reporting Limit

Page 11 of 11

Hall Environmental Analysis Laboratory 4901 Hawkins NE Albuquerque, NM 87109

TEL: 505-345-3975 FAX: 505-345-4107 Website: www.hallenvironmental.com

Sample Log-In Check List

Released to Imaging: 2/2/2024 1:11:07 PM

Client Name:	ENSOLUM	Worl	Order Number	r: 2308466		RcptNo:	1
Received By:	Juan Rojas	8/9/20	23 7:35:00 AM		Hansay		
Completed By:	Juan Rojas	8/9/202	23 7:50:19 AM		Generally		
Reviewed By:	ft 8-9-2						
Chain of Cust	tody						
1. Is Chain of Cu	stody complete?	?		Yes 🗸	No 🗌	Not Present	
2. How was the s	sample delivered	1?		Courier			
Log In							
3. Was an attem	pt made to cool	the samples?		Yes 🗸	No 🗆	NA 🗌	
4. Were all samp	les received at a	a temperature of >0° C	to 6.0°C	Yes 🗹	No 🗌	NA \square	
5. Sample(s) in p	proper container((s)?		Yes 🗹	No 🗌		
6. Sufficient sam	ple volume for in	idicated test(s)?		Yes 🗸	No 🗆		
7. Are samples (e	except VOA and	ONG) properly preserv	red?	Yes 🗹	No 🗌		
8. Was preservat				Yes \square	No 🗹	NA \square	
9. Received at lea	ast 1 vial with he	eadspace <1/4" for AQ	VOA?	Yes	No 🗌	NA 🗹	
10. Were any sam	nple containers r	eceived broken?		Yes	No 🗹		
						# of preserved bottles checked	
11. Does paperwo (Note discrepa	rk match bottle I incies on chain o			Yes 🗸	No 🗔	for pH: (<2 o	r >12 unless noted)
		d on Chain of Custody	?	Yes 🗸	No 🗆	Adjusted?	
13. Is it clear what				Yes 🗹	No 🗌		1 11.1
14. Were all holdir		be met?		Yes 🗹	No 🗆	Checked by:	Just 9/2
Special Handli		•			2		
		epancies with this orde	r?	Yes 🗌	No 🗆	na 🗹	
Person	Notified:		Date				
By Who	om:		Via:	eMail	Phone Fax	In Person	
Regardi	ing:		-				
Client Ir	nstructions:						
16. Additional rea	marks:						
Client m	nissing phone nu	ımber and email addre	ss on COC. JR	8/9/23			
17. Cooler Infor	mation						
Cooler No	Temp °C (Condition Seal Intac	Seal No	Seal Date	Signed By		
1	1.2 Go	ood Yes	Yogi				

Chain-of-Custody Record	urn-Around Time:	TATALACTIC CITY IN THE INTERNAL PROPERTY OF TH
Client: Ensalm	□ Standard ©Rush 8-9-3-3	ANALYSTS LABORATORY
	Project Name:	www.hallenvironmental.com
Mailing Address: Lub & Riv Consul	Gallegos Canyun # 89	4901 Hawkins NE - Albuquerque, NM 87109
Suit A 87410	Project #:	Tel. 505-345-3975 Fax 505-345-4107
Phone #:		Analysis
email or Fax#:	Project Manager:	†⊚ (C
QA/QC Package:	,	B's MS MS
☐ Standard ☐ Level 4 (Full Validation)	h Summes	02IV
:uo	Sampler: / DAport:	7 (1) (1) (2) (1)
□ NELAC □ Other	On Ice: Difes Di No	8/8; 504- 30 (AC
□ EDD (Type)	# of Coolers: 1 0091	(GF) bot line line line line line line line line
	Cooler Temp(Including CF): \.\ +C.\=\.\ \(\Cooler\)	15D estic letho y 83 8 Me 30, 1
		H:80 (N H:80 (
Date Time Matrix Sample Name	# Type 2	808 PP RC (CI, 820
1/8 1110 8 5-1	Moral Pool	
8/8 1105 5 5-2	(Rel)	
814 1110 5 5-3	Cod	
8/8 1115 5 5-4	(not)	
814 120 3 5.5	(Pro)	
8/8 1125 5 5-6	l lod	7
Date: Time: Relinquished by:	Repeived by: Via: Date Time	Remarks:
Date: Time: Relinquished by: 6	Received by: Nia: Date Time	
0(8/V) 182 / Mischal (1) CO)x	1 COUNTY 8/10/23 7:35	e a
16		

District I
1625 N. French Dr., Hobbs, NM 88240
Phone: (575) 393-6161 Fax: (575) 393-0720 District II

811 S. First St., Artesia, NM 88210 Phone:(575) 748-1283 Fax:(575) 748-9720 District III

1000 Rio Brazos Rd., Aztec, NM 87410 Phone:(505) 334-6178 Fax:(505) 334-6170

1220 S. St Francis Dr., Santa Fe, NM 87505 Phone:(505) 476-3470 Fax:(505) 476-3462

State of New Mexico Energy, Minerals and Natural Resources Oil Conservation Division 1220 S. St Francis Dr. **Santa Fe, NM 87505**

CONDITIONS

Action 275880

CONDITIONS

Operator:	OGRID:
Enterprise Field Services, LLC	241602
PO Box 4324	Action Number:
Houston, TX 77210	275880
	Action Type:
	[C-141] Release Corrective Action (C-141)

CONDITIONS

Created By		Condition Date
nvelez	None	2/2/2024