E LINE LEAK Remediation Action Plan

NMOCD Incident No. nAPP2323641677 UL "B", Sec. 20, T17S, R33E 32.82663 -103.68329 Lea County, New Mexico

January 30, 2025



PREPARED ON BEHALF OF

DCP Operating Company, LP 6900 E. Layton Ave, Suite 900 Denver, CO 80237



PREPARED BY

Tasman, Inc. 2620 W. Marland Blvd. Hobbs, NM 88240





January 30, 2025

DCP Operating Company, LP 6900 E. Layton Ave., Suite 900 Denver, Colorado 80237

Attn: Mr. Steve Weathers

Email: stephen.weathers@p66.com

Re: Remediation Action Plan

E Line Leak

UL "M", Section 17, Township 18 South, Range 33 East

Lea County, New Mexico

NMOCD Incident No. nAPP2323641677

Tasman Project No. 6242

Dear Mr. Weathers,

Tasman, Inc. (Tasman) is pleased to submit this Remediation Action Plan for the above referenced site. Site assessment activities were executed in accordance with the New Mexico Oil Conservation Division (NMOCD) regulations concerning the delineation of release of produced water to the environment.

Tasman conducted initial assessment activities, identifying an approximately 36,007 square foot area that had been impacted by the release. The release area was then vertically, and horizontally delineated. Based on laboratory analytical results from soil samples collected during assessment sampling activities, impacted soil within the release area has been or will be delineated to the applicable NMOCD Action Level. Additional project details are provided in the attached Remediation Action Plan.

Tasman appreciates the opportunity to provide environmental services to DCP Operating Company, LP. Should you have any questions or require additional information, please do not hesitate to contact the undersigned.

Sincerely,

Tasman, Inc.

Brett Dennis
Senior Project Manager
bdennis@tasman-geo.com

Kyle Norman
SW Regional Manager
knorman@tasman-geo.com



TABLE OF CONTENTS

1.0	INTRODUCTION	1
	1.1 Site Description	1
	1.2 Cultural Properties and Biological Review	1
	1.3 Release Detail and Initial Response	
2.0	SITE CHARACTERISTICS	
	2.1 Depth to Groundwater	2
	2.2 Karst Potential & Subsurface Mines	
	2.3 Distance to Nearest Potable Water Well	
	2.4 Distance to Nearest Surface Water	
	2.5 100-year Floodplain	
	2.6 Residence, School, Hospital, or Institution	
	2.7 Proximity to Sensitive Receptors and Site Characteristics Summary	
3.0	REMEDIATION ACTION LEVELS	
	3.1 Reclamation Levels	
4.0	RELEASE ASSESSMENT	
	4.1 Soil Sampling Procedures for Laboratory Analysis	5
	4.2 Soil Analytical Methods	
	4.3 Release Area Assessment Data Evaluation	
5.0	PROPOSED REMEDIAL ACTIONS	
	PROPOSED RECLAMATION AND REVEGETATION	6

Figures

Figure 1 – Site Location & Groundwater Map

Figure 2 – Karst Potential & Subsurface Mine Map

Figure 3 – Surface Water Map

Figure 4 – FEMA FIRMete Map

Figure 5 – Delineation Overview Map

Tables

Table 1 – Soil Sample Analytical Summary – Delineation Soil Samples

Appendix A – ARMS Review

Appendix B – CEHMM Correspondence

Appendix C – NMOCD Notifications

Appendix D – Depth to Groundwater Information

Appendix E – Photographic Log

Appendix F – Certified Laboratory Analytical Reports



1.0 INTRODUCTION

Tasman, Inc. (Tasman) is pleased to submit this Remediation Action Plan for the E line Leak(site) on behalf of DCP Operating Company, LP (DCP), documenting the results of field activities conducted in response to a release of produced water to environmental media.

1.1 Site Description

The site is located in Unit Letter "B" of Section 20, Township 17 South, Range 33 East in Lea County, New Mexico. The release occurred from the E Line produced water pipeline. The release occurred on New Mexico State Land Office (NMSLO) property.

1.2 Cultural Properties and Biological Review

Request for the review of archeological data provided from the Archaeological Records Management Section (ARMS) indicates the site is not located within an archeological site. A third party conducted a review of the New Mexico Cultural Resource Information System (NMCIRS) on September 6, 2023 as Activity Number 153862 and performed field investigations on September 12, 2024. Neither desktop or field investigations showed evidence of cultural resources at the site. A copy of the third-party ARMS review cover page is provided in Appendix A and a copy of the NMCRIS Investigation Abstract Form can be provided upon request.

Request for the review of Dunes Sagebrush Lizard (DSL) habitat data provided from the Center for Environmental Health Monitoring and Management (CEHMM) indicates the site is not located within DSL habitat. A copy of the email correspondence is provided in Appendix B.

1.3 Release Detail and Initial Response

On August 23, 2023, the E Line pipeline was discovered by DCP personnel to have failed due to corrosion. On August 24, 2023, DCP provided notice of release to the NMOCD portal and to the NMSLO by email on September 6, 2023. An Initial C-141 was submitted via OCD online portal on August 25, 2023. The release resulted in the loss of approximately 18 barrels (bbls) of produced water to the surrounding environmental media. DCP personnel shut in the pipeline to isolate the release. The line was later repaired and returned to service. No produced water was recovered.

A copy of the NMOCD and NMSLO notifications are provided in Appendix C.



2.0 SITE CHARACTERISTICS

2.1 Depth to Groundwater

Tasman reviewed available depth to groundwater information available through the New Mexico Office of the State Engineer (NMOSE) and the United States Geologic Survey (USGS) for registered water wells within a half-mile radius of the site. The well with available groundwater level data within the NMOCD preferred parameters is located 0.37 miles east of the site, identified as USGS 324913103403501. Depth to groundwater was measured at 193 feet below ground surface (ft bgs) in 2022.

The Site Location & Groundwater Map included as Figure 1 illustrates the location of the registered water wells within the vicinity of the site, and a summary of depth to groundwater information is provided as Appendix D.

2.2 Karst Potential & Subsurface Mines

Tasman utilized the publicly available karst potential map published by the Bureau of Land Management (BLM) Carlsbad Field Office (CFO) to determine the potential for encountering karst formations beneath the site. Review of the BLM CFO karst potential map indicates that the site is not located in an area of high potential to encounter karstic features.

Tasman utilized the USGS Mineral Resources database to determine that there are no subsurface mines beneath or in the vicinity of the site.

Areas of high/critical karst and subsurface mine locations are illustrated on Figure 2.

2.3 Distance to Nearest Potable Water Well

The nearest potable water well is assumed to be USGS 324913103403501, located 0.37 miles from the site. Tasman did not visually confirm the presence of the well. The location of USGS 324913103403501 is shown on the attached Figure 1.



2.4 Distance to Nearest Surface Water

Tasman reviewed aerial imagery and the National Wetland Inventory Map, published by the U.S. Fish and Wildlife Service, for wetlands and surface water in the vicinity of the site. The nearest wetland, a freshwater pond, is located approximately 0.30 miles from the site. The nearest significant surface water was identified as White Lake, located 2.78 miles from the site. The location of the nearest surface water body can be seen on Figures 1 and 3.

2.5 100-year Floodplain

Review of flood map data published by the Federal Emergency Management Agency (FEMA) indicates the site is not located within a 100-year floodplain. A copy of the FEMA FIRMete Map can be found attached as Figure 4.

2.6 Residence, School, Hospital, or Institution

Review of aerial imagery did not show that the site is within 300 feet of an occupied permanent residence, school, hospital, or institution.

2.7 Proximity to Sensitive Receptors and Site Characteristics Summary

The table below denotes if the site is located within the minimum allowable distance from a sensitive receptor, as defined in New Mexico Administrative Code (NMAC) 19.15.29.

Site Characteristics Summary						
Approximate depth to groundwater:	193 1	ft bgs				
Within an area of high karst potential?	☐ Yes	✓ No				
Within 300 ft. of any continuously flowing of significant watercourse?	☐ Yes	☑ No				
Within 200 ft. of any lakebed, sinkhole, or playa lake?	☐ Yes	☑ No				
Within 300 ft. of an occupied permanent residence, school, hospital, or institution?	☐ Yes	☑ No				
Within 500 ft. of a spring or private, domestic fresh water well?	☐ Yes	☑ No				
Within 1,000 ft. of any fresh water well?	☐ Yes	☑ No				
Within the incorporated municipal boundaries or within a municipal well field?	☐ Yes	☑ No				
Within 300 ft. of a wetland?	☐ Yes	☑ No				
Within the area overlying a subsurface mine?	☐ Yes	☑ No				
Within an unstable area?	☐ Yes	☑ No				
Within a 100-year floodplain?	☐ Yes	☑ No				



3.0 REMEDIATION ACTION LEVELS

NMOCD assessment and cleanup levels for hydrocarbon and produced water releases are based on depth to groundwater and proximity to sensitive receptors as established in NMAC 19.15.29. Based on site characteristics described in Section 2.0, the NMOCD Action Levels for a site with a depth to groundwater of greater than 100 feet bgs were utilized; these Action Levels are as follows:

Constituent	Remediation Action Level
Chloride	20,000 mg/kg
TPH (GRO+DRO+MRO)	2,500 mg/kg
TPH (GRO+DRO)	1,000 mg/kg
BTEX	50 mg/kg
Benzene	10 mg/kg

 $\mathsf{TPH}-\mathsf{total}\ \mathsf{petroleum}\ \mathsf{hydrocarbons}$

DRO – diesel range organics

BTEX – benzene, toluene, ethylbenzene, total xylenes

GRO – gasoline range organics MRO – motor/lube oil range organics

mg/kg – milligrams per kilogram

3.1 Reclamation Levels

NMAC 19.15.29.13(D) codifies, and the *Procedures for Implementation of the Spill Rule*, dated September 6, 2019, clarifies that the top four feet of the remediated area should be non-waste containing. Therefore, the NMOCD Reclamation Standards are applied to the top four feet of any area impacted by a release that is not located within an active production facility. NMOCD Reclamation Standards are as follows:

Constituent	Reclamation Standard
Chloride	600 mg/kg
TPH (GRO+DRO+MRO)	100 mg/kg
BTEX	50 mg/kg
Benzene	10 mg/kg

4.0 RELEASE ASSESSMENT

On August 23, 2023, Tasman was retained by DCP to respond to a release of produced water at the site. Initial observations indicated a release area of approximately 36,007 square feet (ft²). A photographic log of the release area is included as Appendix E. Three soil borings (HA-1 through HA-3) were advanced by hand auger. The collected samples were field screened using a photoionization detector for the presence of volatile organic compounds and field titration kit for chlorides. See Table 1 for the field screening results.



On October 29 through 31, 2024, Tasman advanced 14 delineation trenches using machinal equipment, referred to as verticals (V-1 through V-14), to delineate the release area. Verticals were advanced to depths ranging from 2 ft bgs to 8 ft bgs.

The attached Figure 5 illustrates the observed release and location of soil sample locations.

4.1 Soil Sampling Procedures for Laboratory Analysis

The collection of soil samples for laboratory analysis was conducted in accordance with NMOCD criteria and generally approved industry standards. Collected soil samples were placed in laboratory provided containers, properly labeled, and preserved on ice pending delivery under a chain of custody form to Cardinal Laboratory in Hobbs, New Mexico.

4.2 Soil Analytical Methods

Each soil sample was analyzed using Environmental Protection Agency (EPA) methods or other NMOCD-approved methods. Laboratory analytical methods are as follows:

- Chloride EPA Method SM4500.
- Total Petroleum Hydrocarbons (TPH) gasoline, diesel, and motor/lube oil range organics (GRO+DRO+MRO) EPA Method 8015M Extended.
- Benzene, toluene, ethylbenzene, and total xylenes (BTEX) EPA Method 8021B.

4.3 Release Area Assessment Data Evaluation

Concentrations of total TPH were detected above Remediation levels in the soil samples collected from verticals V-1 at 0-0.5 ft bgs (22,640 mg/kg) and 2 ft bgs (1,242 mg/kg), V-2 at 0-0.5 ft bgs (12,140 mg/kg) and 2 ft bgs (1,490 mg/kg), V-4 @ 0-0.5 ft bgs (177 mg/kg), and V-13 at 0-0.5 ft bgs (970 mg/kg). The remaining samples did not show any detectable amounts of TPH. It should be noted that samples were incorrectly designated as composite samples on the laboratory chain of custody form.

Concentrations of chlorides were detected above Remediation levels in the soil samples collected from vertical V-1 at 0-0.5 ft bgs (6,240 mg/kg) and 2 ft bgs (656 mg/kg) and V-2 at 0-0.5 ft bgs (1,390 mg/kg). The remaining samples exhibited concentrations ranging from 16.0 mg/kg to 560 mg/kg.

Concentrations of BTEX were not detected above the laboratory reported detection limit in any of the collected soil samples.



Analytical results are summarized on Table 1 and laboratory analytical results are included as Appendix F.

5.0 PROPOSED REMEDIAL ACTIONS

Tasman proposes to remediate the site using physical removal of soil within the delineated area of the release. The area surrounding vertical V-1 and V-2 will be excavated to a depth of 4-6 ft bgs and the area surrounding V-4 and V-13 will be excavated to a depth of approximately 2 ft bgs. Excavated soil will be staged on-site atop a polyethylene liner pending transportation under manifest to an NMOCD approved disposal facility.

Once field data indicates that the release area has been remediated to NMOCD Remediation Levels established in Section 3.0, Tasman will collect five-point confirmation samples from the base and sidewalls of the excavation. The collected confirmation soil samples will represent an area no greater than 400 ft². Confirmation sampling activities and laboratory analysis will be conducted as described in Sections 4.1 and 4.2.

6.0 PROPOSED RECLAMATION AND REVEGETATION

Upon receipt of confirmation samples that indicate remediation objectives have been met, areas affected by the release and associated remediation activities will be restored to the condition which existed prior to the release to the maximum extent possible. Excavated areas will be backfilled with non-impacted "like" material and contoured and/or compacted to achieve erosion control, stability, and preservation of surface water flow to the extent practicable.

Review of the USGS Web Soil Survey indicates that the site consists primarily of Kimbrough gravely loam to a depth of 10 inches, at which point cemented materials are expected to be encountered. Tasman proposes to seed the site using the NMSLO Course Mix in accordance with the USGS Web Soil Survey Characterization.



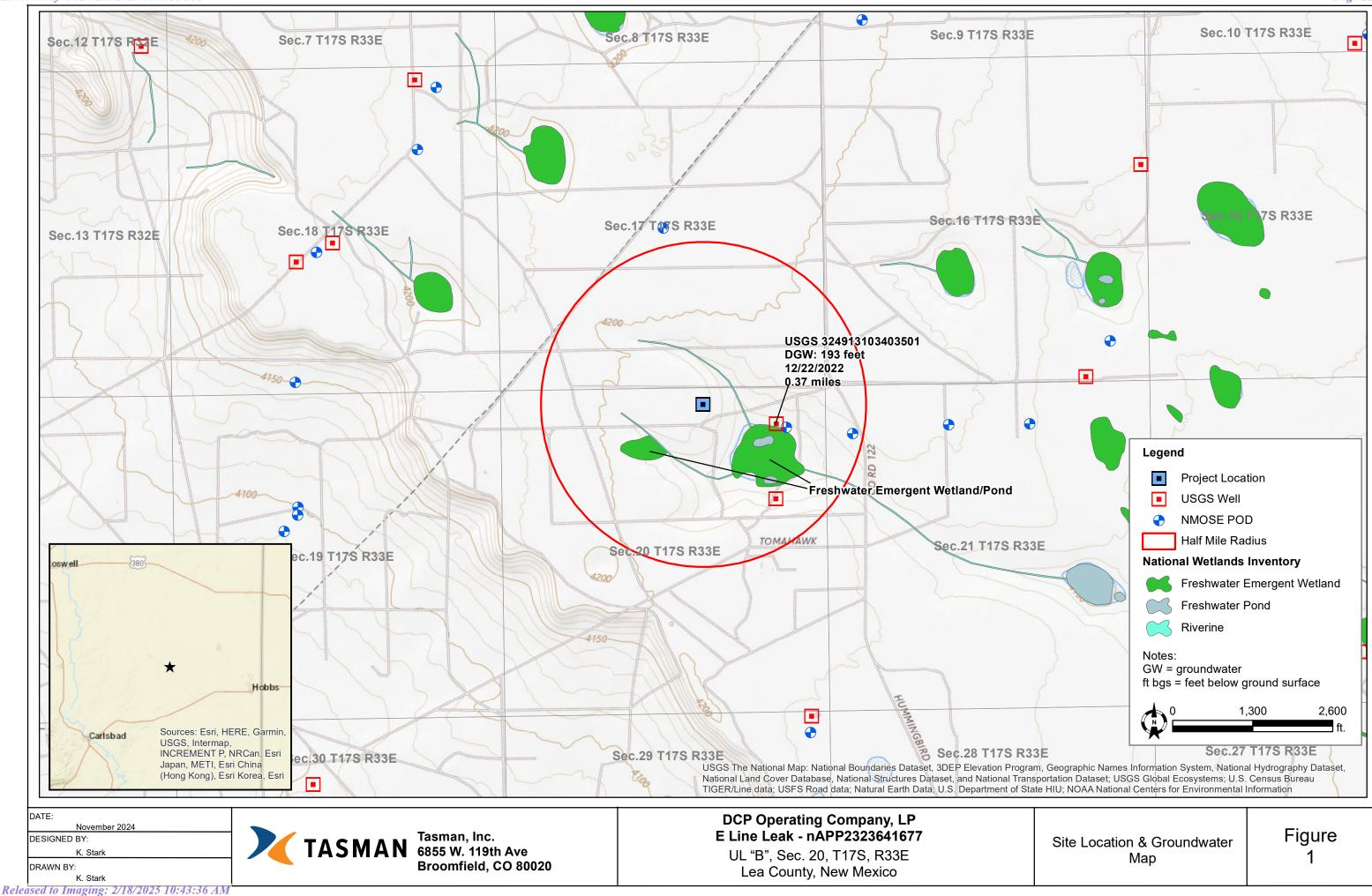
NMSLO COURSE MIX					
Common Name	PLS/acre				
Sand Bluestem	2.0				
Sideoats Grama	2.0				
Blue Grama	1.5				
Little Bluestem	1.5				
Sand Dropseed	1.0				
Plains Bristlegrass	0.75				
Parry Penstemon	1.0				
Desert Globemallow	1.0				
White Prairieclover	0.5				
Sulfur Buckwheat	0.5				
Fourwing Saltbush	1.0				
Skunkbush Sumac	1.0				
Common Winterfat	1.0				
Fringed Sagewort	0.5				

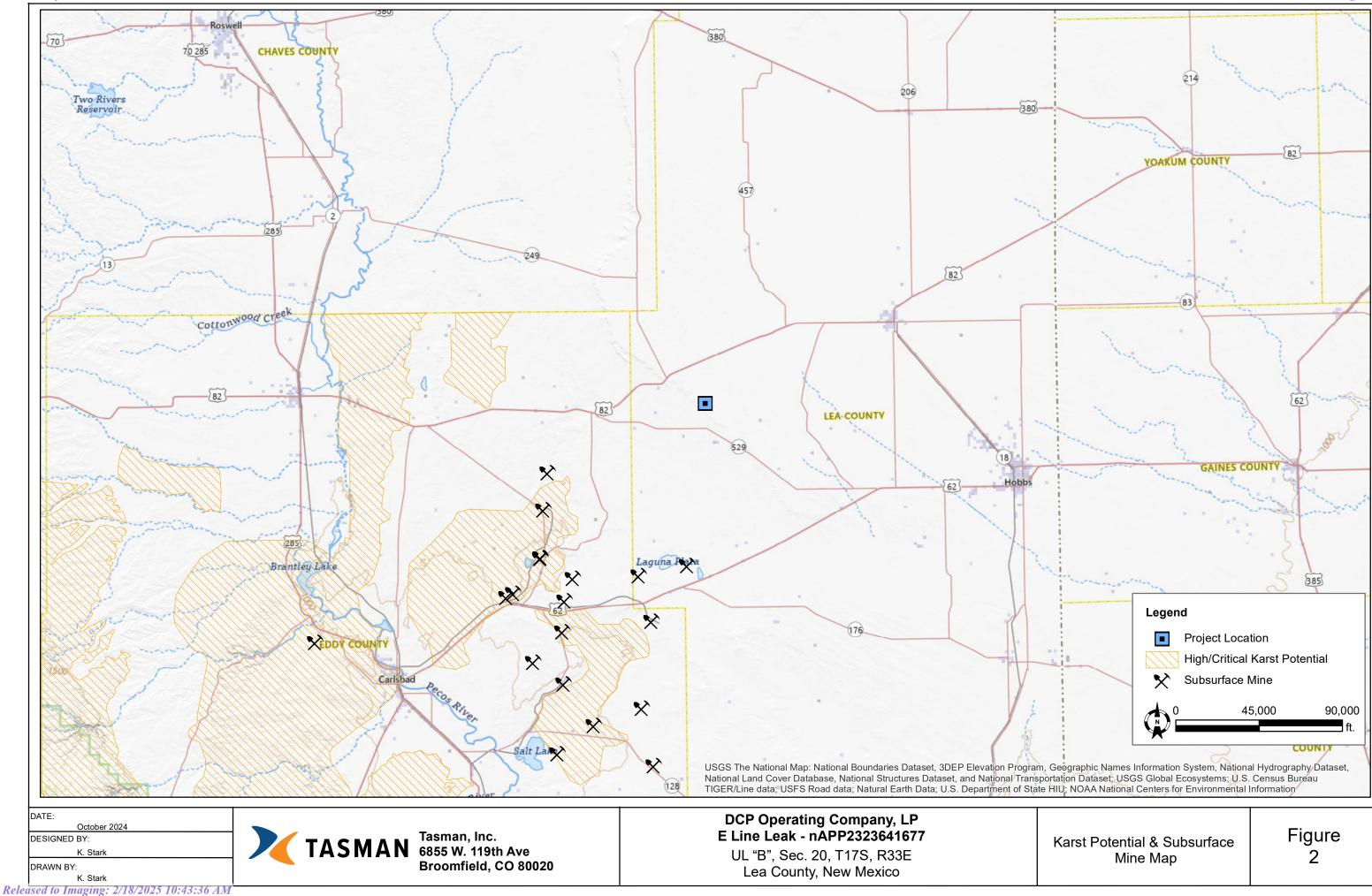
PLS = pure live seed

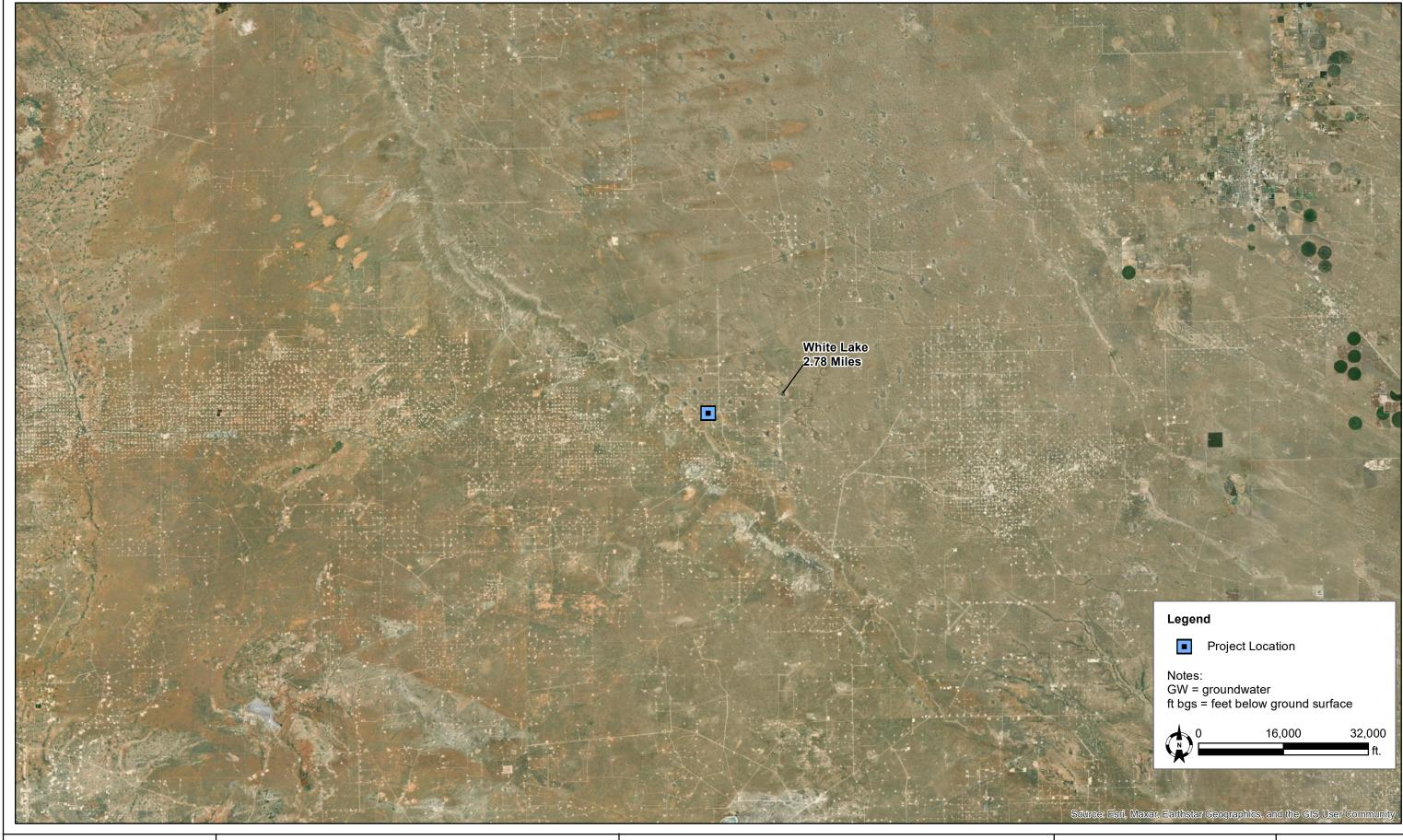
Prior to seed application, the disturbed soil will be prepped using a disced plow or like. The seed mix will then be broadcast at a rate two times the suggested amount to ensure the greatest likelihood for sufficient germination. The seed will be "set" using mechanical means (e.g., screen or disc harrow) following the seeding event.

Once per quarter DCP will arrange for the site to be inspected for vegetative growth and the presence of noxious and/or invasive weeds. If weeds are observed, DCP will arrange for the reclaimed areas to be appropriately treated for the undesired species. The monitoring period will continue until uniform vegetative cover has been established that reflects a life-form ratio of plus or minus fifty percent of pre-disturbance levels and a total percent plant cover of at least seventy percent of pre-disturbance levels, excluding noxious weeds (NMAC 19.15.29.13(D)(3)).

Figures







DATE:

October 2024

DESIGNED BY:

K. Stark

DRAWN BY:

K. Stark

Released to Imaging: 2/18/2025 10:43:36 AM

TASMAN Tasman, Inc. 6855 W. 119th Ave Broomfield, CO 80020

DCP Operating Company, LP E Line Leak - nAPP2323641677 UL "B", Sec. 20, T17S, R33E Lea County, New Mexico

Surface Water Map

Figure 3

National Flood Hazard Layer FIRMette




Without Base Flood Elevation (BFE) With BFE or Depth Zone AE, AO, AH, VE, AR SPECIAL FLOOD HAZARD AREAS Regulatory Floodway of 1% annual chance flood with average **Future Conditions 1% Annual** Chance Flood Hazard Zone X Area with Reduced Flood Risk due to Levee. See Notes. Zone X OTHER AREAS OF Area with Flood Risk due to Levee Zone D FLOOD HAZARD NO SCREEN Area of Minimal Flood Hazard Zone X Effective LOMRs OTHER AREAS GENERAL - - - Channel, Culvert, or Storm Sewer STRUCTURES | LILLIL Levee, Dike, or Floodwall 20.2 Cross Sections with 1% Annual Chance 17.5 Water Surface Elevation **Coastal Transect** Base Flood Elevation Line (BFE) Limit of Study Jurisdiction Boundary -- Coastal Transect Baseline OTHER **Profile Baseline FEATURES** Hydrographic Feature Digital Data Available No Digital Data Available MAP PANELS Unmapped

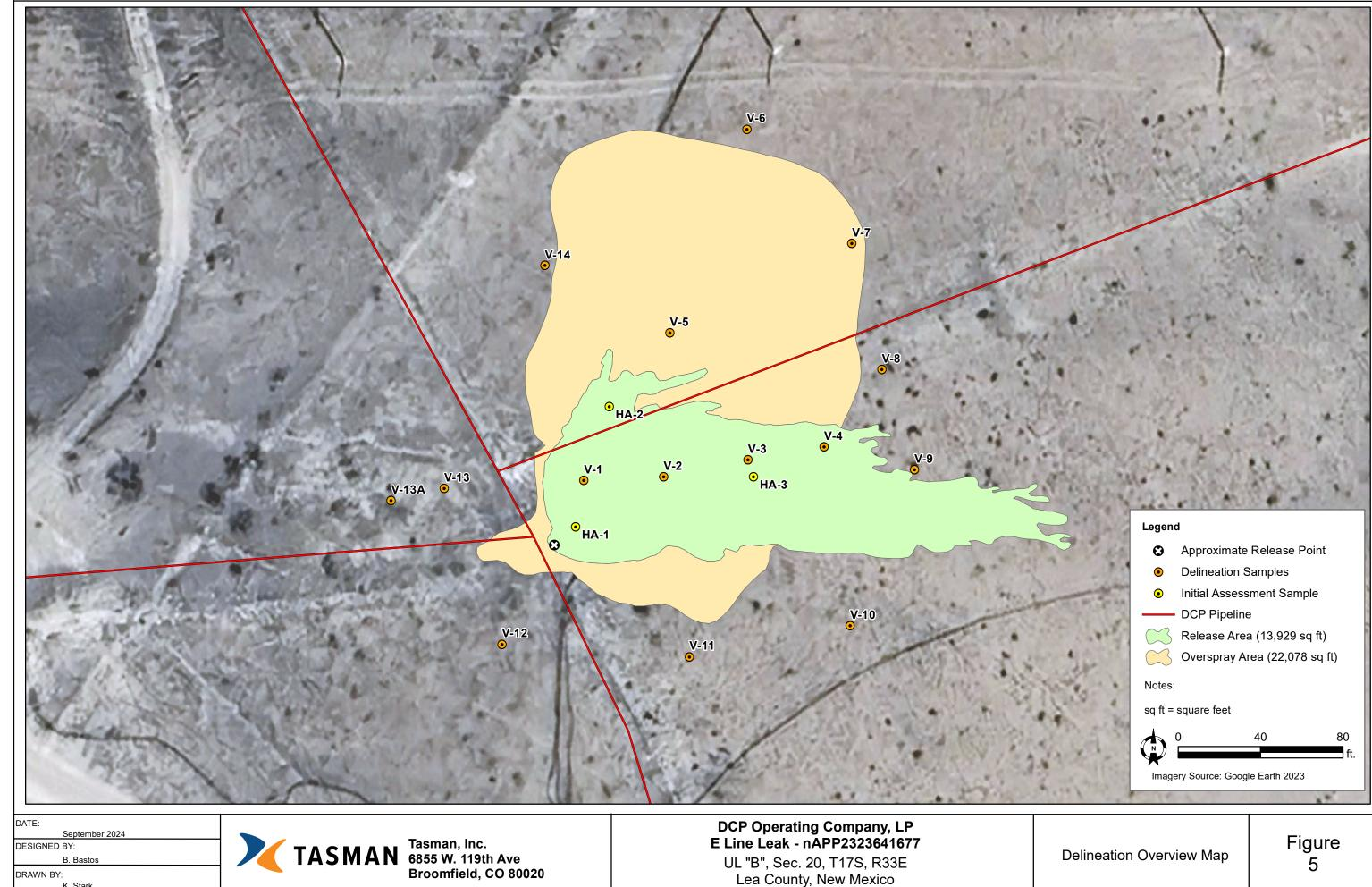
0.2% Annual Chance Flood Hazard, Areas depth less than one foot or with drainage areas of less than one square mile Zone X Area of Undetermined Flood Hazard Zone D The pin displayed on the map is an approximate point selected by the user and does not represent an authoritative property location.

This map complies with FEMA's standards for the use of digital flood maps if it is not void as described below. The basemap shown complies with FEMA's basemap accuracy standards

The flood hazard information is derived directly from the authoritative NFHL web services provided by FEMA. This map was exported on 10/29/2024 at 3:13 PM and does not reflect changes or amendments subsequent to this date and time. The NFHL and effective information may change or become superseded by new data over time.

This map image is void if the one or more of the following map elements do not appear: basemap imagery, flood zone labels, legend, scale bar, map creation date, community identifiers, FIRM panel number, and FIRM effective date. Map images for unmapped and unmodernized areas cannot be used for regulatory purposes.





Released to Imaging: 2/18/2025 10:43:36 AM

Table

TABLE 1 SOIL ANALYTICAL SUMMARY DCP Operating Company, LP E Line Leak - nAPP2323641677

Sample ID	Sample	Sample Date	Soil	PID	Field Chloride	Benzene	Total BTEX ¹		TPH ² (mg/kg)		Chloride ³
Jampie ID	Depth (bgs)	Janipie Date	Status	(ppm)	(mg/kg)	(mg/kg)	(mg/kg)	GRO	DRO	MRO	TOTAL	(mg/kg)
						te Assessment S						
HA-1	0-0.5'	8/23/2023	In-Situ	>5,000	1,043							
HA-2	0-0.5'	8/23/2023	In-Situ	3,863	1,682							
HA-3	0-0.5'	8/23/2023	In-Situ	4,662	588							
						Delineation Soi						
	0-0.5'	10/29/2024	In-Situ	0.5	4,529	<0.050	<0.300	<50.0	17,800	4,840	22,640	6,240
V-1	2' 4'		In-Situ In-Situ	3.0	673 198	<0.050	<0.300	<10.0	955	287	1,242	656
	6'	11/7/2024	In-Situ In-Situ	0.3	198	<0.050	<0.300	<10.0	<10.0	<10.0	<10.0	80.0
	0-0.5' 2'	10/29/2024	In-Situ	0.3	1,957	<0.050	<0.300	<10.0	9,640	2,500	12,140 1,490	1,390
V-2	4'		In-Situ In-Situ	0.3	655 112	<0.050	<0.300	<10.0	1,110	380		560
	6'	11/8/2024	In-Situ	0.5	90	<0.050	<0.300	<10.0	<10.0	<10.0	<10.0	32.0
	0-0.5'		In-Situ	0.4	291	<0.050	<0.300	<10.0	548	299	847	96.0
	2'	1 1	In-Situ	0.4	144	<0.050	<0.300	<10.0	<10.0	<10.0	<10.0	144
V-3	3'	10/29/2024	In-Situ	0.7	227							
• •	4'	10,23,2024	In-Situ	0.3	209							
	6'	1 1	In-Situ	0.6	142	<0.050	<0.300	<10.0	<10.0	<10.0	<10.0	96.0
	0-0.5'		In-Situ	0.4	117	<0.050	<0.300	<10.0	109	67.9	177	32.0
	2'	1	In-Situ	0.4	143	<0.050	<0.300	<10.0	<10.0	<10.0	<10.0	112
V-4	4'	10/30/2024	In-Situ	0.7	151							
	6'	1 1	In-Situ	0.2	139	<0.050	<0.300	<10.0	<10.0	<10.0	<10.0	64.0
	0-0.5'		In-Situ	0.2	113	<0.050	<0.300	<10.0	<10.0	<10.0	<10.0	16.0
V-5	2'	10/30/2024	In-Situ	0.2	235	<0.050	<0.300	<10.0	<10.0	<10.0	<10.0	160
	0-0.5'		In-Situ	0.4	118	<0.050	<0.300	<10.0	<10.0	<10.0	<10.0	16.0
V-6	2'	10/30/2024	In-Situ	0.4	222	<0.050	<0.300	<10.0	<10.0	<10.0	<10.0	64.0
	0-0.5'		In-Situ	0.2	117	<0.050	<0.300	<10.0	<10.0	<10.0	<10.0	16.0
V-7	2'	10/30/2024	In-Situ	0.3	148	<0.050	<0.300	<10.0	<10.0	<10.0	<10.0	64.0
	4'	,,	In-Situ	0.7	148	<0.050	<0.300	<10.0	<10.0	<10.0	<10.0	80.0
	0-0.5'		In-Situ	0.1	141	<0.050	<0.300	<10.0	<10.0	<10.0	<10.0	32.0
	2'	1 1	In-Situ	0.5	203							
V-8	4'	10/31/2024	In-Situ	0.7	282	<0.050	<0.300	<10.0	<10.0	<10.0	<10.0	208
	6'	1	In-Situ	0.3	167							
	8'	1 1	In-Situ	0.3	141	<0.050	<0.300	<10.0	<10.0	<10.0	<10.0	80.0
	0-0.5'		In-Situ	0.4	287	<0.050	<0.300	<10.0	<10.0	<10.0	<10.0	96.0
V-9	2'	10/31/2024	In-Situ	0.1	300	<0.050	<0.300	<10.0	<10.0	<10.0	<10.0	192
	4'	1 '' ' 1	In-Situ	0.2	211	<0.050	<0.300	<10.0	<10.0	<10.0	<10.0	160
	0-0.5'		In-Situ	0.4	116	<0.050	<0.300	<10.0	<10.0	<10.0	<10.0	32.0
	2'	i i	In-Situ	0.1	150							
V-10	4'	10/31/2024	In-Situ	0.1	176	<0.050	<0.300	<10.0	<10.0	<10.0	<10.0	112
	6'	1	In-Situ	0.5	168							
	8'	1 1	In-Situ	0.3	225	<0.050	<0.300	<10.0	<10.0	<10.0	<10.0	96.0
V/ 11	0-0.5'	10/21/2024	In-Situ	0.1	117	<0.050	<0.300	<10.0	<10.0	<10.0	<10.0	16.0
V-11	2'	10/31/2024	In-Situ	0.1	243	<0.050	<0.300	<10.0	<10.0	<10.0	<10.0	96.0
V 42	0-0.5'	40/24/2021	In-Situ	0.6	113	<0.050	<0.300	<10.0	<10.0	<10.0	<10.0	32.0
V-12	2'	10/31/2024	In-Situ	0.5	200	<0.050	<0.300	<10.0	<10.0	<10.0	<10.0	192
V 42	0-0.5'	40/24/2021	In-Situ	0.4	233	<0.050	<0.300	<10.0	544	426	970	96.0
V-13	2'	10/31/2024	In-Situ	0.5	263	<0.050	<0.300	<10.0	<10.0	<10.0	<10.0	256
	0-0.5'	i	In-Situ	0.0	87							
	2'		In-Situ	0.0	117							
V-13A	4'	11/7/2024	In-Situ	0.0	226	<0.050	<0.300	<10.0	<10.0	<10.0	<10.0	208
	6'	1 ' 1	In-Situ	0.0	170							
	8'	1 1	In-Situ	0.0	178	<0.050	<0.300	<10.0	<10.0	<10.0	<10.0	160
	0-0.5'	40/24/2021	In-Situ	0.7	169	<0.050	<0.300	<10.0	<10.0	<10.0	<10.0	<16.0
V-14	2'	10/31/2024	In-Situ	0.7	203	<0.050	<0.300	<10.0	<10.0	<10.0	<10.0	144
				N/A	N/A		50				100	600
	NINAOCD A	tion Levels ⁴		N/A	N/A	10	50	1,0	000	N/A	2,500	20,000

1. BTEX = Benzene, toluene, ethylbenzene, and total xylenes by EPA method 8021B

2. TPH = Total petroleum hydrocarbons analyzed by method EPA 8015M (GRO/DRO/MRO)

3. Chloride - Analyzed by EPA method SM4500

4. New Mexico Oil Conservation Division (NMOCD) Remediation and Delineation Standards (NMAC 19.15.29.12(N)) MRO = Motor/lube oil range organics

* = Denotes discrete/grab sample. All other samples are five-point composites

N/A = Not applicable

Bold values denote concentrations above laboratory RDL Red values denote concentrations above NMOCD Action Levels BGS = Below ground surface

GRO = Gasoline range organics

DRO = Diesel range organics

PID = Photoionization detector

--- = Sample was not analyzed for this analyte

<RDL = The analyte was not detected above the laboratory reported detection limit (RDL)

Appendix A – ARMS Review

NMCRIS Investigation Abstract Form (NIAF)

NMCRIS Activity No. 153862 Registration						
Lead Agency: New M	exico State Land Office					
Performing Agency:	SWCA Environmental Consultants					
	78689 Phase 5					
Performing Agency R	Report No: 23-645					
Report Recipient (You	ur Client): DCP Operating Compar	ny, LP				
Activity Types:	☐ Research Design ✓ Archae	eological Survey/Inventory				
	☐ Architectural Survey/Inventory	☐ Test Excavation ☐ Monitoring				
	☐ Collections/Non-Field Study	☐ Compliance Decision				
	☐ Literature Review Overview	☐ Excavation ☐ Ethnographic Study				
	☐ Resource/Property Visit	☐ Historic Structures Report				
	☐ Other:					
Total Survey Acreage:	3.63					
						
Total Tribal Acreage:	0.00					

Total Resources Visited: 0

Appendix B – CEHMM Correspondence

Appendix C – NMOCD Notifications

Kyle Norman

From: Ryan Schmidt <ryan.schmidt@cehmm.org>
Sent: Friday, September 20, 2024 7:58 AM

To: Kyle Norman

Cc: Matt Mathis; Weathers, Stephen; Cook, John W; Brett Dennis

Subject: Re: Phillips 66 Pipeline Leaks/DSL Habitat Look Up

Good morning Kyle,

Here is what we found while reviewing each line:

- M0-2449_B-10 Line Leak
 - Not in DSL habitat
- R1-4786_O-1 Line Leak
 - o Spill is in suitable DSL habitat
- R1-8271_A-2-3-5 Ext 2 Line Leak (5.1.23)
 - Not in DSL habitat
- R3-7364_11-6-0-7 Line Leak (5.24.23)
 - Not in DSL habitat
- R2-2670_M-28 Line Leak (7.11.2023)
 - Spill is in potentially suitable DSL habitat
- R1-5310_B Line Leak (8.7.23)
 - Not in DSL habitat
- R1-4320_E Line Leak (8.23.23)
 - o Not in DSL habitat
- R1-8008_A-2-3-7 Ext Line Leak
 - o Not in DSL habitat
- M1-3565_D Ext 3 Line Leak
 - o Not in DSL habitat

Best regards,

Ryan Schmidt

Operations Manager O: (575) 885-3700 C: (575) 607-5253



From: Kyle Norman < knorman@tasman-geo.com>

Sent: Wednesday, September 18, 2024 10:45 AM

To: Ryan Schmidt < ryan.schmidt@cehmm.org>

Cc: Matt Mathis <matt.mathis@cehmm.org>; Weathers, Stephen <Stephen.Weathers@p66.com>; Cook, John W <John.W.Cook2@p66.com>; Brett Dennis
 <bdennis@tasman-geo.com>

Subject: Phillips 66 Pipeline Leaks/DSL Habitat Look Up

Good morning, Ryan,

Please see the attached kmz of the four sites below. They are all pipeline releases on Phillips 66 pipelines. Can you please let us know if they are in the DSL habitat.

M0-2449_B-10 Line Leak GPS: 32.478108, -103.253234

R1-4786_O-1 Line Leak GPS: 32.78793, -103.81779

R1-8271_A-2-3-5 Ext 2 Line Leak (5.1.23) GPS: 32.82257, -103.47281

R3-7364_11-6-0-7 Line Leak (5.24.23) GPS: 32.872092, -103.347754

R2-2670_M-28 Line Leak (7.11.2023) GPS: 32.697537, -103.99317 R1-5310_B Line Leak (8.7.23) GPS: 32.799148, -103.437051

R1-4320 E Line Leak (8.23.23) GPS: 32.82663, -103.68329

R1-8008 A-2-3-7 Ext Line Leak GPS: 32.81748, -103.49475

M1-3565 D Ext 3 Line Leak GPS: 32.51524, -103.32485

Please let me know if you have any questions.

Thank you

Kyle Norman SW Regional Manager

Tasman, Inc. C: 575-318-5017 knorman@tasman-geo.com www.tasman-geo.com



Celebrating 15 Years!

District I
1625 N. French Dr., Hobbs, NM 88240
Phone:(575) 393-6161 Fax:(575) 393-0720

District II 811 S. First St., Artesia, NM 88210 Phone:(575) 748-1283 Fax:(575) 748-9720

District III 1000 Rio Brazos Rd., Aztec, NM 87410 Phone:(505) 334-6178 Fax:(505) 334-6170

1220 S. St Francis Dr., Santa Fe, NM 87505 Phone:(505) 476-3470 Fax:(505) 476-3462

State of New Mexico Energy, Minerals and Natural Resources Oil Conservation Division 1220 S. St Francis Dr. **Santa Fe, NM 87505**

QUESTIONS

Action 257245

QUESTIONS

Operator:	OGRID:		
DCP OPERATING COMPANY, LP	36785		
6900 E. Layton Ave	Action Number:		
Denver, CO 80237	257245		
	Action Type:		
	[NOTIFY] Notification Of Release (NOR)		

QUESTIONS

Location of Release Source				
Please answer all the questions in this group.				
Site Name	E Line Leak			
Date Release Discovered	08/23/2023			
Surface Owner	State			

Incident Details						
Please answer all the questions in this group.						
Incident Type	Blow Out					
Did this release result in a fire or is the result of a fire	No					
Has this release reached or does it have a reasonable probability of reaching a watercourse	No					
Has this release endangered or does it have a reasonable probability of endangering public health	No					
Has this release substantially damaged or will it substantially damage property or the environment	No					
Is this release of a volume that is or may with reasonable probability be detrimental to fresh water	No					

Nature and Volume of Release							
Material(s) released, please answer all that apply below. Any calculations or specific justifications for the volumes provided should be attached to the follow-up C-141 submission.							
Crude Oil Released (bbls) Details	Not answered.						
Produced Water Released (bbls) Details	Cause: Blow Out Pipeline (Any) Produced Water Released: 17 BBL Recovered: 0 BBL Lost: 17 BBL.						
Is the concentration of dissolved chloride in the produced water >10,000 mg/l	No						
Condensate Released (bbls) Details	Not answered.						
Natural Gas Vented (Mcf) Details	Cause: Blow Out Pipeline (Any) Natural Gas Vented Released: 48 Mcf Recovered: 0 Mcf Lost: 48 Mcf.						
Natural Gas Flared (Mcf) Details	Not answered.						
Other Released Details	Not answered.						
Are there additional details for the questions above (i.e. any answer containing Other, Specify, Unknown, and/or Fire, or any negative lost amounts)	Not answered.						

District I 1625 N. French Dr., Hobbs, NM 88240 Phone: (575) 393-6161 Fax: (575) 393-0720 District II

811 S. First St., Artesia, NM 88210 Phone:(575) 748-1283 Fax:(575) 748-9720 District III

1000 Rio Brazos Rd., Aztec, NM 87410 Phone:(505) 334-6178 Fax:(505) 334-6170 1220 S. St Francis Dr., Santa Fe, NM 87505 Phone:(505) 476-3470 Fax:(505) 476-3462

State of New Mexico Energy, Minerals and Natural Resources Oil Conservation Division 1220 S. St Francis Dr. **Santa Fe, NM 87505**

QUESTIONS, Page 2

Action 257245

OI IECT		/	/\
QUEST	11 1145	ICONTINI	IEC I

Operator:	OGRID:
DCP OPERATING COMPANY, LP	36785
6900 E. Layton Ave	Action Number:
Denver, CO 80237	257245
l l	Action Type:
	[NOTIFY] Notification Of Release (NOR)

QUESTIONS

Nature and Volume of Release (continued)	
Is this a gas only submission (i.e. only significant Mcf values reported)	No, according to supplied volumes this does not appear to be a "gas only" report.
Was this a major release as defined by 19.15.29.7(A) NMAC	No, minor release.
Reasons why this would be considered a submission for a notification of a major release	
If YES, was immediate notice given to the OCD, by whom	Not answered.
If YES, was immediate notice given to the OCD, to whom	Not answered.
If YES, was immediate notice given to the OCD, when	Not answered.
If YES, was immediate notice given to the OCD, by what means (phone, email, etc.)	Not answered.
With the implementation of the 19.15.27 NMAC (05/25/2021), venting and/or flaring of natural gas (i.e	e. gas only) are to be submitted on the C-129 form.

Initial Response				
The responsible party must undertake the following actions immediately unless they could create a safety hazard that would result in injury.				
The source of the release has been stopped	True			
The impacted area has been secured to protect human health and the environment	True			
Released materials have been contained via the use of berms or dikes, absorbent pads, or other containment devices	True			
All free liquids and recoverable materials have been removed and managed appropriately	True			
If all the actions described above have not been undertaken, explain why	Not answered.			

Per 19.15.29.8 B. (4) NMAC the responsible party may commence remediation immediately after discovery of a release. If remediation has begun, please prepare and attach a narrative of actions to date in the follow-up C-141 submission. If remedial efforts have been successfully completed or if the release occurred within a lined containment area (see 19.15.29.11(A)(5)(a) NMAC), please prepare and attach all information needed for closure evaluation in the follow-up C-141 submission.

District I
1625 N. French Dr., Hobbs, NM 88240
Phone:(575) 393-6161 Fax:(575) 393-0720

District II 811 S. First St., Artesia, NM 88210 Phone:(575) 748-1283 Fax:(575) 748-9720

District III 1000 Rio Brazos Rd., Aztec, NM 87410 Phone:(505) 334-6178 Fax:(505) 334-6170

1220 S. St Francis Dr., Santa Fe, NM 87505 Phone:(505) 476-3470 Fax:(505) 476-3462

State of New Mexico Energy, Minerals and Natural Resources Oil Conservation Division 1220 S. St Francis Dr. **Santa Fe, NM 87505**

ACKNOWLEDGMENTS

Action 257245

ACKNOWLEDGMENTS

Operator:	OGRID:
DCP OPERATING COMPANY, LP	36785
6900 E. Layton Ave	Action Number:
Denver, CO 80237	257245
	Action Type:
	[NOTIFY] Notification Of Release (NOR)

ACKNOWLEDGMENTS

V	I acknowledge that I am authorized to submit notification of a releases on behalf of my operator.
~	I acknowledge that upon submitting this application, I will be creating a new incident file (assigned to my operator) to track the notification(s) and corrective action(s) for a release, pursuant to NMAC 19.15.29.
~	I acknowledge that creating a new incident file will require my operator to file subsequent submission(s) of form "C-141, Application for administrative approval of a release notification and corrective action", pursuant to NMAC 19.15.29.
~	I hereby certify that the information given above is true and complete to the best of my knowledge and understand that pursuant to OCD rules and regulations all operators are required to report and/or file certain release notifications and perform corrective actions for releases which may endanger public health or the environment.
~	I acknowledge the fact that the acceptance of a C-141 report by the OCD does not relieve the operator of liability should their operations have failed to adequately investigate and remediate contamination that pose a threat to groundwater, surface water, human health or the environment.
~	I acknowledge the fact that, in addition, OCD acceptance of a C-141 report does not relieve the operator of responsibility for compliance with any other federal, state, or local laws and/or regulations.

District I
1625 N. French Dr., Hobbs, NM 88240
Phone:(575) 393-6161 Fax:(575) 393-0720

District II

811 S. First St., Artesia, NM 88210 Phone:(575) 748-1283 Fax:(575) 748-9720 District III

1000 Rio Brazos Rd., Aztec, NM 87410 Phone:(505) 334-6178 Fax:(505) 334-6170

1220 S. St Francis Dr., Santa Fe, NM 87505 Phone:(505) 476-3470 Fax:(505) 476-3462

State of New Mexico Energy, Minerals and Natural Resources Oil Conservation Division 1220 S. St Francis Dr. **Santa Fe, NM 87505**

CONDITIONS

Action 257245

CONDITIONS

Operator:	OGRID:
DCP OPERATING COMPANY, LP	36785
6900 E. Layton Ave	Action Number:
Denver, CO 80237	257245
	Action Type:
	[NOTIFY] Notification Of Release (NOR)

CONDITIONS

Created By	Condition	Condition Date
knorman	When submitting future reports regarding this release, please submit the calculations used or specific justification for the volumes reported on the initial C-141.	8/24/2023

District I
1625 N. French Dr., Hobbs, NM 88240
District II
811 S. First St., Artesia, NM 88210
District III
1000 Rio Brazos Road, Aztec, NM 87410
District IV
1220 S. St. Francis Dr., Santa Fe, NM 87505

Responsible Party DCP Operating Company, LP

State of New Mexico Energy Minerals and Natural Resources Department

Oil Conservation Division 1220 South St. Francis Dr. Santa Fe, NM 87505 Form C-141 Revised August 24, 2018 Submit to appropriate OCD District office

Incident ID	nAPP2323641677
District RP	
Facility ID	
Application ID	

Release Notification

Responsible Party

OGRID 36785

Contact Name Raymond Smalts		Contact Telephone 575-234-6405						
Contact email Raymond.A.Smalts@p66.com		Incident # (assigned by OCD)						
Contact mailing a	ddress	5301 Sierra	Vista Drive		Carlsbad, N	NM 88220		
			Location	of R	delease So	ource		
Latitude 32.82663			(NAD 83 in de	ecimal de	Longitude -			
Site Name: E Line	Leak				Site Type: I	Blow Out	п	
Date Release Disc	overed:	8/23/2023			API# (if appl	licable)		
Unit Letter Se	ction	Township	Range		Count	ty	7	
B 20		17S	33E	Lea				
	Material(justification for the	e volumes provided be	elow)
Crude Oil		Volume Release				Volume Recovered (bbls)		
Produced Water	er		d (bbls): 16.61 bl			Volume Recovered (bbls): N/A		
		Is the concentrate produced water	tion of dissolved of >10,000 mg/l?	chlorid	e in the	☐ Yes ⊠ No		
Condensate		Volume Release				Volume Recovered (bbls)		
Natural Gas		Volume Release	d (Mcf): 48.24 m	cf		Volume Recovered (Mcf): N/A		
Other (describe) Volume/Weight Released (provide units))	Volume/Weight Recovered (provide units)					
Cause of Release:								
On August 23, 20, shut in the pipelin				peline	due to interna	al corrosion and	d resulting in a blo	ow out. DCP Ops has

Form C-141 Page 2

State of New Mexico Oil Conservation Division

Incident ID	nAPP2323641677
District RP	
Facility ID	
Application ID	

Was this a major	If YES, for what reason(s) does the responsible party	consider this a major release?
release as defined by 19.15.29.7(A) NMAC?		
19.13.29.7(A) NWIAC:		
☐ Yes ⊠ No		
If YES, was immediate no	notice given to the OCD? By whom? To whom? When	and by what means (phone, email, etc)?
	Initial Response	
The responsible	party must undertake the following actions immediately unless they c	ould create a safety hazard that would result in injury
The source of the rele	ease has been stopped.	
☐ The impacted area ha	as been secured to protect human health and the environ	ment.
Released materials ha	ave been contained via the use of berms or dikes, absorb	pent pads, or other containment devices.
	recoverable materials have been removed and managed	
If all the actions described	ed above have not been undertaken, explain why:	
Per 19.15.29.8 B. (4) NM	AAC the responsible party may commence remediation	immediately after discovery of a release. If remediation
has begun, please attach	a narrative of actions to date. If remedial efforts have	been successfully completed or if the release occurred
	ent area (see 19.15.29.11(A)(5)(a) NMAC), please attach	
	ormation given above is true and complete to the best of my kneer equired to report and/or file certain release notifications and	
public health or the environr	iment. The acceptance of a C-141 report by the OCD does not	relieve the operator of liability should their operations have
failed to adequately investig addition. OCD acceptance o	gate and remediate contamination that pose a threat to grounds of a C-141 report does not relieve the operator of responsibility	vater, surface water, human health or the environment. In
and/or regulations.		
Printed Name: Raymond	Smalts 7 Title: Sr.	Environmental Engineer
	Date:	
Signature:	Date:	724/2023
email: Raymond.A.Smalt	lts@p66.com	Telephone: 575-234-6405
OCD O-L-		
OCD Only		
Received by:	Date:	

Barrels Released Calculation

4 inch Saturation Square Footage 27	3000 x Height (ft) 0.3333333 = 37.03704 feet ³	2 inch Saturation Square Footage 5000	х	Height (ft) 0.166667 =	30.8642
37.037037 x 0.1781	= 6.5962963 barrels released	30.8642 x 0.1781	=	5.496914 barrels released	
1 inch saturation Square Footage 27	6000 x Height (ft) 0.0833333 = 18.51852	Overspray Square Footage 18500 27	х	Height (ft) 0.01 =	6.851852
18.518519 x 0.1781	= 3.2981481 barrels released	6.851852 x 0.1781	=	1.220315 barrels released	

Total Released 16.61 bbls

From: Kyle Norman

To: eco@slo.state.nm.us

Cc: kelley.r.michael@p66.com; Smalts, Raymond A; Case, Nicholas L; Daly, Stacey; Brett Dennis; Laura Flores

Subject: Leak Notification 6242_E Line Leak (8.23.23)_nAPP2323641677

Date: Wednesday, September 6, 2023 12:57:00 PM

Attachments: E Line Leak - Initial C-141 - nAPP2323641677 (signed).pdf

image001.png

Good afternoon,

Please find attached the Initial C-141 for the 6242_E Line Leak (8.23.23) Incident # nAPP2323641677.

Please let me know if you have any questions.

Thank you

Kyle Norman

Regional Project Manager

Tasman, Inc.

2620 W. Marland Blvd. Hobbs, NM 88240 C: 575-318-5017

knorman@tasman-geo.com www.tasman-geo.com



Appendix D – Depth to Groundwater Information

Released to Imaging:

2/18/2025

10:43:36 AM



USGS Home Contact USGS Search USGS

National Water Information System: Web Interface

USGS Water Resources

ata Category:		Geographic Area:		
Groundwater	~	United States	~	GO

Click to hideNews Bulletins

- Explore the NEW <u>USGS National Water Dashboard</u> interactive map to access real-time water data from over 13,500 stations nationwide.
- Full News

Groundwater levels for the Nation

■ Important: Next Generation Monitoring Location Page

Search Results -- 1 sites found

Agency code = usgs site_no list = • 324913103403501

Minimum number of levels = 1

Save file of selected sites to local disk for future upload

USGS 324913103403501 17S.33E.20.24132

Lea County, New Mexico
Latitude 32°49'20.4", Longitude 103°40'46.1" NAD83
Land-surface elevation 4,173.00 feet above NGVD29
This well is completed in the High Plains aquifer (N100HGHPLN) national aquifer.
This well is completed in the Ogallala Formation (1210GLL) local aquifer.

Output formats

Table of o	data
Tab-sepa	arated data
Graph of	f data
Reselect	<u>period</u>

Date T	ïme	? Water- level date- time accuracy	? Parameter code	Water level, feet below land surface	Water level, feet above specific vertical datum	Referenced vertical datum	? Status	? Method of measurement	? Measuring agency	? Source of measurement	? Water- level approval status
1966-02-11		D	62610		4007.66	NGVD29	1	Z			
1966-02-11		D	62611		4009.31	NAVD88	1	Z			
1966-02-11		D	72019	165.34			1	Z			
1971-02-15		D	62610		4009.55	NGVD29	1	Z			
1971-02-15		D	62611		4011.20	NAVD88	1	Z			
1971-02-15		D	72019	163.45			1	Z			
1976-02-18		D	62610		4009.27	NGVD29	1	Z			
1976-02-18		D	62611		4010.92	NAVD88	1	Z			
1976-02-18		D	72019	163.73			1	Z			
1981-01-27		D	62610		4007.70	NGVD29	1	Z			
1981-01-27		D	62611		4009.35	NAVD88	1	Z			
1981-01-27		D	72019	165.30			1	Z			
1986-04-09		D	62610		4007.67	NGVD29	1	Z			
1986-04-09		D	62611		4009.32	NAVD88	1	Z			
1986-04-09		D	72019	165.33			1	Z			
1990-02-12		D	62610		4001.47	NGVD29	1	Z			
1990-02-12		D	62611		4003.12	NAVD88	1	Z			
1990-02-12		D	72019	171.53			1	Z			
1996-04-02		D	62610		4002.55	NGVD29	1	S			
1996-04-02		D	62611		4004.20	NAVD88	1	S			
1996-04-02		D	72019	170.45			1	S			
2001-02-20		D	62610		4004.44	NGVD29	1	S			
2001-02-20		D	62611		4006.09	NAVD88	1	S			
2001-02-20		D	72019	168.56			1	S			
2006-01-19 21	L:29 UTC	c m	62610		4002.75	NGVD29	1	S	USGS		S
2006-01-19 21	L:29 UTC	c m	62611		4004.40	NAVD88	1	S	USGS		S
2006-01-19 21	L:29 UTC	c m	72019	170.25			1	S	USGS		S
2010-12-15 19	9:30 UTC	c m	62610		3987.06	NGVD29	1	S	USGS		S
2010-12-15 19	9:30 UTC	c m	62611		3988.71	NAVD88	1	S	USGS		S
2010-12-15 19	9:30 UTC	c m	72019	185.94			1	S	USGS		S
2016-01-05 19	9:13 UTC	m m	62610		3985.34	NGVD29	1	S	USGS		S

Date		Time	? Water- level date- time accuracy	? Parameter code	Water level, feet below land surface	Water level, feet above specific vertical datum	Referenced vertical datum	? Status	? Method of measurement	? Measurii agency	ng	? Source of measurement	? Water level appro status	val
2016-01-	05	19:13 UTC	m	62611		3986.99	NAVD88	1		S	USGS		5	
		19:13 UTC	m		187.66	3,000.55	NAVDOO	1			USGS		5	
		22:30 UTC	m			3996.64	NGVD29	P		_	USGS		5	
		22:30 UTC	m	62611		3998.29	NAVD88	Р			USGS		5	
2020-12-	16	22:30 UTC	m	72019	176.36			Р		S	USGS	:	5	
2021-12-	16	16:27 UTC	m	62610		3996.56	NGVD29	1		S	USGS	:	5	
2021-12-	16	16:27 UTC	m	62611		3998.21	NAVD88	1		S	USGS	:	5	
2021-12-	16	16:27 UTC	m	72019	176.44			1		S	USGS	:	5	
2022-12-	22	21:55 UTC	m	62610		3979.99	NGVD29	1		S	USGS	:	5	
2022-12-	22	21:55 UTC	m	62611		3981.64	NAVD88	1		S	USGS	:	5	
2022-12-	22	21:55 UTC	m	72019	193.01			1		S	USGS	:	5	

Evi	plan	atio	n
	piaii	auic	711

Section	Code	Description
Water-level date-time accuracy	D	Date is accurate to the Day
Water-level date-time accuracy	m	Date is accurate to the Minute
Parameter code	62610	Groundwater level above NGVD 1929, feet
Parameter code	62611	Groundwater level above NAVD 1988, feet
Parameter code	72019	Depth to water level, feet below land surface
Referenced vertical datum	NAVD88	North American Vertical Datum of 1988
Referenced vertical datum	NGVD29	National Geodetic Vertical Datum of 1929
Status	1	Static
Status	Р	Pumping
Method of measurement	S	Steel-tape measurement.
Method of measurement	Z	Other.
Measuring agency		Not determined
Measuring agency	USGS	U.S. Geological Survey
Source of measurement		Not determined
Source of measurement	S	Measured by personnel of reporting agency.

Received by OCD: 2/3/2025 3:03:11 PM

Section	Code	Description
Water-level approval status	А	Approved for publication Processing and review completed.

Section
Water-level appropriate Office Section
Water-level appropriate Office Section
Water-level appropriate Office Section Office Section Office Subscriber of Subscriber of News

Accessibility
U.S. Department
Title: Groundw
URL: https://n **Questions or Comments Automated retrievals Explanation of terms** Subscribe for system changes

FOIA Privacy Policies and Notices

U.S. Department of the Interior | U.S. Geological Survey Title: Groundwater for USA: Water Levels URL: https://nwis.waterdata.usgs.gov/nwis/gwlevels?

Page Contact Information: <u>USGS Water Data Support Team</u>

Page Last Modified: 2023-10-31 12:43:46 EDT

0.31 0.27 nadww02




ttps://nwis.waterdata.usgs.gov/nwis/gwlevels?site_no=324913103403501&agency_cd=USGS&format=html

Appendix E – Photographic Log

DCP Operating Company, LP

<<<08.23.23>>>>





DCP Operating Company, LP

<<<10.29.24>>>>





DCP Operating Company, LP

<<<10.31.24>>>>





Appendix F – Certified Laboratory Analytical Reports



November 05, 2024

KYLE NORMAN
TASMAN GEOSCIENCES
6899 PECOS ST. UNIT C
DENVER, CO 80221

RE: 6242_E-LINE LEAK

Enclosed are the results of analyses for samples received by the laboratory on 11/01/24 8:08.

Cardinal Laboratories is accredited through Texas NELAP under certificate number TX-C24-00112. Accreditation applies to drinking water, non-potable water and solid and chemical materials. All accredited analytes are denoted by an asterisk (*). For a complete list of accredited analytes and matrices visit the TCEQ website at www.tceq.texas.gov/field/ga/lab accredited certif.html.

Cardinal Laboratories is accreditated through the State of Colorado Department of Public Health and Environment for:

Method EPA 552.2 Total Haloacetic Acids (HAA-5)
Method EPA 524.2 Total Trihalomethanes (TTHM)
Method EPA 524.4 Regulated VOCs (V1, V2, V3)

Cardinal Laboratories is accredited through the State of New Mexico Environment Department for:

Method SM 9223-B Total Coliform and E. coli (Colilert MMO-MUG)

Method EPA 524.2 Regulated VOCs and Total Trihalomethanes (TTHM)

Method EPA 552.2 Total Haloacetic Acids (HAA-5)

Celey D. Keene

Accreditation applies to public drinking water matrices for State of Colorado and New Mexico.

This report meets NELAP requirements and is made up of a cover page, analytical results, and a copy of the original chain-of-custody. If you have any questions concerning this report, please feel free to contact me.

Sincerely,

Celey D. Keene

Lab Director/Quality Manager



Analytical Results For:

TASMAN GEOSCIENCES 6899 PECOS ST. UNIT C DENVER CO, 80221 Project: 6242_E-LINE LEAK

Project Number: 6242

Project Manager: KYLE NORMAN

Fax To:

Reported: 05-Nov-24 16:01

Sample ID	Laboratory ID	Matrix	Date Sampled	Date Received
V - 1 @ 0-0.5'	H246668-01	Soil	29-Oct-24 11:05	01-Nov-24 08:08
V - 1 @ 2'	H246668-02	Soil	29-Oct-24 11:28	01-Nov-24 08:08
V - 2 @ 0-0.5'	H246668-03	Soil	29-Oct-24 11:50	01-Nov-24 08:08
V - 2 @ 2'	H246668-04	Soil	29-Oct-24 11:56	01-Nov-24 08:08
V - 3 @ 0-0.5'	H246668-05	Soil	29-Oct-24 12:03	01-Nov-24 08:08
V - 3 @ 2'	H246668-06	Soil	29-Oct-24 12:15	01-Nov-24 08:08
V - 3 @ 6'	H246668-09	Soil	29-Oct-24 13:59	01-Nov-24 08:08
V - 4 @ 0-0.5'	H246668-10	Soil	30-Oct-24 09:31	01-Nov-24 08:08
V - 4 @ 2'	H246668-11	Soil	30-Oct-24 09:41	01-Nov-24 08:08
V - 4 @ 6'	H246668-13	Soil	30-Oct-24 10:03	01-Nov-24 08:08
V - 5 @ 0-0.5'	H246668-14	Soil	30-Oct-24 10:25	01-Nov-24 08:08
V - 5 @ 2'	H246668-15	Soil	30-Oct-24 10:39	01-Nov-24 08:08
V - 6 @ 0-0.5'	H246668-16	Soil	30-Oct-24 11:02	01-Nov-24 08:08
V - 6 @ 2'	H246668-17	Soil	30-Oct-24 11:16	01-Nov-24 08:08
V - 7 @ 0-0.5'	H246668-18	Soil	30-Oct-24 13:14	01-Nov-24 08:08
V - 7 @ 2'	H246668-19	Soil	30-Oct-24 13:26	01-Nov-24 08:08
V - 7 @ 4'	H246668-20	Soil	30-Oct-24 13:50	01-Nov-24 08:08
V - 8 @ 0-0.5'	H246668-21	Soil	31-Oct-24 09:03	01-Nov-24 08:08
V - 8 @ 4'	H246668-23	Soil	31-Oct-24 09:16	01-Nov-24 08:08
V - 8 @ 8'	H246668-25	Soil	31-Oct-24 09:49	01-Nov-24 08:08
V - 9 @ 0-0.5'	H246668-26	Soil	31-Oct-24 10:09	01-Nov-24 08:08
V - 9 @ 2'	H246668-27	Soil	31-Oct-24 10:10	01-Nov-24 08:08
V - 9 @ 4'	H246668-28	Soil	31-Oct-24 10:32	01-Nov-24 08:08
V - 10 @ 0-0.5'	H246668-29	Soil	31-Oct-24 10:54	01-Nov-24 08:08
V - 10 @ 4'	H246668-31	Soil	31-Oct-24 11:08	01-Nov-24 08:08
V - 10 @ 8'	H246668-33	Soil	31-Oct-24 11:30	01-Nov-24 08:08
V - 11 @ 0-0.5'	H246668-34	Soil	31-Oct-24 11:48	01-Nov-24 08:08

Cardinal Laboratories *=Accredited Analyte

PLEASE NOTE: Liability and Damages. Cardinal's liability and client's exclusive remedy for any claim arising, whether based in contract or tort, shall be limited to the amount paid by client for analyses. All claims, including those for negligence aring any other cause whistoever shall be deemed waived unless made in writing and received by Cardinal within thirty (30) days after completion of the applicable service. In no event shall Cardinal be liable for incidental or consequential damage including, without limitation, business interruptions, loss of use, or loss of profits incurred by client, its subsidiaries, affiliates or successors arising out of or related to the performance of the services hereunder by Cardinal, regardless of whether sur claim is based upon any of the above stated reasons or otherwise. Results relate only to the samples identified above. This report shall not be reproduced except in full with written approval of Cardinal Laboratories.

Celey D. Keine

Celey D. Keene, Lab Director/Quality Manager



Analytical Results For:

TASMAN GEOSCIENCES 6899 PECOS ST. UNIT C DENVER CO, 80221		Project: Project Number: Project Manager: Fax To:		Reported: 05-Nov-24 16:01
V - 11 @ 2'	H246668-35	Soil	31-Oct-24 12:00	01-Nov-24 08:08
V - 12 @ 0-0.5'	H246668-36	Soil	31-Oct-24 13:04	01-Nov-24 08:08
V - 12 @ 2'	H246668-37	Soil	31-Oct-24 13:20	01-Nov-24 08:08
V - 13 @ 0-0.5'	H246668-38	Soil	31-Oct-24 13:30	01-Nov-24 08:08
V - 13 @ 2'	H246668-39	Soil	31-Oct-24 13:45	01-Nov-24 08:08
V - 14 @ 0-0.5'	H246668-40	Soil	31-Oct-24 13:55	01-Nov-24 08:08
V - 14 @ 2'	H246668-41	Soil	31-Oct-24 14:08	01-Nov-24 08:08

11/05/24 - Client added analysis to samples 05, 10, 18, 21, 26 and 29 (see COC). This is the revised report and will replace the one sent on 11/04/24.

Cardinal Laboratories *=Accredited Analyte

PLEASE NOTE: Liability and Damages. Cardinal's liability and client's exclusive remedy for any claim arising, whether based in contract or tort, shall be limited to the amount paid by client for analyses. All claims, including those for negligence aring any other cause whistoever shall be deemed waived unless made in writing and received by Cardinal within thirty (30) days after completion of the applicable service. In no event shall Cardinal be liable for incidental or consequential damage including, without limitation, business interruptions, loss of use, or loss of profits incurred by client, its subsidiaries, affiliates or successors arising out of or related to the performance of the services hereunder by Cardinal, regardless of whether such claims is based upon any of the above stated reasons or otherwise. Results relate only to the samples identified above. This report shall not be reproduced except in full with written approval of Cardinal Laboratories.

Celeg D. Keene



Analytical Results For:

TASMAN GEOSCIENCES 6899 PECOS ST. UNIT C DENVER CO, 80221 Project: 6242_E-LINE LEAK

Project Number: 6242

Project Manager: KYLE NORMAN

Fax To:

Reported: 05-Nov-24 16:01

V - 1 @ 0-0.5' H246668-01 (Soil)

Analyte	Result	MDL	Reporting Limit	Units	Dilution	Batch	Analyst	Analyzed	Method	Notes
			Cardina	l Laborat	ories					
Inorganic Compounds										
Chloride	6240		16.0	mg/kg	4	4110307	AC	03-Nov-24	4500-Cl-B	
Volatile Organic Compounds	s by EPA Method	8021								
Benzene*	< 0.050		0.050	mg/kg	50	4103036	JH	01-Nov-24	8021B	
Toluene*	< 0.050		0.050	mg/kg	50	4103036	JH	01-Nov-24	8021B	
Ethylbenzene*	< 0.050		0.050	mg/kg	50	4103036	JH	01-Nov-24	8021B	
Total Xylenes*	< 0.150		0.150	mg/kg	50	4103036	JH	01-Nov-24	8021B	
Total BTEX	< 0.300		0.300	mg/kg	50	4103036	ЈН	01-Nov-24	8021B	
Surrogate: 4-Bromofluorobenzene (Pl	TD)		96.9 %	71.5	-134	4103036	ЈН	01-Nov-24	8021B	
Petroleum Hydrocarbons by	GC FID									S-06
GRO C6-C10*	<50.0		50.0	mg/kg	5	4103137	MS	01-Nov-24	8015B	
DRO >C10-C28*	17800		50.0	mg/kg	5	4103137	MS	01-Nov-24	8015B	
EXT DRO >C28-C36	4840		50.0	mg/kg	5	4103137	MS	01-Nov-24	8015B	
Surrogate: 1-Chlorooctane			128 %	48.2	-134	4103137	MS	01-Nov-24	8015B	
Surrogate: 1-Chlorooctadecane			494 %	49.1	-148	4103137	MS	01-Nov-24	8015B	

Cardinal Laboratories *=Accredited Analyte

PLEASE NOTE: Liability and Damages. Cardinal's liability and client's exclusive remedy for any claim arising, whether based in contract or tort, shall be limited to the amount paid by client for analyses. All claims, including those for negligence aring any other cause whistoever shall be deemed waived unless made in writing and received by Cardinal within thirty (30) days after completion of the applicable service. In no event shall Cardinal be liable for incidental or consequential damage including, without limitation, business interruptions, loss of use, or loss of profits incurred by client, its subsidiaries, affiliates or successors arising out of or related to the performance of the services hereunder by Cardinal, regardless of whether such claims is based upon any of the above stated reasons or otherwise. Results relate only to the samples identified above. This report shall not be reproduced except in full with written approval of Cardinal Laboratories.

Celey D. Keine



Analytical Results For:

TASMAN GEOSCIENCES 6899 PECOS ST. UNIT C DENVER CO, 80221 Project: 6242_E-LINE LEAK

Project Number: 6242

Project Manager: KYLE NORMAN

Fax To:

Reported: 05-Nov-24 16:01

V - 1 @ 2' H246668-02 (Soil)

Analyte	Result	MDL	Reporting Limit	Units	Dilution	Batch	Analyst	Analyzed	Method	Notes
			Cardina	ıl Laborat	ories					
Inorganic Compounds										
Chloride	656		16.0	mg/kg	4	4110167	HM	01-Nov-24	4500-Cl-B	
Volatile Organic Compounds	by EPA Method	8021								
Benzene*	< 0.050		0.050	mg/kg	50	4103036	JH	01-Nov-24	8021B	
Toluene*	< 0.050		0.050	mg/kg	50	4103036	JH	01-Nov-24	8021B	
Ethylbenzene*	< 0.050		0.050	mg/kg	50	4103036	JH	01-Nov-24	8021B	
Total Xylenes*	< 0.150		0.150	mg/kg	50	4103036	JH	01-Nov-24	8021B	
Total BTEX	< 0.300		0.300	mg/kg	50	4103036	JH	01-Nov-24	8021B	
Surrogate: 4-Bromofluorobenzene (PI.	D)		98.6 %	71.5	-134	4103036	ЈН	01-Nov-24	8021B	
Petroleum Hydrocarbons by	GC FID									
GRO C6-C10*	<10.0		10.0	mg/kg	1	4103137	MS	01-Nov-24	8015B	
DRO >C10-C28*	955		10.0	mg/kg	1	4103137	MS	01-Nov-24	8015B	
EXT DRO >C28-C36	287		10.0	mg/kg	1	4103137	MS	01-Nov-24	8015B	
Surrogate: 1-Chlorooctane			118 %	48.2	-134	4103137	MS	01-Nov-24	8015B	
Surrogate: 1-Chlorooctadecane			141 %	49.1	-148	4103137	MS	01-Nov-24	8015B	

Cardinal Laboratories *=Accredited Analyte

PLEASE NOTE: Liability and Damages. Cardinal's liability and client's exclusive remedy for any claim arising, whether based in contract or tort, shall be limited to the amount paid by client for analyses. All claims, including those for negligence aring any other cause whistoever shall be deemed waived unless made in writing and received by Cardinal within thirty (30) days after completion of the applicable service. In no event shall Cardinal be liable for incidental or consequential damage including, without limitation, business interruptions, loss of use, or loss of profits incurred by client, its subsidiaries, affiliates or successors arising out of or related to the performance of the services hereunder by Cardinal, regardless of whether such claims is based upon any of the above stated reasons or otherwise. Results relate only to the samples identified above. This report shall not be reproduced except in full with written approval of Cardinal Laboratories.

Celey D. Keene

Celey D. Keene, Lab Director/Quality Manager



Analytical Results For:

TASMAN GEOSCIENCES 6899 PECOS ST. UNIT C DENVER CO, 80221 Project: 6242_E-LINE LEAK

Project Number: 6242

Project Manager: KYLE NORMAN

Fax To:

Reported: 05-Nov-24 16:01

V - 2 @ 0-0.5' H246668-03 (Soil)

Analyte	Result	MDL	Reporting Limit	Units	Dilution	Batch	Analyst	Analyzed	Method	Notes
			Cardina	l Laborat	ories					
Inorganic Compounds										
Chloride	1390		16.0	mg/kg	4	4110167	НМ	01-Nov-24	4500-Cl-B	
Volatile Organic Compounds l	by EPA Method	8021								
Benzene*	< 0.050		0.050	mg/kg	50	4103036	JH	01-Nov-24	8021B	
Toluene*	< 0.050		0.050	mg/kg	50	4103036	JH	01-Nov-24	8021B	
Ethylbenzene*	< 0.050		0.050	mg/kg	50	4103036	ЈН	01-Nov-24	8021B	
Total Xylenes*	< 0.150		0.150	mg/kg	50	4103036	JH	01-Nov-24	8021B	
Total BTEX	< 0.300		0.300	mg/kg	50	4103036	JH	01-Nov-24	8021B	
Surrogate: 4-Bromofluorobenzene (PID))		93.2 %	71.5	-134	4103036	ЈН	01-Nov-24	8021B	
Petroleum Hydrocarbons by C	GC FID									S-06
GRO C6-C10*	< 50.0		50.0	mg/kg	5	4103137	MS	01-Nov-24	8015B	
DRO >C10-C28*	9640		50.0	mg/kg	5	4103137	MS	01-Nov-24	8015B	
EXT DRO >C28-C36	2500		50.0	mg/kg	5	4103137	MS	01-Nov-24	8015B	
Surrogate: 1-Chlorooctane			127 %	48.2	-134	4103137	MS	01-Nov-24	8015B	
Surrogate: 1-Chlorooctadecane			270 %	49.1	-148	4103137	MS	01-Nov-24	8015B	

Cardinal Laboratories *=Accredited Analyte

PLEASE NOTE: Liability and Damages. Cardinal's liability and client's exclusive remedy for any claim arising, whether based in contract or tort, shall be limited to the amount paid by client for analyses. All claims, including those for negligence aring any other cause whistoever shall be deemed waived unless made in writing and received by Cardinal within thirty (30) days after completion of the applicable service. In no event shall Cardinal be liable for incidental or consequential damage including, without limitation, business interruptions, loss of use, or loss of profits incurred by client, its subsidiaries, affiliates or successors arising out of or related to the performance of the services hereunder by Cardinal, regardless of whether such claims is based upon any of the above stated reasons or otherwise. Results relate only to the samples identified above. This report shall not be reproduced except in full with written approval of Cardinal Laboratories.

Celey D. Keene

Celey D. Keene, Lab Director/Quality Manager



Analytical Results For:

TASMAN GEOSCIENCES 6899 PECOS ST. UNIT C DENVER CO, 80221 Project: 6242_E-LINE LEAK

Project Number: 6242

Project Manager: KYLE NORMAN

Fax To:

Reported: 05-Nov-24 16:01

V - 2 @ 2' H246668-04 (Soil)

Analyte	Result	MDL	Reporting Limit	Units	Dilution	Batch	Analyst	Analyzed	Method	Notes
			Cardina	ıl Labora	tories					
Inorganic Compounds										
Chloride	560		16.0	mg/kg	4	4110167	HM	01-Nov-24	4500-Cl-B	
Volatile Organic Compounds	by EPA Method	8021								
Benzene*	< 0.050		0.050	mg/kg	50	4103036	JН	01-Nov-24	8021B	
Toluene*	< 0.050		0.050	mg/kg	50	4103036	JH	01-Nov-24	8021B	
Ethylbenzene*	< 0.050		0.050	mg/kg	50	4103036	JH	01-Nov-24	8021B	
Total Xylenes*	< 0.150		0.150	mg/kg	50	4103036	JH	01-Nov-24	8021B	
Total BTEX	< 0.300		0.300	mg/kg	50	4103036	JH	01-Nov-24	8021B	
Surrogate: 4-Bromofluorobenzene (PII	D)		96.6 %	71.5	-134	4103036	JH	01-Nov-24	8021B	
Petroleum Hydrocarbons by	GC FID									
GRO C6-C10*	<10.0		10.0	mg/kg	1	4110128	MS	01-Nov-24	8015B	
DRO >C10-C28*	1110		10.0	mg/kg	1	4110128	MS	01-Nov-24	8015B	
EXT DRO >C28-C36	380		10.0	mg/kg	1	4110128	MS	01-Nov-24	8015B	
Surrogate: 1-Chlorooctane			72.0 %	48.2	-134	4110128	MS	01-Nov-24	8015B	
Surrogate: 1-Chlorooctadecane			72.4 %	49.1	-148	4110128	MS	01-Nov-24	8015B	

Cardinal Laboratories *=Accredited Analyte

PLEASE NOTE: Liability and Damages. Cardinal's liability and client's exclusive remedy for any claim arising, whether based in contract or tort, shall be limited to the amount paid by client for analyses. All claims, including those for negligence aring any other cause whistoever shall be deemed waived unless made in writing and received by Cardinal within thirty (30) days after completion of the applicable service. In no event shall Cardinal be liable for incidental or consequential damage including, without limitation, business interruptions, loss of use, or loss of profits incurred by client, its subsidiaries, affiliates or successors arising out of or related to the performance of the services hereunder by Cardinal, regardless of whether such claims is based upon any of the above stated reasons or otherwise. Results relate only to the samples identified above. This report shall not be reproduced except in full with written approval of Cardinal Laboratories.

Celeg D. Keene

Celey D. Keene, Lab Director/Quality Manager



Analytical Results For:

TASMAN GEOSCIENCES 6899 PECOS ST. UNIT C DENVER CO, 80221 Project: 6242_E-LINE LEAK

Project Number: 6242

Project Manager: KYLE NORMAN

Fax To:

Reported: 05-Nov-24 16:01

V - 3 @ 0-0.5' H246668-05 (Soil)

Analyte	Result	MDL	Reporting Limit	Units	Dilution	Batch	Analyst	Analyzed	Method	Notes
			Cardina	l Laborat	ories					
Inorganic Compounds										
Chloride	96.0		16.0	mg/kg	4	4110521	CT	05-Nov-24	4500-Cl-B	
Volatile Organic Compounds	by EPA Method	8021								
Benzene*	< 0.050		0.050	mg/kg	50	4110423	JH	04-Nov-24	8021B	
Toluene*	< 0.050		0.050	mg/kg	50	4110423	JH	04-Nov-24	8021B	
Ethylbenzene*	< 0.050		0.050	mg/kg	50	4110423	JH	04-Nov-24	8021B	
Total Xylenes*	< 0.150		0.150	mg/kg	50	4110423	JH	04-Nov-24	8021B	
Total BTEX	< 0.300		0.300	mg/kg	50	4110423	JH	04-Nov-24	8021B	
Surrogate: 4-Bromofluorobenzene (PID))		105 %	71.5	-134	4110423	JH	04-Nov-24	8021B	
Petroleum Hydrocarbons by C	GC FID									
GRO C6-C10*	<10.0		10.0	mg/kg	1	4110436	MS	04-Nov-24	8015B	
DRO >C10-C28*	548		10.0	mg/kg	1	4110436	MS	04-Nov-24	8015B	
EXT DRO >C28-C36	299		10.0	mg/kg	1	4110436	MS	04-Nov-24	8015B	
Surrogate: 1-Chlorooctane			111 %	48.2	-134	4110436	MS	04-Nov-24	8015B	
Surrogate: 1-Chlorooctadecane			112 %	49.1	-148	4110436	MS	04-Nov-24	8015B	

Cardinal Laboratories *=Accredited Analyte

PLEASE NOTE: Liability and Damages. Cardinal's liability and client's exclusive remedy for any claim arising, whether based in contract or tort, shall be limited to the amount paid by client for analyses. All claims, including those for negligence aring any other cause whistoever shall be deemed waived unless made in writing and received by Cardinal within thirty (30) days after completion of the applicable service. In no event shall Cardinal be liable for incidental or consequential damage including, without limitation, business interruptions, loss of use, or loss of profits incurred by client, its subsidiaries, affiliates or successors arising out of or related to the performance of the services hereunder by Cardinal, regardless of whether such claims is based upon any of the above stated reasons or otherwise. Results relate only to the samples identified above. This report shall not be reproduced except in full with written approval of Cardinal Laboratories.

Celey D. Keene



Analytical Results For:

TASMAN GEOSCIENCES 6899 PECOS ST. UNIT C DENVER CO, 80221 Project: 6242_E-LINE LEAK

Project Number: 6242

Project Manager: KYLE NORMAN

Fax To:

Reported: 05-Nov-24 16:01

V - 3 @ 2' H246668-06 (Soil)

Analyte	Result	MDL	Reporting Limit	Units	Dilution	Batch	Analyst	Analyzed	Method	Notes
			Cardina	al Laborat	tories					
Inorganic Compounds										
Chloride	144		16.0	mg/kg	4	4110167	HM	01-Nov-24	4500-Cl-B	
Volatile Organic Compound	s by EPA Method	8021								
Benzene*	< 0.050		0.050	mg/kg	50	4103036	JН	01-Nov-24	8021B	
Toluene*	< 0.050		0.050	mg/kg	50	4103036	JН	01-Nov-24	8021B	
Ethylbenzene*	< 0.050		0.050	mg/kg	50	4103036	JH	01-Nov-24	8021B	
Total Xylenes*	< 0.150		0.150	mg/kg	50	4103036	JН	01-Nov-24	8021B	
Total BTEX	< 0.300		0.300	mg/kg	50	4103036	JH	01-Nov-24	8021B	
Surrogate: 4-Bromofluorobenzene (P	ID)		97.8 %	71.5	-134	4103036	JH	01-Nov-24	8021B	
Petroleum Hydrocarbons by	GC FID									
GRO C6-C10*	<10.0		10.0	mg/kg	1	4110128	MS	01-Nov-24	8015B	
DRO >C10-C28*	<10.0		10.0	mg/kg	1	4110128	MS	01-Nov-24	8015B	
EXT DRO >C28-C36	<10.0		10.0	mg/kg	1	4110128	MS	01-Nov-24	8015B	
Surrogate: 1-Chlorooctane			83.2 %	48.2	-134	4110128	MS	01-Nov-24	8015B	
Surrogate: 1-Chlorooctadecane			79.8 %	49.1	-148	4110128	MS	01-Nov-24	8015B	

Cardinal Laboratories *=Accredited Analyte

PLEASE NOTE: Liability and Damages. Cardinal's liability and client's exclusive remedy for any claim arising, whether based in contract or tort, shall be limited to the amount paid by client for analyses. All claims, including those for negligence aring any other cause whistoever shall be deemed waived unless made in writing and received by Cardinal within thirty (30) days after completion of the applicable service. In no event shall Cardinal be liable for incidental or consequential damage including, without limitation, business interruptions, loss of use, or loss of profits incurred by client, its subsidiaries, affiliates or successors arising out of or related to the performance of the services hereunder by Cardinal, regardless of whether such claims is based upon any of the above stated reasons or otherwise. Results relate only to the samples identified above. This report shall not be reproduced except in full with written approval of Cardinal Laboratories.

Celey D. Keine



Analytical Results For:

TASMAN GEOSCIENCES 6899 PECOS ST. UNIT C DENVER CO, 80221 Project: 6242_E-LINE LEAK

Project Number: 6242

Project Manager: KYLE NORMAN

Fax To:

Reported: 05-Nov-24 16:01

V - 3 @ 6' H246668-09 (Soil)

Analyte	Result	MDL	Reporting Limit	Units	Dilution	Batch	Analyst	Analyzed	Method	Notes
			Cardina	l Laborat	tories					
Inorganic Compounds										
Chloride	96.0		16.0	mg/kg	4	4110167	НМ	01-Nov-24	4500-Cl-B	
Volatile Organic Compound	s by EPA Method	8021								
Benzene*	< 0.050		0.050	mg/kg	50	4103036	JH	01-Nov-24	8021B	
Toluene*	< 0.050		0.050	mg/kg	50	4103036	JH	01-Nov-24	8021B	
Ethylbenzene*	< 0.050		0.050	mg/kg	50	4103036	JH	01-Nov-24	8021B	
Total Xylenes*	< 0.150		0.150	mg/kg	50	4103036	JН	01-Nov-24	8021B	
Total BTEX	< 0.300		0.300	mg/kg	50	4103036	JH	01-Nov-24	8021B	
Surrogate: 4-Bromofluorobenzene (Pl	TD)		98.2 %	71.5	-134	4103036	JH	01-Nov-24	8021B	
Petroleum Hydrocarbons by	GC FID									
GRO C6-C10*	<10.0		10.0	mg/kg	1	4110128	MS	01-Nov-24	8015B	
DRO >C10-C28*	<10.0		10.0	mg/kg	1	4110128	MS	01-Nov-24	8015B	
EXT DRO >C28-C36	<10.0		10.0	mg/kg	1	4110128	MS	01-Nov-24	8015B	
Surrogate: 1-Chlorooctane			73.3 %	48.2	-134	4110128	MS	01-Nov-24	8015B	
Surrogate: 1-Chlorooctadecane			71.4 %	49.1	-148	4110128	MS	01-Nov-24	8015B	

Cardinal Laboratories *=Accredited Analyte

PLEASE NOTE: Liability and Damages. Cardinal's liability and client's exclusive remedy for any claim arising, whether based in contract or tort, shall be limited to the amount paid by client for analyses. All claims, including those for negligence aring any other cause whistoever shall be deemed waived unless made in writing and received by Cardinal within thirty (30) days after completion of the applicable service. In no event shall Cardinal be liable for incidental or consequential damage including, without limitation, business interruptions, loss of use, or loss of profits incurred by client, its subsidiaries, affiliates or successors arising out of or related to the performance of the services hereunder by Cardinal, regardless of whether such claims is based upon any of the above stated reasons or otherwise. Results relate only to the samples identified above. This report shall not be reproduced except in full with written approval of Cardinal Laboratories.

Celey D. Keine

Celey D. Keene, Lab Director/Quality Manager



Analytical Results For:

TASMAN GEOSCIENCES 6899 PECOS ST. UNIT C DENVER CO, 80221 Project: 6242_E-LINE LEAK

Project Number: 6242

Project Manager: KYLE NORMAN

Fax To:

Reported: 05-Nov-24 16:01

V - 4 @ 0-0.5' H246668-10 (Soil)

Analyte	Result	MDL	Reporting Limit	Units	Dilution	Batch	Analyst	Analyzed	Method	Notes
			Cardina	ıl Laborat	ories					
Inorganic Compounds										
Chloride	32.0		16.0	mg/kg	4	4110521	CT	05-Nov-24	4500-Cl-B	
Volatile Organic Compound	s by EPA Method	8021								
Benzene*	< 0.050		0.050	mg/kg	50	4110423	JН	04-Nov-24	8021B	
Toluene*	< 0.050		0.050	mg/kg	50	4110423	JH	04-Nov-24	8021B	
Ethylbenzene*	< 0.050		0.050	mg/kg	50	4110423	JH	04-Nov-24	8021B	
Total Xylenes*	< 0.150		0.150	mg/kg	50	4110423	JН	04-Nov-24	8021B	
Total BTEX	< 0.300		0.300	mg/kg	50	4110423	JH	04-Nov-24	8021B	
Surrogate: 4-Bromofluorobenzene (P.	ID)		106 %	71.5	-134	4110423	ЈН	04-Nov-24	8021B	
Petroleum Hydrocarbons by	GC FID									
GRO C6-C10*	<10.0		10.0	mg/kg	1	4110436	MS	04-Nov-24	8015B	
DRO >C10-C28*	109		10.0	mg/kg	1	4110436	MS	04-Nov-24	8015B	
EXT DRO >C28-C36	67.9		10.0	mg/kg	1	4110436	MS	04-Nov-24	8015B	
Surrogate: 1-Chlorooctane			103 %	48.2	-134	4110436	MS	04-Nov-24	8015B	
Surrogate: 1-Chlorooctadecane			93.9 %	49.1	-148	4110436	MS	04-Nov-24	8015B	

Cardinal Laboratories *=Accredited Analyte

PLEASE NOTE: Liability and Damages. Cardinal's liability and client's exclusive remedy for any claim arising, whether based in contract or tort, shall be limited to the amount paid by client for analyses. All claims, including those for negligence aring any other cause whistoever shall be deemed waived unless made in writing and received by Cardinal within thirty (30) days after completion of the applicable service. In no event shall Cardinal be liable for incidental or consequential damage including, without limitation, business interruptions, loss of use, or loss of profits incurred by client, its subsidiaries, affiliates or successors arising out of or related to the performance of the services hereunder by Cardinal, regardless of whether such claims is based upon any of the above stated reasons or otherwise. Results relate only to the samples identified above. This report shall not be reproduced except in full with written approval of Cardinal Laboratories.

Celey D. Keene

Celey D. Keene, Lab Director/Quality Manager



Analytical Results For:

TASMAN GEOSCIENCES 6899 PECOS ST. UNIT C DENVER CO, 80221 Project: 6242_E-LINE LEAK

Project Number: 6242

Project Manager: KYLE NORMAN

Fax To:

Reported: 05-Nov-24 16:01

V - 4 @ 2' H246668-11 (Soil)

Analyte	Result	MDL	Reporting Limit	Units	Dilution	Batch	Analyst	Analyzed	Method	Notes
			Cardina	l Laborat	ories					
Inorganic Compounds										
Chloride	112		16.0	mg/kg	4	4110167	НМ	01-Nov-24	4500-Cl-B	
Volatile Organic Compounds	by EPA Method	8021								
Benzene*	< 0.050		0.050	mg/kg	50	4103036	JH	01-Nov-24	8021B	
Toluene*	< 0.050		0.050	mg/kg	50	4103036	JH	01-Nov-24	8021B	
Ethylbenzene*	< 0.050		0.050	mg/kg	50	4103036	JH	01-Nov-24	8021B	
Total Xylenes*	< 0.150		0.150	mg/kg	50	4103036	JН	01-Nov-24	8021B	
Total BTEX	< 0.300		0.300	mg/kg	50	4103036	JH	01-Nov-24	8021B	
Surrogate: 4-Bromofluorobenzene (PIL))		97.9 %	71.5	-134	4103036	JH	01-Nov-24	8021B	
Petroleum Hydrocarbons by C	GC FID									
GRO C6-C10*	<10.0		10.0	mg/kg	1	4110128	MS	01-Nov-24	8015B	
DRO >C10-C28*	<10.0		10.0	mg/kg	1	4110128	MS	01-Nov-24	8015B	
EXT DRO >C28-C36	<10.0		10.0	mg/kg	1	4110128	MS	01-Nov-24	8015B	
Surrogate: 1-Chlorooctane			71.4 %	48.2	-134	4110128	MS	01-Nov-24	8015B	
Surrogate: 1-Chlorooctadecane			68.4 %	49.1	-148	4110128	MS	01-Nov-24	8015B	

Cardinal Laboratories *=Accredited Analyte

PLEASE NOTE: Liability and Damages. Cardinal's liability and client's exclusive remedy for any claim arising, whether based in contract or tort, shall be limited to the amount paid by client for analyses. All claims, including those for negligence aring any other cause whistoever shall be deemed waived unless made in writing and received by Cardinal within thirty (30) days after completion of the applicable service. In no event shall Cardinal be liable for incidental or consequential damage including, without limitation, business interruptions, loss of use, or loss of profits incurred by client, its subsidiaries, affiliates or successors arising out of or related to the performance of the services hereunder by Cardinal, regardless of whether such claims is based upon any of the above stated reasons or otherwise. Results relate only to the samples identified above. This report shall not be reproduced except in full with written approval of Cardinal Laboratories.

Celeg D. Keine

Celey D. Keene, Lab Director/Quality Manager



Analytical Results For:

TASMAN GEOSCIENCES 6899 PECOS ST. UNIT C DENVER CO, 80221 Project: 6242_E-LINE LEAK

Project Number: 6242

Project Manager: KYLE NORMAN

Fax To:

Reported: 05-Nov-24 16:01

V - 4 @ 6' H246668-13 (Soil)

Analyte	Result	MDL	Reporting Limit	Units	Dilution	Batch	Analyst	Analyzed	Method	Notes
			Cardina	al Laborat	tories					
Inorganic Compounds										
Chloride	64.0		16.0	mg/kg	4	4110167	HM	01-Nov-24	4500-Cl-B	
Volatile Organic Compound	s by EPA Method	8021								
Benzene*	< 0.050		0.050	mg/kg	50	4103036	JН	01-Nov-24	8021B	
Toluene*	< 0.050		0.050	mg/kg	50	4103036	JН	01-Nov-24	8021B	
Ethylbenzene*	< 0.050		0.050	mg/kg	50	4103036	JH	01-Nov-24	8021B	
Total Xylenes*	< 0.150		0.150	mg/kg	50	4103036	JH	01-Nov-24	8021B	
Total BTEX	< 0.300		0.300	mg/kg	50	4103036	JH	01-Nov-24	8021B	
Surrogate: 4-Bromofluorobenzene (P.	ID)		97.3 %	71.5	-134	4103036	JH	01-Nov-24	8021B	
Petroleum Hydrocarbons by	GC FID									
GRO C6-C10*	<10.0		10.0	mg/kg	1	4110128	MS	01-Nov-24	8015B	
DRO >C10-C28*	<10.0		10.0	mg/kg	1	4110128	MS	01-Nov-24	8015B	
EXT DRO >C28-C36	<10.0		10.0	mg/kg	1	4110128	MS	01-Nov-24	8015B	
Surrogate: 1-Chlorooctane			82.5 %	48.2	-134	4110128	MS	01-Nov-24	8015B	
Surrogate: 1-Chlorooctadecane			79.1 %	49.1	-148	4110128	MS	01-Nov-24	8015B	

Cardinal Laboratories *=Accredited Analyte

PLEASE NOTE: Liability and Damages. Cardinal's liability and client's exclusive remedy for any claim arising, whether based in contract or tort, shall be limited to the amount paid by client for analyses. All claims, including those for negligence aring any other cause whistoever shall be deemed waived unless made in writing and received by Cardinal within thirty (30) days after completion of the applicable service. In no event shall Cardinal be liable for incidental or consequential damage including, without limitation, business interruptions, loss of use, or loss of profits incurred by client, its subsidiaries, affiliates or successors arising out of or related to the performance of the services hereunder by Cardinal, regardless of whether such claims is based upon any of the above stated reasons or otherwise. Results relate only to the samples identified above. This report shall not be reproduced except in full with written approval of Cardinal Laboratories.

Celeg D. Keene

Celey D. Keene, Lab Director/Quality Manager



Analytical Results For:

TASMAN GEOSCIENCES 6899 PECOS ST. UNIT C DENVER CO, 80221 Project: 6242_E-LINE LEAK

Project Number: 6242

Project Manager: KYLE NORMAN

Fax To:

Reported: 05-Nov-24 16:01

V - 5 @ 0-0.5' H246668-14 (Soil)

Analyte	Result	MDL	Reporting Limit	Units	Dilution	Batch	Analyst	Analyzed	Method	Notes
			Cardina	l Laborat	ories					
Inorganic Compounds										
Chloride	16.0		16.0	mg/kg	4	4110167	НМ	01-Nov-24	4500-Cl-B	
Volatile Organic Compounds	by EPA Method	8021								
Benzene*	< 0.050		0.050	mg/kg	50	4103036	JH	01-Nov-24	8021B	
Toluene*	< 0.050		0.050	mg/kg	50	4103036	JН	01-Nov-24	8021B	
Ethylbenzene*	< 0.050		0.050	mg/kg	50	4103036	JН	01-Nov-24	8021B	
Total Xylenes*	< 0.150		0.150	mg/kg	50	4103036	JH	01-Nov-24	8021B	
Total BTEX	< 0.300		0.300	mg/kg	50	4103036	JH	01-Nov-24	8021B	
Surrogate: 4-Bromofluorobenzene (PI	D)		98.2 %	71.5	-134	4103036	ЈН	01-Nov-24	8021B	
Petroleum Hydrocarbons by	GC FID									
GRO C6-C10*	<10.0		10.0	mg/kg	1	4110128	MS	01-Nov-24	8015B	
DRO >C10-C28*	<10.0		10.0	mg/kg	1	4110128	MS	01-Nov-24	8015B	
EXT DRO >C28-C36	<10.0		10.0	mg/kg	1	4110128	MS	01-Nov-24	8015B	
Surrogate: 1-Chlorooctane			76.0 %	48.2	-134	4110128	MS	01-Nov-24	8015B	
Surrogate: 1-Chlorooctadecane			73.2 %	49.1	-148	4110128	MS	01-Nov-24	8015B	

Cardinal Laboratories *=Accredited Analyte

PLEASE NOTE: Liability and Damages. Cardinal's liability and client's exclusive remedy for any claim arising, whether based in contract or tort, shall be limited to the amount paid by client for analyses. All claims, including those for negligence aring any other cause whistoever shall be deemed waived unless made in writing and received by Cardinal within thirty (30) days after completion of the applicable service. In no event shall Cardinal be liable for incidental or consequential damage including, without limitation, business interruptions, loss of use, or loss of profits incurred by client, its subsidiaries, affiliates or successors arising out of or related to the performance of the services hereunder by Cardinal, regardless of whether such claims is based upon any of the above stated reasons or otherwise. Results relate only to the samples identified above. This report shall not be reproduced except in full with written approval of Cardinal Laboratories.

Celey D. Keene

Celey D. Keene, Lab Director/Quality Manager



Analytical Results For:

TASMAN GEOSCIENCES 6899 PECOS ST. UNIT C DENVER CO, 80221 Project: 6242_E-LINE LEAK

Project Number: 6242

Project Manager: KYLE NORMAN

Fax To:

Reported: 05-Nov-24 16:01

V - 5 @ 2' H246668-15 (Soil)

Analyte	Result	MDL	Reporting Limit	Units	Dilution	Batch	Analyst	Analyzed	Method	Notes
			Cardina	ıl Laborat	tories					
Inorganic Compounds										
Chloride	160		16.0	mg/kg	4	4110167	HM	01-Nov-24	4500-Cl-B	
Volatile Organic Compound	ls by EPA Method	8021								
Benzene*	< 0.050		0.050	mg/kg	50	4103036	JH	01-Nov-24	8021B	
Toluene*	< 0.050		0.050	mg/kg	50	4103036	JH	01-Nov-24	8021B	
Ethylbenzene*	< 0.050		0.050	mg/kg	50	4103036	JH	01-Nov-24	8021B	
Total Xylenes*	< 0.150		0.150	mg/kg	50	4103036	JH	01-Nov-24	8021B	
Total BTEX	< 0.300		0.300	mg/kg	50	4103036	JH	01-Nov-24	8021B	
Surrogate: 4-Bromofluorobenzene (F	PID)		98.4 %	71.5	-134	4103036	JH	01-Nov-24	8021B	
Petroleum Hydrocarbons by	y GC FID									
GRO C6-C10*	<10.0		10.0	mg/kg	1	4110128	MS	01-Nov-24	8015B	
DRO >C10-C28*	<10.0		10.0	mg/kg	1	4110128	MS	01-Nov-24	8015B	
EXT DRO >C28-C36	<10.0		10.0	mg/kg	1	4110128	MS	01-Nov-24	8015B	
Surrogate: 1-Chlorooctane			78.3 %	48.2	-134	4110128	MS	01-Nov-24	8015B	
Surrogate: 1-Chlorooctadecane			74.5 %	49.1	-148	4110128	MS	01-Nov-24	8015B	

Cardinal Laboratories *=Accredited Analyte

PLEASE NOTE: Liability and Damages. Cardinal's liability and client's exclusive remedy for any claim arising, whether based in contract or tort, shall be limited to the amount paid by client for analyses. All claims, including those for negligence aring any other cause whistoever shall be deemed waived unless made in writing and received by Cardinal within thirty (30) days after completion of the applicable service. In no event shall Cardinal be liable for incidental or consequential damage including, without limitation, business interruptions, loss of use, or loss of profits incurred by client, its subsidiaries, affiliates or successors arising out of or related to the performance of the services hereunder by Cardinal, regardless of whether such claims is based upon any of the above stated reasons or otherwise. Results relate only to the samples identified above. This report shall not be reproduced except in full with written approval of Cardinal Laboratories.

Celey D. Keine



Analytical Results For:

TASMAN GEOSCIENCES 6899 PECOS ST. UNIT C DENVER CO, 80221 Project: 6242_E-LINE LEAK

Project Number: 6242

Project Manager: KYLE NORMAN

Fax To:

Reported: 05-Nov-24 16:01

V - 6 @ 0-0.5' H246668-16 (Soil)

Analyte	Result	MDL	Reporting Limit	Units	Dilution	Batch	Analyst	Analyzed	Method	Notes
			Cardina	al Laborat	tories					
Inorganic Compounds										
Chloride	16.0		16.0	mg/kg	4	4110167	HM	01-Nov-24	4500-Cl-B	
Volatile Organic Compound	s by EPA Method	8021								
Benzene*	< 0.050		0.050	mg/kg	50	4103036	JH	01-Nov-24	8021B	
Toluene*	< 0.050		0.050	mg/kg	50	4103036	JH	01-Nov-24	8021B	
Ethylbenzene*	< 0.050		0.050	mg/kg	50	4103036	JН	01-Nov-24	8021B	
Total Xylenes*	< 0.150		0.150	mg/kg	50	4103036	JН	01-Nov-24	8021B	
Total BTEX	< 0.300		0.300	mg/kg	50	4103036	JH	01-Nov-24	8021B	
Surrogate: 4-Bromofluorobenzene (P.	ID)		97.5 %	71.5	-134	4103036	JH	01-Nov-24	8021B	
Petroleum Hydrocarbons by	GC FID									
GRO C6-C10*	<10.0		10.0	mg/kg	1	4110128	MS	01-Nov-24	8015B	
DRO >C10-C28*	<10.0		10.0	mg/kg	1	4110128	MS	01-Nov-24	8015B	
EXT DRO >C28-C36	<10.0		10.0	mg/kg	1	4110128	MS	01-Nov-24	8015B	
Surrogate: 1-Chlorooctane			87.4 %	48.2	-134	4110128	MS	01-Nov-24	8015B	
Surrogate: 1-Chlorooctadecane			87.2 %	49.1	-148	4110128	MS	01-Nov-24	8015B	

Cardinal Laboratories *=Accredited Analyte

PLEASE NOTE: Liability and Damages. Cardinal's liability and client's exclusive remedy for any claim arising, whether based in contract or tort, shall be limited to the amount paid by client for analyses. All claims, including those for negligence aring any other cause whistoever shall be deemed waived unless made in writing and received by Cardinal within thirty (30) days after completion of the applicable service. In no event shall Cardinal be liable for incidental or consequential damage including, without limitation, business interruptions, loss of use, or loss of profits incurred by client, its subsidiaries, affiliates or successors arising out of or related to the performance of the services hereunder by Cardinal, regardless of whether such claims is based upon any of the above stated reasons or otherwise. Results relate only to the samples identified above. This report shall not be reproduced except in full with written approval of Cardinal Laboratories.

Celey D. Keene



Analytical Results For:

TASMAN GEOSCIENCES 6899 PECOS ST. UNIT C DENVER CO, 80221 Project: 6242_E-LINE LEAK

Project Number: 6242

Project Manager: KYLE NORMAN

Fax To:

Reported: 05-Nov-24 16:01

V - 6 @ 2' H246668-17 (Soil)

Analyte	Result	MDL	Reporting Limit	Units	Dilution	Batch	Analyst	Analyzed	Method	Notes
			Cardina	l Laborat	ories					
Inorganic Compounds										
Chloride	64.0		16.0	mg/kg	4	4110167	HM	01-Nov-24	4500-Cl-B	
Volatile Organic Compounds by	EPA Method	8021								
Benzene*	< 0.050		0.050	mg/kg	50	4110119	JH	01-Nov-24	8021B	
Toluene*	< 0.050		0.050	mg/kg	50	4110119	JH	01-Nov-24	8021B	
Ethylbenzene*	< 0.050		0.050	mg/kg	50	4110119	JH	01-Nov-24	8021B	
Total Xylenes*	< 0.150		0.150	mg/kg	50	4110119	JH	01-Nov-24	8021B	
Total BTEX	< 0.300		0.300	mg/kg	50	4110119	JH	01-Nov-24	8021B	
Surrogate: 4-Bromofluorobenzene (PID)			104 %	71.5	-134	4110119	ЈН	01-Nov-24	8021B	
Petroleum Hydrocarbons by GC	FID									
GRO C6-C10*	<10.0		10.0	mg/kg	1	4110128	MS	01-Nov-24	8015B	
DRO >C10-C28*	<10.0		10.0	mg/kg	1	4110128	MS	01-Nov-24	8015B	
EXT DRO >C28-C36	<10.0		10.0	mg/kg	1	4110128	MS	01-Nov-24	8015B	
Surrogate: 1-Chlorooctane			78.9 %	48.2	-134	4110128	MS	01-Nov-24	8015B	
Surrogate: 1-Chlorooctadecane			75.9 %	49.1	-148	4110128	MS	01-Nov-24	8015B	

Cardinal Laboratories *=Accredited Analyte

PLEASE NOTE: Liability and Damages. Cardinal's liability and client's exclusive remedy for any claim arising, whether based in contract or tort, shall be limited to the amount paid by client for analyses. All claims, including those for negligence aring any other cause whistoever shall be deemed waived unless made in writing and received by Cardinal within thirty (30) days after completion of the applicable service. In no event shall Cardinal be liable for incidental or consequential damage including, without limitation, business interruptions, loss of use, or loss of profits incurred by client, its subsidiaries, affiliates or successors arising out of or related to the performance of the services hereunder by Cardinal, regardless of whether such claims is based upon any of the above stated reasons or otherwise. Results relate only to the samples identified above. This report shall not be reproduced except in full with written approval of Cardinal Laboratories.

Celeg D. Keine



Analytical Results For:

TASMAN GEOSCIENCES 6899 PECOS ST. UNIT C DENVER CO, 80221 Project: 6242_E-LINE LEAK

Project Number: 6242

Project Manager: KYLE NORMAN

Fax To:

Reported: 05-Nov-24 16:01

V - 7 @ 0-0.5' H246668-18 (Soil)

Analyte	Result	MDL	Reporting Limit	Units	Dilution	Batch	Analyst	Analyzed	Method	Notes
			Cardina	l Laborat	ories					
Inorganic Compounds										
Chloride	16.0		16.0	mg/kg	4	4110521	CT	05-Nov-24	4500-Cl-B	
Volatile Organic Compounds	by EPA Method	8021								
Benzene*	< 0.050		0.050	mg/kg	50	4110423	JH	04-Nov-24	8021B	
Toluene*	< 0.050		0.050	mg/kg	50	4110423	JH	04-Nov-24	8021B	
Ethylbenzene*	< 0.050		0.050	mg/kg	50	4110423	JH	04-Nov-24	8021B	
Total Xylenes*	< 0.150		0.150	mg/kg	50	4110423	JH	04-Nov-24	8021B	
Total BTEX	< 0.300		0.300	mg/kg	50	4110423	JH	04-Nov-24	8021B	
Surrogate: 4-Bromofluorobenzene (PL	D)		105 %	71.5	-134	4110423	JH	04-Nov-24	8021B	
Petroleum Hydrocarbons by	GC FID									
GRO C6-C10*	<10.0		10.0	mg/kg	1	4110436	MS	04-Nov-24	8015B	
DRO >C10-C28*	<10.0		10.0	mg/kg	1	4110436	MS	04-Nov-24	8015B	
EXT DRO >C28-C36	<10.0		10.0	mg/kg	1	4110436	MS	04-Nov-24	8015B	
Surrogate: 1-Chlorooctane			94.7 %	48.2	-134	4110436	MS	04-Nov-24	8015B	
Surrogate: 1-Chlorooctadecane			83.6 %	49.1	-148	4110436	MS	04-Nov-24	8015B	

Cardinal Laboratories *=Accredited Analyte

PLEASE NOTE: Liability and Damages. Cardinal's liability and client's exclusive remedy for any claim arising, whether based in contract or tort, shall be limited to the amount paid by client for analyses. All claims, including those for negligence aring any other cause whistoever shall be deemed waived unless made in writing and received by Cardinal within thirty (30) days after completion of the applicable service. In no event shall Cardinal be liable for incidental or consequential damage including, without limitation, business interruptions, loss of use, or loss of profits incurred by client, its subsidiaries, affiliates or successors arising out of or related to the performance of the services hereunder by Cardinal, regardless of whether such claims is based upon any of the above stated reasons or otherwise. Results relate only to the samples identified above. This report shall not be reproduced except in full with written approval of Cardinal Laboratories.

Celey D. Keene



Analytical Results For:

TASMAN GEOSCIENCES 6899 PECOS ST. UNIT C DENVER CO, 80221 Project: 6242_E-LINE LEAK

Project Number: 6242

Project Manager: KYLE NORMAN

Fax To:

Reported: 05-Nov-24 16:01

V - 7 @ 2' H246668-19 (Soil)

Analyte	Result	MDL	Reporting Limit	Units	Dilution	Batch	Analyst	Analyzed	Method	Notes
			Cardina	al Laborat	ories					
Inorganic Compounds										
Chloride	64.0		16.0	mg/kg	4	4110167	HM	01-Nov-24	4500-Cl-B	
Volatile Organic Compound	s by EPA Method	8021								
Benzene*	< 0.050		0.050	mg/kg	50	4110119	JH	01-Nov-24	8021B	
Toluene*	< 0.050		0.050	mg/kg	50	4110119	JН	01-Nov-24	8021B	
Ethylbenzene*	< 0.050		0.050	mg/kg	50	4110119	JН	01-Nov-24	8021B	
Total Xylenes*	< 0.150		0.150	mg/kg	50	4110119	JH	01-Nov-24	8021B	
Total BTEX	< 0.300		0.300	mg/kg	50	4110119	JH	01-Nov-24	8021B	
Surrogate: 4-Bromofluorobenzene (P.	ID)		104 %	71.5	-134	4110119	JH	01-Nov-24	8021B	
Petroleum Hydrocarbons by	GC FID									
GRO C6-C10*	<10.0		10.0	mg/kg	1	4110128	MS	01-Nov-24	8015B	
DRO >C10-C28*	<10.0		10.0	mg/kg	1	4110128	MS	01-Nov-24	8015B	
EXT DRO >C28-C36	<10.0		10.0	mg/kg	1	4110128	MS	01-Nov-24	8015B	
Surrogate: 1-Chlorooctane			84.0 %	48.2	-134	4110128	MS	01-Nov-24	8015B	
Surrogate: 1-Chlorooctadecane			80.8 %	49.1	-148	4110128	MS	01-Nov-24	8015B	

Cardinal Laboratories *=Accredited Analyte

PLEASE NOTE: Liability and Damages. Cardinal's liability and client's exclusive remedy for any claim arising, whether based in contract or tort, shall be limited to the amount paid by client for analyses. All claims, including those for negligence aring any other cause whistoever shall be deemed waived unless made in writing and received by Cardinal within thirty (30) days after completion of the applicable service. In no event shall Cardinal be liable for incidental or consequential damage including, without limitation, business interruptions, loss of use, or loss of profits incurred by client, its subsidiaries, affiliates or successors arising out of or related to the performance of the services hereunder by Cardinal, regardless of whether such claims is based upon any of the above stated reasons or otherwise. Results relate only to the samples identified above. This report shall not be reproduced except in full with written approval of Cardinal Laboratories.

Celey D. Keine

Celey D. Keene, Lab Director/Quality Manager



Analytical Results For:

TASMAN GEOSCIENCES 6899 PECOS ST. UNIT C DENVER CO, 80221 Project: 6242_E-LINE LEAK

Project Number: 6242

Project Manager: KYLE NORMAN

Fax To:

Reported: 05-Nov-24 16:01

V - 7 @ 4' H246668-20 (Soil)

Analyte	Result	MDL	Reporting Limit	Units	Dilution	Batch	Analyst	Analyzed	Method	Notes
			Cardina	l Laborat	tories					
Inorganic Compounds										
Chloride	80.0		16.0	mg/kg	4	4110167	HM	01-Nov-24	4500-Cl-B	
Volatile Organic Compounds by	EPA Method	8021								
Benzene*	< 0.050		0.050	mg/kg	50	4110119	JH	01-Nov-24	8021B	
Toluene*	< 0.050		0.050	mg/kg	50	4110119	JН	01-Nov-24	8021B	
Ethylbenzene*	< 0.050		0.050	mg/kg	50	4110119	JH	01-Nov-24	8021B	
Total Xylenes*	< 0.150		0.150	mg/kg	50	4110119	JH	01-Nov-24	8021B	
Total BTEX	< 0.300		0.300	mg/kg	50	4110119	JH	01-Nov-24	8021B	
Surrogate: 4-Bromofluorobenzene (PID)			104 %	71.5	-134	4110119	ЈН	01-Nov-24	8021B	
Petroleum Hydrocarbons by GO	C FID									
GRO C6-C10*	<10.0		10.0	mg/kg	1	4110128	MS	01-Nov-24	8015B	
DRO >C10-C28*	<10.0		10.0	mg/kg	1	4110128	MS	01-Nov-24	8015B	
EXT DRO >C28-C36	<10.0		10.0	mg/kg	1	4110128	MS	01-Nov-24	8015B	
Surrogate: 1-Chlorooctane			82.4 %	48.2	-134	4110128	MS	01-Nov-24	8015B	
Surrogate: 1-Chlorooctadecane			82.2 %	49.1	-148	4110128	MS	01-Nov-24	8015B	

Cardinal Laboratories *=Accredited Analyte

PLEASE NOTE: Liability and Damages. Cardinal's liability and client's exclusive remedy for any claim arising, whether based in contract or tort, shall be limited to the amount paid by client for analyses. All claims, including those for negligence aring any other cause whistoever shall be deemed waived unless made in writing and received by Cardinal within thirty (30) days after completion of the applicable service. In no event shall Cardinal be liable for incidental or consequential damage including, without limitation, business interruptions, loss of use, or loss of profits incurred by client, its subsidiaries, affiliates or successors arising out of or related to the performance of the services hereunder by Cardinal, regardless of whether such claims is based upon any of the above stated reasons or otherwise. Results relate only to the samples identified above. This report shall not be reproduced except in full with written approval of Cardinal Laboratories.

Celey D. Keene

Celey D. Keene, Lab Director/Quality Manager



Analytical Results For:

TASMAN GEOSCIENCES 6899 PECOS ST. UNIT C DENVER CO, 80221 Project: 6242_E-LINE LEAK

Project Number: 6242

Project Manager: KYLE NORMAN

Fax To:

Reported: 05-Nov-24 16:01

V - 8 @ 0-0.5' H246668-21 (Soil)

Analyte	Result	MDL	Reporting Limit	Units	Dilution	Batch	Analyst	Analyzed	Method	Notes
			Cardina	l Laborat	ories					
Inorganic Compounds										
Chloride	32.0		16.0	mg/kg	4	4110521	CT	05-Nov-24	4500-Cl-B	
Volatile Organic Compound	s by EPA Method	8021								
Benzene*	< 0.050		0.050	mg/kg	50	4110423	JH	04-Nov-24	8021B	
Toluene*	< 0.050		0.050	mg/kg	50	4110423	JH	04-Nov-24	8021B	
Ethylbenzene*	< 0.050		0.050	mg/kg	50	4110423	JH	04-Nov-24	8021B	
Total Xylenes*	< 0.150		0.150	mg/kg	50	4110423	JH	04-Nov-24	8021B	
Total BTEX	< 0.300		0.300	mg/kg	50	4110423	JH	04-Nov-24	8021B	
Surrogate: 4-Bromofluorobenzene (Pa	ID)		104 %	71.5	-134	4110423	JH	04-Nov-24	8021B	
Petroleum Hydrocarbons by	GC FID									
GRO C6-C10*	<10.0		10.0	mg/kg	1	4110436	MS	04-Nov-24	8015B	
DRO >C10-C28*	<10.0		10.0	mg/kg	1	4110436	MS	04-Nov-24	8015B	
EXT DRO >C28-C36	<10.0		10.0	mg/kg	1	4110436	MS	04-Nov-24	8015B	
Surrogate: 1-Chlorooctane			106 %	48.2	-134	4110436	MS	04-Nov-24	8015B	
Surrogate: 1-Chlorooctadecane			92.0 %	49.1	-148	4110436	MS	04-Nov-24	8015B	

Cardinal Laboratories *=Accredited Analyte

PLEASE NOTE: Liability and Damages. Cardinal's liability and client's exclusive remedy for any claim arising, whether based in contract or tort, shall be limited to the amount paid by client for analyses. All claims, including those for negligence aring any other cause whistoever shall be deemed waived unless made in writing and received by Cardinal within thirty (30) days after completion of the applicable service. In no event shall Cardinal be liable for incidental or consequential damage including, without limitation, business interruptions, loss of use, or loss of profits incurred by client, its subsidiaries, affiliates or successors arising out of or related to the performance of the services hereunder by Cardinal, regardless of whether such claims is based upon any of the above stated reasons or otherwise. Results relate only to the samples identified above. This report shall not be reproduced except in full with written approval of Cardinal Laboratories.

Celeg D. Keene



Analytical Results For:

TASMAN GEOSCIENCES 6899 PECOS ST. UNIT C DENVER CO, 80221 Project: 6242_E-LINE LEAK

Project Number: 6242

Project Manager: KYLE NORMAN

Fax To:

Reported: 05-Nov-24 16:01

V - 8 @ 4' H246668-23 (Soil)

Analyte	Result	MDL	Reporting Limit	Units	Dilution	Batch	Analyst	Analyzed	Method	Notes
			Cardina	ıl Laborat	tories					
Inorganic Compounds										
Chloride	208		16.0	mg/kg	4	4110167	HM	01-Nov-24	4500-Cl-B	
Volatile Organic Compounds	by EPA Method	8021								
Benzene*	< 0.050		0.050	mg/kg	50	4110119	JH	01-Nov-24	8021B	
Toluene*	< 0.050		0.050	mg/kg	50	4110119	JH	01-Nov-24	8021B	
Ethylbenzene*	< 0.050		0.050	mg/kg	50	4110119	JH	01-Nov-24	8021B	
Total Xylenes*	< 0.150		0.150	mg/kg	50	4110119	JH	01-Nov-24	8021B	
Total BTEX	< 0.300		0.300	mg/kg	50	4110119	JH	01-Nov-24	8021B	
Surrogate: 4-Bromofluorobenzene (PII	D)		104 %	71.5	-134	4110119	JH	01-Nov-24	8021B	
Petroleum Hydrocarbons by	GC FID									
GRO C6-C10*	<10.0		10.0	mg/kg	1	4110128	MS	01-Nov-24	8015B	
DRO >C10-C28*	<10.0		10.0	mg/kg	1	4110128	MS	01-Nov-24	8015B	
EXT DRO >C28-C36	<10.0		10.0	mg/kg	1	4110128	MS	01-Nov-24	8015B	
Surrogate: 1-Chlorooctane			75.1 %	48.2	-134	4110128	MS	01-Nov-24	8015B	
Surrogate: 1-Chlorooctadecane			73.3 %	49.1	-148	4110128	MS	01-Nov-24	8015B	

Cardinal Laboratories *=Accredited Analyte

PLEASE NOTE: Liability and Damages. Cardinal's liability and client's exclusive remedy for any claim arising, whether based in contract or tort, shall be limited to the amount paid by client for analyses. All claims, including those for negligence aring any other cause whistoever shall be deemed waived unless made in writing and received by Cardinal within thirty (30) days after completion of the applicable service. In no event shall Cardinal be liable for incidental or consequential damage including, without limitation, business interruptions, loss of use, or loss of profits incurred by client, its subsidiaries, affiliates or successors arising out of or related to the performance of the services hereunder by Cardinal, regardless of whether such claims is based upon any of the above stated reasons or otherwise. Results relate only to the samples identified above. This report shall not be reproduced except in full with written approval of Cardinal Laboratories.

Celey D. Keene



Analytical Results For:

TASMAN GEOSCIENCES 6899 PECOS ST. UNIT C DENVER CO, 80221 Project: 6242_E-LINE LEAK

Project Number: 6242

Project Manager: KYLE NORMAN

Fax To:

Reported: 05-Nov-24 16:01

V - 8 @ 8' H246668-25 (Soil)

Analyte	Result	MDL	Reporting Limit	Units	Dilution	Batch	Analyst	Analyzed	Method	Notes
			Cardina	al Laborat	ories					
Inorganic Compounds										
Chloride	80.0		16.0	mg/kg	4	4110167	HM	01-Nov-24	4500-Cl-B	
Volatile Organic Compound	s by EPA Method	8021								
Benzene*	< 0.050		0.050	mg/kg	50	4110119	JН	01-Nov-24	8021B	
Toluene*	< 0.050		0.050	mg/kg	50	4110119	JН	01-Nov-24	8021B	
Ethylbenzene*	< 0.050		0.050	mg/kg	50	4110119	JH	01-Nov-24	8021B	
Total Xylenes*	< 0.150		0.150	mg/kg	50	4110119	JН	01-Nov-24	8021B	
Total BTEX	< 0.300		0.300	mg/kg	50	4110119	JH	01-Nov-24	8021B	
Surrogate: 4-Bromofluorobenzene (P.	ID)		103 %	71.5	-134	4110119	JH	01-Nov-24	8021B	
Petroleum Hydrocarbons by	GC FID									
GRO C6-C10*	<10.0		10.0	mg/kg	1	4110128	MS	01-Nov-24	8015B	
DRO >C10-C28*	<10.0		10.0	mg/kg	1	4110128	MS	01-Nov-24	8015B	
EXT DRO >C28-C36	<10.0		10.0	mg/kg	1	4110128	MS	01-Nov-24	8015B	
Surrogate: 1-Chlorooctane			81.8 %	48.2	-134	4110128	MS	01-Nov-24	8015B	
Surrogate: 1-Chlorooctadecane			81.5 %	49.1	-148	4110128	MS	01-Nov-24	8015B	

Cardinal Laboratories *=Accredited Analyte

PLEASE NOTE: Liability and Damages. Cardinal's liability and client's exclusive remedy for any claim arising, whether based in contract or tort, shall be limited to the amount paid by client for analyses. All claims, including those for negligence aring any other cause whistoever shall be deemed waived unless made in writing and received by Cardinal within thirty (30) days after completion of the applicable service. In no event shall Cardinal be liable for incidental or consequential damage including, without limitation, business interruptions, loss of use, or loss of profits incurred by client, its subsidiaries, affiliates or successors arising out of or related to the performance of the services hereunder by Cardinal, regardless of whether such claims is based upon any of the above stated reasons or otherwise. Results relate only to the samples identified above. This report shall not be reproduced except in full with written approval of Cardinal Laboratories.

Celey D. Keene

Celey D. Keene, Lab Director/Quality Manager



Analytical Results For:

TASMAN GEOSCIENCES 6899 PECOS ST. UNIT C DENVER CO, 80221 Project: 6242_E-LINE LEAK

Project Number: 6242

Project Manager: KYLE NORMAN

Fax To:

Reported: 05-Nov-24 16:01

V - 9 @ 0-0.5' H246668-26 (Soil)

Analyte	Result	MDL	Reporting Limit	Units	Dilution	Batch	Analyst	Analyzed	Method	Notes
			Cardina	l Laborat	ories					
Inorganic Compounds										
Chloride	96.0		16.0	mg/kg	4	4110520	AC	05-Nov-24	4500-Cl-B	
Volatile Organic Compounds	by EPA Method	8021								
Benzene*	< 0.050		0.050	mg/kg	50	4103136	JH	05-Nov-24	8021B	
Toluene*	< 0.050		0.050	mg/kg	50	4103136	JH	05-Nov-24	8021B	
Ethylbenzene*	< 0.050		0.050	mg/kg	50	4103136	ЈН	05-Nov-24	8021B	
Total Xylenes*	< 0.150		0.150	mg/kg	50	4103136	JH	05-Nov-24	8021B	
Total BTEX	< 0.300		0.300	mg/kg	50	4103136	JH	05-Nov-24	8021B	
Surrogate: 4-Bromofluorobenzene (PID))		101 %	71.5	-134	4103136	ЈН	05-Nov-24	8021B	
Petroleum Hydrocarbons by C	GC FID									
GRO C6-C10*	<10.0		10.0	mg/kg	1	4110436	MS	04-Nov-24	8015B	
DRO >C10-C28*	<10.0		10.0	mg/kg	1	4110436	MS	04-Nov-24	8015B	
EXT DRO >C28-C36	<10.0		10.0	mg/kg	1	4110436	MS	04-Nov-24	8015B	
Surrogate: 1-Chlorooctane			106 %	48.2	-134	4110436	MS	04-Nov-24	8015B	
Surrogate: 1-Chlorooctadecane			91.8 %	49.1	-148	4110436	MS	04-Nov-24	8015B	

Cardinal Laboratories *=Accredited Analyte

PLEASE NOTE: Liability and Damages. Cardinal's liability and client's exclusive remedy for any claim arising, whether based in contract or tort, shall be limited to the amount paid by client for analyses. All claims, including those for negligence aring any other cause whistoever shall be deemed waived unless made in writing and received by Cardinal within thirty (30) days after completion of the applicable service. In no event shall Cardinal be liable for incidental or consequential damage including, without limitation, business interruptions, loss of use, or loss of profits incurred by client, its subsidiaries, affiliates or successors arising out of or related to the performance of the services hereunder by Cardinal, regardless of whether such claims is based upon any of the above stated reasons or otherwise. Results relate only to the samples identified above. This report shall not be reproduced except in full with written approval of Cardinal Laboratories.

Celey D. Keine

Celey D. Keene, Lab Director/Quality Manager



Analytical Results For:

TASMAN GEOSCIENCES 6899 PECOS ST. UNIT C DENVER CO, 80221 Project: 6242_E-LINE LEAK

Project Number: 6242

Project Manager: KYLE NORMAN

Fax To:

Reported: 05-Nov-24 16:01

V - 9 @ 2' H246668-27 (Soil)

Analyte	Result	MDL	Reporting Limit	Units	Dilution	Batch	Analyst	Analyzed	Method	Notes
			Cardina	l Laborat	ories					
Inorganic Compounds										
Chloride	192		16.0	mg/kg	4	4110167	НМ	01-Nov-24	4500-Cl-B	
Volatile Organic Compounds	by EPA Method	8021								
Benzene*	< 0.050		0.050	mg/kg	50	4110119	JH	01-Nov-24	8021B	
Toluene*	< 0.050		0.050	mg/kg	50	4110119	JH	01-Nov-24	8021B	
Ethylbenzene*	< 0.050		0.050	mg/kg	50	4110119	JH	01-Nov-24	8021B	
Total Xylenes*	< 0.150		0.150	mg/kg	50	4110119	JH	01-Nov-24	8021B	
Total BTEX	< 0.300		0.300	mg/kg	50	4110119	JH	01-Nov-24	8021B	
Surrogate: 4-Bromofluorobenzene (PL	Surrogate: 4-Bromofluorobenzene (PID)		107 %	% 71.5-134		4110119	JH	01-Nov-24	8021B	
Petroleum Hydrocarbons by	GC FID									
GRO C6-C10*	<10.0		10.0	mg/kg	1	4110128	MS	01-Nov-24	8015B	
DRO >C10-C28*	<10.0		10.0	mg/kg	1	4110128	MS	01-Nov-24	8015B	
EXT DRO >C28-C36	<10.0		10.0	mg/kg	1	4110128	MS	01-Nov-24	8015B	
Surrogate: 1-Chlorooctane			79.7 %	48.2	-134	4110128	MS	01-Nov-24	8015B	
Surrogate: 1-Chlorooctadecane			76.2 %	49.1	-148	4110128	MS	01-Nov-24	8015B	

Cardinal Laboratories *=Accredited Analyte

PLEASE NOTE: Liability and Damages. Cardinal's liability and client's exclusive remedy for any claim arising, whether based in contract or tort, shall be limited to the amount paid by client for analyses. All claims, including those for negligence aring any other cause whistoever shall be deemed waived unless made in writing and received by Cardinal within thirty (30) days after completion of the applicable service. In no event shall Cardinal be liable for incidental or consequential damage including, without limitation, business interruptions, loss of use, or loss of profits incurred by client, its subsidiaries, affiliates or successors arising out of or related to the performance of the services hereunder by Cardinal, regardless of whether such claims is based upon any of the above stated reasons or otherwise. Results relate only to the samples identified above. This report shall not be reproduced except in full with written approval of Cardinal Laboratories.

Celey D. Keene



Analytical Results For:

TASMAN GEOSCIENCES 6899 PECOS ST. UNIT C DENVER CO, 80221 Project: 6242_E-LINE LEAK

Project Number: 6242

Project Manager: KYLE NORMAN

Fax To:

Reported: 05-Nov-24 16:01

V - 9 @ 4' H246668-28 (Soil)

Analyte	Result	MDL	Reporting Limit	Units	Dilution	Batch	Analyst	Analyzed	Method	Notes
			Cardina	ıl Laborat	tories					
Inorganic Compounds										
Chloride	160		16.0	mg/kg	4	4110167	HM	01-Nov-24	4500-Cl-B	
Volatile Organic Compound	ls by EPA Method	8021								
Benzene*	< 0.050		0.050	mg/kg	50	4110119	JH	01-Nov-24	8021B	
Toluene*	< 0.050		0.050	mg/kg	50	4110119	JH	01-Nov-24	8021B	
Ethylbenzene*	< 0.050		0.050	mg/kg	50	4110119	JH	01-Nov-24	8021B	
Total Xylenes*	< 0.150		0.150	mg/kg	50	4110119	JH	01-Nov-24	8021B	
Total BTEX	< 0.300		0.300	mg/kg	50	4110119	JH	01-Nov-24	8021B	
Surrogate: 4-Bromofluorobenzene (F	Surrogate: 4-Bromofluorobenzene (PID)		102 %	71.5-134		4110119	JH	01-Nov-24	8021B	
Petroleum Hydrocarbons by	y GC FID									
GRO C6-C10*	<10.0		10.0	mg/kg	1	4110128	MS	01-Nov-24	8015B	
DRO >C10-C28*	<10.0		10.0	mg/kg	1	4110128	MS	01-Nov-24	8015B	
EXT DRO >C28-C36	<10.0		10.0	mg/kg	1	4110128	MS	01-Nov-24	8015B	
Surrogate: 1-Chlorooctane			81.3 %	48.2	-134	4110128	MS	01-Nov-24	8015B	
Surrogate: 1-Chlorooctadecane			76.9 %	49.1	-148	4110128	MS	01-Nov-24	8015B	

Cardinal Laboratories *=Accredited Analyte

PLEASE NOTE: Liability and Damages. Cardinal's liability and client's exclusive remedy for any claim arising, whether based in contract or tort, shall be limited to the amount paid by client for analyses. All claims, including those for negligence aring any other cause whistoever shall be deemed waived unless made in writing and received by Cardinal within thirty (30) days after completion of the applicable service. In no event shall Cardinal be liable for incidental or consequential damage including, without limitation, business interruptions, loss of use, or loss of profits incurred by client, its subsidiaries, affiliates or successors arising out of or related to the performance of the services hereunder by Cardinal, regardless of whether such claims is based upon any of the above stated reasons or otherwise. Results relate only to the samples identified above. This report shall not be reproduced except in full with written approval of Cardinal Laboratories.

Celey D. Keene



Analytical Results For:

TASMAN GEOSCIENCES 6899 PECOS ST. UNIT C DENVER CO, 80221 Project: 6242_E-LINE LEAK

Project Number: 6242

Project Manager: KYLE NORMAN

Fax To:

Reported: 05-Nov-24 16:01

V - 10 @ 0-0.5' H246668-29 (Soil)

Analyte	Result	MDL	Reporting Limit	Units	Dilution	Batch	Analyst	Analyzed	Method	Notes	
Cardinal Laboratories											
Inorganic Compounds											
Chloride	32.0		16.0	mg/kg	4	4110520	AC	05-Nov-24	4500-Cl-B		
Volatile Organic Compounds	by EPA Method	8021									
Benzene*	< 0.050		0.050	mg/kg	50	4110428	ЈН	05-Nov-24	8021B		
Toluene*	< 0.050		0.050	mg/kg	50	4110428	JH	05-Nov-24	8021B		
Ethylbenzene*	< 0.050		0.050	mg/kg	50	4110428	JH	05-Nov-24	8021B		
Total Xylenes*	< 0.150		0.150	mg/kg	50	4110428	ЈН	05-Nov-24	8021B		
Total BTEX	< 0.300		0.300	mg/kg	50	4110428	JH	05-Nov-24	8021B		
Surrogate: 4-Bromofluorobenzene (Pla	D)		99.7 %	71.5-134		4110428	JH	05-Nov-24	8021B		
Petroleum Hydrocarbons by	GC FID										
GRO C6-C10*	<10.0		10.0	mg/kg	1	4110436	MS	04-Nov-24	8015B		
DRO >C10-C28*	<10.0		10.0	mg/kg	1	4110436	MS	04-Nov-24	8015B		
EXT DRO >C28-C36	<10.0		10.0	mg/kg	1	4110436	MS	04-Nov-24	8015B		
Surrogate: 1-Chlorooctane			89.6 %	48.2	-134	4110436	MS	04-Nov-24	8015B		
Surrogate: 1-Chlorooctadecane			75.9 %	49.1	-148	4110436	MS	04-Nov-24	8015B		

Cardinal Laboratories *=Accredited Analyte

PLEASE NOTE: Liability and Damages. Cardinal's liability and client's exclusive remedy for any claim arising, whether based in contract or tort, shall be limited to the amount paid by client for analyses. All claims, including those for negligence aring any other cause whistoever shall be deemed waived unless made in writing and received by Cardinal within thirty (30) days after completion of the applicable service. In no event shall Cardinal be liable for incidental or consequential damage including, without limitation, business interruptions, loss of use, or loss of profits incurred by client, its subsidiaries, affiliates or successors arising out of or related to the performance of the services hereunder by Cardinal, regardless of whether such claims is based upon any of the above stated reasons or otherwise. Results relate only to the samples identified above. This report shall not be reproduced except in full with written approval of Cardinal Laboratories.

Celey D. Keene



Analytical Results For:

TASMAN GEOSCIENCES 6899 PECOS ST. UNIT C DENVER CO, 80221 Project: 6242_E-LINE LEAK

Project Number: 6242

Project Manager: KYLE NORMAN

Fax To:

Reported: 05-Nov-24 16:01

V - 10 @ 4' H246668-31 (Soil)

Analyte	Result	MDL	Reporting Limit	Units	Dilution	Batch	Analyst	Analyzed	Method	Notes
			Cardina	al Laborat	tories					
Inorganic Compounds										
Chloride	112		16.0	mg/kg	4	4110167	HM	01-Nov-24	4500-Cl-B	
Volatile Organic Compound	ls by EPA Method	8021								
Benzene*	< 0.050		0.050	mg/kg	50	4110119	JH	01-Nov-24	8021B	
Toluene*	< 0.050		0.050	mg/kg	50	4110119	JH	01-Nov-24	8021B	
Ethylbenzene*	< 0.050		0.050	mg/kg	50	4110119	JH	01-Nov-24	8021B	
Total Xylenes*	< 0.150		0.150	mg/kg	50	4110119	JH	01-Nov-24	8021B	
Total BTEX	< 0.300		0.300	mg/kg	50	4110119	JH	01-Nov-24	8021B	
Surrogate: 4-Bromofluorobenzene (F	PID)		104 %	71.5	-134	4110119	JH	01-Nov-24	8021B	
Petroleum Hydrocarbons by	GC FID									
GRO C6-C10*	<10.0		10.0	mg/kg	1	4110128	MS	01-Nov-24	8015B	
DRO >C10-C28*	<10.0		10.0	mg/kg	1	4110128	MS	01-Nov-24	8015B	
EXT DRO >C28-C36	<10.0		10.0	mg/kg	1	4110128	MS	01-Nov-24	8015B	
Surrogate: 1-Chlorooctane			85.6 %	48.2	-134	4110128	MS	01-Nov-24	8015B	
Surrogate: 1-Chlorooctadecane			83.2 %	49.1	-148	4110128	MS	01-Nov-24	8015B	

Cardinal Laboratories *=Accredited Analyte

PLEASE NOTE: Liability and Damages. Cardinal's liability and client's exclusive remedy for any claim arising, whether based in contract or tort, shall be limited to the amount paid by client for analyses. All claims, including those for negligence aring any other cause whistoever shall be deemed waived unless made in writing and received by Cardinal within thirty (30) days after completion of the applicable service. In no event shall Cardinal be liable for incidental or consequential damage including, without limitation, business interruptions, loss of use, or loss of profits incurred by client, its subsidiaries, affiliates or successors arising out of or related to the performance of the services hereunder by Cardinal, regardless of whether such claims is based upon any of the above stated reasons or otherwise. Results relate only to the samples identified above. This report shall not be reproduced except in full with written approval of Cardinal Laboratories.

Celeg D. Keine



Analytical Results For:

TASMAN GEOSCIENCES 6899 PECOS ST. UNIT C DENVER CO, 80221 Project: 6242_E-LINE LEAK

Project Number: 6242

Project Manager: KYLE NORMAN

Fax To:

Reported: 05-Nov-24 16:01

V - 10 @ 8' H246668-33 (Soil)

Analyte	Result	MDL	Reporting Limit	Units	Dilution	Batch	Analyst	Analyzed	Method	Notes
			Cardina	ıl Laborat	tories					
Inorganic Compounds										
Chloride	96.0		16.0	mg/kg	4	4110167	HM	01-Nov-24	4500-Cl-B	
Volatile Organic Compound	ls by EPA Method	8021								
Benzene*	< 0.050		0.050	mg/kg	50	4110119	JH	01-Nov-24	8021B	
Toluene*	< 0.050		0.050	mg/kg	50	4110119	JH	01-Nov-24	8021B	
Ethylbenzene*	< 0.050		0.050	mg/kg	50	4110119	JH	01-Nov-24	8021B	
Total Xylenes*	< 0.150		0.150	mg/kg	50	4110119	JH	01-Nov-24	8021B	
Total BTEX	< 0.300		0.300	mg/kg	50	4110119	JH	01-Nov-24	8021B	
Surrogate: 4-Bromofluorobenzene (F	PID)		103 %	71.5	-134	4110119	JH	01-Nov-24	8021B	
Petroleum Hydrocarbons by	GC FID									
GRO C6-C10*	<10.0		10.0	mg/kg	1	4110128	MS	01-Nov-24	8015B	
DRO >C10-C28*	<10.0		10.0	mg/kg	1	4110128	MS	01-Nov-24	8015B	
EXT DRO >C28-C36	<10.0		10.0	mg/kg	1	4110128	MS	01-Nov-24	8015B	
Surrogate: 1-Chlorooctane			84.8 %	48.2	-134	4110128	MS	01-Nov-24	8015B	
Surrogate: 1-Chlorooctadecane			80.5 %	49.1	-148	4110128	MS	01-Nov-24	8015B	

Cardinal Laboratories *=Accredited Analyte

PLEASE NOTE: Liability and Damages. Cardinal's liability and client's exclusive remedy for any claim arising, whether based in contract or tort, shall be limited to the amount paid by client for analyses. All claims, including those for negligence aring any other cause whistoever shall be deemed waived unless made in writing and received by Cardinal within thirty (30) days after completion of the applicable service. In no event shall Cardinal be liable for incidental or consequential damage including, without limitation, business interruptions, loss of use, or loss of profits incurred by client, its subsidiaries, affiliates or successors arising out of or related to the performance of the services hereunder by Cardinal, regardless of whether such claims is based upon any of the above stated reasons or otherwise. Results relate only to the samples identified above. This report shall not be reproduced except in full with written approval of Cardinal Laboratories.

Celey D. Keene



Analytical Results For:

TASMAN GEOSCIENCES 6899 PECOS ST. UNIT C DENVER CO, 80221 Project: 6242_E-LINE LEAK

Project Number: 6242

Project Manager: KYLE NORMAN

Fax To:

Reported: 05-Nov-24 16:01

V - 11 @ 0-0.5' H246668-34 (Soil)

Analyte	Result	MDL	Reporting Limit	Units	Dilution	Batch	Analyst	Analyzed	Method	Notes
			Cardina	l Laborat	ories					
Inorganic Compounds										
Chloride	16.0		16.0	mg/kg	4	4110167	НМ	01-Nov-24	4500-Cl-B	
Volatile Organic Compounds	by EPA Method	8021								
Benzene*	< 0.050		0.050	mg/kg	50	4110127	JH	01-Nov-24	8021B	
Toluene*	< 0.050		0.050	mg/kg	50	4110127	JH	01-Nov-24	8021B	
Ethylbenzene*	< 0.050		0.050	mg/kg	50	4110127	JН	01-Nov-24	8021B	
Total Xylenes*	< 0.150		0.150	mg/kg	50	4110127	JH	01-Nov-24	8021B	
Total BTEX	< 0.300		0.300	mg/kg	50	4110127	JH	01-Nov-24	8021B	
Surrogate: 4-Bromofluorobenzene (PID))		98.6 %	71.5-134		4110127	ЈН	01-Nov-24	8021B	
Petroleum Hydrocarbons by C	GC FID									
GRO C6-C10*	<10.0		10.0	mg/kg	1	4110128	MS	02-Nov-24	8015B	
DRO >C10-C28*	<10.0		10.0	mg/kg	1	4110128	MS	02-Nov-24	8015B	
EXT DRO >C28-C36	<10.0		10.0	mg/kg	1	4110128	MS	02-Nov-24	8015B	
Surrogate: 1-Chlorooctane			83.4 %	48.2	-134	4110128	MS	02-Nov-24	8015B	
Surrogate: 1-Chlorooctadecane			78.4 %	49.1	-148	4110128	MS	02-Nov-24	8015B	

Cardinal Laboratories *=Accredited Analyte

PLEASE NOTE: Liability and Damages. Cardinal's liability and client's exclusive remedy for any claim arising, whether based in contract or tort, shall be limited to the amount paid by client for analyses. All claims, including those for negligence aring any other cause whistoever shall be deemed waived unless made in writing and received by Cardinal within thirty (30) days after completion of the applicable service. In no event shall Cardinal be liable for incidental or consequential damage including, without limitation, business interruptions, loss of use, or loss of profits incurred by client, its subsidiaries, affiliates or successors arising out of or related to the performance of the services hereunder by Cardinal, regardless of whether such claims is based upon any of the above stated reasons or otherwise. Results relate only to the samples identified above. This report shall not be reproduced except in full with written approval of Cardinal Laboratories.

Celey D. Keene



Analytical Results For:

TASMAN GEOSCIENCES 6899 PECOS ST. UNIT C DENVER CO, 80221 Project: 6242_E-LINE LEAK

Project Number: 6242

Project Manager: KYLE NORMAN

Fax To:

Reported: 05-Nov-24 16:01

V - 11 @ 2' H246668-35 (Soil)

Analyte	Result	MDL	Reporting Limit	Units	Dilution	Batch	Analyst	Analyzed	Method	Notes
			Cardina	l Laborat	ories					
Inorganic Compounds										
Chloride	96.0		16.0	mg/kg	4	4110302	AC	03-Nov-24	4500-Cl-B	
Volatile Organic Compounds by	EPA Method	8021								
Benzene*	< 0.050		0.050	mg/kg	50	4110127	JH	01-Nov-24	8021B	
Toluene*	< 0.050		0.050	mg/kg	50	4110127	JH	01-Nov-24	8021B	
Ethylbenzene*	< 0.050		0.050	mg/kg	50	4110127	JH	01-Nov-24	8021B	
Total Xylenes*	< 0.150		0.150	mg/kg	50	4110127	JH	01-Nov-24	8021B	
Total BTEX	< 0.300		0.300	mg/kg	50	4110127	JH	01-Nov-24	8021B	
Surrogate: 4-Bromofluorobenzene (PID)			99.3 %	71.5	-134	4110127	ЈН	01-Nov-24	8021B	
Petroleum Hydrocarbons by GC	FID									
GRO C6-C10*	<10.0		10.0	mg/kg	1	4110128	MS	02-Nov-24	8015B	
DRO >C10-C28*	<10.0		10.0	mg/kg	1	4110128	MS	02-Nov-24	8015B	
EXT DRO >C28-C36	<10.0		10.0	mg/kg	1	4110128	MS	02-Nov-24	8015B	
Surrogate: 1-Chlorooctane			87.6 %	48.2	-134	4110128	MS	02-Nov-24	8015B	
Surrogate: 1-Chlorooctadecane			86.1 %	49.1	-148	4110128	MS	02-Nov-24	8015B	

Cardinal Laboratories *=Accredited Analyte

PLEASE NOTE: Liability and Damages. Cardinal's liability and client's exclusive remedy for any claim arising, whether based in contract or tort, shall be limited to the amount paid by client for analyses. All claims, including those for negligence aring any other cause whistoever shall be deemed waived unless made in writing and received by Cardinal within thirty (30) days after completion of the applicable service. In no event shall Cardinal be liable for incidental or consequential damage including, without limitation, business interruptions, loss of use, or loss of profits incurred by client, its subsidiaries, affiliates or successors arising out of or related to the performance of the services hereunder by Cardinal, regardless of whether such claims is based upon any of the above stated reasons or otherwise. Results relate only to the samples identified above. This report shall not be reproduced except in full with written approval of Cardinal Laboratories.

Celey D. Keene



Analytical Results For:

TASMAN GEOSCIENCES 6899 PECOS ST. UNIT C DENVER CO, 80221 Project: 6242_E-LINE LEAK

Project Number: 6242

Project Manager: KYLE NORMAN

Fax To:

Reported: 05-Nov-24 16:01

V - 12 @ 0-0.5' H246668-36 (Soil)

Analyte	Result	MDL	Reporting Limit	Units	Dilution	Batch	Analyst	Analyzed	Method	Notes
			Cardina	l Laborat	ories					
Inorganic Compounds										
Chloride	32.0		16.0	mg/kg	4	4110302	AC	03-Nov-24	4500-Cl-B	
Volatile Organic Compounds	by EPA Method	8021								
Benzene*	< 0.050		0.050	mg/kg	50	4110127	JН	01-Nov-24	8021B	
Toluene*	< 0.050		0.050	mg/kg	50	4110127	JH	01-Nov-24	8021B	
Ethylbenzene*	< 0.050		0.050	mg/kg	50	4110127	JH	01-Nov-24	8021B	
Total Xylenes*	< 0.150		0.150	mg/kg	50	4110127	JH	01-Nov-24	8021B	
Total BTEX	< 0.300		0.300	mg/kg	50	4110127	JH	01-Nov-24	8021B	
Surrogate: 4-Bromofluorobenzene (PI	D)		97.5 %	71.5	-134	4110127	ЈН	01-Nov-24	8021B	
Petroleum Hydrocarbons by	GC FID									
GRO C6-C10*	<10.0		10.0	mg/kg	1	4110128	MS	02-Nov-24	8015B	
DRO >C10-C28*	<10.0		10.0	mg/kg	1	4110128	MS	02-Nov-24	8015B	
EXT DRO >C28-C36	<10.0		10.0	mg/kg	1	4110128	MS	02-Nov-24	8015B	
Surrogate: 1-Chlorooctane			84.5 %	48.2	-134	4110128	MS	02-Nov-24	8015B	
Surrogate: 1-Chlorooctadecane			82.4 %	49.1	-148	4110128	MS	02-Nov-24	8015B	

Cardinal Laboratories *=Accredited Analyte

PLEASE NOTE: Liability and Damages. Cardinal's liability and client's exclusive remedy for any claim arising, whether based in contract or tort, shall be limited to the amount paid by client for analyses. All claims, including those for negligence aring any other cause whistoever shall be deemed waived unless made in writing and received by Cardinal within thirty (30) days after completion of the applicable service. In no event shall Cardinal be liable for incidental or consequential damage including, without limitation, business interruptions, loss of use, or loss of profits incurred by client, its subsidiaries, affiliates or successors arising out of or related to the performance of the services hereunder by Cardinal, regardless of whether such claims is based upon any of the above stated reasons or otherwise. Results relate only to the samples identified above. This report shall not be reproduced except in full with written approval of Cardinal Laboratories.

Celey D. Keene, Lab Director/Quality Manager



Analytical Results For:

TASMAN GEOSCIENCES 6899 PECOS ST. UNIT C DENVER CO, 80221 Project: 6242_E-LINE LEAK

Project Number: 6242

Project Manager: KYLE NORMAN

Fax To:

Reported: 05-Nov-24 16:01

V - 12 @ 2' H246668-37 (Soil)

Analyte	Result	MDL	Reporting Limit	Units	Dilution	Batch	Analyst	Analyzed	Method	Notes
			Cardina	l Laborat	tories					
Inorganic Compounds										
Chloride	192		16.0	mg/kg	4	4110302	AC	03-Nov-24	4500-Cl-B	
Volatile Organic Compounds	s by EPA Method	8021								
Benzene*	< 0.050		0.050	mg/kg	50	4110127	JH	01-Nov-24	8021B	
Toluene*	< 0.050		0.050	mg/kg	50	4110127	JH	01-Nov-24	8021B	
Ethylbenzene*	< 0.050		0.050	mg/kg	50	4110127	JН	01-Nov-24	8021B	
Total Xylenes*	< 0.150		0.150	mg/kg	50	4110127	JH	01-Nov-24	8021B	
Total BTEX	< 0.300		0.300	mg/kg	50	4110127	JH	01-Nov-24	8021B	
Surrogate: 4-Bromofluorobenzene (Pl	D)		99.7 %	71.5	i-134	4110127	JH	01-Nov-24	8021B	
Petroleum Hydrocarbons by	GC FID									
GRO C6-C10*	<10.0		10.0	mg/kg	1	4110129	MS	01-Nov-24	8015B	
DRO >C10-C28*	<10.0		10.0	mg/kg	1	4110129	MS	01-Nov-24	8015B	
EXT DRO >C28-C36	<10.0		10.0	mg/kg	1	4110129	MS	01-Nov-24	8015B	
Surrogate: 1-Chlorooctane			82.5 %	48.2	?-134	4110129	MS	01-Nov-24	8015B	
Surrogate: 1-Chlorooctadecane			84.4 %	49.1	-148	4110129	MS	01-Nov-24	8015B	

Cardinal Laboratories *=Accredited Analyte

PLEASE NOTE: Liability and Damages. Cardinal's liability and client's exclusive remedy for any claim arising, whether based in contract or tort, shall be limited to the amount paid by client for analyses. All claims, including those for negligence aring any other cause whistoever shall be deemed waived unless made in writing and received by Cardinal within thirty (30) days after completion of the applicable service. In no event shall Cardinal be liable for incidental or consequential damage including, without limitation, business interruptions, loss of use, or loss of profits incurred by client, its subsidiaries, affiliates or successors arising out of or related to the performance of the services hereunder by Cardinal, regardless of whether such claims is based upon any of the above stated reasons or otherwise. Results relate only to the samples identified above. This report shall not be reproduced except in full with written approval of Cardinal Laboratories.

Celey D. Keene, Lab Director/Quality Manager



Analytical Results For:

TASMAN GEOSCIENCES 6899 PECOS ST. UNIT C DENVER CO, 80221 Project: 6242_E-LINE LEAK

Project Number: 6242

Project Manager: KYLE NORMAN

Fax To:

Reported: 05-Nov-24 16:01

V - 13 @ 0-0.5' H246668-38 (Soil)

Analyte	Result	MDL	Reporting Limit	Units	Dilution	Batch	Analyst	Analyzed	Method	Notes
			Cardina	l Laborat	ories					
Inorganic Compounds										
Chloride	96.0		16.0	mg/kg	4	4110302	AC	03-Nov-24	4500-Cl-B	
Volatile Organic Compounds	by EPA Method	8021								
Benzene*	< 0.050		0.050	mg/kg	50	4110127	JH	01-Nov-24	8021B	
Toluene*	< 0.050		0.050	mg/kg	50	4110127	JH	01-Nov-24	8021B	
Ethylbenzene*	< 0.050		0.050	mg/kg	50	4110127	JH	01-Nov-24	8021B	
Total Xylenes*	< 0.150		0.150	mg/kg	50	4110127	JН	01-Nov-24	8021B	
Total BTEX	< 0.300		0.300	mg/kg	50	4110127	JH	01-Nov-24	8021B	
Surrogate: 4-Bromofluorobenzene (PID))		97.1 %	71.5	-134	4110127	JH	01-Nov-24	8021B	
Petroleum Hydrocarbons by C	GC FID									
GRO C6-C10*	<10.0		10.0	mg/kg	1	4110129	MS	02-Nov-24	8015B	
DRO >C10-C28*	544		10.0	mg/kg	1	4110129	MS	02-Nov-24	8015B	
EXT DRO >C28-C36	426		10.0	mg/kg	1	4110129	MS	02-Nov-24	8015B	
Surrogate: 1-Chlorooctane			96.8 %	48.2	-134	4110129	MS	02-Nov-24	8015B	
Surrogate: 1-Chlorooctadecane			102 %	49.1	-148	4110129	MS	02-Nov-24	8015B	

Cardinal Laboratories *=Accredited Analyte

PLEASE NOTE: Liability and Damages. Cardinal's liability and client's exclusive remedy for any claim arising, whether based in contract or tort, shall be limited to the amount paid by client for analyses. All claims, including those for negligence aring any other cause whistoever shall be deemed waived unless made in writing and received by Cardinal within thirty (30) days after completion of the applicable service. In no event shall Cardinal be liable for incidental or consequential damage including, without limitation, business interruptions, loss of use, or loss of profits incurred by client, its subsidiaries, affiliates or successors arising out of or related to the performance of the services hereunder by Cardinal, regardless of whether such claims is based upon any of the above stated reasons or otherwise. Results relate only to the samples identified above. This report shall not be reproduced except in full with written approval of Cardinal Laboratories.

Celey D. Keene, Lab Director/Quality Manager



Analytical Results For:

TASMAN GEOSCIENCES 6899 PECOS ST. UNIT C DENVER CO, 80221 Project: 6242_E-LINE LEAK

Project Number: 6242

Project Manager: KYLE NORMAN

Fax To:

Reported: 05-Nov-24 16:01

V - 13 @ 2' H246668-39 (Soil)

Analyte	Result	MDL	Reporting Limit	Units	Dilution	Batch	Analyst	Analyzed	Method	Notes
			Cardina	l Laborat	tories					
Inorganic Compounds										
Chloride	256		16.0	mg/kg	4	4110302	AC	03-Nov-24	4500-Cl-B	
Volatile Organic Compounds	s by EPA Method	8021								
Benzene*	< 0.050		0.050	mg/kg	50	4110127	JH	01-Nov-24	8021B	
Toluene*	< 0.050		0.050	mg/kg	50	4110127	JH	01-Nov-24	8021B	
Ethylbenzene*	< 0.050		0.050	mg/kg	50	4110127	JH	01-Nov-24	8021B	
Total Xylenes*	< 0.150		0.150	mg/kg	50	4110127	JH	01-Nov-24	8021B	
Total BTEX	< 0.300		0.300	mg/kg	50	4110127	JH	01-Nov-24	8021B	
Surrogate: 4-Bromofluorobenzene (PI	D)		98.2 %	71.5	-134	4110127	JH	01-Nov-24	8021B	
Petroleum Hydrocarbons by	GC FID									
GRO C6-C10*	<10.0		10.0	mg/kg	1	4110129	MS	01-Nov-24	8015B	
DRO >C10-C28*	<10.0		10.0	mg/kg	1	4110129	MS	01-Nov-24	8015B	
EXT DRO >C28-C36	<10.0		10.0	mg/kg	1	4110129	MS	01-Nov-24	8015B	
Surrogate: 1-Chlorooctane			90.2 %	48.2	-134	4110129	MS	01-Nov-24	8015B	
Surrogate: 1-Chlorooctadecane			88.0 %	49.1	-148	4110129	MS	01-Nov-24	8015B	

Cardinal Laboratories *=Accredited Analyte

PLEASE NOTE: Liability and Damages. Cardinal's liability and client's exclusive remedy for any claim arising, whether based in contract or tort, shall be limited to the amount paid by client for analyses. All claims, including those for negligence aring any other cause whistoever shall be deemed waived unless made in writing and received by Cardinal within thirty (30) days after completion of the applicable service. In no event shall Cardinal be liable for incidental or consequential damage including, without limitation, business interruptions, loss of use, or loss of profits incurred by client, its subsidiaries, affiliates or successors arising out of or related to the performance of the services hereunder by Cardinal, regardless of whether such claims is based upon any of the above stated reasons or otherwise. Results relate only to the samples identified above. This report shall not be reproduced except in full with written approval of Cardinal Laboratories.

Celey D. Keene, Lab Director/Quality Manager



Analytical Results For:

TASMAN GEOSCIENCES 6899 PECOS ST. UNIT C DENVER CO, 80221 Project: 6242_E-LINE LEAK

Project Number: 6242

Project Manager: KYLE NORMAN

Fax To:

Reported: 05-Nov-24 16:01

V - 14 @ 0-0.5' H246668-40 (Soil)

Analyte	Result	MDL	Reporting Limit	Units	Dilution	Batch	Analyst	Analyzed	Method	Notes
			Cardin	al Laborat	ories					
Inorganic Compounds										
Chloride	<16.0		16.0	mg/kg	4	4110302	AC	03-Nov-24	4500-Cl-B	
Volatile Organic Compound	s by EPA Method	8021								
Benzene*	< 0.050		0.050	mg/kg	50	4110127	JH	01-Nov-24	8021B	
Toluene*	< 0.050		0.050	mg/kg	50	4110127	JH	01-Nov-24	8021B	
Ethylbenzene*	< 0.050		0.050	mg/kg	50	4110127	JH	01-Nov-24	8021B	
Total Xylenes*	< 0.150		0.150	mg/kg	50	4110127	JH	01-Nov-24	8021B	
Total BTEX	< 0.300		0.300	mg/kg	50	4110127	JH	01-Nov-24	8021B	
Surrogate: 4-Bromofluorobenzene (Pi	(D)		98.1 %	71.5	-134	4110127	JH	01-Nov-24	8021B	
Petroleum Hydrocarbons by	GC FID									
GRO C6-C10*	<10.0		10.0	mg/kg	1	4110129	MS	01-Nov-24	8015B	
DRO >C10-C28*	<10.0		10.0	mg/kg	1	4110129	MS	01-Nov-24	8015B	
EXT DRO >C28-C36	<10.0		10.0	mg/kg	1	4110129	MS	01-Nov-24	8015B	
Surrogate: 1-Chlorooctane			97.5 %	48.2	-134	4110129	MS	01-Nov-24	8015B	
Surrogate: 1-Chlorooctadecane			98.3 %	49.1	-148	4110129	MS	01-Nov-24	8015B	

Cardinal Laboratories *=Accredited Analyte

PLEASE NOTE: Liability and Damages. Cardinal's liability and client's exclusive remedy for any claim arising, whether based in contract or tort, shall be limited to the amount paid by client for analyses. All claims, including those for negligence aring any other cause whistoever shall be deemed waived unless made in writing and received by Cardinal within thirty (30) days after completion of the applicable service. In no event shall Cardinal be liable for incidental or consequential damage including, without limitation, business interruptions, loss of use, or loss of profits incurred by client, its subsidiaries, affiliates or successors arising out of or related to the performance of the services hereunder by Cardinal, regardless of whether such claims is based upon any of the above stated reasons or otherwise. Results relate only to the samples identified above. This report shall not be reproduced except in full with written approval of Cardinal Laboratories.

Celey D. Keine



Analytical Results For:

TASMAN GEOSCIENCES 6899 PECOS ST. UNIT C DENVER CO, 80221 Project: 6242_E-LINE LEAK

Project Number: 6242

Project Manager: KYLE NORMAN

Fax To:

Reported: 05-Nov-24 16:01

V - 14 @ 2' H246668-41 (Soil)

Analyte	Result	MDL	Reporting Limit	Units	Dilution	Batch	Analyst	Analyzed	Method	Notes
			Cardina	l Laborat	tories					
Inorganic Compounds										
Chloride	144		16.0	mg/kg	4	4110302	AC	03-Nov-24	4500-Cl-B	
Volatile Organic Compounds	by EPA Method	8021								
Benzene*	< 0.050		0.050	mg/kg	50	4110127	JH	01-Nov-24	8021B	
Toluene*	< 0.050		0.050	mg/kg	50	4110127	JH	01-Nov-24	8021B	
Ethylbenzene*	< 0.050		0.050	mg/kg	50	4110127	JH	01-Nov-24	8021B	
Total Xylenes*	< 0.150		0.150	mg/kg	50	4110127	JН	01-Nov-24	8021B	
Total BTEX	< 0.300		0.300	mg/kg	50	4110127	JH	01-Nov-24	8021B	
Surrogate: 4-Bromofluorobenzene (PID))		99.0 %	71.5	-134	4110127	JH	01-Nov-24	8021B	
Petroleum Hydrocarbons by C	GC FID									
GRO C6-C10*	<10.0		10.0	mg/kg	1	4110129	MS	01-Nov-24	8015B	
DRO >C10-C28*	<10.0		10.0	mg/kg	1	4110129	MS	01-Nov-24	8015B	
EXT DRO >C28-C36	<10.0		10.0	mg/kg	1	4110129	MS	01-Nov-24	8015B	
Surrogate: 1-Chlorooctane			90.3 %	48.2	-134	4110129	MS	01-Nov-24	8015B	
Surrogate: 1-Chlorooctadecane			89.1 %	49.1	-148	4110129	MS	01-Nov-24	8015B	

Cardinal Laboratories *=Accredited Analyte

PLEASE NOTE: Liability and Damages. Cardinal's liability and client's exclusive remedy for any claim arising, whether based in contract or tort, shall be limited to the amount paid by client for analyses. All claims, including those for negligence aring any other cause whistoever shall be deemed waived unless made in writing and received by Cardinal within thirty (30) days after completion of the applicable service. In no event shall Cardinal be liable for incidental or consequential damage including, without limitation, business interruptions, loss of use, or loss of profits incurred by client, its subsidiaries, affiliates or successors arising out of or related to the performance of the services hereunder by Cardinal, regardless of whether such claims is based upon any of the above stated reasons or otherwise. Results relate only to the samples identified above. This report shall not be reproduced except in full with written approval of Cardinal Laboratories.

Celey D. Keene, Lab Director/Quality Manager



Analytical Results For:

TASMAN GEOSCIENCES 6899 PECOS ST. UNIT C DENVER CO, 80221 Project: 6242_E-LINE LEAK

Project Number: 6242

Project Manager: KYLE NORMAN

Fax To:

Reported: 05-Nov-24 16:01

Inorganic Compounds - Quality Control

Cardinal Laboratories

		Reporting		Spike	Source		%REC		RPD	
Analyte	Result	Limit	Units	Level	Result	%REC	Limits	RPD	Limit	Notes
Batch 4110167 - 1:4 DI Water										
Blank (4110167-BLK1)				Prepared &	: Analyzed:	01-Nov-24				
Chloride	ND	16.0	mg/kg							
LCS (4110167-BS1)				Prepared &	Analyzed:	01-Nov-24				
Chloride	448	16.0	mg/kg	400		112	80-120			
LCS Dup (4110167-BSD1)				Prepared &	: Analyzed:	01-Nov-24				
Chloride	448	16.0	mg/kg	400		112	80-120	0.00	20	
Batch 4110302 - 1:4 DI Water										
Blank (4110302-BLK1)				Prepared &	Analyzed:	03-Nov-24				
Chloride	ND	16.0	mg/kg							
LCS (4110302-BS1)				Prepared &	Analyzed:	03-Nov-24				
Chloride	448	16.0	mg/kg	400		112	80-120			
LCS Dup (4110302-BSD1)				Prepared &	Analyzed:	03-Nov-24				
Chloride	448	16.0	mg/kg	400		112	80-120	0.00	20	
Batch 4110307 - 1:4 DI Water										
Blank (4110307-BLK1)				Prepared &	: Analyzed:	03-Nov-24				
Chloride	ND	16.0	mg/kg							
LCS (4110307-BS1)				Prepared &	Analyzed:	03-Nov-24				
Chloride	448	16.0	mg/kg	400	<u> </u>	112	80-120			

Cardinal Laboratories *=Accredited Analyte

PLEASE NOTE: Liability and Damages. Cardinal's liability and client's exclusive remedy for any claim arising, whether based in contract or tort, shall be limited to the amount paid by client for analyses. All claims, including those for negligence aring any other cause whistoever shall be deemed waived unless made in writing and received by Cardinal within thirty (30) days after completion of the applicable service. In no event shall Cardinal be liable for incidental or consequential damage including, without limitation, business interruptions, loss of use, or loss of profits incurred by client, its subsidiaries, affiliates or successors arising out of or related to the performance of the services hereunder by Cardinal, regardless of whether such claims is based upon any of the above stated reasons or otherwise. Results relate only to the samples identified above. This report shall not be reproduced except in full with written approval of Cardinal Laboratories.

Celey D. Keene



Analytical Results For:

TASMAN GEOSCIENCES 6899 PECOS ST. UNIT C DENVER CO, 80221 Project: 6242_E-LINE LEAK

Project Number: 6242

Project Manager: KYLE NORMAN

Fax To:

Reported: 05-Nov-24 16:01

Inorganic Compounds - Quality Control

Cardinal Laboratories

		Reporting		Spike	Source		%REC		RPD	2.7
Analyte	Result	Limit	Units	Level	Result	%REC	Limits	RPD	Limit	Notes
Batch 4110307 - 1:4 DI Water										
LCS Dup (4110307-BSD1)				Prepared &	Analyzed:	03-Nov-24				
Chloride	448	16.0	mg/kg	400		112	80-120	0.00	20	
Batch 4110520 - 1:4 DI Water										
Blank (4110520-BLK1)				Prepared &	Analyzed:	05-Nov-24				
Chloride	ND	16.0	mg/kg							
LCS (4110520-BS1)				Prepared &	Analyzed:	05-Nov-24				
Chloride	416	16.0	mg/kg	400		104	80-120			
LCS Dup (4110520-BSD1)				Prepared &	Analyzed:	05-Nov-24				
Chloride	432	16.0	mg/kg	400		108	80-120	3.77	20	
Batch 4110521 - 1:4 DI Water										
Blank (4110521-BLK1)				Prepared &	: Analyzed:	05-Nov-24				
Chloride	ND	16.0	mg/kg							
LCS (4110521-BS1)				Prepared &	Analyzed:	05-Nov-24				
Chloride	416	16.0	mg/kg	400		104	80-120			
LCS Dup (4110521-BSD1)				Prepared &	: Analyzed:	05-Nov-24				
Chloride	432	16.0	mg/kg	400		108	80-120	3.77	20	

Cardinal Laboratories *=Accredited Analyte

PLEASE NOTE: Liability and Damages. Cardinal's liability and client's exclusive remedy for any claim arising, whether based in contract or tort, shall be limited to the amount paid by client for analyses. All claims, including those for negligence aring any other cause whistoever shall be deemed waived unless made in writing and received by Cardinal within thirty (30) days after completion of the applicable service. In no event shall Cardinal be liable for incidental or consequential damage including, without limitation, business interruptions, loss of use, or loss of profits incurred by client, its subsidiaries, affiliates or successors arising out of or related to the performance of the services hereunder by Cardinal, regardless of whether such claims is based upon any of the above stated reasons or otherwise. Results relate only to the samples identified above. This report shall not be reproduced except in full with written approval of Cardinal Laboratories.

Celey D. Keene, Lab Director/Quality Manager



%REC

Analytical Results For:

TASMAN GEOSCIENCES 6899 PECOS ST. UNIT C DENVER CO, 80221 Project: 6242_E-LINE LEAK

Spike

Source

Project Number: 6242

Project Manager: KYLE NORMAN

Fax To:

Reporting

Reported: 05-Nov-24 16:01

RPD

Volatile Organic Compounds by EPA Method 8021 - Quality Control

Cardinal Laboratories

Analyte	Result	Limit	Units	Level	Result	%REC	Limits	RPD	Limit	Notes
Batch 4103036 - Volatiles										
Blank (4103036-BLK1)				Prepared: 3	30-Oct-24 A	Analyzed: 0	1-Nov-24			
Benzene	ND	0.050	mg/kg							
Toluene	ND	0.050	mg/kg							
Ethylbenzene	ND	0.050	mg/kg							
Total Xylenes	ND	0.150	mg/kg							
Total BTEX	ND	0.300	mg/kg							
Surrogate: 4-Bromofluorobenzene (PID)	ND		mg/kg	0.0500		99.3	71.5-134			
LCS (4103036-BS1)				Prepared: 3	30-Oct-24 A	Analyzed: 0	1-Nov-24			
Benzene	2.11	0.050	mg/kg	2.00		105	82.8-130			
Toluene	2.03	0.050	mg/kg	2.00		101	86-128			
Ethylbenzene	2.04	0.050	mg/kg	2.00		102	85.9-128			
m,p-Xylene	4.08	0.100	mg/kg	4.00		102	89-129			
o-Xylene	1.98	0.050	mg/kg	2.00		99.1	86.1-125			
Total Xylenes	6.06	0.150	mg/kg	6.00		101	88.2-128			
Surrogate: 4-Bromofluorobenzene (PID)	0.0496		mg/kg	0.0500		99.2	71.5-134			
LCS Dup (4103036-BSD1)				Prepared: 3	30-Oct-24 A	Analyzed: 0	1-Nov-24			
Benzene	1.92	0.050	mg/kg	2.00		96.1	82.8-130	9.14	15.8	
Toluene	1.87	0.050	mg/kg	2.00		93.5	86-128	8.09	15.9	
Ethylbenzene	1.90	0.050	mg/kg	2.00		94.8	85.9-128	7.23	16	
m,p-Xylene	3.77	0.100	mg/kg	4.00		94.3	89-129	7.79	16.2	
o-Xylene	1.84	0.050	mg/kg	2.00		92.2	86.1-125	7.26	16.7	
Total Xylenes	5.62	0.150	mg/kg	6.00		93.6	88.2-128	7.61	16.3	
Surrogate: 4-Bromofluorobenzene (PID)	0.0490		mg/kg	0.0500		98.0	71.5-134			
Batch 4103136 - Volatiles										
Blank (4103136-BLK1)				Prepared: 3	31-Oct-24 A	Analyzed: 0	4-Nov-24			
D	ND.	0.050	//							

Blank (4103136-BLK1)			Prepared: 31-Oct-24 Analyzed: 04-Nov-24
Benzene	ND	0.050	mg/kg
Toluene	ND	0.050	mg/kg
Ethylbenzene	ND	0.050	mg/kg
Total Xylenes	ND	0.150	mg/kg

Cardinal Laboratories

*=Accredited Analyte

PLEASE NOTE: Liability and Damages. Cardinal's liability and client's exclusive remedy for any claim arising, whether based in contract or tort, shall be limited to the amount paid by client for analyses. All claims, including those for negligence aring any other cause whistoever shall be deemed waived unless made in writing and received by Cardinal within thirty (30) days after completion of the applicable service. In no event shall Cardinal be liable for incidental or consequential damage including, without limitation, business interruptions, loss of use, or loss of profits incurred by client, its subsidiaries, affiliates or successors arising out of or related to the performance of the services hereunder by Cardinal, regardless of whether such claims is based upon any of the above stated reasons or otherwise. Results relate only to the samples identified above. This report shall not be reproduced except in full with written approval of Cardinal Laboratories.

Celey D. Keene, Lab Director/Quality Manager



%REC

Analytical Results For:

TASMAN GEOSCIENCES 6899 PECOS ST. UNIT C DENVER CO, 80221 Project: 6242_E-LINE LEAK

Spike

Source

Project Number: 6242

Project Manager: KYLE NORMAN

Fax To:

Reported: 05-Nov-24 16:01

RPD

Volatile Organic Compounds by EPA Method 8021 - Quality Control

Cardinal Laboratories

Reporting

Analyte	Result	Limit	Units	Level	Result	%REC	Limits	RPD	Limit	Notes
Batch 4103136 - Volatiles										
Blank (4103136-BLK1)				Prepared: 3	31-Oct-24 A	nalyzed: 0	4-Nov-24			
Total BTEX	ND	0.300	mg/kg							
Surrogate: 4-Bromofluorobenzene (PID)	0.0530		mg/kg	0.0500		106	71.5-134			
LCS (4103136-BS1)				Prepared: 3	1-Oct-24 A	nalyzed: 0	4-Nov-24			
Benzene	2.01	0.050	mg/kg	2.00		101	82.8-130			
Toluene	2.01	0.050	mg/kg	2.00		100	86-128			
Ethylbenzene	2.11	0.050	mg/kg	2.00		105	85.9-128			
m,p-Xylene	4.27	0.100	mg/kg	4.00		107	89-129			
o-Xylene	2.11	0.050	mg/kg	2.00		106	86.1-125			
Total Xylenes	6.38	0.150	mg/kg	6.00		106	88.2-128			
Surrogate: 4-Bromofluorobenzene (PID)	0.0501		mg/kg	0.0500		100	71.5-134			
LCS Dup (4103136-BSD1)				Prepared: 3	1-Oct-24 A	nalyzed: 0	4-Nov-24			
Benzene	2.03	0.050	mg/kg	2.00		102	82.8-130	1.12	15.8	
Toluene	2.09	0.050	mg/kg	2.00		105	86-128	4.21	15.9	
Ethylbenzene	2.25	0.050	mg/kg	2.00		112	85.9-128	6.47	16	
m,p-Xylene	4.55	0.100	mg/kg	4.00		114	89-129	6.46	16.2	
o-Xylene	2.25	0.050	mg/kg	2.00		113	86.1-125	6.26	16.7	
Total Xylenes	6.80	0.150	mg/kg	6.00		113	88.2-128	6.39	16.3	
Surrogate: 4-Bromofluorobenzene (PID)	0.0540		mg/kg	0.0500		108	71.5-134			

Batch 4110119 - Volatiles

Blank (4110119-BLK1)				Prepared & Analyzed: 01-Nov-24	
Benzene	ND	0.050	mg/kg		
Toluene	ND	0.050	mg/kg		
Ethylbenzene	ND	0.050	mg/kg		
Total Xylenes	ND	0.150	mg/kg		
Total BTEX	ND	0.300	mg/kg		
Surrogate: 4-Bromofluorobenzene (PID)	0.0531		mg/kg	0.0500 106 71.5-134	

Cardinal Laboratories

*=Accredited Analyte

PLEASE NOTE: Liability and Damages. Cardinal's liability and client's exclusive remedy for any claim arising, whether based in contract or tort, shall be limited to the amount paid by client for analyses. All claims, including those for negligence aring any other cause whistoever shall be deemed waived unless made in writing and received by Cardinal within thirty (30) days after completion of the applicable service. In no event shall Cardinal be liable for incidental or consequential damage including, without limitation, business interruptions, loss of use, or loss of profits incurred by client, its subsidiaries, affiliates or successors arising out of or related to the performance of the services hereunder by Cardinal, regardless of whether such claims is based upon any of the above stated reasons or otherwise. Results relate only to the samples identified above. This report shall not be reproduced except in full with written approval of Cardinal Laboratories.

Celey D. Keene, Lab Director/Quality Manager



%REC

Limits

RPD

Analytical Results For:

TASMAN GEOSCIENCES 6899 PECOS ST. UNIT C DENVER CO, 80221

Analyte

Project: 6242_E-LINE LEAK

Spike

Level

Source

Result

%REC

Project Number: 6242

Project Manager: KYLE NORMAN

Fax To:

Reporting

Limit

Result

Reported: 05-Nov-24 16:01

RPD

Limit

Notes

Volatile Organic Compounds by EPA Method 8021 - Quality Control

Cardinal Laboratories

Units

LCS (4110119-BS1)				Prepared & Anal	yzed: 01-Nov-2	4			
Benzene	2.15	0.050	mg/kg	2.00	107	82.8-130			
Toluene	2.21	0.050	mg/kg	2.00	110	86-128			
Ethylbenzene	2.12	0.050	mg/kg	2.00	106	85.9-128			
m,p-Xylene	4.51	0.100	mg/kg	4.00	113	89-129			
o-Xylene	2.16	0.050	mg/kg	2.00	108	86.1-125			
Total Xylenes	6.67	0.150	mg/kg	6.00	111	88.2-128			
Surrogate: 4-Bromofluorobenzene (PID)	0.0506		mg/kg	0.0500	101	71.5-134			
LCS Dup (4110119-BSD1)				Prepared & Anal	yzed: 01-Nov-2	4			
Benzene	2.07	0.050	mg/kg	2.00	104	82.8-130	3.79	15.8	
Toluene	2.12	0.050	mg/kg	2.00	106	86-128	3.80	15.9	

LCS Dup (4110119-BSD1)				Prepared & Ana	lyzed: 01-Nov-24				
Benzene	2.07	0.050	mg/kg	2.00	104	82.8-130	3.79	15.8	
Toluene	2.12	0.050	mg/kg	2.00	106	86-128	3.80	15.9	
Ethylbenzene	2.04	0.050	mg/kg	2.00	102	85.9-128	3.62	16	
m,p-Xylene	4.37	0.100	mg/kg	4.00	109	89-129	3.23	16.2	
o-Xylene	2.08	0.050	mg/kg	2.00	104	86.1-125	3.90	16.7	
Total Xylenes	6.45	0.150	mg/kg	6.00	107	88.2-128	3.45	16.3	
Surrogate: 4-Bromofluorobenzene (PID)	0.0513		mg/kg	0.0500	103	71.5-134			

Batch 4110127 - Volatiles

Blank (4110127-BLK1)				Prepared & Anal	yzed: 01-Nov-2	4	
Benzene	ND	0.050	mg/kg				
Toluene	ND	0.050	mg/kg				
Ethylbenzene	ND	0.050	mg/kg				
Total Xylenes	ND	0.150	mg/kg				
Total BTEX	ND	0.300	mg/kg				
Surrogate: 4-Bromofluorobenzene (PID)	ND		mg/kg	0.0500	98.6	71.5-134	

Cardinal Laboratories *=Accredited Analyte

PLEASE NOTE: Liability and Damages. Cardinal's liability and client's exclusive remedy for any claim arising, whether based in contract or tort, shall be limited to the amount paid by client for analyses. All claims, including those for negligence are any other cause whistoever shall be deemed waived unless made in writing and received by Cardinal within thirty (30) days after completion of the applicable service. In no event shall Cardinal be liable for incidental or consequential damage including, without limitation, business interruptions, loss of use, or loss of profits incurred by client, its subsidiaries, affiliates or successors arising out of or related to the performance of the services hereunder by Cardinal, regardless of whether successive any of the above stated reasons or otherwise. Results relate only to the samples identified above. This report shall not be reproduced except in full with written approval of Cardinal Laboratories.

Celey D. Keene



%REC

Limits

RPD

Analytical Results For:

TASMAN GEOSCIENCES 6899 PECOS ST. UNIT C DENVER CO, 80221

Analyte

Project: 6242_E-LINE LEAK

Spike

Level

Source

Result

%REC

Project Number: 6242

Project Manager: KYLE NORMAN

Fax To:

Reported: 05-Nov-24 16:01

RPD

Limit

Notes

Volatile Organic Compounds by EPA Method 8021 - Quality Control

Cardinal Laboratories

Units

Reporting

Limit

Result

LCS (4110127-BS1)				Prepared & Anal	yzed: 01-Nov-2	4
Benzene	2.05	0.050	mg/kg	2.00	103	82.8-130
Toluene	1.99	0.050	mg/kg	2.00	99.5	86-128
Ethylbenzene	1.98	0.050	mg/kg	2.00	99.1	85.9-128
m,p-Xylene	3.95	0.100	mg/kg	4.00	98.7	89-129
o-Xylene	1.92	0.050	mg/kg	2.00	96.2	86.1-125
Total Xylenes	5.87	0.150	mg/kg	6.00	97.9	88.2-128
Surrogate: 4-Bromofluorobenzene (PID)	0.0491		mg/kg	0.0500	98.3	71.5-134

LCS Dup (4110127-BSD1)				Prepared & Anal	yzed: 01-Nov-24	1		
Benzene	1.97	0.050	mg/kg	2.00	98.4	82.8-130	4.35	15.8
Toluene	1.91	0.050	mg/kg	2.00	95.3	86-128	4.35	15.9
Ethylbenzene	1.90	0.050	mg/kg	2.00	95.1	85.9-128	4.19	16
m,p-Xylene	3.78	0.100	mg/kg	4.00	94.6	89-129	4.27	16.2
o-Xylene	1.84	0.050	mg/kg	2.00	92.1	86.1-125	4.27	16.7
Total Xylenes	5.63	0.150	mg/kg	6.00	93.8	88.2-128	4.27	16.3
Surrogate: 4-Bromofluorobenzene (PID)	0.0487		mg/kg	0.0500	97.3	71.5-134		

Batch 4110423 - Volatiles

Blank (4110423-BLK1)				Prepared & Analyz	zed: 04-Nov-2	4	
Benzene	ND	0.050	mg/kg				
Toluene	ND	0.050	mg/kg				
Ethylbenzene	ND	0.050	mg/kg				
Total Xylenes	ND	0.150	mg/kg				
Total BTEX	ND	0.300	mg/kg				
Surrogate: 4-Bromofluorobenzene (PID)	0.0522		mg/kg	0.0500	104	71.5-134	

Cardinal Laboratories *=Accredited Analyte

PLEASE NOTE: Liability and Damages. Cardinal's liability and client's exclusive remedy for any claim arising, whether based in contract or tort, shall be limited to the amount paid by client for analyses. All claims, including those for negligence are any other cause whistoever shall be deemed waived unless made in writing and received by Cardinal within thirty (30) days after completion of the applicable service. In no event shall Cardinal be liable for incidental or consequential damage including, without limitation, business interruptions, loss of use, or loss of profits incurred by client, its subsidiaries, affiliates or successors arising out of or related to the performance of the services hereunder by Cardinal, regardless of whether successive any of the above stated reasons or otherwise. Results relate only to the samples identified above. This report shall not be reproduced except in full with written approval of Cardinal Laboratories.

Celey D. Keene



%REC

Limits

RPD

Analytical Results For:

TASMAN GEOSCIENCES 6899 PECOS ST. UNIT C DENVER CO, 80221

Analyte

Project: 6242_E-LINE LEAK

Spike

Level

Source

Result

%REC

Project Number: 6242

Project Manager: KYLE NORMAN

Fax To:

Reported: 05-Nov-24 16:01

RPD

Limit

Notes

Volatile Organic Compounds by EPA Method 8021 - Quality Control

Cardinal Laboratories

Units

Reporting

Limit

Result

Batch 4110423 - Volatiles						
LCS (4110423-BS1)				Prepared & Ana	lyzed: 04-Nov-2	4
Benzene	2.02	0.050	mg/kg	2.00	101	82.8-130
Toluene	2.09	0.050	mg/kg	2.00	104	86-128
Ethylbenzene	2.11	0.050	mg/kg	2.00	105	85.9-128
m,p-Xylene	4.22	0.100	mg/kg	4.00	106	89-129
o-Xylene	2.05	0.050	mg/kg	2.00	103	86.1-125

Total Xylenes	6.28	0.150	mg/kg	6.00	105	88.2-128
Surrogate: 4-Bromofluorobenzene (PID)	0.0525		mg/kg	0.0500	105	71.5-134

LCS Dup (4110423-BSD1)				Prepared & Anal	yzed: 04-Nov-24	1		
Benzene	2.02	0.050	mg/kg	2.00	101	82.8-130	0.305	15.8
Toluene	2.09	0.050	mg/kg	2.00	105	86-128	0.0235	15.9
Ethylbenzene	2.11	0.050	mg/kg	2.00	106	85.9-128	0.201	16
m,p-Xylene	4.23	0.100	mg/kg	4.00	106	89-129	0.164	16.2
o-Xylene	2.05	0.050	mg/kg	2.00	102	86.1-125	0.129	16.7
Total Xylenes	6.28	0.150	mg/kg	6.00	105	88.2-128	0.0682	16.3
Surrogate: 4-Bromofluorobenzene (PID)	0.0525		mg/kg	0.0500	105	71.5-134		

Batch 4110428 - Volatiles

Blank (4110428-BLK1)				Prepared: 04-Nov	v-24 Analyzed:)5-Nov-24	
Benzene	ND	0.050	mg/kg				
Toluene	ND	0.050	mg/kg				
Ethylbenzene	ND	0.050	mg/kg				
Total Xylenes	ND	0.150	mg/kg				
Total BTEX	ND	0.300	mg/kg				
Surrogate: 4-Bromofluorobenzene (PID)	ND		mg/kg	0.0500	99.7	71.5-134	

Cardinal Laboratories *=Accredited Analyte

PLEASE NOTE: Liability and Damages. Cardinal's liability and client's exclusive remedy for any claim arising, whether based in contract or tort, shall be limited to the amount paid by client for analyses. All claims, including those for negligence are any other cause whistoever shall be deemed waived unless made in writing and received by Cardinal within thirty (30) days after completion of the applicable service. In no event shall Cardinal be liable for incidental or consequential damage including, without limitation, business interruptions, loss of use, or loss of profits incurred by client, its subsidiaries, affiliates or successors arising out of or related to the performance of the services hereunder by Cardinal, regardless of whether successive any of the above stated reasons or otherwise. Results relate only to the samples identified above. This report shall not be reproduced except in full with written approval of Cardinal Laboratories.

Celey D. Keine



Analytical Results For:

TASMAN GEOSCIENCES 6899 PECOS ST. UNIT C **DENVER CO, 80221**

Project: 6242_E-LINE LEAK

Project Number: 6242

Project Manager: KYLE NORMAN

Fax To:

Reported: 05-Nov-24 16:01

Volatile Organic Compounds by EPA Method 8021 - Quality Control

Cardinal Laboratories

		Reporting		Spike	Source		%REC		RPD	
Analyte	Result	Limit	Units	Level	Result	%REC	Limits	RPD	Limit	Notes
Batch 4110428 - Volatiles										
LCS (4110428-BS1)				Prepared: ()4-Nov-24	Analyzed: ()5-Nov-24			
Benzene	1.86	0.050	mg/kg	2.00		93.1	82.8-130			
Toluene	1.79	0.050	mg/kg	2.00		89.6	86-128			
Ethylbenzene	1.81	0.050	mg/kg	2.00		90.7	85.9-128			
m,p-Xylene	3.61	0.100	mg/kg	4.00		90.2	89-129			
o-Xylene	1.78	0.050	mg/kg	2.00		89.1	86.1-125			
Total Xylenes	5.39	0.150	mg/kg	6.00		89.8	88.2-128			
Surrogate: 4-Bromofluorobenzene (PID)	0.0499		mg/kg	0.0500		99.8	71.5-134			
LCS Dup (4110428-BSD1)				Prepared: 0)4-Nov-24	Analyzed: ()5-Nov-24			
Benzene	2.08	0.050	mg/kg	2.00		104	82.8-130	11.1	15.8	
Toluene	1.99	0.050	mg/kg	2.00		99.3	86-128	10.2	15.9	
Ethylbenzene	1.97	0.050	mg/kg	2.00		98.6	85.9-128	8.34	16	
m,p-Xylene	3.93	0.100	mg/kg	4.00		98.3	89-129	8.61	16.2	
o-Xylene	1.92	0.050	mg/kg	2.00		96.2	86.1-125	7.60	16.7	
Total Xylenes	5.86	0.150	mg/kg	6.00		97.6	88.2-128	8.28	16.3	
Surrogate: 4-Bromofluorobenzene (PID)	0.0492		mg/kg	0.0500		98.5	71.5-134			

Cardinal Laboratories *=Accredited Analyte

PLEASE NOTE: Liability and Damages. Cardinal's liability and client's exclusive remedy for any claim arising, whether based in contract or tort, shall be limited to the amount paid by client for analyses. All claims, including those for negligence ar any other cause whatsoever shall be deemed waived unless made in writing and received by Cardinal within thirty (30) days after completion of the applicable service. In no event shall Cardinal be liable for incidental or consequential damage including, without limitation, business interruptions, loss of use, or loss of profits incurred by client, its subsidiaries, affiliates or successors arising out of or related to the performance of the services hereunder by Cardinal, regardless of whether su claim is based upon any of the above stated reasons or otherwise. Results relate only to the samples identified above. This report shall not be reproduced except in full with written approval of Cardinal Laboratories.

Celey D. Keene



%REC

Analytical Results For:

TASMAN GEOSCIENCES 6899 PECOS ST. UNIT C DENVER CO, 80221 Project: 6242_E-LINE LEAK

Spike

Source

Project Number: 6242

Project Manager: KYLE NORMAN

Fax To:

Reported: 05-Nov-24 16:01

RPD

Petroleum Hydrocarbons by GC FID - Quality Control

Cardinal Laboratories

Reporting

		reporting		Spike	Bource		/orthe		I II D	
Analyte	Result	Limit	Units	Level	Result	%REC	Limits	RPD	Limit	Notes
Batch 4103137 - General Prep - Organics										
Blank (4103137-BLK1)				Prepared: 3	31-Oct-24 A	nalyzed: 0	1-Nov-24			
GRO C6-C10	ND	10.0	mg/kg							
DRO >C10-C28	ND	10.0	mg/kg							
EXT DRO >C28-C36	ND	10.0	mg/kg							
Surrogate: 1-Chlorooctane	59.2		mg/kg	50.0		118	48.2-134			
Surrogate: 1-Chlorooctadecane	53.7		mg/kg	50.0		107	49.1-148			
LCS (4103137-BS1)				Prepared: 3	31-Oct-24 A	Analyzed: (1-Nov-24			
GRO C6-C10	187	10.0	mg/kg	200		93.5	81.5-123			
DRO >C10-C28	183	10.0	mg/kg	200		91.3	77.7-122			
Total TPH C6-C28	370	10.0	mg/kg	400		92.4	80.9-121			
Surrogate: 1-Chlorooctane	66.8		mg/kg	50.0		134	48.2-134			
Surrogate: 1-Chlorooctadecane	61.0		mg/kg	50.0		122	49.1-148			
LCS Dup (4103137-BSD1)				Prepared: 3	31-Oct-24 A	nalyzed: 0	1-Nov-24			
GRO C6-C10	192	10.0	mg/kg	200		96.1	81.5-123	2.74	13	
DRO >C10-C28	185	10.0	mg/kg	200		92.5	77.7-122	1.33	15.6	
Total TPH C6-C28	377	10.0	mg/kg	400		94.3	80.9-121	2.05	18.5	
Surrogate: 1-Chlorooctane	68.0		mg/kg	50.0		136	48.2-134			S-05
Surrogate: 1-Chlorooctadecane	62.4		mg/kg	50.0		125	49.1-148			
Batch 4110128 - General Prep - Organics										
Blank (4110128-BLK1)				Prepared &	k Analyzed:	01-Nov-2	4			
GRO C6-C10	ND	10.0	mg/kg							
DRO >C10-C28	ND	10.0	mg/kg							
EXT DRO >C28-C36	ND	10.0	mg/kg							
Surrogate: 1-Chlorooctane	51.7		mg/kg	50.0		103	48.2-134			
Surrogate: 1-Chlorooctadecane	51.2		mg/kg	50.0		102	49.1-148			

Cardinal Laboratories *=Accredited Analyte

PLEASE NOTE: Liability and Damages. Cardinal's liability and client's exclusive remedy for any claim arising, whether based in contract or tort, shall be limited to the amount paid by client for analyses. All claims, including those for negligence aring any other cause whistoever shall be deemed waived unless made in writing and received by Cardinal within thirty (30) days after completion of the applicable service. In no event shall Cardinal be liable for incidental or consequential damage including, without limitation, business interruptions, loss of use, or loss of profits incurred by client, its subsidiaries, affiliates or successors arising out of or related to the performance of the services hereunder by Cardinal, regardless of whether such claims is based upon any of the above stated reasons or otherwise. Results relate only to the samples identified above. This report shall not be reproduced except in full with written approval of Cardinal Laboratories.

Celey D. Keine



%REC

Analytical Results For:

TASMAN GEOSCIENCES 6899 PECOS ST. UNIT C DENVER CO, 80221 Project: 6242_E-LINE LEAK

Spike

Source

Project Number: 6242

Project Manager: KYLE NORMAN

Fax To:

Reported: 05-Nov-24 16:01

RPD

Petroleum Hydrocarbons by GC FID - Quality Control

Cardinal Laboratories

Reporting

Surrogate: -Chlorooctane 191 10.0 mg/kg 200 95.6 81.5-123			recporting		Spine	Bource		/orch		ICI D	
Prepared & Analyzed: 01-Nov-24 Prepared & Analyzed: 01-Nov-24	Analyte	Result	Limit	Units	Level	Result	%REC	Limits	RPD	Limit	Notes
GRO C6-C10 191 10.0 mg/kg 200 95.6 81.5-123 DRO > C10-C28 168 10.0 mg/kg 200 83.8 77.7-122 Total TPH C6-C28 359 10.0 mg/kg 400 89.7 80.9-121 Surrogate: I-Chlorooctane 57.5 mg/kg 50.0 115 48.2-134 Surrogate: I-Chlorooctane 55.1 mg/kg 50.0 110 49.1-148 LCS Dup (4110128-BSD1)	Batch 4110128 - General Prep - Organic	s									
DRO > C10 - C28	LCS (4110128-BS1)				Prepared &	k Analyzed:	01-Nov-2	4			
Total TPH C6-C28 359 10.0 mg/kg 400 89.7 80.9-121	GRO C6-C10	191	10.0	mg/kg	200		95.6	81.5-123			
Surrogate: 1-Chlorooctade 57.5 mg/kg 50.0 115 48.2-134	DRO >C10-C28	168	10.0	mg/kg	200		83.8	77.7-122			
Surrogate: I-Chlorooctadecane S5.1	Total TPH C6-C28	359	10.0	mg/kg	400		89.7	80.9-121			
Prepared & Analyzed: 01-Nov-24	Surrogate: 1-Chlorooctane	57.5		mg/kg	50.0		115	48.2-134			
GRO C6-C10 196 10.0 mg/kg 200 98.1 81.5-123 2.61 13 DRO >C10-C28 170 10.0 mg/kg 200 85.2 77.7-122 1.59 15.6 Total TPH C6-C28 366 10.0 mg/kg 400 91.6 80.9-121 2.14 18.5 Surrogate: 1-Chlorooctane 58.0 mg/kg 50.0 116 48.2-134 Surrogate: 1-Chlorooctadecane 56.6 mg/kg 50.0 113 49.1-148 Surrogate: 1-Chlorooctadecane 88 ND 10.0 mg/kg 118 48.2-134 Surrogate: 1-Chlorooctadecane 58.9 mg/kg 50.0 118 48.2-134 Surrogate: 1-Chlorooctadecane 63.2 mg/kg 50.0 118 48.2-134 Surrogate: 1-Chlorooctadecane 63.2 mg/kg 50.0 126 49.1-148 LCS (4110129-BS1) Prepared & Analyzed: 01-Nov-24 LCS (4110129-BS1) Prepared & Analyzed: 01-Nov-24 Surrogate: 1-Chlorooctadecane 63.2 mg/kg 50.0 126 49.1-148 Surrogate: 1-Chlorooctadecane 63.2 mg/kg 50.0 96.4 81.5-123 DRO >C10-C28 177 10.0 mg/kg 200 96.4 81.5-123 DRO >C10-C28 370 10.0 mg/kg 400 92.4 80.9-121 Surrogate: 1-Chlorooctane 67.3 mg/kg 50.0 135 48.2-134 Surrogate: 1-Chlorooctane	Surrogate: 1-Chlorooctadecane	55.1		mg/kg	50.0		110	49.1-148			
DRO > C10 - C28	LCS Dup (4110128-BSD1)				Prepared &	և Analyzed:	01-Nov-2	4			
Total TPH C6-C28 366 10.0 mg/kg 400 91.6 80.9-121 2.14 18.5	GRO C6-C10	196	10.0	mg/kg	200		98.1	81.5-123	2.61	13	
Surrogate: 1-Chlorooctane 58.0 mg/kg 50.0 116 48.2-134	DRO >C10-C28	170	10.0	mg/kg	200		85.2	77.7-122	1.59	15.6	
Surrogate: 1-Chlorooctadecane 56.6 mg/kg 50.0 113 49.1-148	Total TPH C6-C28	366	10.0	mg/kg	400		91.6	80.9-121	2.14	18.5	
Batch 4110129 - General Prep - Organics Prepared & Analyzed: 01-Nov-24	Surrogate: 1-Chlorooctane	58.0		mg/kg	50.0		116	48.2-134			
Prepared & Analyzed: 01-Nov-24	Surrogate: 1-Chlorooctadecane	56.6		mg/kg	50.0		113	49.1-148			
ND	Batch 4110129 - General Prep - Organic	s									
DRO >C10-C28 ND 10.0 mg/kg EXT DRO >C28-C36 ND 10.0 mg/kg Surrogate: 1-Chlorooctane 58.9 mg/kg 50.0 ls 118 ls 48.2-134 ls Surrogate: 1-Chlorooctadecane 63.2 mg/kg 50.0 ls 126 ls 49.1-148 ls LCS (4110129-BS1) Prepared & Analyzed: 01-Nov-24 GRO C6-C10 193 ls 10.0 mg/kg 200 ls 96.4 ls 81.5-123 ls DRO >C10-C28 177 ls 10.0 mg/kg 200 ls 88.4 ls 77.7-122 ls Total TPH C6-C28 370 ls 10.0 mg/kg 400 ls 92.4 ls 80.9-121 ls Surrogate: 1-Chlorooctane 67.3 mg/kg 50.0 ls 135 ls 48.2-134 ls S	Blank (4110129-BLK1)				Prepared &	k Analyzed:	01-Nov-2	4			
Surrogate: 1-Chlorooctane 58.9 mg/kg 50.0 118 48.2-134 Surrogate: 1-Chlorooctane 63.2 mg/kg 50.0 126 49.1-148	GRO C6-C10	ND	10.0	mg/kg							
Surrogate: 1-Chlorooctane 58.9 mg/kg 50.0 118 48.2-134 Surrogate: 1-Chlorooctadecane 63.2 mg/kg 50.0 126 49.1-148 LCS (4110129-BS1) Prepared & Analyzed: 01-Nov-24 GRO C6-C10 193 10.0 mg/kg 200 96.4 81.5-123 DRO >C10-C28 177 10.0 mg/kg 200 88.4 77.7-122 Total TPH C6-C28 370 10.0 mg/kg 400 92.4 80.9-121 Surrogate: 1-Chlorooctane 67.3 mg/kg 50.0 135 48.2-134 S	DRO >C10-C28	ND	10.0	mg/kg							
Surrogate: 1-Chlorooctadecane 63.2 mg/kg 50.0 126 49.1-148 LCS (4110129-BS1) Prepared & Analyzed: 01-Nov-24 GRO C6-C10 193 10.0 mg/kg 200 96.4 81.5-123 DRO >C10-C28 177 10.0 mg/kg 200 88.4 77.7-122 Total TPH C6-C28 370 10.0 mg/kg 400 92.4 80.9-121 Surrogate: 1-Chlorooctane 67.3 mg/kg 50.0 135 48.2-134 S	EXT DRO >C28-C36	ND	10.0	mg/kg							
LCS (4110129-BS1) Prepared & Analyzed: 01-Nov-24 GRO C6-C10 193 10.0 mg/kg 200 96.4 81.5-123 DRO >C10-C28 177 10.0 mg/kg 200 88.4 77.7-122 Total TPH C6-C28 370 10.0 mg/kg 400 92.4 80.9-121 Surrogate: 1-Chlorooctane 67.3 mg/kg 50.0 135 48.2-134 8.2-134	Surrogate: 1-Chlorooctane	58.9		mg/kg	50.0		118	48.2-134			
GRO C6-C10 193 10.0 mg/kg 200 96.4 81.5-123 DRO >C10-C28 177 10.0 mg/kg 200 88.4 77.7-122 Total TPH C6-C28 370 10.0 mg/kg 400 92.4 80.9-121 Surrogate: 1-Chlorooctane 67.3 mg/kg 50.0 135 48.2-134 S	Surrogate: 1-Chlorooctadecane	63.2		mg/kg	50.0		126	49.1-148			
DRO >C10-C28 177 10.0 mg/kg 200 88.4 77.7-122 Total TPH C6-C28 370 10.0 mg/kg 400 92.4 80.9-121 Surrogate: 1-Chlorooctane 67.3 mg/kg 50.0 135 48.2-134 S	LCS (4110129-BS1)				Prepared &	k Analyzed:	01-Nov-2	4			
Total TPH C6-C28 370 10.0 mg/kg 400 92.4 80.9-121 Surrogate: 1-Chlorooctane 67.3 mg/kg 50.0 135 48.2-134 S	GRO C6-C10	193	10.0	mg/kg	200		96.4	81.5-123			
Surrogate: 1-Chlorooctane 67.3 mg/kg 50.0 135 48.2-134 S	DRO >C10-C28	177	10.0	mg/kg	200		88.4	77.7-122			
	Total TPH C6-C28	370	10.0	mg/kg	400		92.4	80.9-121			
Surrogate: 1-Chlorooctadecane 69.4 mg/kg 50.0 139 49.1-148	Surrogate: 1-Chlorooctane	67.3		mg/kg	50.0		135	48.2-134			S-0
	Surrogate: 1-Chlorooctadecane	69.4		mg/kg	50.0		139	49.1-148			

Cardinal Laboratories *=Accredited Analyte

PLEASE NOTE: Liability and Damages. Cardinal's liability and client's exclusive remedy for any claim arising, whether based in contract or tort, shall be limited to the amount paid by client for analyses. All claims, including those for negligence are any other cause whistoever shall be deemed waived unless made in writing and received by Cardinal within thirty (30) days after completion of the applicable service. In no event shall Cardinal be liable for incidental or consequential damage including, without limitation, business interruptions, loss of use, or loss of profits incurred by client, its subsidiaries, affiliates or successors arising out of or related to the performance of the services hereunder by Cardinal, regardless of whether successive any of the above stated reasons or otherwise. Results relate only to the samples identified above. This report shall not be reproduced except in full with written approval of Cardinal Laboratories.

Celey D. Keene



Analytical Results For:

TASMAN GEOSCIENCES 6899 PECOS ST. UNIT C DENVER CO, 80221 Project: 6242_E-LINE LEAK

Project Number: 6242

Project Manager: KYLE NORMAN

Fax To:

Reported: 05-Nov-24 16:01

Petroleum Hydrocarbons by GC FID - Quality Control

Cardinal Laboratories

		Reporting		Spike	Source		%REC		RPD	
Analyte	Result	Limit	Units	Level	Result	%REC	Limits	RPD	Limit	Notes
Batch 4110129 - General Prep - Organics										
LCS Dup (4110129-BSD1)				Prepared &	દે Analyzed:	01-Nov-24	1			
GRO C6-C10	194	10.0	mg/kg	200		97.0	81.5-123	0.626	13	
DRO >C10-C28	178	10.0	mg/kg	200		88.8	77.7-122	0.447	15.6	
Total TPH C6-C28	372	10.0	mg/kg	400		92.9	80.9-121	0.540	18.5	
Surrogate: 1-Chlorooctane	67.7		mg/kg	50.0		135	48.2-134			S-03
Surrogate: 1-Chlorooctadecane	71.1		mg/kg	50.0		142	49.1-148			
Batch 4110436 - General Prep - Organics										
Blank (4110436-BLK1)				Prepared &	k Analyzed:	04-Nov-24	1			
GRO C6-C10	ND	10.0	mg/kg							
DRO >C10-C28	ND	10.0	mg/kg							
EXT DRO >C28-C36	ND	10.0	mg/kg							
Surrogate: 1-Chlorooctane	56.2		mg/kg	50.0		112	48.2-134			
Surrogate: 1-Chlorooctadecane	48.2		mg/kg	50.0		96.3	49.1-148			
LCS (4110436-BS1)				Prepared: (04-Nov-24	Analyzed: ()5-Nov-24			
GRO C6-C10	187	10.0	mg/kg	200		93.5	81.5-123			
DRO >C10-C28	176	10.0	mg/kg	200		88.1	77.7-122			
Total TPH C6-C28	363	10.0	mg/kg	400		90.8	80.9-121			
Surrogate: 1-Chlorooctane	63.9		mg/kg	50.0		128	48.2-134			
Surrogate: 1-Chlorooctadecane	56.1		mg/kg	50.0		112	49.1-148			
LCS Dup (4110436-BSD1)				Prepared &	k Analyzed:	04-Nov-24	1			
GRO C6-C10	236	10.0	mg/kg	200		118	81.5-123	23.1	13	QR-03
DRO >C10-C28	230	10.0	mg/kg	200		115	77.7-122	26.5	15.6	QR-03
Total TPH C6-C28	466	10.0	mg/kg	400		116	80.9-121	24.8	18.5	QR-03
Surrogate: 1-Chlorooctane	56.9		mg/kg	50.0		114	48.2-134			
Surrogate: 1-Chlorooctadecane	49.9		mg/kg	50.0		99.9	49.1-148			

Cardinal Laboratories

PLEASE NOTE: Liability and Damages. Cardinal's liability and client's exclusive remedy for any claim arising, whether based in contract or tort, shall be limited to the amount paid by client for analyses. All claims, including those for negligence are any other cause whistoever shall be deemed waived unless made in writing and received by Cardinal within thirty (30) days after completion of the applicable service. In no event shall Cardinal be liable for incidental or consequential damage including, without limitation, business interruptions, loss of use, or loss of profits incurred by client, its subsidiaries, affiliates or successors arising out of or related to the performance of the services hereunder by Cardinal, regardless of whether successive claims is based upon any of the above stated reasons or otherwise. Results relate only to the samples identified above. This report shall not be reproduced except in full with written approval of Cardinal Laboratories.

Celeg D. Keine

Celey D. Keene, Lab Director/Quality Manager

*=Accredited Analyte



Notes and Definitions

S-06	The recovery of this surrogate is outside control limits due to sample dilution required from high analyte concentration and/or matrix interference's.
S-05	The surrogate recovery is outside of lab established statistical control limits but still within method limits. Data is not adversely affected.
QR-03	The RPD value for the sample duplicate or MS/MSD was outside of QC acceptance limits due to matrix interference. QC batch accepted based on LCS and/or LCSD recovery and/or RPD values.
ND	Analyte NOT DETECTED at or above the reporting limit
RPD	Relative Percent Difference
**	Samples not received at proper temperature of 6°C or below.
***	Insufficient time to reach temperature.
-	Chloride by SM4500Cl-B does not require samples be received at or below 6°C
	Samples reported on an as received basis (wet) unless otherwise noted on report

Cardinal Laboratories *=Accredited Analyte

PLEASE NOTE: Liability and Damages. Cardinal's liability and client's exclusive remedy for any claim arising, whether based in contract or tort, shall be limited to the amount paid by client for analyses. All claims, including those for negligence aring any other cause whistoever shall be deemed waived unless made in writing and received by Cardinal within thirty (30) days after completion of the applicable service. In no event shall Cardinal be liable for incidental or consequential damage including, without limitation, business interruptions, loss of use, or loss of profits incurred by client, its subsidiaries, affiliates or successors arising out of or related to the performance of the services hereunder by Cardinal, regardless of whether such claims is based upon any of the above stated reasons or otherwise. Results relate only to the samples identified above. This report shall not be reproduced except in full with written approval of Cardinal Laboratories.

Celey D. Keine



ARDINAL LABORATORIES

101 East Marland, Hobbs, NM 88240 2111 Beechwood, Abilene, TX 79603 (505) 393-2326 FAX (505) 393-2476 (325) 673-7001 FAX (325)673-7020

CHAIN-OF-CUSTODY AND ANALYSIS REQUEST

10F

Company Name:	Tasman Geosciences										BILL TO					A	NAL	YSIS	RE	UES	T		
Project Manager: 1	Kyle Norman							P.O.	#:				+	T				Т	De	A			\top
Address: 2620 W.	Marland Blvd.							Com	pany	: Tas	man Geo		7						12	K			
City: Hobbs	State: NM Zip: 88240							Attn	: Kyle	Nor	nan		1					Ι,	1				
Phone #: 575-318-	5017 Fax #:							Addı	ress:	2620	W. Marlan	i	_				1	h '	1				
Project #: 6242	Project Owner	DCP Op	erati	ng Co	mpany	,		City:	Hobb	bs			٦ă				1/-		0				
Project Name: 6242	E-Line Leak							State	: NM	Zip	: 88240		2 5 E		es		Rush		0				
Project Location:								Phor	ne #:	575-	318-5017		15	I X	ġ	ᅙ			2	1			
Sampler Name: Bri	an Bastos							Fax #	#:				801	BTEX	Chlorides	Hold	24-hr		1				
FOR LAB USE ONLY		0.			MA	TRIX		F	PRES	ERV.	S	AMPLING	크	ш.	5		4		V				
Lab I.D. H24666	Sample I.D.	(G)RAB OR (C)OMP	# CONTAINERS	GROUNDWATER	WASTEWATER		SLUDGE	OTHER:	ACID/BASE:	OTHER .	DATE	TIME							Hold				
-	V-1 @ 0-0.5'	G	1		X)	X	10/29/2	1105	X	Х	Х		Х						\top
3	V-1 @ 2'	G	1		X)	X	10/29/2	4 1128	Х	Х	Х		Х					\top	\top
3	V-2 @ 0-0.5'	G	1		X)	X	10/29/2	4 1150	Х	Х	Х		Х						\top
4	V-2 @ 2¹	G	1		X)	X	10/29/2	4 1156	Х	Х	Х		Х						
5	V-3 @ 0-0.5'	G	1		Х			Т)	X	10/29/2	4 1203				Х			1				\top
U	V-3 @ 2'	G	1		Х)	X	10/29/2	4 1215	Х	Х	Х		Х					\top	\top
7	V-3 @ 3'	G	1		Х)	K	10/29/2	4 1226				Х						\neg	+
8	V-3 @ 4'	G	1		X)	(10/29/2	4 1336				Х				/		$\overline{}$	+
9	V-3 @ 6'	G	1		Х			1)	(10/29/2	4 1359	X	Х	Х		Х		1			+	+
10	V-4 @ 0-0.5'	G	1		X			\top	1		10/30/2	4 0931				X			/				+

PLEASE NOTE: Liability and Damages. Cardinal's liability and client's exclusive remedy for any claim arising whether based in contract or tort, shall be limited to the amount paid by the client for the analyses. All claims including those for negligence and any other cause whatsoever shall be deemed waived unless made in writing and received by Cardinal within 30 afficiates or successors arising out of a professional to in owner shall client for incidental or consequential damages, including without limitation, business interruptions, loss of use, or loss of profits incurred by client, its subsidiaries

	, , , , , , , , , , , , , , , , , , , ,	medical dealer of an analysis and a state stated reasons of otherwise.	
Relineuished By:	Date: 1-24	Received By:	Phone Result: ☐ Yes ☐ No Add'l Phone #:
1/2 50	11.1.84	00100011	Fax Result: ☐ Yes ☐ No Add'I Fax #:
4/m (/)	Time: DSO 8	XXXXXXXXXXXXXXXXXXXXXXXXXXXXXXXXXXXXXX	REMARKS:
Relinquished By:	Date:	Received By:	email results: NMData@tasman-geo.com
	Time:		Janice.L.Hyman@p66.com; Albert.L.Hyman@p66.com,
Delivered By: (Circle One)	-0.Les	Sample Condition Cool CHECKED BY:	L'ustoner requested hold
Sampler - UPS - Bus - Other:	0.00	Intact (Initials)	D - 1 00.01
	4 1110	Yes Yes	Bremoried & Rush
C4.32	#140	□ No □ No	70.11/4/24

† Cardinal cannot accept verbal changes. Please fax written changes to 505-393-2476



ARDINAL LABORATORIES

101 East Marland, Hobbs, NM 88240 2111 Beechwood, Abilene, TX 79603 (505) 393-2326 FAX (505) 393-2476 (325) 673-7001 FAX (325)673-7020

CHAIN-OF-CUSTODY AND ANALYSIS REQUEST

2 AFS

Company Name:	Tasman Geosciences												BILL TO		Т			-	NAL	YSIS	RE	QUES	ST			
Project Manager: F	Kyle Norman								P.O.	#:					+											
Address: 2620 W.	Marland Blvd.								Con	npar	y: T	rasm	an Geo		1						02					
City: Hobbs	State: NM Zip: 88240								Attr	n: Ky	le No	orma	in		1						1	4				
Phone #: 575-318-5	5017 Fax #:							\neg	Add	lress	s: 26	20 W	/. Marland		1						7	1				
Project #: 6242	Project Owner	DCP Op	erat	ing C	ompa	any		\neg	City	: Ho	bbs				×				1		0	5				
Project Name: 6242	_E-Line Leak								Stat	e: N	M 2	Zip: 8	38240		- Ш		S		Sh	1	9	3				
Project Location:								-	_		_	_	8-5017		15	EX	Chlorides	O	Rush		2					
Sampler Name: Bri	an Bastos							-	Fax	_					801	BTE	ō	Hold	=	/	1	4				
FOR LAB USE ONLY			Т			MAT	RIX	_		PRE	SER	V.	SAM	PLING		m	근	-	24-hr		- 3					
Lab I.D. 424448	Sample I.D.	(G)RAB OR (C)OMP	# CONTAINERS	GROUNDWATER	WASTEWATER	SOIL	OIL	SLUDGE	OTHER:	ACID/BASE:	ICE / COOL	OTHER:	DATE	TIME	TPH			-	2	,	Hold					
11	V-4 @ 2'	G	1			X					Х		10/30/24	0941	Х	Х	Х		Х		1					
12	V-4 @ 4'	G	1			Х					X		10/30/24	0955				Х							\neg	
13	V-4 @ 6'	G	1			Х					X		10/30/24	1003	Х	Х	Х		Х						$\overline{}$	
14	V-5 @ 0-0.5'	G	1			Х					Х		10/30/24	1025	Х	Х	Х		Х							
15	V-5 @ 2'	G	1			Х			\neg		X		10/30/24	1039	Х	Х	Х		Х						$\overline{}$	_
10	V-6 @ 0-0.5'	G	1			Х		\neg	\neg		Х		10/30/24	1102	Х	Х	Х		Х						$\overline{}$	_
17	V-6 @ 2'	G	1			X			\neg	\neg	Х		10/30/24	1116	Х	Х	х		х					$\overline{}$	\rightarrow	_
18	V-7 @ 0-0.5	G	1			X		\neg	\neg	1	X		10/30/24	1314				Х			1			\rightarrow	\rightarrow	
19	V-7 @ 2'	G	1			X		1	7	1	X		10/30/24	1326	х	х	х		Х					-	-	_
20	V-7 @ 4'	G	1			X		1	1		X		10/30/24	1350	X	X	X		X						-	_

Reliproquished By:	Time: 0809	Main Las	Phone Result:
Rel/Inquished By:	Date: Receive	dd By:	email results: NMData@tasman-geo.com Janice.L.Hyman@p66.com; Albert.L.Hyman@p66.com
Delivered By: (Circle One) Sampler - UPS - Bus - Other:	C-0,10;	Sample Condition Cool CHECKED BY: Intact (Initials)	* Cust. requested hold remove
(4:	32 #140	No No	CI Rush! 40.11/4/24



ARDINAL LABORATORIES

101 East Marland, Hobbs, NM 88240 2111 Beechwood, Abilene, TX 79603 (505) 393-2326 FAX (505) 393-2476 (325) 673-7001 FAX (325)673-7020

CHAIN-OF-CUSTODY AND ANALYSIS REQUEST

30F5

Company Name:	Tasman Geosciences											BILL TO		Г			A	NAL	YSIS	RE		ST	
Project Manager:	Kyle Norman							P.	0. #:					\vdash				T	Т	13		Т	
Address: 2620 W.	Marland Blvd.							Co	mpa	ny:	Tasm	an Geo		1						5			
City: Hobbs	State: NM Zip: 88240							At	tn: K	yle N	orma	in		1						1	-		
Phone #: 575-318-	5017 Fax #:							Ad	dres	s: 26	20 W	. Marland		1				/		1	d		
Project #: 6242	Project Owner:	DCP Op	erat	ing Co	mpar	ny		Cit	y: Ho	bbs				×				/_		6			
Project Name: 624	2_E-Line Leak							Sta	ate: N	M :	Zip: 8	38240		ΙШ		S	/	S		1/3	5		
Project Location:								-	_			8-5017		15	IX.	ğ	9	Rus		1/5			
Sampler Name: Br	ian Bastos							+	x #:					8	BTEX	Chlorides	Hold			1 5			
FOR LAB USE ONLY		1.			M	ATRI	X		_	SER	ev.	SAM	PLING	H	m	듯	1	24-hr	1	10	5		
Lab I.D. 1344418	Sample I.D.	(G)RAB OR (C)OMP	# CONTAINERS	GROUNDWATER	WASTEWATER	SOIL	SLUDGE	OTHER:	ACID/BASE:	ICE / COOL	OTHER:	DATE	TIME	HT.				2		* Hold			
21	V-8 @ 0-0.5'	G	1			X			Г	Х		10/31/24	0903				Х			/			
23	V-8 @ 21	G	1		1	X	T			Х		10/31/24	0909				Х						
23	V-8 @ 41	G	1		1	X				X		10/31/24	0916	Х	Х	Х		Х					
24	V-8 @ 6'	G	1		7	K	\top			Х		10/31/24	0926				Х						
25	V-8 @ 81	G	1		7	K		\vdash		Х		10/31/24	0949	Х	Х	Х		Х					-
24 25 26	V-9 @ 0-0.5'	G	1		7	(\top			Х		10/31/24	1009				Х			/			\rightarrow
27	V-9 @ 2'	G	1		7	(\top			Х		10/31/24	1010	х	Х	х		Х					_
28	V-9 @ 4'	G	1		1	(\top			Х		10/31/24	1032	Х	Х	Х		Х					_
28	V-10 @ 0-0.5'	G	1		1	(+			Х		10/31/24	1054				Х	-		/			_
30	V-10 @ 2'	G	1)		+			X		10/31/24	1100				X			-			_

TLCASC NOTE: Liconity and Damages. Cardina's liability and client's exclusive remedy for any claim arising whether based in contract or fort, shall be limited to the amount paid by the client for the analyses. All claims including those for negligence and any other cause whatsoever shall be deemed waived unless made in writing and received by Cardinal within 30 afficiates or successors arising out of or related to the performance of services hereunder by Cardinal, regardless of whether such claim is based upon any of the above stated reasons or otherwise.

Relinquished By:	e:1-34 Receiv	ved By:			No Add'l Phone #:	
Who 4/fc Tim	1970178	Sundvil		Fax Result: ☐ Yes ☐ PREMARKS:	No Add'l Fax #:	
Relinquished By: Date	e: Receiv	ved By:	July -	email results: NMD	Data@tasman-geo.com	
Time	ne:				o66.com; Albert.L.Hyman@p66.co	om ,
Delivered By: (Circle One)		Sample Condition Cool	CHECKED BY	& Cuchom	ir requested ho	da
Sampler - UPS - Bus - Other: 4-92) C	-O. CO =	Intact	CHECKED BY: (Initials)	71 0001014	ciste fuestion to	The last
1120	11,110	G Yes TYes	500	Nomora	0 1 Rush 24MR	5 .
(4.3)	#140	□ No □ No	8/2	canioca	010	11/4/29

[†] Cardinal cannot accept verbal changes. Please fax written changes to 505-393-2476



ARDINAL LABORATORIES

101 East Marland, Hobbs, NM 88240 2111 Beechwood, Abilene, TX 79603 (505) 393-2326 FAX (505) 393-2476 (325) 673-7001 FAX (325)673-7020

CHAIN-OF-CUSTODY AND ANALYSIS REQUEST

40F 5

Company Name:	l'asman Geosciences											BILL TO					A	NAL	YSIS	REQ	UES	Г		
Project Manager: 1	Kyle Norman							\neg	P.O. i	#:				+										\top
Address: 2620 W.	Marland Blvd.							_	Comp	pany	: Tas	man Geo		1										
City: Hobbs	State: NM Zip: 88240								Attn:	Kyle	Norr	nan		1										
Phone #: 575-318-5	5017 Fax #:							1	Addr	ess:	2620	W. Marland		-				١,						
Project #: 6242	Project Owner	DCP Op	erati	ing C	ompa	ny		1	City:	Hobb	os							1						
roject Name: 6242	_E-Line Leak								State	: NM	Zip	: 88240				S		Rush						
roject Location:								-	_		_	318-5017		15	×	ge	ठ	2						
ampler Name: Bri	an Bastos							-	Fax #		0,0	710 3017		8	BTEX	Chlorides	Hold	=						
OR LAB USE ONLY		T.,	Т		N	TAN	RIX		_	_	ERV.	SAI	MPLING		m	듯	1	4-hr						
Lab I.D. 1340US	Sample I.D.	(G)RAB OR (C)OMP	# CONTAINERS	GROUNDWATER	WASTEWATER	SOIL	OIL	SLUDGE	OTHER:	ACIDIBASE	OTHER	DATE	TIME	TPH				9						
31	V-10 @ 4'	G	1			Х			Т)	K	10/31/24	1108	Х	Х	Х		Х				\top	\top	+
32	V-10 @ 6'	G	1			Х)	(10/31/24	1118				Х				\top	\top	+	+
31 32 33 34 35 30 37	V-10 @ 8'	G	1			Х)	(10/31/24	1130	Х	Х	Х		Х			+	\top		+
34	V-11 @ 0-0.51	G	1			Х			\top)	(10/31/24	1148	Х	Х	Х		Х			+	+	+	+
35	V-11 @ 2'	G	1			Х)	(10/31/24	1200	Х	Х	х		Х			+	+	+	+
36	V-12 @ 0-0.51	G	1			Х		\top	\top)		10/31/24	1304	Х	Х	х		Х		\rightarrow	+	+	+	+
37	V-12 @ 2'	G	1			х		1	\top)	(10/31/24	1320	Х	Х	Х		Х			+	+	+	+
38	V-13 @ 0-0.5'	G	1			Х	\top	1	\top)	(10/31/24	1330	х	х	х		Х			+	+	+	+
39	V-13 @ 2'	G	1			X	\top	\top	+	X		10/31/24	1345	х	Х	х		X			+	+	+	+
40	V-14 @ 0-0.5'	G				X	+	+	+	X	-	10/31/24	1355	X	X	V		X		-	_		_	+

PLEASE NOTE: Liability and Damages. Cardinal's liability and client's exclusive remedy for any claim arising whether based in contract or tot, shall be limited to the amount paid by the client for the analyses. All claims including those for negligence and any other cause whatsoever shall be deemed waived unless made in writing and received by Cardinal within 30 affiliates or successors arising out of or related to the performance of services hereunder by Cardinal, regardless of whether such claim is based upon any of the above stated reasons or otherwise.

Retirequished By: Retirequished By:	Date: Receive	Rodkian	uly		Add'l Phone #: Add'l Fax #: @tasman-geo.com com; Albert.L.Hyman@p66.com
Delivered By: (Circle One) Sampler - UPS - Bus - Other: 4-92	C-O-Ce:	Sample Condition Cool Intact	CHECKED BY: (Initials)		
t Cardinal cannot accent verbal changes	Diseas for written shares	□ No □ No			

T Cardinal cannot accept verbal changes. Please fax written changes to 505-393-2476



ARDINAL LABORATORIES

101 East Marland, Hobbs, NM 88240 2111 Beechwood, Abilene, TX 79603 (505) 393-2326 FAX (505) 393-2476 (325) 673-7001 FAX (325)673-7020

CHAIN-OF-CUSTODY AND ANALYSIS REQUEST

Company Name:	l'asman Geosciences												L	BILL TO		T			-	NAL	YSIS	REQU	IEST		
Project Manager: 1	Kyle Norman								\neg	P.O.	#:					+			T .	T	1				
Address: 2620 W.	Marland Blvd.									Con	npar	ny: T	l'asm	an Geo		1									
ity: Hobbs	State	: NM Zip : 88240							\neg	Attr	ı: Ky	le No	orma	an		1									
hone #: 575-318-	5017 Fax #	t:							\neg	Add	ress	s: 26	20 W	/. Marland		1				١.,					
roject #: 6242		Project Owner: D	CP Op	perat	ing C	Compa	ny			City	: Ho	bbs				Ä				1)				
roject Name: 6242	_E-Line Leak								\neg	Stat	e: N	M 2	Zip: 8	88240				S		Rush					
roject Location:									_	_			_	8-5017		15	X	ig	D	2				1 1	
ampler Name: Bri	an Bastos								\neg	Fax	#:					8015	BTEX	Chlorides	Hold	\ <u>_</u>					
R LAB USE ONLY			1,.		F		MATE	RIX	_	\Box	PRE	SER	V. /	SA	MPLING	İΞ	ш	5	-	24-hr				1 1	
Lab I.D. 2410118	Sample I.D		(G)RAB OR (C)OMP	# CONTAINERS	GROUNDWATER	WASTEWATER	SOIL	OIL	SLUDGE	OTHER:	ACID/BASE:	ICE / COOL	OTHER	DATE	TIME	TPH				2				5	
41	V-14 @	2'	G	1		\Box	х	\exists	\top	7		х		10/31/24	1408	X	Х	Х		Х			_	+	_
							\top	\forall	\forall	1													_	+	_
								1		7													_	+	_
-			T				\neg	\neg	\top	1													_	+ +	_
								\top		7	\neg	\neg	\neg											+ +	+
							\neg	\forall	\top	7	\neg	\neg											+	+ +	+
								\top	\top	1		\neg											_	+ +	_
								1		7													_		+
										7		1													_
										1			1												
after completion of the applicates or successors arising out	mages. Cardinal's liability and client's exclusive able service. In no event shall Cardinal be liated of or related to the performance of services have been considered to the services have been consi	e remedy for any claim arising who ble for incidental or consequental of ereunder by Cardinal, regardless	ether bas damages of whether	sed in co s, includ er such	ontract of ling with claim is	or tort, sh lout limital based u	all be lin tion, but pon any	mited to siness y of the	o the and interrupt above :	nount potions, stated in	loss of reason	the clie use, or is or oth	ent for the r loss of herwise.	he analyses. All of profits incurred	claims including those by client, its subsidiar	e for negliger les	ice and any	y other caus	se whatsoe	ver shall be	deemed wa	aived unless ma	de in writing ar	nd received by C	ardinal within
Inquished By:	K	Date: 124 Time: 0808	Rec	eive	ed By	Vi.		16	POI	Or	2/	0	1	1	Phone Result: Fax Result: REMARKS:	t: 0 Y		□- No □- No		Add'l P Add'l F	hone #:				
inquished By:		Date:	Rec	eive	d By	1:		1	_	1	1		1	1	email re	sults:	NM	Data	a@ta	sma	n-ge	o.com			
		Time:			,								(Janice.L	.Hym	an@)p66	.com	i; Alb	ert.L	Hyma	an@p	66.com	
livered By: (Circ mpler - UPS - Bu	cle One) us - Other 4. 92	10.0.6	ď		In	ample tact			n Co	ol	(CKE	D BY:											
		3. 4.11	^			Yes No					(3	0												



November 11, 2024

KYLE NORMAN
TASMAN GEOSCIENCES
6899 PECOS ST. UNIT C
DENVER, CO 80221

RE: E LINE LEAK

Enclosed are the results of analyses for samples received by the laboratory on 11/08/24 13:40.

Cardinal Laboratories is accredited through Texas NELAP under certificate number TX-C24-00112. Accreditation applies to drinking water, non-potable water and solid and chemical materials. All accredited analytes are denoted by an asterisk (*). For a complete list of accredited analytes and matrices visit the TCEQ website at www.tceq.texas.gov/field/ga/lab_accred_certif.html.

Cardinal Laboratories is accreditated through the State of Colorado Department of Public Health and Environment for:

Method EPA 552.2 Haloacetic Acids (HAA-5)
Method EPA 524.2 Total Trihalomethanes (TTHM)
Method EPA 524.4 Regulated VOCs (V1, V2, V3)

Celey D. Keene

Accreditation applies to public drinking water matrices.

This report meets NELAP requirements and is made up of a cover page, analytical results, and a copy of the original chain-of-custody. If you have any questions concerning this report, please feel free to contact me.

Sincerely,

Celey D. Keene

Lab Director/Quality Manager



Analytical Results For:

TASMAN GEOSCIENCES KYLE NORMAN 6899 PECOS ST. UNIT C **DENVER CO, 80221** Fax To:

Received: 11/08/2024 Reported: 11/11/2024

Project Name: E LINE LEAK Project Number: 6242

Project Location: NONE GIVEN Sampling Date: 11/07/2024

Sampling Type: Soil

Sampling Condition: Cool & Intact Sample Received By: Shalyn Rodriguez

Sample ID: V - 1 @ 6' (H246839-02)

BTEX 8021B	mg,	/kg	Analyze	d By: JH					
Analyte	Result	Reporting Limit	Analyzed	Method Blank	BS	% Recovery	True Value QC	RPD	Qualifier
Benzene*	<0.050	0.050	11/09/2024	ND	2.10	105	2.00	2.92	
Toluene*	<0.050	0.050	11/09/2024	ND	1.99	99.7	2.00	2.93	
Ethylbenzene*	<0.050	0.050	11/09/2024	ND	1.98	99.2	2.00	2.64	
Total Xylenes*	<0.150	0.150	11/09/2024	ND	5.87	97.9	6.00	2.85	
Total BTEX	<0.300	0.300	11/09/2024	ND					
Surrogate: 4-Bromofluorobenzene (PID	97.1	% 71.5-13	4						
Chloride, SM4500CI-B	mg,	/kg	Analyze	d By: AC					
Analyte	Result	Reporting Limit	Analyzed	Method Blank	BS	% Recovery	True Value QC	RPD	Qualifier
Chloride	80.0	16.0	11/11/2024	ND	416	104	400	0.00	
TPH 8015M	mg,	/kg	Analyze	d By: MS					
Analyte	Result	Reporting Limit	Analyzed	Method Blank	BS	% Recovery	True Value QC	RPD	Qualifier
GRO C6-C10*	<10.0	10.0	11/09/2024	ND	204	102	200	8.36	
DRO >C10-C28*	<10.0	10.0	11/09/2024	ND	194	97.1	200	7.28	
EXT DRO >C28-C36	<10.0	10.0	11/09/2024	ND					
Surrogate: 1-Chlorooctane	84.9	% 48.2-13	4						
Surrogate: 1-Chlorooctadecane	79.6	% 49.1-14	8						

Cardinal Laboratories *=Accredited Analyte

PLEASE NOTE: Liability and Damages. Cardinal's liability and client's exclusive remedy for any claim arising, whether based in contract or tort, shall be limited to the amount paid by client for analyses. All claims, including those for negligence and any other cause whatsoever shall be deemed waived unless made in writing and received by Cardinal within thirty (30) days after completion of the applicable service. In no event shall Cardinal be liable for incidental or consequential damages, including, without limitation, business interruptions, loss of use, or loss of profits incurred by client, its subsidiaries, affiliates or successors arising out of or related to the performance of the services hereunder by Cardinal, regardless of whether such claim is based upon any of the above stated reasons or otherwise. Results relate only to the samples identified above. This report shall not be reproduced except in full with written approval of Cardinal Laboratories.

Celey D. Keene



Analytical Results For:

TASMAN GEOSCIENCES KYLE NORMAN 6899 PECOS ST. UNIT C DENVER CO, 80221 Fax To:

Received: 11/08/2024 Reported: 11/11/2024

11/11/2024 E LINE LEAK

Project Name: E LINE
Project Number: 6242

Project Location: NONE GIVEN

Sampling Date: 11/07/2024

Sampling Type: Soil

Sampling Condition: Cool & Intact
Sample Received By: Shalyn Rodriguez

Sample ID: V - 13A @ 4' (H246839-05)

BTEX 8021B	mg,	/kg	Analyze	d By: JH					
Analyte	Result	Reporting Limit	Analyzed	Method Blank	BS	% Recovery	True Value QC	RPD	Qualifier
Benzene*	<0.050	0.050	11/09/2024	ND	2.10	105	2.00	2.92	
Toluene*	<0.050	0.050	11/09/2024	ND	1.99	99.7	2.00	2.93	
Ethylbenzene*	<0.050	0.050	11/09/2024	ND	1.98	99.2	2.00	2.64	
Total Xylenes*	<0.150	0.150	11/09/2024	ND	5.87	97.9	6.00	2.85	
Total BTEX	<0.300	0.300	11/09/2024	ND					
Surrogate: 4-Bromofluorobenzene (PID	97.6	% 71.5-13	4						
Chloride, SM4500Cl-B	mg,	/kg	Analyze	d By: AC					
Analyte	Result	Reporting Limit	Analyzed	Method Blank	BS	% Recovery	True Value QC	RPD	Qualifier
Chloride	208	16.0	11/11/2024	ND	416	104	400	0.00	
TPH 8015M	mg,	/kg	Analyze	d By: MS					
Analyte	Result	Reporting Limit	Analyzed	Method Blank	BS	% Recovery	True Value QC	RPD	Qualifier
GRO C6-C10*	<10.0	10.0	11/09/2024	ND	204	102	200	8.36	
DRO >C10-C28*	<10.0	10.0	11/09/2024	ND	194	97.1	200	7.28	
EXT DRO >C28-C36	<10.0	10.0	11/09/2024	ND					
Surrogate: 1-Chlorooctane	82.7	% 48.2-13	4						
Surrogate: 1-Chlorooctadecane	77.1	% 49.1-14	8						

Cardinal Laboratories *=Accredited Analyte

PLEASE NOTE: Liability and Damages. Cardinal's liability and client's exclusive remedy for any claim arising, whether based in contract or tort, shall be limited to the amount paid by client for analyses. All claims, including those for negligence and any other cause whistoever shall be deemed waived unless made in writing and received by Cardinal within thirty (30) days after completion of the applicable service. In no event shall Cardinal be liable for incidental or consequential damages, including, without limitation, business interruptions, loss of use, or loss of profits incurred by client, its subsidiaries, affiliates or successors arising out of or related to the performance of the services hereunder by Cardinal, regardless of whether such claim is based upon any of the above stated reasons or otherwise. Results relate only to the samples identified above. This report shall not be reproduced except in full with written approval of Cardinal Laboratories.

Celey D. Keene



Analytical Results For:

TASMAN GEOSCIENCES KYLE NORMAN 6899 PECOS ST. UNIT C DENVER CO, 80221 Fax To:

Received: 11/08/2024 Reported: 11/11/2024

11/11/2024 E LINE LEAK

Project Name: E LIN Project Number: 6242

Project Location: NONE GIVEN

Sampling Date: 11/07/2024

Sampling Type: Soil

Sampling Condition: Cool & Intact
Sample Received By: Shalyn Rodriguez

Sample ID: V - 13A @ 8' (H246839-07)

BTEX 8021B

DILX GOZID	mg/	ng .	Andryzo	.u Dy. 311					
Analyte	Result	Reporting Limit	Analyzed	Method Blank	BS	% Recovery	True Value QC	RPD	Qualifier
Benzene*	<0.050	0.050	11/09/2024	ND	2.10	105	2.00	2.92	
Toluene*	<0.050	0.050	11/09/2024	ND	1.99	99.7	2.00	2.93	
Ethylbenzene*	<0.050	0.050	11/09/2024	ND	1.98	99.2	2.00	2.64	
Total Xylenes*	<0.150	0.150	11/09/2024	ND	5.87	97.9	6.00	2.85	
Total BTEX	<0.300	0.300	11/09/2024	ND					
Surrogate: 4-Bromofluorobenzene (PID	97.2	% 71.5-13	4						
Chloride, SM4500Cl-B	mg,	/kg	Analyze	ed By: AC					
Analyte	Result	Reporting Limit	Analyzed	Method Blank	BS	% Recovery	True Value QC	RPD	Qualifier
Chloride	160	16.0	11/11/2024	ND	416	104	400	0.00	
TPH 8015M	mg,	/kg	Analyze	ed By: MS					
Analyte	Result	Reporting Limit	Analyzed	Method Blank	BS	% Recovery	True Value QC	RPD	Qualifier
GRO C6-C10*	<10.0	10.0	11/08/2024	ND	195	97.3	200	0.668	
DRO >C10-C28*	<10.0	10.0	11/08/2024	ND	187	93.5	200	1.63	
EXT DRO >C28-C36	<10.0	10.0	11/08/2024	ND					
Surrogate: 1-Chlorooctane	87.5	% 48.2-13	4						
Surrogate: 1-Chlorooctadecane	73.9	% 49.1-14	'8						

Analyzed By: JH

Cardinal Laboratories *=Accredited Analyte

PLEASE NOTE: Liability and Damages. Cardinal's liability and client's exclusive remedy for any claim arising, whether based in contract or tort, shall be limited to the amount paid by client for analyses. All claims, including those for negligence and any other cause whistoever shall be deemed waived unless made in writing and received by Cardinal within thirty (30) days after completion of the applicable service. In no event shall Cardinal be liable for incidental or consequential damages, including, without limitation, business interruptions, loss of use, or loss of profits incurred by client, its subsidiaries, affiliates or successors arising out of or related to the performance of the services hereunder by Cardinal, regardless of whether such claim is based upon any of the above stated reasons or otherwise. Results relate only to the samples identified above. This report shall not be reproduced except in full with written approval of Cardinal Laboratories.

Celey D. Keene



Analytical Results For:

TASMAN GEOSCIENCES KYLE NORMAN 6899 PECOS ST. UNIT C **DENVER CO, 80221** Fax To:

Received: 11/08/2024 Reported:

Sampling Date: Sampling Type: 11/11/2024

Project Name: E LINE LEAK Project Number: 6242

Project Location: NONE GIVEN

Soil Sampling Condition: Cool & Intact Sample Received By: Shalyn Rodriguez

11/08/2024

Sample ID: V - 2 @ 6' (H246839-09)

BTEX 8021B	mg/	'kg	Analyze	d By: JH					
Analyte	Result	Reporting Limit	Analyzed	Method Blank	BS	% Recovery	True Value QC	RPD	Qualifier
Benzene*	<0.050	0.050	11/09/2024	ND	2.10	105	2.00	2.92	
Toluene*	<0.050	0.050	11/09/2024	ND	1.99	99.7	2.00	2.93	
Ethylbenzene*	<0.050	0.050	11/09/2024	ND	1.98	99.2	2.00	2.64	
Total Xylenes*	<0.150	0.150	11/09/2024	ND	5.87	97.9	6.00	2.85	
Total BTEX	<0.300	0.300	11/09/2024	ND					
Surrogate: 4-Bromofluorobenzene (PID	97.9	% 71.5-13	4						
Chloride, SM4500Cl-B	mg/	kg	Analyze	d By: AC					
Analyte	Result	Reporting Limit	Analyzed	Method Blank	BS	% Recovery	True Value QC	RPD	Qualifier
Chloride	32.0	16.0	11/11/2024	ND	416	104	400	0.00	
TPH 8015M	mg/	'kg	Analyze	d By: MS					
Analyte	Result	Reporting Limit	Analyzed	Method Blank	BS	% Recovery	True Value QC	RPD	Qualifier
GRO C6-C10*	<10.0	10.0	11/08/2024	ND	195	97.3	200	0.668	
DRO >C10-C28*	<10.0	10.0	11/08/2024	ND	187	93.5	200	1.63	
EXT DRO >C28-C36	<10.0	10.0	11/08/2024	ND					
Surrogate: 1-Chlorooctane	91.1	% 48.2-13	4						
Surrogate: 1-Chlorooctadecane	76.7	% 49.1-14	8						

Cardinal Laboratories *=Accredited Analyte

PLEASE NOTE: Liability and Damages. Cardinal's liability and client's exclusive remedy for any claim arising, whether based in contract or tort, shall be limited to the amount paid by client for analyses. All claims, including those for negligence and any other cause whatsoever shall be deemed waived unless made in writing and received by Cardinal within thirty (30) days after completion of the applicable service. In no event shall Cardinal be liable for incidental or consequential damages, including, without limitation, business interruptions, loss of use, or loss of profits incurred by client, its subsidiaries, affiliates or successors arising out of or related to the performance of the services hereunder by Cardinal, regardless of whether such claim is based upon any of the above stated reasons or otherwise. Results relate only to the samples identified above. This report shall not be reproduced except in full with written approval of Cardinal Laboratories.

Celey D. Keene



Notes and Definitions

ND Analyte NOT DETECTED at or above the reporting limit

RPD Relative Percent Difference

** Samples not received at proper temperature of 6°C or below.

*** Insufficient time to reach temperature.

- Chloride by SM4500Cl-B does not require samples be received at or below 6°C

Samples reported on an as received basis (wet) unless otherwise noted on report

Cardinal Laboratories *=Accredited Analyte

PLEASE NOTE: Liability and Damages. Cardinal's liability and client's exclusive remedy for any claim arising, whether based in contract or tort, shall be limited to the amount paid by client for analyses. All claims, including those for negligence and any other cause whistoever shall be deemed waived unless made in writing and received by Cardinal within thirty (30) days after completion of the applicable service. In no event shall Cardinal be liable for incidental or consequential damages, including, without limitation, business interruptions, loss of use, or loss of profits incurred by client, its subsidiaries, affiliates or successors arising out of or related to the performance of the services hereunder by Cardinal, regardless of whether such claim is based upon any of the above stated reasons or otherwise. Results related only to the samples identified above. This report shall not be reproduced except in full with written approval of Cardinal Laboratories.

Celey D. Keine

ARDINAL LABORATORIES

101 East Marland, Hobbs, NM 88240 2111 Beechwood, Abilene, TX 79603 (505) 393-2326 FAX (505) 393-2476 (325) 673-7001 FAX (325)673-7020

CHAIN-OF-CUSTODY AND ANALYSIS REQUEST

Company Name: Tas	man Geosciences											BI	LL TO					Α	NAL'	YSIS	REQ	UES	T	1		
									P.O.	#:																
Project Manager: Ky								\neg	Con	npan	y: T	asm	an Geo		1				S				/			
Address: 2620 W.	Marland Blvd. State: NM	Zin. O	924	0				_	_			rmar			1				L C							
City: Hobbs		Zip: o	024					-					Marland		1				Ę.			_	_	- 11		
Phone #: 575-318-5		D CD I	f: 1 -		ı n			-	City				14		1	Σ		2	X			표	R R			
Project #: 624	2 Project Owner	DCP	Midst	rean	L.P							in Q	8240		S	5 1		8	ns			RUSH	RUS			
Project Name:	E line legk												8-5017		18	7	×	5	.e	S		8				
Project Location:	•								_		: 5/	5-31	8-5017		Chlorides	801	BTEX	TX1005	Cations/Anions	TDS	HOLD	Hour	Hour			
Sampler Name: Chr	is Flores								Fax					PLING	로	TPH	B	I		-	I	유	1 운 1			
FOR LAB USE ONLY		0.		L	_	MAT	RIX	_	-	PRE	SER	V.	SAM	PLING	10	면		TPH	ete			48	24			
Lab I.D. <i>H24683</i> 9	Sample I.D.	(G)RAB OR (C)OMP	# CONTAINERS	GROUNDWATER	WASTEWATER	SOIL	OIL	SLUDGE	OTHER:	ACID/BASE:	ICE / COOL	OTHER:	DATE	TIME					Complete							
4046001	Dealer 1/-/ = 4/	7	7	T		γ					X		0/2/21	10:35	1.				_	_	X	\vdash		H	$\overline{}$	
2	V-1 = 6'	7	1	T	\top	İΫ					X		יבוליי	11:06	TX	X	A		_	_		\perp	X	H	\vdash	_
3	V-13H - 0.5"	7	1		\top	Y					X		1/7/24	12:01	1		1			_	X	_	_	H	$\overline{}$	-
- 2	V-13 A - 2'	1	1	+	\top	X					X		1/2/24	13:37						_	X	_	1		\vdash	-
4	V-13 # 0	12	1	1	+	Ýγ	1	\top	\vdash		Y		11/2/24	13:47	X	X	X				L.	_	X		\vdash	-
Ş	V-1314-4'	-17		1	+	X		+	\vdash	\vdash	Ý		11/2/24	14:00	T^						$\perp X$		1			
4	V-13A - 6'	-17	• 1	+	+	Y	\vdash	+	+		1			14:18	7 K	X	1						X			
7	V-13A-81	-16	1	+	+	1	+	+	+	\vdash	1		////		1	1	1						1			
	_	+	+	+	+	+	+	+	+	1					+								\ /			
		+	+	+	+	+	+	+	+	\vdash	\vdash	-	-		+	_	\top						10			
	mages. Cardinal's liability and client's exclusive remedy for any claim aris	- 1	1	1													l agu athar	cause what	snever sha	Il be deem	ed waived u	nless made	e in writing a	nd received	by Cardinal	l within

1		Date: Receive	SROOK!	mey	Phone Result: Yes No Add Prione #: Fax Result: Yes No Add'l Fax #: REMARKS: email results: LFlores@tasman-geo.com, KNorman@tasman-geo.com; BDennis@tasman-geo.com; CFlores@tasman-geo.com; NMData@tasman-geo.com; attention in the prior of t
	Delivered By: (Circle One) Sampler - UPS - Bus - Other: 2-4-1	3-0.02	Sample Condition Cool Intact Ves Yes No No	CHECKED BY: (Initials)	Oprimero o tas man -geo.com Stephen.weathers op66.com

† Cardinal cannot accept verbal changes. Please fax written changes to 505-393-2476

10

8

Page 8 of 8



ARDINAL LABORATORIES

101 East Marland, Hobbs, NM 88240 2111 Beechwood, Abilene, TX 79603 (505) 393-2326 FAX (505) 393-2476 (325) 673-7001 FAX (325)673-7020

CHAIN-OF-CUSTODY AND ANALYSIS REQUEST

Company Name: Tas	sman Geosciences	1 5						П				BI	LL TO					Α	NAL'	YSIS	REC	UES	T			
								\dashv	P.O.	#:																
Project Manager: Ky								- 1			v: T	asm	an Geo		1				ဟ					1		
Address: 2620 W.	Marland Blvd.		000					_	Attn						1				L SU							
city: Hobbs		MM Zip:	8824	10				- 1					Marland		1				١ċ							
Phone #: 575-318-5	017 Fax #:							_				U W.	Marianu		-	_		ıo	Ā			ĭ	压			
Project #: 609	Project O	wner: DCP	Mids	trear	ı L.P				City:				2010		S	Σ		Ö	SI.			RUSH	USH			
	E line leak												8240		Chlorides	TPH 8015	×	TX1005	Cations/Anion	S	HOLD	2	2			
Project Location:									Pho	ne #	: 575	5-318	8-5017		1 5	80	BTEX	ΙŽ	at	TDS	o	Hour	Hour			
Sampler Name: Chr	is Flores								Fax	#:		-			그	I	m			-	I	우	우			
FOR LAB USE ONLY	13 1 101 03			T	_	MAT	RIX		\Box	PRE	SER\	V/	SAN	PLING	0	۵		TPH	l e			48 1	4			
Lab I.D. H246839	Sample I.D.		(G)KAB OK (C)OMP	GROUNDWATER	WASTEWATER	SOIL	OIL	SLUDGE	OTHER:	ACID/BASE:	ICE / COOL	OTHER:	DATE	TIME					Complete			4	2			
7046031	1/-0 - (//		01	+	\top	X			П		X		4/8/24	9:31							X	R	1			_
8	11.00		7	,	+	X	1		П		X		1/8/24	9:51	1^{γ}	X	X					1	*WX			_
9	V-2 . 6	- 1	+	+	+	^	\vdash	\vdash	\Box	П	-		7.0		1.,		Ι΄.						111			_
		-+	+	+	+	+	\vdash		\vdash	Н														/		
		-+	+	+	+	+	+	\vdash	\vdash	\vdash	Н												٦			
			+	+	+	+	+	\vdash	\vdash	\vdash			_	17.7												
			+	+	+	+	-	+	-	\vdash		-	_		+	1	\vdash	_	+	\top						
			4	4	\perp	+	-	-	-	_		-	_		+	+	+	+	+	+	+	+				
				\perp	\perp	\perp	_	┺			_	_			+	+-	-	+	+-	+	+	+-	_			
										L		_			+	-	\vdash	+	+-	+	+	+	+-			
			$\overline{}$	\neg	\neg									1		1	1	1	1	1		1	1		by Cardina	4

/	Relinquished By:	Time: 1340	sived By:	lly	Phone Result:
	Delivered By: (Circle One) Sampler - UPS - Bus - Others	= #140	Sample Condition Cool Intact Yes Yes No No	CHECKED BY: (Initials)	Opermero o tasman-geo.com Stephen. Weathers o p66.com

[†] Cardinal cannot accept verbal changes. Please fax written changes to 505-393-2476

Sante Fe Main Office Phone: (505) 476-3441 General Information

Phone: (505) 629-6116
Online Phone Directory
https://www.emnrd.nm.gov/ocd/contact-us

State of New Mexico Energy, Minerals and Natural Resources Oil Conservation Division 1220 S. St Francis Dr. Santa Fe, NM 87505

QUESTIONS

Action 426562

QUESTIONS

Operator:	OGRID:
DCP OPERATING COMPANY, LP	36785
2331 Citywest Blvd	Action Number:
Houston, TX 77042	426562
	Action Type:
	[C-141] Site Char./Remediation Plan C-141 (C-141-v-Plan)

QUESTIONS

Prerequisites	
Incident ID (n#)	nAPP2323641677
Incident Name	NAPP2323641677 E LINE LEAK @ 0
Incident Type	Blow Out
Incident Status	Remediation Plan Received

Location of Release Source	
Please answer all the questions in this group.	
Site Name	E LINE LEAK
Date Release Discovered	08/23/2023
Surface Owner	State

Incident Details	
Please answer all the questions in this group.	
Incident Type	Blow Out
Did this release result in a fire or is the result of a fire	No
Did this release result in any injuries	No
Has this release reached or does it have a reasonable probability of reaching a watercourse	No
Has this release endangered or does it have a reasonable probability of endangering public health	No
Has this release substantially damaged or will it substantially damage property or the environment	No
Is this release of a volume that is or may with reasonable probability be detrimental to fresh water	No

Nature and Volume of Release	
Material(s) released, please answer all that apply below. Any calculations or specific justifications for the volumes provided should be attached to the follow-up C-141 submission.	
Crude Oil Released (bbls) Details	Not answered.
Produced Water Released (bbls) Details	Cause: Blow Out Pipeline (Any) Produced Water Released: 17 BBL Recovered: 0 BBL Lost: 17 BBL.
Is the concentration of chloride in the produced water >10,000 mg/l	No
Condensate Released (bbls) Details	Not answered.
Natural Gas Vented (Mcf) Details	Not answered.
Natural Gas Flared (Mcf) Details	Not answered.
Other Released Details	Not answered.
Are there additional details for the questions above (i.e. any answer containing Other, Specify, Unknown, and/or Fire, or any negative lost amounts)	Not answered.

General Information Phone: (505) 629-6116

Online Phone Directory https://www.emnrd.nm.gov/ocd/contact-us

State of New Mexico Energy, Minerals and Natural Resources Oil Conservation Division 1220 S. St Francis Dr. Santa Fe, NM 87505

QUESTIONS, Page 2

Action 426562

QUESTIONS (co	ontinued
---------------	----------

Operator: DCP OPERATING COMPANY, LP	OGRID: 36785
2331 Citywest Blvd	Action Number:
Houston, TX 77042	426562
	Action Type: [C-141] Site Char./Remediation Plan C-141 (C-141-v-Plan)
QUESTIONS	
Nature and Volume of Release (continued)	
Is this a gas only submission (i.e. only significant Mcf values reported)	No, according to supplied volumes this does not appear to be a "gas only" report.
Was this a major release as defined by Subsection A of 19.15.29.7 NMAC	No
Reasons why this would be considered a submission for a notification of a major release	Unavailable.
With the implementation of the 19.15.27 NMAC (05/25/2021), venting and/or flaring of natural gas (i.e.	e. gas only) are to be submitted on the C-129 form.
Initial Response	
The responsible party must undertake the following actions immediately unless they could create a s	afety hazard that would result in injury. T
The source of the release has been stopped	True
The impacted area has been secured to protect human health and the environment	True
Released materials have been contained via the use of berms or dikes, absorbent pads, or other containment devices	True
All free liquids and recoverable materials have been removed and managed appropriately	True
If all the actions described above have not been undertaken, explain why	Not answered.
	ation immediately after discovery of a release. If remediation has begun, please prepare and attach a narrative o ted or if the release occurred within a lined containment area (see Subparagraph (a) of Paragraph (5) of valuation in the follow-up C-141 submission.
to report and/or file certain release notifications and perform corrective actions for releate OCD does not relieve the operator of liability should their operations have failed to a	knowledge and understand that pursuant to OCD rules and regulations all operators are required ases which may endanger public health or the environment. The acceptance of a C-141 report by adequately investigate and remediate contamination that pose a threat to groundwater, surface t does not relieve the operator of responsibility for compliance with any other federal, state, or
I hereby agree and sign off to the above statement	Name: Stephen Weathers Title: Principal Environmental Specialist DCP Email: SWWeathers@dcpmidstream.com

General Information Phone: (505) 629-6116

Online Phone Directory https://www.emnrd.nm.gov/ocd/contact-us

State of New Mexico Energy, Minerals and Natural Resources Oil Conservation Division 1220 S. St Francis Dr. Santa Fe, NM 87505

QUESTIONS, Page 3

Action 426562

QUESTIONS (continued)

Operator:	OGRID:
DCP OPERATING COMPANY, LP	36785
2331 Citywest Blvd	Action Number:
Houston, TX 77042	426562
	Action Type:
	[C-141] Site Char./Remediation Plan C-141 (C-141-v-Plan)

QUESTIONS Site Characte

Site Characterization		
Please answer all the questions in this group (only required when seeking remediation plan approval and beyond). This information must be provided to the appropriate district office no later than 90 days after the release discovery date.		
What is the shallowest depth to groundwater beneath the area affected by the release in feet below ground surface (ft bgs)	Between 100 and 500 (ft.)	
What method was used to determine the depth to ground water	U.S. Geological Survey	
Did this release impact groundwater or surface water	No	
What is the minimum distance, between the closest lateral extents of the release and the following surface areas:		
A continuously flowing watercourse or any other significant watercourse	Between 1 and 5 (mi.)	
Any lakebed, sinkhole, or playa lake (measured from the ordinary high-water mark)	Between 1000 (ft.) and ½ (mi.)	
An occupied permanent residence, school, hospital, institution, or church	Greater than 5 (mi.)	
A spring or a private domestic fresh water well used by less than five households for domestic or stock watering purposes	Greater than 5 (mi.)	
Any other fresh water well or spring	Between 1000 (ft.) and ½ (mi.)	
Incorporated municipal boundaries or a defined municipal fresh water well field	Greater than 5 (mi.)	
A wetland	Between 1000 (ft.) and ½ (mi.)	
A subsurface mine	Greater than 5 (mi.)	
An (non-karst) unstable area	Greater than 5 (mi.)	
Categorize the risk of this well / site being in a karst geology	None	
A 100-year floodplain	Greater than 5 (mi.)	
Did the release impact areas not on an exploration, development, production, or storage site	Yes	

Remediation Plan		
Please answer all the questions that apply or are indicated. This information must be provided to the appropriate district office no later than 90 days after the release discovery date.		
Requesting a remediation plan approval with this submission	Yes	
Attach a comprehensive report demonstrating the lateral and vertical extents of soil contamination as	sociated with the release have been determined, pursuant to 19.15.29.11 NMAC and 19.15.29.13 NMAC.	
Have the lateral and vertical extents of contamination been fully delineated	Yes	
Was this release entirely contained within a lined containment area	No	
Soil Contamination Sampling: (Provide the highest observable value for each, in milligrams per kilograms.)		
Chloride (EPA 300.0 or SM4500 Cl B)	6240	
TPH (GRO+DRO+MRO) (EPA SW-846 Method 8015M)	22640	
GRO+DRO (EPA SW-846 Method 8015M)	17800	
BTEX (EPA SW-846 Method 8021B or 8260B)	0.3	
Benzene (EPA SW-846 Method 8021B or 8260B)	0	
Per Subsection B of 19.15.29.11 NMAC unless the site characterization report includes completed efforts at remediation, the report must include a proposed remediation plan in accordance with 19.15.29.12 NMAC, which includes the anticipated timelines for beginning and completing the remediation.		
On what estimated date will the remediation commence	02/17/2025	
On what date will (or did) the final sampling or liner inspection occur	02/10/2025	
On what date will (or was) the remediation complete(d)	02/21/2025	
What is the estimated surface area (in square feet) that will be reclaimed	25000	
What is the estimated volume (in cubic yards) that will be reclaimed	1800	
What is the estimated surface area (in square feet) that will be remediated	13000	
What is the estimated volume (in cubic yards) that will be remediated	1800	
These estimated dates and measurements are recognized to be the best guess or calculation at the time of submission and may (be) change(d) over time as more remediation efforts are completed.		

The OCD recognizes that proposed remediation measures may have to be minimally adjusted in accordance with the physical realities encountered during remediation. If the responsible party has any need to

significantly deviate from the remediation plan proposed, then it should consult with the division to determine if another remediation plan submission is required.

General Information Phone: (505) 629-6116

Online Phone Directory https://www.emnrd.nm.gov/ocd/contact-us

State of New Mexico Energy, Minerals and Natural Resources Oil Conservation Division 1220 S. St Francis Dr. Santa Fe, NM 87505

QUESTIONS, Page 4

Action 426562

QUESTIONS (continued)

Operator:	OGRID:
DCP OPERATING COMPANY, LP	36785
2331 Citywest Blvd	Action Number:
Houston, TX 77042	426562
	Action Type:
	[C-141] Site Char./Remediation Plan C-141 (C-141-v-Plan)

QUESTIONS

Remediation Plan (continued)	
Please answer all the questions that apply or are indicated. This information must be provided to the appropriate district office no later than 90 days after the release discovery date.	
This remediation will (or is expected to) utilize the following processes to remediate / reduce contaminants:	
(Select all answers below that apply.)	
Yes	
LEA LAND LANDFILL [fEEM0112342028]	
Not answered.	

Per Subsection B of 19.15.29.11 NMAC unless the site characterization report includes completed efforts at remediation, the report must include a proposed remediation plan in accordance with 19.15.29.12 NMAC, which includes the anticipated timelines for beginning and completing the remediation.

I hereby certify that the information given above is true and complete to the best of my knowledge and understand that pursuant to OCD rules and regulations all operators are required to report and/or file certain release notifications and perform corrective actions for releases which may endanger public health or the environment. The acceptance of a C-141 report by the OCD does not relieve the operator of liability should their operations have failed to adequately investigate and remediate contamination that pose a threat to groundwater, surface water, human health or the environment. In addition, OCD acceptance of a C-141 report does not relieve the operator of responsibility for compliance with any other federal, state, or local laws and/or regulations.

Name: Stephen Weathers
Title: Principal Environmental Specialist DCP
Email: SWWeathers@dcpmidstream.com
Date: 02/03/2025

The OCD recognizes that proposed remediation measures may have to be minimally adjusted in accordance with the physical realities encountered during remediation. If the responsible party has any need to significantly deviate from the remediation plan proposed, then it should consult with the division to determine if another remediation plan submission is required.

General Information Phone: (505) 629-6116

Online Phone Directory https://www.emnrd.nm.gov/ocd/contact-us State of New Mexico
Energy, Minerals and Natural Resources
Oil Conservation Division
1220 S. St Francis Dr.
Santa Fe, NM 87505

QUESTIONS, Page 5

Action 426562

QUESTIONS (continued)

Operator:	OGRID:
DCP OPERATING COMPANY, LP	36785
2331 Citywest Blvd	Action Number:
Houston, TX 77042	426562
	Action Type:
	[C-141] Site Char./Remediation Plan C-141 (C-141-v-Plan)

QUESTIONS

Deferral Requests Only	
Only answer the questions in this group if seeking a deferral upon approval this submission. Each of the following items must be confirmed as part of any request for deferral of remediation.	
Requesting a deferral of the remediation closure due date with the approval of this submission	No

General Information Phone: (505) 629-6116

Online Phone Directory https://www.emnrd.nm.gov/ocd/contact-us

State of New Mexico Energy, Minerals and Natural Resources Oil Conservation Division 1220 S. St Francis Dr. Santa Fe, NM 87505

QUESTIONS, Page 6

Action 426562

QUESTIONS (continued)

Operator: DCP OPERATING COMPANY, LP	OGRID: 36785	
2331 Citywest Blvd	Action Number:	
Houston, TX 77042	426562 Action Type:	
	[C-141] Site Char./Remediation Plan C-141 (C-141-v-Plan)	
QUESTIONS		
Sampling Event Information		
Last sampling notification (C-141N) recorded	{Unavailable.}	
Remediation Closure Request		
Only answer the questions in this group if seeking remediation closure for this release because all remediation steps have been completed.		
Requesting a remediation closure approval with this submission No		

General Information Phone: (505) 629-6116

Online Phone Directory https://www.emnrd.nm.gov/ocd/contact-us

State of New Mexico Energy, Minerals and Natural Resources Oil Conservation Division 1220 S. St Francis Dr. Santa Fe, NM 87505

CONDITIONS

Action 426562

CONDITIONS

Operator:	OGRID:
DCP OPERATING COMPANY, LP	36785
2331 Citywest Blvd	Action Number:
Houston, TX 77042	426562
	Action Type:
	[C-141] Site Char./Remediation Plan C-141 (C-141-v-Plan)

CONDITIONS

Created By	Condition	Condition Date
nvelez	Remediation plan is approved as written except with the following conditions; 1. Alternative sampling plan request not to exceed 400 square feet (ft.2) for each five (5) point composite (5pc) from the excavation floor per 19.15.29.12D (1b) NMAC is approved. Sidewall confirmation sample(s) will abide at 200 ft.2 for each 5pc per 19.15.29.12D (1c) NMAC. All other provisions addressed in 19.15.29.12D NMAC remain in effect. 2. Prior to backfilling the open excavation per 19.15.29.12D (2) NMAC, DCP must collect a minimum of one (1) 5pc from the media being used as backfill to verify that it meets non-waste containing, uncontaminated, earthen material with chloride concentrations less than 600 mg/kg as analyzed by EPA Method 300.0, or other test methods approved by the division. This is especially important for the material being used within the top four (4) feet from the ground surface. 3. DCP has 90-days (May 19, 2025) to submit to OCD its appropriate or final remediation closure report.	2/18/2025