73			c	-
Page		01	r -	7
- "S-	-	~		۰.

Received by OCD: 7/21/2	021 1:53:11 PM		Page 1 of	
Form 3160-5 (August 2007) UNITED STATES DEPARTMENT OF THE INTERIOR BUREAU OF LAND MANAGEMENT SUNDRY NOTICES AND REPORTS ON WELLS Do not use this form for proposals to drill or to re-enter an abandoned well. Use Form 3160-3 (APD) for such proposals.		FORM APPROVED OMB No. 1004-0137 Expires: July 31, 2010 5. Lease Serial No.		
		NMNM103141 6. If Indian, Allottee or Tribe Name		
	SUBMIT IN TRIPLICATE - Othe		7. If Unit of CA/Agreement, Name and/or No.	
1. Type of Well		ar manualana an paga 2.		
✓ Oil Well	Gas Well Other		8. Well Name and No. GOODNIGHT 35 FEDERAL 2H	
2. Name of Operator DEVON ENERGY PRODUC	TION COMPANY, LP		9. API Well No. 30-015-36373-00-S1	
3a. Address 3b. Phone No. (include area code) 333 West Sheridan Avenue, Oklahoma City, OK 73102-5015 405-552-5014		10. Field and Pool or Exploratory Area CEDAR CANYON		
4. Location of Well (Footage, Sec 35 T23S R29E; 180FSL 490FWL 32.2545013,-103.9623032	Sec., T.,R.,M., or Survey Descriptio	on)	11. Country or Parish, State EDDY, NM	
12	. CHECK THE APPROPRIATE E	BOX(ES) TO INDICATE NATURE OF N	OTICE, REPORT OR OTHER DATA	
TYPE OF SUBMISSIO	N	TYPE OF ACTION		
Notice of Intent Subsequent Report Final Abandonment Notice	Acidize	Fracture Treat New Construction Plug and Abandon	Production (Start/Resume) Water Shut-Off Reclamation Well Integrity Recomplete Other Temporarily Abandon	
the proposal is to deepen of Attach the Bond under wh following completion of th testing has been completed determined that the site is	lirectionally or recomplete horizont ich the work will be performed or p te involved operations. If the opera l. Final Abandonment Notices mus ready for final inspection.) Oduction Co., L.P. (De	ally, give subsurface locations and measur provide the Bond No. on file with BLM/BI tion results in a multiple completion or rec t be filed only after all requirements, inclu	g date of any proposed work and approximate duration thereof. If ed and true vertical depths of all pertinent markers and zones. A. Required subsequent reports must be filed within 30 days completion in a new interval, a Form 3160-4 must be filed once ding reclamation, have been completed and the operator has the following completed TA:	
Completed work:				
-RIH with gauge r -RIH with tubing a -Pump 25 sacks o	ing on wireline; run & and tag CIBP at 74001 cement on top of CIBF 55 bbl packer fluid. L	set CIBP at 7400ft KB. ft KB. Circulate hole clean	night. Tag cement plug at 7,130ft KB.	
14. I hereby certify that the foreg Name (Printed/Typed)	oing is true and correct.	Title		

Signature	Jenny Hannie
	U. TH

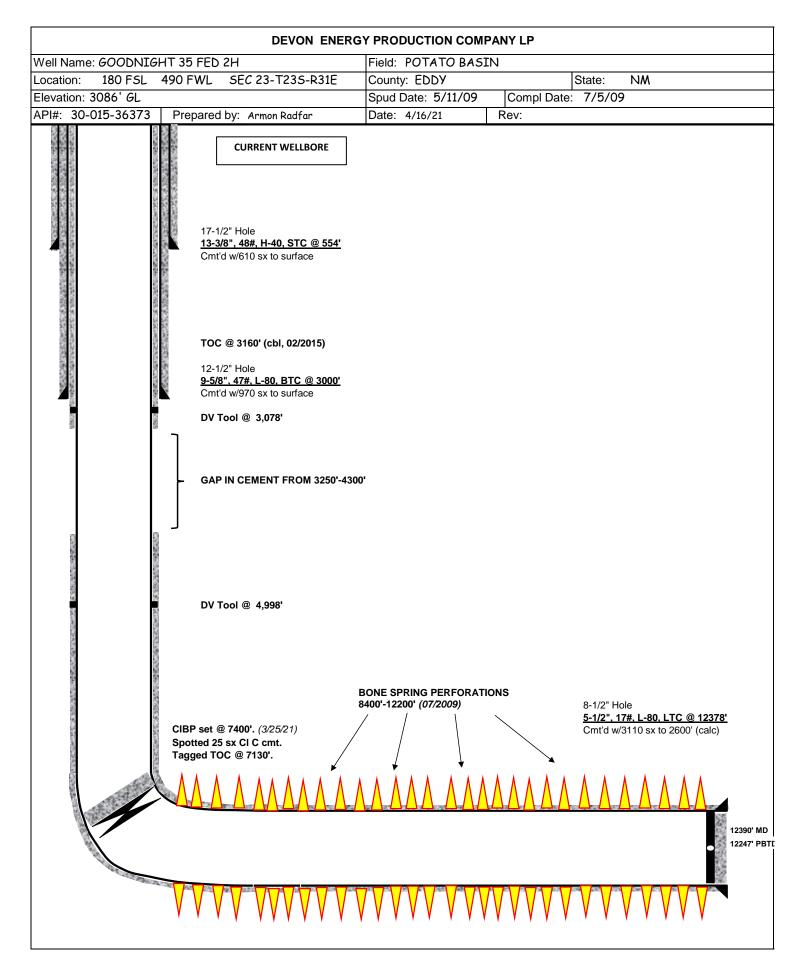
Date 4-19-2021

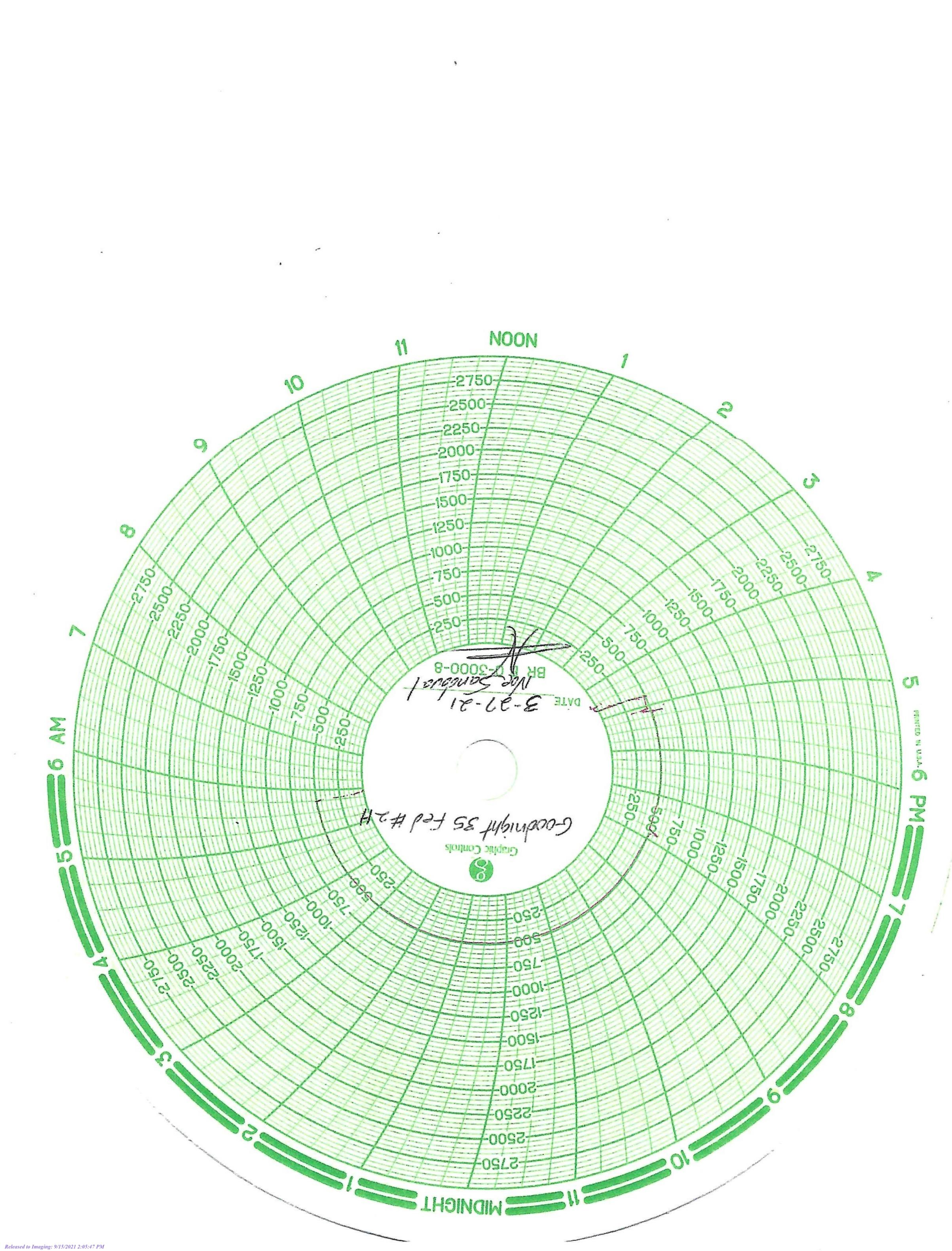
THIS SPACE FOR FEDERAL OR STATE OFFICE USE

Approved by		
	Title	Date
Conditions of approval, if any, are attached. Approval of this notice does not warrant or certify		
that the applicant holds legal or equitable title to those rights in the subject lease which would	Office	
entitle the applicant to conduct operations thereon.		

Title 18 U.S.C. Section 1001 and Title 43 U.S.C. Section 1212, make it a crime for any person knowingly and willfully to make to any department or agency of the United States any false, fictitious or fraudulent statements or representations as to any matter within its jurisdiction.

(Instructions on page 2)





Received by OCD: 7/21/2021 1:53:11 PM

Received by UCD: 3/21/2021 1:53:11 PM U.S. Department of the Interior BUREAU OF LAND MANAGEMENT		Sundry Print Report 07/21/2021
Well Name: GOODNIGHT 35 FEDERAL	Well Location: T23S / R29E / SEC 35 / SWSW / 32.254501 / -103.962297	County or Parish/State: EDDY / NM
Well Number: 2H	Type of Well: OIL WELL	Allottee or Tribe Name:
Lease Number: NMNM103141	Unit or CA Name: GOODNIGHT 35 FED 2H	Unit or CA Number: NMNM124616
US Well Number: 3001536373	Well Status: Producing Oil Well	Operator: DEVON ENERGY PRODUCTION COMPANY LP

Subsequent Report

•

Type of Submission: Subsequent Report

Date Sundry Submitted: 06/23/2021

Date Operation Actually Began: 03/27/2021

Type of Action: Temporary Abandonment

Time Sundry Submitted: 03:33

Actual Procedure: Devon Energy Production Co., L.P. (Devon) respectfully reports the following completed TA: Well was T&A'd 3/27/2021 Completed work: - POOH with sucker rods and pump, lay down. POOH with production tubing and bottom hole assembly. - RIH with gauge ring on wireline; run & set CIBP at 7400ft KB. - RIH with tubing and tag CIBP at 7400ft KB. Circulate hole clean with 2% KCI & biocide. - Pump 25 sacks cement on top of CIBP. Let cement set up overnight. Tag cement plug at 7,130ft KB. Circulate hole w/155 bbl packer fluid. Lay down tubing. Pressure test wellbore held good.

SR Attachments

Actual Procedure

Goodnight_35_Fed_2H_SR_TA_4_19_2021signed_20210623153303.pdf

BLM Point of Contact

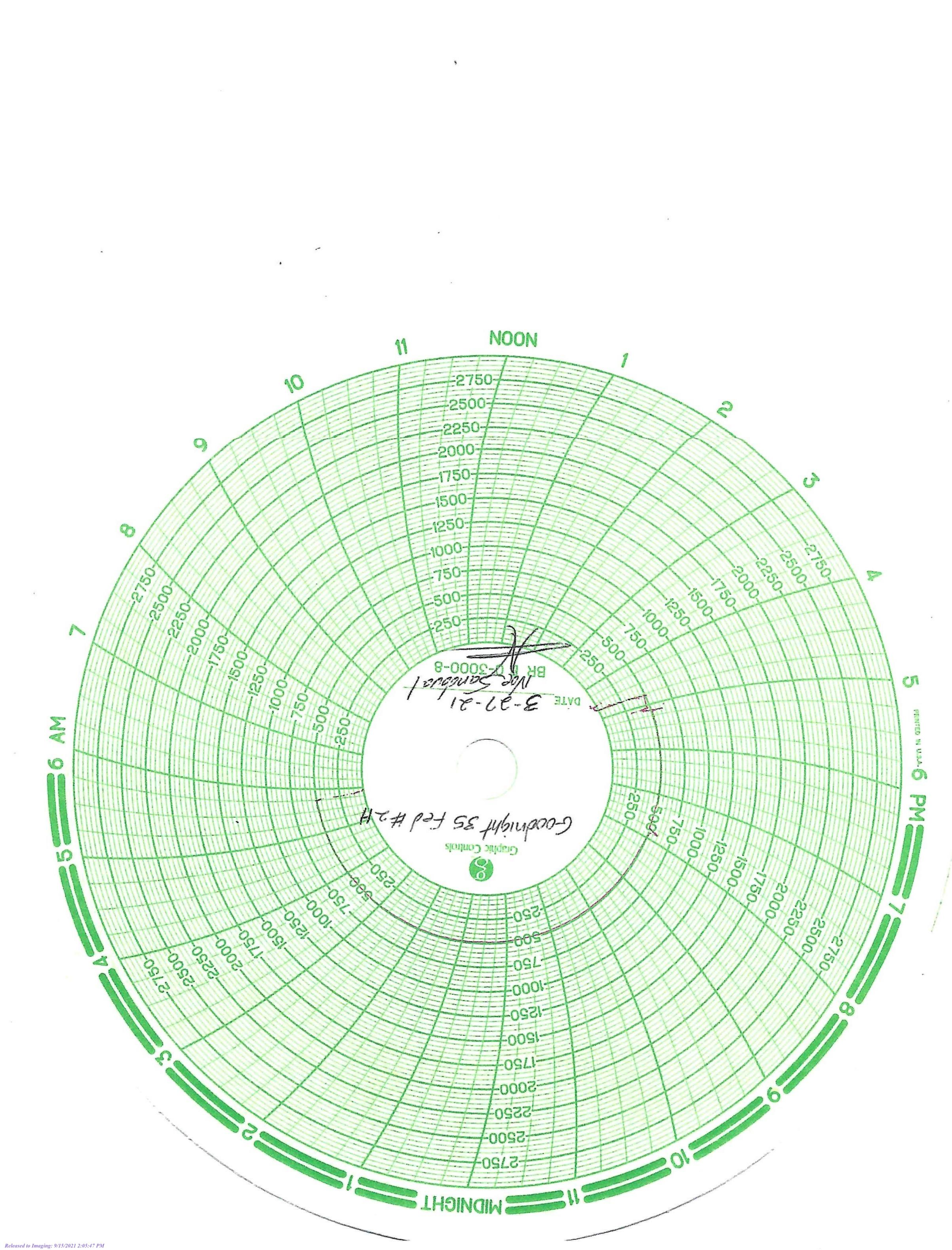
BLM POC Name: CHRISTOPHER WALLS

BLM POC Phone: 5752342234

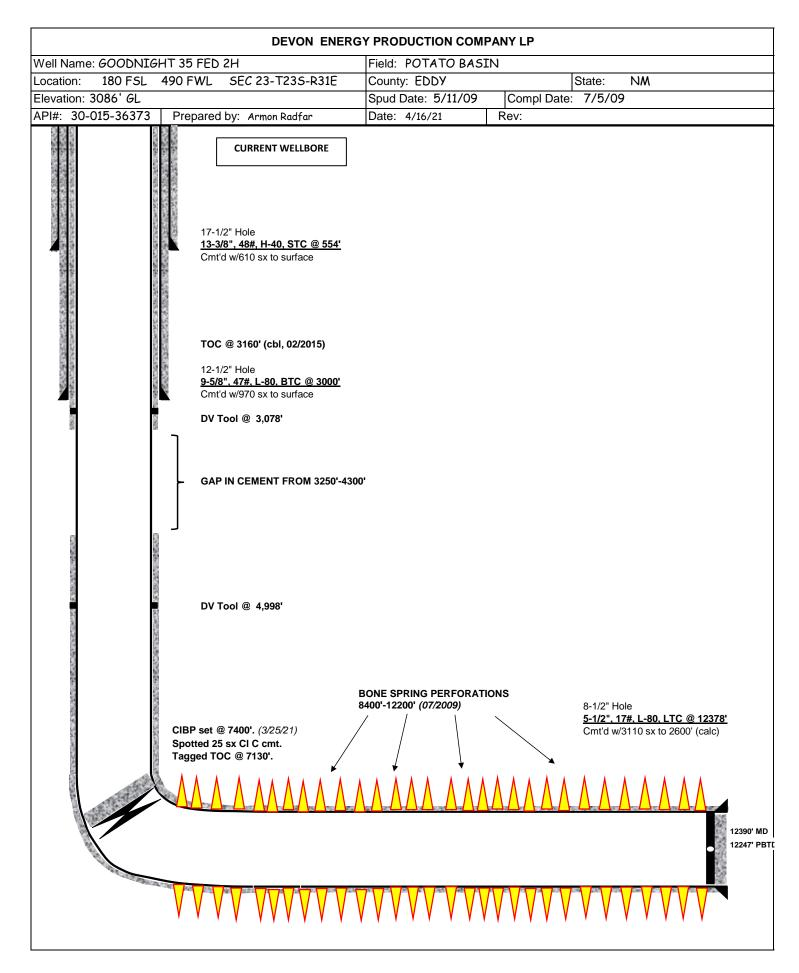
Disposition: Accepted

Signature: Chris Walls

BLM POC Title: Petroleum Engineer BLM POC Email Address: cwalls@blm.gov Disposition Date: 06/23/2021



Received by OCD: 7/21/2021 1:53:11 PM



District I 1625 N. French Dr., Hobbs, NM 88240 Phone:(575) 393-6161 Fax:(575) 393-0720 District II

811 S. First St., Artesia, NM 88210 Phone:(575) 748-1283 Fax:(575) 748-9720

District III

1000 Rio Brazos Rd., Aztec, NM 87410 Phone:(505) 334-6178 Fax:(505) 334-6170

District IV

1220 S. St Francis Dr., Santa Fe, NM 87505 Phone: (505) 476-3470 Fax: (505) 476-3462

State of New Mexico Energy, Minerals and Natural Resources Oil Conservation Division 1220 S. St Francis Dr. Santa Fe, NM 87505

COND	TIONS
COND	

Operator:	OGRID:
DEVON ENERGY PRODUCTION COMPANY, LP	6137
333 West Sheridan Ave.	Action Number:
Oklahoma City, OK 73102	37311
	Action Type:
	[C-103] Sub. Temporary Abandonment (C-103U)

CONDITIONS

Created By	Condition	Condition Date
ksimmons	None	9/15/2021

CONDITIONS

Page 7 of 7

Action 37311