

# RECLAMATION CLOSURE REPORT RJ UNIT #106 API NO. 30-015-03153 SECTION 27, TOWNSHIP 17S, RANGE 29E EDDY COUNTY, NEW MEXICO

REPORT PREPARED BY ESS August 4, 2021



#7 Compress Rd Artesia, NM 88210 August 4, 2021

Bureau of Land Management 620 E. Green Street Carlsbad, NM 88220

Spur Energy Partners 2407 Pecos Avenue Artesia, NM 88210

RE: RJ Unit #106 API No. 30-015-03153 Reclamation and Seeding Closure Report

To Whom it May Concern:

Spur Energy Partners has retained Energy Staffing Services (ESS) to perform final reclamation for the above said location per NMOCD and BLM Reclamation Objectives and Procedures.

#### **Plugging and Reclamation Procedures**

On December 17, 2020 COG Operating submitted form 3160-5 (Sundry Notices and Reports on Wells). The report indicated that the final tag was set at 60' to surface with 35 sacks of cement and the wellhead was cut off and the dry-hole marker was welded in place.

On July 18 of 2021, ESS conducted a full regulatory background and field inspection on behalf of Spur Energy, operator of record. No open spills or releases were found and no evidence of hydrocarbon or chloride impacted soils were observed. Once the pipe and rods were moved off of the location, reclamation began.

ESS reclaimed the site utilizing the rip and flip procedure. The site had plenty of topsoil under the production bad to obtain 4' of vadose zone coverage for proper vegetation of the site. The pad measured approximately 6206 sq. ft. on the north side of the road and 3058 sq. ft. on the south side of the road, to cover the production pad surface. The lease road splits both sections of the pad and was left in place as it is used as access other production sites in the area. After the reclamation was completed, a 3' berm was placed around both sides of the road to prevent future access to the reclaimed site. Due to the current forecast in the upcoming days, seeding of the site commenced. BLM #3 seed was broadcasted over the entire reclaimed pad.

#### Conclusion

On behalf of Spur Energy Partners, ESS would like to request final reclamation closure of this site for the RJ Unit #106. If you have any questions or concerns, please contact the undersigned.

# Natalie Gladden

**Director of Environmental and Regulatory Services Energy Staffing Services, LLC.** 

#7 Compress Rd Artesia, NM 88210 Cell: 575-390-6397 Email: <u>natalie@energystaffingllc.com</u>

Attachments:

Form 3160 Site Map Site Photos

Received by MCD.S2/1/2021 8:13:00 AM U.S. Department of the Interior BUREAU OF LAND MANAGEMENT		Sundry Print Report
Well Name: RJ UNIT	Well Location: T17S / R29E / SEC 27 / TR 2A / NENE /	County or Parish/State: EDDY / NM
Well Number: 106	Type of Well: OIL WELL	Allottee or Tribe Name:
Lease Number: NMLC028775B	Unit or CA Name: ROBINSON JACKSON UNIT	<b>Unit or CA Number:</b> NMNM71024X
US Well Number: 3001503153	Well Status: Abandoned	<b>Operator:</b> SPUR ENERGY PARTNERS LLC

# **Subsequent Report**

Type of Submission: Subsequent Report Date Sundry Submitted: 06/02/2021 Date Operation Actually Began: 05/12/2021 Type of Action: Plug and Abandonment Time Sundry Submitted: 12:52 15

Actual Procedure: See attached.

# **SR Attachments**

#### **Actual Procedure**

Pictures\_20210602125238.pdf

RJ\_Unit\_106\_Plugged\_WBD\_20210602125238.pdf

RJ\_106\_Plugging\_Report\_20210602125238.pdf

Received by OCD: 12/1/2021 8:13:00 AM Well Name: RJ UNIT	Well Location: T17S / R29E / SEC 27 / TR 2A / NENE /	County or Parish/State: EDDY / NM
Well Number: 106	Type of Well: OIL WELL	Allottee or Tribe Name:
Lease Number: NMLC028775B	Unit or CA Name: ROBINSON JACKSON UNIT	Unit or CA Number: NMNM71024X
<b>US Well Number:</b> 3001503153	Well Status: Abandoned	<b>Operator:</b> SPUR ENERGY PARTNERS LLC

### **Operator Certification**

I certify that the foregoing is true and correct. Title 18 U.S.C. Section 1001 and Title 43 U.S.C. Section 1212, make it a crime for any person knowingly and willfully to make to any department or agency of the United States any false, fictitious or fraudulent statements or representations as to any matter within its jurisdiction. Electronic submission of Sundry Notices through this system satisfies regulations requiring a submission of Form 3160-5 or a Sundry Notice.

Operator Electronic Signature: SARAH CHAPMAN Name: SPUR ENERGY PARTNERS LLC Title: Regulatory Directory Street Address: 9655 KATY FREEWAY, SUITE 500 City: Houston State: TX Phone: (832) 930-8613 Email address: SCHAPMAN@SPUREPLLC.COM

#### Field Representative

Representative Name: Street Address: City: State: Phone: Email address:

### **BLM Point of Contact**

BLM POC Name: JAMES A AMOS BLM POC Phone: 5752345927 Disposition: Accepted Signature: James A. Amos

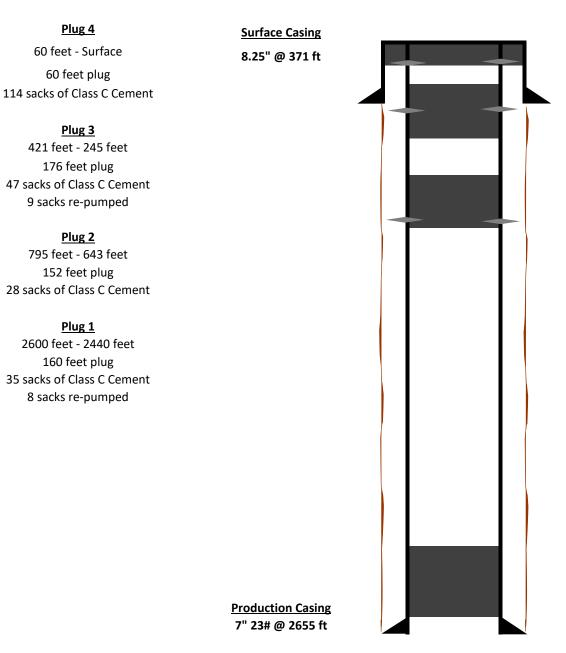
BLM POC Title: Acting Assistant Field Manager BLM POC Email Address: jamos@blm.gov Disposition Date: 06/03/2021

Zip:

Signed on: JUN 02, 2021 12:52 PM

# **Wellbore Diagram**

RJ Unit #106 API #: 30-015-03153 Eddy County, New Mexico



CONDITIONS

Action 12765

District I 1625 N. French Dr., Hobbs, NM 88240 Phone:(575) 393-6161 Fax:(575) 393-0720 District II

811 S. First St., Artesia, NM 88210 Phone:(575) 748-1283 Fax:(575) 748-9720

District III 1000 Rio Brazos Rd., Aztec, NM 87410

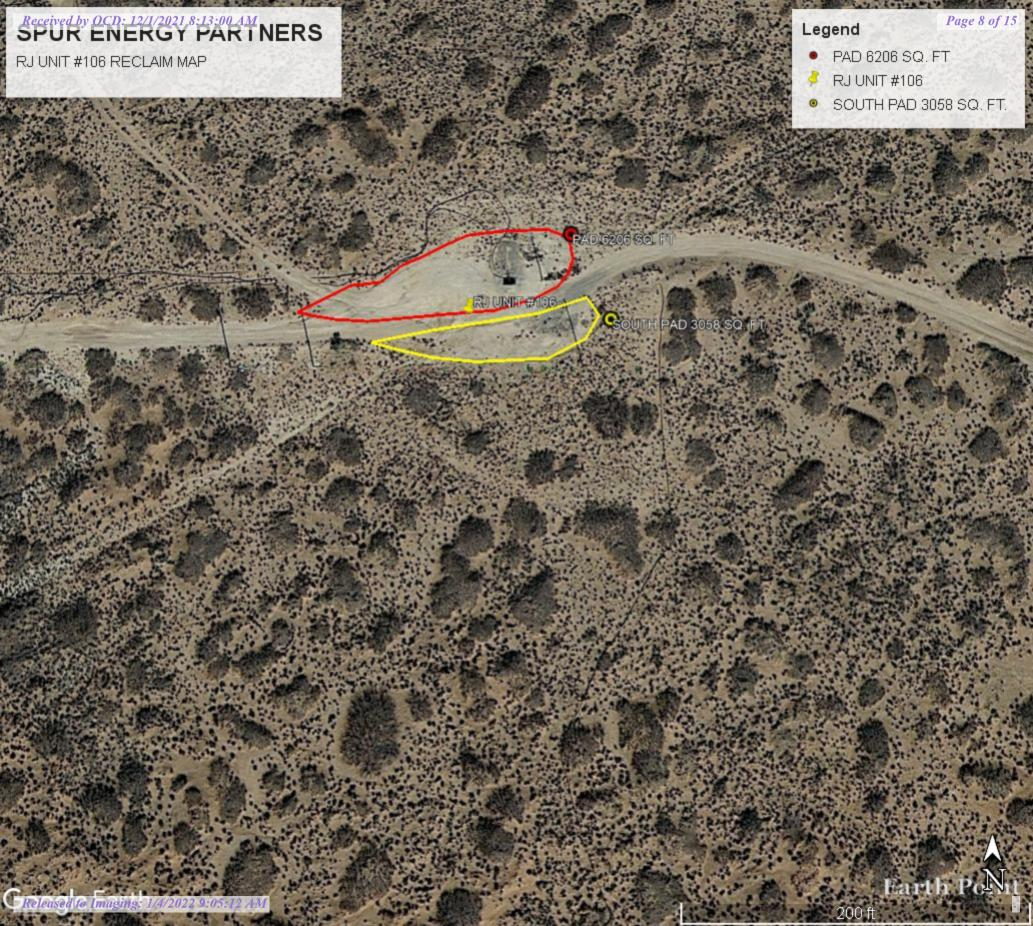
Phone:(505) 334-6178 Fax:(505) 334-6170 <u>District IV</u> 1220 S. St Francis Dr., Santa Fe, NM 87505

1220 S. St Francis Dr., Santa Fe, NM 87505 Phone:(505) 476-3470 Fax:(505) 476-3462

# State of New Mexico Energy, Minerals and Natural Resources Oil Conservation Division 1220 S. St Francis Dr. Santa Fe, NM 87505

#### CONDITIONS OF APPROVAL

Operator:		OGRID:	Action Number:	Action Type:
SPUR ENERGY PARTNERS LLC	9655 Katy Freeway	328947	12765	C-103F
Suite 500 Houston, TX77024				
OCD Reviewer		Condition		
acordero		None		






#### RJ UNIT #106 INITIAL SITE PHOTOS





### FINAL SITE PHOTOS







Page	14	01	15
1 uge	17	U	10

6 **X** 

10

100

Currtis & Currtis Seed 4500 N. Prince Clovis NM 88101 Phone: (675) 762-4759 www.curisseed.com			2	BLM #3 Seed MIX Lot #: 2071 Net Wt: 42.40 lb	#3 Seed MIX of #: 2071 st Wt: 42.40 lb	Test Date:
97,39% Ort 10.17% 1,89% 0,86%	Origin:	<b>Purity:</b> 87.38%	<b>Purity: Germ:</b> 87 <b>.38%</b> 85.93% <sup>5</sup>	0.00%	75.08%	2/21
Noxious Weeds: None						
Texas Permit: 2772						

District I 1625 N. French Dr., Hobbs, NM 88240 Phone:(575) 393-6161 Fax:(575) 393-0720 District II

811 S. First St., Artesia, NM 88210 Phone:(575) 748-1283 Fax:(575) 748-9720

District III

1000 Rio Brazos Rd., Aztec, NM 87410 Phone:(505) 334-6178 Fax:(505) 334-6170

District IV 1220 S. St Francis Dr., Santa Fe, NM 87505 Phone: (505) 476-3470 Fax: (505) 476-3462

**State of New Mexico Energy, Minerals and Natural Resources Oil Conservation Division** 1220 S. St Francis Dr. Santa Fe, NM 87505

CONDITIONS

Spur Energy Partners LLC 9655 Katy Freeway	OGRID: 328947 Action Number:
Houston, TX 77024	64402 Action Type: [C-103] Sub. General Sundry (C-103Z)

#### CONDITIONS

Created By		Condition Date
gcordero	None	1/4/2022

Page 15 of 15

.

Action 64402