Sundry Print Report

U.S. Department of the Interior BUREAU OF LAND MANAGEMENT

Well Name: PUBCO FEDERAL GAS Well Location: T30N / R11W / SEC 14 / County or Parish/State: SAN

COM SWSW / 36.807236 / -107.965714 JUAN / NM

Well Number: 1 Type of Well: CONVENTIONAL GAS Allottee or Tribe Name:

WELL

Lease Number: NMNM029148 Unit or CA Name: 1 PUBCO FEDERAL Unit or CA Number:

- S/2 DAKOTA NMNM73853

US Well Number: 3004509439 Well Status: Producing Gas Well Operator: HILCORP ENERGY

COMPANY

Notice of Intent

Sundry ID: 2652955

Type of Submission: Notice of Intent

Type of Action: Recompletion

Date Sundry Submitted: 01/18/2022 Time Sundry Submitted: 08:28

Date proposed operation will begin: 02/01/2022

Procedure Description: Hilcorp Energy Company requests permission to recomplete the subject well in the Mesaverde and downhole commingle with the existing Dakota. Please see the attached procedure, current and proposed wellbore diagram, plat and natural gas management plan. A closed loop system will be used. A pre-reclamation site visit was held on 1/14/2022 with Bob Switzer/BLM. The reclamation plan is attached.

Surface Disturbance

Is any additional surface disturbance proposed?: No

NOI Attachments

Procedure Description

Pubco_Federal_Gas_Com_1_Reclamation_Plan_20220118082759.pdf

Pubco_1_NOI_Procedure_20220118082245.pdf

Pubco_Federal_Gas_Com_1_NGMP_20220118082245.pdf

 $Pubco_Federal_Gas_Com_1_MV_C_102_20220118082245.pdf$

eived by OCD: 1/28/2022 1:22:59 PM Well Name: PUBCO FEDERAL GAS

COM

Well Location: T30N / R11W / SEC 14 / SWSW / 36.807236 / -107.965714

County or Parish/State: SAN

Operator: HILCORP ENERGY

Allottee or Tribe Name:

JUAN / NM

Well Number: 1

Type of Well: CONVENTIONAL GAS

Lease Number: NMNM029148

WELL

Unit or CA Name: 1 PUBCO FEDERAL

Unit or CA Number:

NMNM73853

Zip:

- S/2 DAKOTA

US Well Number: 3004509439

Well Status: Producing Gas Well

COMPANY

Conditions of Approval

Specialist Review

2652955_RCMPLTN_PUBCO_FED_GAS_COM_1_3004509439_KR_01272022_20220127153122.pdf

Operator Certification

I certify that the foregoing is true and correct. Title 18 U.S.C. Section 1001 and Title 43 U.S.C. Section 1212, make it a crime for any person knowingly and willfully to make to any department or agency of the United States any false, fictitious or fraudulent statements or representations as to any matter within its jurisdiction. Electronic submission of Sundry Notices through this system satisfies regulations requiring a submission of Form 3160-5 or a Sundry Notice.

Operator Electronic Signature: KANDIS ROLAND Signed on: JAN 18, 2022 08:28 AM

Name: HILCORP ENERGY COMPANY

Title: Operation Regulatory Tech Street Address: 382 Road 3100

State: NM City: Farmington

Phone: (505) 599-3400

Email address: kroland@hilcorp.com

Field Representative

Representative Name:

Street Address:

State: City:

Phone:

Email address:

BLM Point of Contact

Signature: Kenneth Rennick

BLM POC Name: KENNETH G RENNICK BLM POC Title: Petroleum Engineer

BLM POC Phone: 5055647742 BLM POC Email Address: krennick@blm.gov

Disposition: Approved **Disposition Date:** 01/27/2022

Page 2 of 2

Pubco Federal Gas Com 1

M - 14 - 30N - 11W 830 FSL 925 FWL


API#: 3004509439

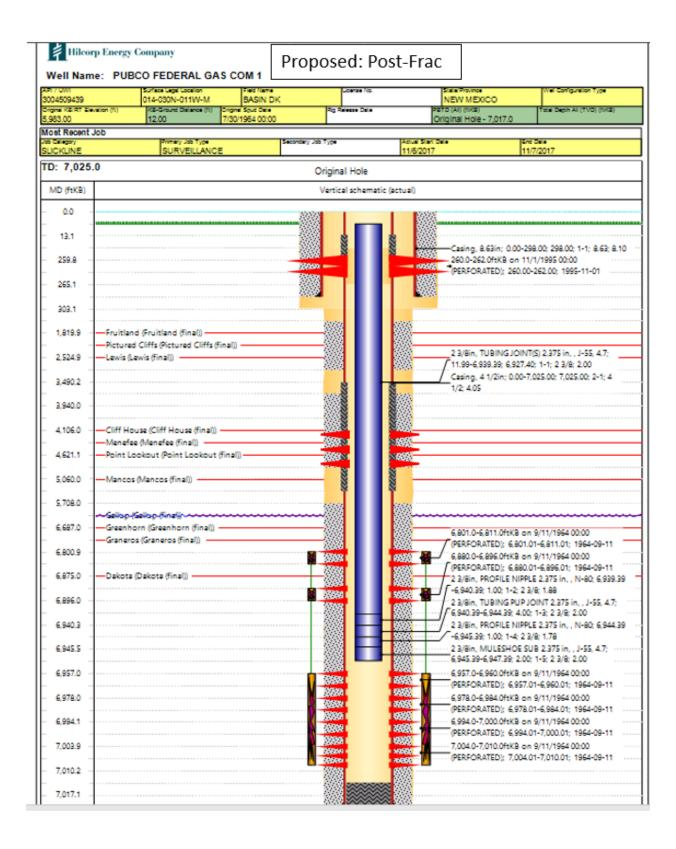
Mesa Verde Recompletion Procedure

11/22/2021

Procedure:

- 1. MIRU service rig and associated equipment.
- 2. Test BOP's
- 3. TOOH w/ 2-3/8" tubing currently set with EOT at 6,947'.
- 4. Set a CIBP to isolate the Dakota @ +/- 6,750'.
- 5. Load the hole.
- 6. Pressure test casing to maximum fracture pressure.
- 7. ND BOP's. NU frac stack and test same to maximum fracture pressure.
- 8. RDMO service rig.
- 9. MIRU frac spread.
- 10. Perforate and frac the Mesa Verde from 4,106' to 5,060'. RDMO frac spread.
- 11. MIRU service rig.
- 12. Test BOP's.
- 13. PU mill and RIH to clean out to Dakota isolation plug.
- 14. When water and sand rates are acceptable, flow test the Mesa Verde.
- 15. Drill out Dakota isolation plug and TOOH.
- 16. TIH and land production tubing. Obtain a commingled Dakota flow rate.
- 17. ND BOP's, NU production tree.
- 18. RDMO service rig & turn well over to production.





District I

1625 N. French Dr., Hobbs, NM 88240 Phone:(575) 393-6161 Fax:(575) 393-0720

District II

811 S. First St., Artesia, NM 88210 Phone:(575) 748-1283 Fax:(575) 748-9720

District III

1000 Rio Brazos Rd., Aztec, NM 87410 Phone:(505) 334-6178 Fax:(505) 334-6170

District IV

1220 S. St Francis Dr., Santa Fe, NM 87505 Phone: (505) 476-3470 Fax: (505) 476-3462

State of New Mexico Energy, Minerals and Natural Resources Oil Conservation Division 1220 S. St Francis Dr. Santa Fe, NM 87505

Form C-102 August 1, 2011

Permit 306827

WELL LOCATION AND ACREAGE DEDICATION PLAT

1. API Number 30-045-09439	2. Pool Code 72319	3. Pool Name BLANCO-MESAVERDE (PRORATED GAS)
30-045-09439	72319	BLANCO-IVIESAVERDE (FRORATED GAS)
4. Property Code 319061	5. Property Name PUBCO FEDERAL GAS COM	6. Well No. 001
7. OGRID No. 372171	8. Operator Name HILCORP ENERGY COMPANY	9. Elevation 5971


10. Surface Location

UL - Lot	Section	Township	Range	Lot Idn	Feet From	N/S Line	Feet From	E/W Line	County
M	14	30N	11W		830	S	925	W	SAN JUAN

11. Bottom Hole Location If Different From Surface

UL - Lot	Section	Township	Range	Lot Idn	Feet From	N/S Line	Feet From	E/W Line	County
12. Dedicated A 313	cres .81 S/2		13. Joint or Infill		14. Consolidatio	n Code		15. Order No.	

NO ALLOWABLE WILL BE ASSIGNED TO THIS COMPLETION UNTIL ALL INTERESTS HAVE BEEN CONSOLIDATED OR A NON-STANDARD UNIT HAS BEEN APPROVED BY THE DIVISION



OPERATOR CERTIFICATION

I hereby certify that the information contained herein is true and complete to the best of my knowledge and belief, and that this organization either owns a working interest or unleased mineral interest in the land including the proposed bottom hole location(s) or has a right to drill this well at this location pursuant to a contract with an owner of such a mineral or working interest, or to a voluntary pooling agreement or a compulsory pooling order heretofore entered by the division.

E-Signed By: Kandis Roland
Title: Regulatory Tech
Date: 1/17/2022

SURVEYOR CERTIFICATION

I hereby certify that the well location shown on this plat was plotted from field notes of actual surveys made by me or under my supervision, and that the same is true and correct to the best of my belief.

Surveyed By: James P. Leese Date of Survey: 7/6/1964

1463

Certificate Number:

State of New Mexico Energy, Minerals and Natural Resources Department

Submit Electronically Via E-permitting

Oil Conservation Division 1220 South St. Francis Dr. Santa Fe, NM 87505

NATURAL GAS MANAGEMENT PLAN

This Natural Gas Management Plan must be submitted with each Application for Permit to Drill (APD) for a new or recompleted well.

Section 1 – Plan Description Effective May 25, 2021

I. Operator: Hilcorp Energy	0	GRID: <u>3</u>	GRID: 372171		/17/2022		
II. Type: ⊠ Original □ Ar	nendment due to) □ 19.15.27.9.D((6)(a) NMA	C □ 19.15.27.9.I	D(6)(b) NMA	AC □ Other.	
If Other, please describe:							
III. Well(s): Provide the foll be recompleted from a single					wells propo	sed to be drille	ed or proposed to
Well Name	API	ULSTR	F	Footages		Anticipated Gas MCF/D	Anticipated Produced Water BBL/D
Pubco Federal Gas Com 1	3004509439	M-14-30N-11W	830' FSL	& 925' FWL	2	450	5
IV. Central Delivery Point V. Anticipated Schedule: Proposed to be recompleted f Well Name	rovide the follow	ll pad or connecte	for each nev		well or set of	f wells propose	O(D)(1) NMAC] Indicate to be drilled or Production Date
Pubco Federal Gas Com 1	3004509439	N/A N/	Ā	N/A	N/A	Not Y	et Scheduled
VII. Operational Practices Subsection A through F of 19 VIII. Best Management Pr during active and planned ma	: ⊠ Attach a co ∂.15.27.8 NMAC actices: ⊠ Atta	omplete description	on of the ac	tions Operator w	ill take to co	omply with the	requirements of

(h)

(i)

Section 3 - Certifications Effective May 25, 2021

Operator certifies that, after reasonable inquiry and based on the available information at the time of submittal: 🖂 Operator will be able to connect the well(s) to a natural gas gathering system in the general area with sufficient capacity to transport one hundred percent of the anticipated volume of natural gas produced from the well(s) commencing on the date of first production, taking into account the current and anticipated volumes of produced natural gas from other wells connected to the pipeline gathering system; or ☐ Operator will not be able to connect to a natural gas gathering system in the general area with sufficient capacity to transport one hundred percent of the anticipated volume of natural gas produced from the well(s) commencing on the date of first production, taking into account the current and anticipated volumes of produced natural gas from other wells connected to the pipeline gathering system. If Operator checks this box, Operator will select one of the following: Well Shut-In. ☐ Operator will shut-in and not produce the well until it submits the certification required by Paragraph (4) of Subsection D of 19.15.27.9 NMAC; or Venting and Flaring Plan.

Operator has attached a venting and flaring plan that evaluates and selects one or more of the potential alternative beneficial uses for the natural gas until a natural gas gathering system is available, including: power generation on lease; **(b)** power generation for grid; compression on lease; (c) (d) liquids removal on lease; reinjection for underground storage; (e) **(f)** reinjection for temporary storage; **(g)** reinjection for enhanced oil recovery;

Section 4 - Notices

1. If, at any time after Operator submits this Natural Gas Management Plan and before the well is spud:

other alternative beneficial uses approved by the division.

fuel cell production; and

- (a) Operator becomes aware that the natural gas gathering system it planned to connect the well(s) to has become unavailable or will not have capacity to transport one hundred percent of the production from the well(s), no later than 20 days after becoming aware of such information, Operator shall submit for OCD's approval a new or revised venting and flaring plan containing the information specified in Paragraph (5) of Subsection D of 19.15.27.9 NMAC; or
- (b) Operator becomes aware that it has, cumulatively for the year, become out of compliance with its baseline natural gas capture rate or natural gas capture requirement, no later than 20 days after becoming aware of such information, Operator shall submit for OCD's approval a new or revised Natural Gas Management Plan for each well it plans to spud during the next 90 days containing the information specified in Paragraph (2) of Subsection D of 19.15.27.9 NMAC, and shall file an update for each Natural Gas Management Plan until Operator is back in compliance with its baseline natural gas capture rate or natural gas capture requirement.
- 2. OCD may deny or conditionally approve an APD if Operator does not make a certification, fails to submit an adequate venting and flaring plan which includes alternative beneficial uses for the anticipated volume of natural gas produced, or if OCD determines that Operator will not have adequate natural gas takeaway capacity at the time a well will be spud.

I certify that, after reasonable inquiry, the statements in and attached to this Natural Gas Management Plan are true and correct to the best of my knowledge and acknowledge that a false statement may be subject to civil and criminal penalties under the Oil and Gas Act.

Signature: Kandís Roland
Printed Name: Kandis Roland
Title: Operations/Regulatory Tech Sr.
E-mail Address: kroland@hilcorp.com
Date: 1/17/2022
Phone:713-757-5246
OIL CONSERVATION DIVISION
(Only applicable when submitted as a standalone form)
Approved By:
Title:
Approval Date:
Conditions of Approval:

VI. Separation Equipment:

Hilcorp Energy Company (HEC or Operator) production facilities include separation equipment designed to efficiently separate gas from liquid phases to optimize gas capture based on projected and estimated volumes from the targeted pool of our recomplete project. HEC will utilize flowback separation equipment and production separation equipment designed and built to industry specifications after the recomplete to optimize gas capture and send gas to sales or flare based on analytical composition. HEC operates facilities that are typically one-well facilities. Production separation equipment is upgraded prior to well being completed, if determined to be undersized or inadequate. This equipment is already on-site and tied into our sales gas lines prior to the recomplete operations.

VII. Operational Practices:

- 1. Subsection (A) Venting and Flaring of Natural Gas
 - HEC understands the requirements of NMAC 19.15.27.8 which outlines that the venting and flaring of natural gas during drilling, completion or production operations that constitutes waste as defined in 19.15.2 are prohibited.
- 2. Subsection (B) Venting and Flaring during drilling operations
 - This gas capture plan isn't for a well being drilled.
- 3. Subsection (C) Venting and flaring during completion or recompletion
 - Flowlines will be routed for flowback fluids into a completion or storage tank and if feasible under well conditions, flare rather than vent and commence operation of a separator as soon as it is technically feasible for a separator to function.
 - At any point in the well life (completion, production, inactive) an audio, visual and olfactory inspection be performed at prescribed intervals (weekly or monthly) pursuant to Subsection D of 19.15.27.8 NMAC, to confirm that all production equipment is operating properly and there are no leaks or releases.
- 4. Subsection (D) Venting and flaring during production operations
 - At any point in the well life (completion, production, inactive) an audio, visual and olfactory inspection be performed at prescribed intervals (weekly or monthly) pursuant to Subsection D of 19.15.27.8 NMAC, to confirm that all production equipment is operating properly and there are no leaks or releases.
 - Monitor manual liquid unloading for wells on-site or in close proximity (<30 minutes' drive time), take reasonable actions to achieve a stabilized rate and pressure at the earliest practical time, and take reasonable actions to minimize venting to the maximum extent practicable.
 - HEC will not vent or flare except during the approved activities listed in NMAC 19.15.27.8 (D) 1-
- 5. Subsection (E) Performance standards
 - All tanks and separation equipment are designed for maximum throughput and pressure to minimize waste.
 - If a flare is utilized during production operations it will have a continuous pilot and is located more than 100 feet from any known well or storage tanks.
 - At any point in the well life (completion, production, inactive) an audio, visual and olfactory inspection be performed at prescribed intervals (weekly or monthly) pursuant to Subsection D of 19.15.27.8 NMAC, to confirm that all production equipment is operating properly and there are no leaks or releases.

- 6. Subsection (F) Measurement or estimation of vented and flared natural gas
 - Measurement equipment is installed to measure the volume of natural gas flared from process piping.
 - When measurement isn't practicable, estimation of vented and flared natural gas will be completed as noted in 19.15.27.8 (F) 5-6.

VIII. Best Management Practices:

- 1. Operator has adequate storage and takeaway capacity for wells it chooses to recomplete as the flowlines at the sites are already in place and tied into a gathering system.
- 2. Operator will flare rather than vent vessel blowdown gas when technically feasible during active and/or planned maintenance to equipment on-site.
- 3. Operator combusts natural gas that would otherwise be vented or flared, when technically feasible.
- 4. Operator will shut in wells in the event of a takeaway disruption, emergency situation, or other operations where venting or flaring may occur due to equipment failures.

Recomplete Reclamation Plan

Pubco Federal Gas Com 1 API: 30-045-09439

T30N-R11W-Sec.14-M

LAT: 36.80723 LONG: -107.96571 Footage: 830' FSL & 925' FWL San Juan County, NM

1. PRE- RECLAMATION SITE INSPECTION

A pre-reclamation site inspection was completed with Bob Switzer from the BLM and Eufracio Trujillo Hilcorp Energy SJ South Construction Foreman on January 14, 2022.

2. LOCATION RECLAMATION PROCEDURE

- 1. Reclamation work will begin in spring period.
- 2. All trash and debris will be removed within a 25' buffer outside of the location disturbance during reclamation.
- 3. Clean out diversion ditch on bottom of hillside on southern side of location. This material will be used for fill on the North side of location near wellhead.
- 4. Reclaim all disturbed area being used for recompletion activities.
- 5. Put in teardrop on location.
- 6. Install drainage diversion ditch on southern edge of location and divert drainage to the east.
- 7. Fix road going into location pad.
- 8. Reclaim areas used to the locations to the East and West of pad as TUA's

3. **SEEDING PROCEDURE**

- 1. A Pinion/Juniper seed mix with some Sage will be used for all reclaimed and disturbed areas of the well pad(s) and lease road.
- 2. Drill seed will be done where applicable and all other disturbed areas will be broadcast seeded and harrowed. Broadcast seeding will be applied at a double the rate of seed.
- 3. Timing of the seeding will be when the ground is not frozen or saturated.

4. WEED MANAGEMENT

1. No action is required at this time for weed management, no noxious weeds were identified during this onsite.

UNITED STATES DEPARTMENT OF THE INTERIOR BUREAU OF LAND MANAGEMENT FARMINGTON DISTRICT OFFICE

6251 COLLEGE BLVD. FARMINGTON, NEW MEXICO 87402

AFMSS 2 Sundry ID 2652955

Attachment to notice of Intent for Recompletion Operations:

Well: Pubco Federal Gas Com 1

CONDITIONS OF APPROVAL

- File a subsequent report detailing work completed with exact dates (month, day, year) within 30 days of completing operations.
- 2. File an updated completion report within AFMSS 2 with the location of the new perforations. For each new producing zone, update where the production will be reported. For example, if lease basis only input the lease for the production zone. If the production will be part of an agreement, input the agreement along with the lease.

K. Rennick 01/27/2022

District I
1625 N. French Dr., Hobbs, NM 88240
Phone: (575) 393-6161 Fax: (575) 393-0720

District II 811 S. First St., Artesia, NM 88210 Phone:(575) 748-1283 Fax:(575) 748-9720

District III 1000 Rio Brazos Rd., Aztec, NM 87410 Phone:(505) 334-6178 Fax:(505) 334-6170

1220 S. St Francis Dr., Santa Fe, NM 87505 Phone:(505) 476-3470 Fax:(505) 476-3462

State of New Mexico Energy, Minerals and Natural Resources Oil Conservation Division 1220 S. St Francis Dr. **Santa Fe, NM 87505**

CONDITIONS

Action 76571

CONDITIONS

Operator:	OGRID:
HILCORP ENERGY COMPANY	372171
1111 Travis Street	Action Number:
Houston, TX 77002	76571
	Action Type:
	[C-103] NOI Recompletion (C-103E)

CONDITIONS

Created By		Condition Date
kpickford	DHC required	2/4/2022
kpickford	Notify NMOCD 24 Hours Prior to beginning operations	2/4/2022