| Constitutive Copy to Appropriate District 9 PM                               | State of New Mexico  | Form C-103 <sup>1</sup>                            |
|--|--|--|
| (0.0)000   | nergy, Minerals and Natural Resources  | Revised July 18, 2013                              |
| 1625 N. French Dr., Hobbs, NM 88240<br>District II – (575) 748-1283          |  | WELL API NO.<br>30-025-49537                       |
| 811 S. First St., Artesia, NM 88210  | OIL CONSERVATION DIVISION  | 5. Indicate Type of Lease                          |
| <u>District III</u> – (505) 334-6178<br>1000 Rio Brazos Rd., Aztec, NM 87410 | 1220 South St. Francis Dr.   | STATE X FEE  |
| <u>District IV</u> – (505) 476-3460  | Santa Fe, NM 87505   | 6. State Oil & Gas Lease No.                       |
| 1220 S. St. Francis Dr., Santa Fe, NM<br>87505                               |  |  |
|  | ND REPORTS ON WELLS  | 7. Lease Name or Unit Agreement Name               |
| (DO NOT USE THIS FORM FOR PROPOSALS TO DIFFERENT RESERVOIR. USE "APPLICATION |  | Chorizo 12 State Com                               |
| PROPOSALS.)  | <u> </u>   | 8. Well Number                                     |
| 1. Type of Well: Oil Well Gas W  2. Name of Operator                         | ell Other  | 1 301H   |
| CENTENNIAL RESOURCE PR   | ODUCTION, LLC  | 9. OGRID Number 372165                             |
| 3. Address of Operator   | · · · · · · · · · · · · · · ·  | 10. Pool name or Wildcat                           |
| 1001 17TH ST SUITE 1800 DE   | NVER, CO 80202   | Grama Ridge;Bone Spring                            |
| 4. Well Location   |  |  |
| Unit Letter <u>E</u> : 2408  | feet from theNorth line and _  | 0.0  |
| Section 36   | Township21S Range 34E  | NMPM County Lea                                    |
| 11. E  | Elevation (Show whether DR, RKB, RT, GR, e   | etc.)  |
|  | 3669 GL  |  |
| 12. Check Approp   | riate Box to Indicate Nature of Notice   | e. Report or Other Data                            |
| 11 1   |  | •  |
| NOTICE OF INTENT   |  | BSEQUENT REPORT OF:                                |
|  | AND ABANDON REMEDIAL WOJGE PLANS COMMENCE D  |  |
|  | IGE PLANS ☐ COMMENCE D TIPLE COMPL ☐ CASING/CEME                                       |  |
| DOWNHOLE COMMINGLE   |  |  |
| CLOSED-LOOP SYSTEM ☐   |  |  |
|  | Name Change 🛛 OTHER:   |  |
|  | perations. (Clearly state all pertinent details, EE RULE 19.15.7.14 NMAC. For Multiple | and give pertinent dates, including estimated date |
| proposed completion or recompleti  |  | Completions. Attach wehoofe diagram of             |
|  |  |  |
|  |  |  |
| Centennial Resource P  | roduction, LLC requests the subje  | ect well name be changed from the                  |
| Chorizo 36 State Com   | 301H to the Chorizo 12 State Con   | n 301H in the OCD Online System.                   |
| Please see attached u  | pdated well plat.  |  |
|  | F  |  |
|  |  |  |
|  |  |  |
|  |  |  |
|  |  |  |
|  |  |  |
| Spud Date: 1/13/22   | Rig Release Date: 2  | /18/22   |
| 17 10/22   | Rig Release Bate.  | 10/22  |
|  |  |  |
| I hereby certify that the information above i                                | s true and complete to the best of my knowle   | edge and belief.                                   |
| •  | •  |  |
| CICNIATUDE   | TITLE Sr. Regulatory   | Analyst DATE 2/0/20                                |
|  | · ·  | -  |
| Type or print name Meghan Twele  | E-mail address: Meghan.Twe   | le@cdevinc.com PHONE: 720-499-1531                 |
| For State Use Only   |  |  |
| ADDROVED DV.   | TITLE  | DATE   |
| APPROVED BY: Conditions of Approval (if any):                                | TITLE  | DATE   |

<u>District I</u> 1625 N. French Dr., Hobbs, NM 88240 Phone: (575) 393-6161 Fax: (575) 393-0720 <u>District II</u> 811 S. First St., Artesia, NM 88210

Phone: (575) 748-1283 Fax: (575) 748-9720 District III 1000 Rio Brazos Road, Aztec, NM 87410 Phone: (505) 334-6178 Fax: (505) 334-6170

District IV 1220 S. St. Francis Dr., Santa Fe, NM 87505 Phone: (505) 476-3460 Fax: (505) 476-3462

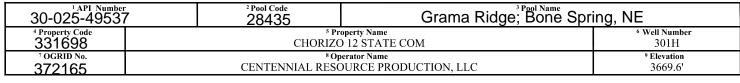
## State of New Mexico Energy, Minerals & Natural Resources Department OIL CONSERVATION DIVISION 1220 South St. Francis Dr. Santa Fe, NM 87505

Form C-102 Revised August 1, 2011 Submit one copy to appropriate District Office

East/West line

AMENDED REPORT


## WELL LOCATION AND ACREAGE DEDICATION PLAT



# Surface Location Feet from the 2408

|                                       | E   | 36      | 21S      | 34E           | Lot lun      | 2408          | NORTH            | 879           | WEST           | LEA    |
|---------------------------------------|---|---------|----------|---------------|--------------|---------------|------------------|---------------|----------------|--------|
|                                       | "Bottom Hole Location If Different From Surface |         |          |               |              |               |                  |               |                |        |
|                                       | UL or lot no.                                   | Section | Township | Range         | Lot Idn      | Feet from the | North/South line | Feet from the | East/West line | County |
|                                       | E   | 12      | 22S      | 34E           |              | 2541          | NORTH            | 330           | WEST           | LEA    |
| 12 Dedicated Acres 13 Joint or Infill |   |         | 14 Conso | lidation Code | 15 Order No. |               |                  | <u> </u>      | <u> </u>       |        |

No allowable will be assigned to this completion until all interests have been consolidated or a non-standard unit has been approved by the division.



<u>District 1</u>
1625 N. French Dr., Hobbs, NM 88240
Phone: (575) 393-6161 Fax: (575) 393-0720
<u>District II</u>
811 S. First St., Artesia, NM 88210

Phone: (575) 748-1283 Fax: (575) 748-9720 <u>District III</u> 1000 Rio Brazos Road, Aztec, NM 87410 Phone: (505) 334-6178 Fax: (505) 334-6170

District IV 1220 S. St. Francis Dr., Santa Fe, NM 87505

Phone: (505) 476-3460 Fax: (505) 476-3462

State of New Mexico
Energy, Minerals & Natural Resources Department
OIL CONSERVATION DIVISION
1220 South St. Francis Dr.
Santa Fe, NM 87505

Form C-102 Revised August 1, 2011 Submit one copy to appropriate District Office

AMENDED REPORT

County

### WELL LOCATION AND ACREAGE DEDICATION PLAT

| 30-025-49537                    | <sup>2</sup> Pool Code<br>96553 | Ojo Chiso; Bone Spring            |                                  |
|---------------------------------|---------------------------------|-----------------------------------|----------------------------------|
| 4 Property Code<br>331698       |                                 | operty Name<br>O 12 STATE COM     | <sup>6</sup> Well Number<br>301H |
| <sup>7</sup> OGRID №.<br>372165 | * 01<br>CENTENNIAL RESC         | <sup>9</sup> Elevation<br>3669.6' |                                  |

#### Surface Location

|   | Ľ   | 50 | 213 | 2 <b>+</b> L |  | 2408 | NORTH | 019 | WEST | LLA |
|---|---|----|-----|--------------|--|------|-------|-----|------|-----|
| • |   |    |     |              |  |      |       |     |      |     |
|   | "Bottom Hole Location If Different From Surface   |    |     |              |  |      |       |     |      |     |
| Ī | UL or lot no. Section Township Range Lot Idn Feet from the North/South line Feet from the East/West line County |    |     |              |  |      |       |     |      |     |

North/South line

Feet from the


East/West line

E 12 22S 34E 2541 NORTH 330 WEST LEA

No allowable will be assigned to this completion until all interests have been consolidated or a non-standard unit has been approved by the division.

Feet from the

Lot Idn



District I
1625 N. French Dr., Hobbs, NM 88240
Phone: (575) 393-6161 Fax: (575) 393-0720

District II 811 S. First St., Artesia, NM 88210 Phone: (575) 748-1283 Fax: (575) 748-9720

District III 1000 Rio Brazos Rd., Aztec, NM 87410 Phone:(505) 334-6178 Fax:(505) 334-6170

1220 S. St Francis Dr., Santa Fe, NM 87505 Phone:(505) 476-3470 Fax:(505) 476-3462

**State of New Mexico Energy, Minerals and Natural Resources Oil Conservation Division** 1220 S. St Francis Dr. **Santa Fe, NM 87505** 

CONDITIONS

Action 88980

### **CONDITIONS**

| Operator:                           | OGRID:                               |
|-------------------------------------|--------------------------------------|
| CENTENNIAL RESOURCE PRODUCTION, LLC | 372165                               |
| 1001 17th Street, Suite 1800        | Action Number:                       |
| Denver, CO 80202                    | 88980                                |
|                                     | Action Type:                         |
|                                     | [C-103] NOI Change of Plans (C-103A) |

#### CONDITIONS

| Created<br>By |                     | Condition<br>Date |
|---------------|---------------------|-------------------|
| pkautz        | previous COA's aply | 5/2/2022          |