Sundry Print Report

U.S. Department of the Interior BUREAU OF LAND MANAGEMENT

Well Name: BALLARD Well Location: T26N / R9W / SEC 15 / County or Parish/State: SAN

Well Number: 9 Type of Well: CONVENTIONAL GAS Allottee or Tribe Name:

WELL

Lease Number: NMNM03154 Unit or CA Name: Unit or CA Number:

US Well Number: 3004505824 Well Status: Producing Gas Well Operator: HILCORP ENERGY

COMPANY

Notice of Intent

Sundry ID: 2679183

Type of Submission: Notice of Intent

Type of Action: Recompletion

Date Sundry Submitted: 06/27/2022 Time Sundry Submitted: 11:49

Date proposed operation will begin: 07/11/2022

Procedure Description: Hilcorp Energy Company requests permission to recomplete the subject well in the Fruitland Coal and downhole commingle with the existing Pictured Cliffs. Please see the attached procedure, current and proposed wellbore diagram, plat and natural gas management plan. A closed loop system will be used. A prereclamation site visit was held on 6/8/22 with Roger Herrera/BLM. The reclamation plan is attached.

Surface Disturbance

Is any additional surface disturbance proposed?: No

NOI Attachments

Procedure Description

Ballard_9_NOI_Procedure_20220627114918.pdf

Ballard_9_Reclamation_Plan_20220627114848.pdf

Ballard_9_NGMP_20220627114849.pdf

Ballard_9_Plat_FC_20220627114848.pdf

Page 1 of 2

leceived by OCD: 6/30/2022 6:22:51 AM Well Name: BALLARD Wa

Well Location: T26N / R9W / SEC 15 /

SWSE / 36.483582 / -107.773117

County or Parish/State: SAN 2 of

JUAN / NM

Well Number: 9

Type of Well: CONVENTIONAL GAS

WELL

Lease Number: NMNM03154 Unit or CA Name:

Allottee or Tribe Name:

Operator: HILCORP ENERGY

Unit or CA Number:

Well Status: Producing Gas Well

COMPANY

Operator

US Well Number: 3004505824

I certify that the foregoing is true and correct. Title 18 U.S.C. Section 1001 and Title 43 U.S.C. Section 1212, make it a crime for any person knowingly and willfully to make to any department or agency of the United States any false, fictitious or fraudulent statements or representations as to any matter within its jurisdiction. Electronic submission of Sundry Notices through this system satisfies regulations requiring a

Operator Electronic Signature: KANDIS ROLAND Signed on: JUN 27, 2022 11:49 AM

Name: HILCORP ENERGY COMPANY

Title: Operation Regulatory Tech **Street Address:** 382 Road 3100

City: Farmington State: NM

Phone: (505) 599-3400

Email address: kroland@hilcorp.com

Field

Representative Name:

Street Address:

Citv:

State:

Zip:

Phone:

Email address:

BLM Point of Contact

BLM POC Name: KENNETH G RENNICK **BLM POC Title:** Petroleum Engineer

BLM POC Phone: 5055647742 BLM POC Email Address: krennick@blm.gov

Disposition: Approved **Disposition Date:** 06/29/2022

Signature: Kenneth Rennick

Page 2 of 2

Ballard #9

O - 15 - 26N - 09W 990 FSL 1800 FEL

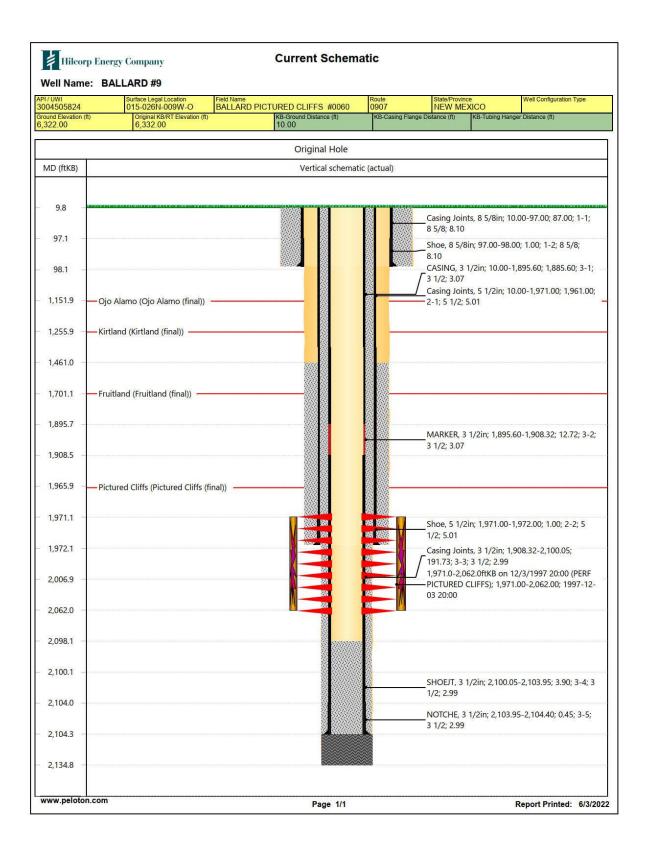
API#: 3004505824

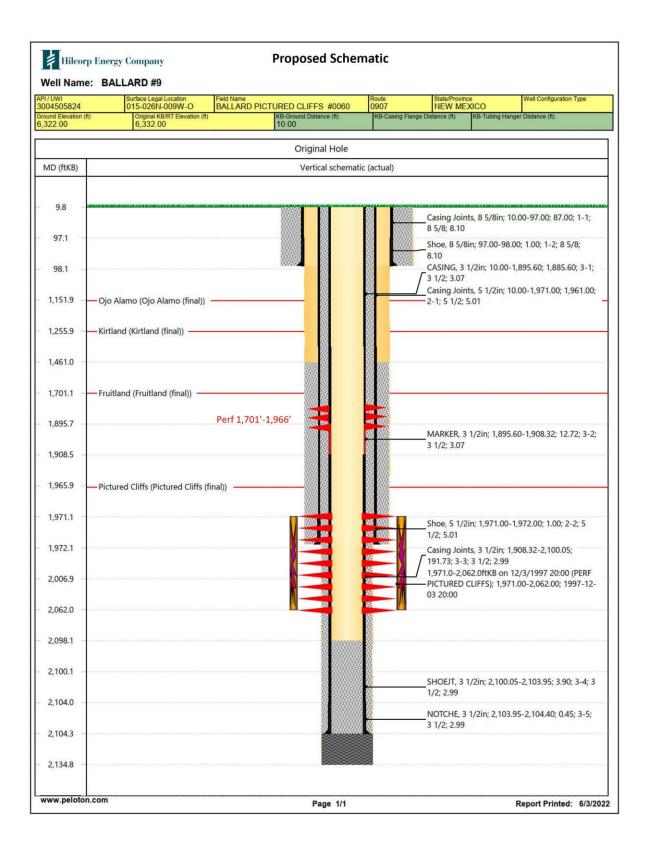
Fruitland Coal Recompletion Procedure

05/27/2022

Procedure:

- 1. MIRU service rig and associated equipment.
- 2. Test BOP's
- 3. Set a CIBP on E-line to isolate the Pictured Cliffs @ ± 1,965'.
- 4. Load the hole.
- 5. Pressure test casing to 550 psi MIT pressure.
- 6. ND BOP's. NU frac stack and test same to maximum fracture pressure.
- 7. RDMO service rig.
- 8. MIRU frac spread.
- 9. Perforate and frac the Fruitland Coal from 1,701'-1,966'. RDMO frac spread.
- 10. MIRU service rig.
- 11. Test BOP's.
- 12. PU mill and RIH to drill out CIBP and clean out to PBTD. TOH.
- 13. ND BOP's, NU production tree.
- 14. RDMO service rig & turn well over to production.





District I

1625 N. French Dr., Hobbs, NM 88240 Phone:(575) 393-6161 Fax:(575) 393-0720

District II

811 S. First St., Artesia, NM 88210 Phone:(575) 748-1283 Fax:(575) 748-9720 **District III**

1000 Rio Brazos Rd., Aztec, NM 87410 Phone:(505) 334-6178 Fax:(505) 334-6170 **District IV**

1220 S. St Francis Dr., Santa Fe, NM 87505 Phone:(505) 476-3470 Fax:(505) 476-3462

State of New Mexico Energy, Minerals and Natural Resources Oil Conservation Division 1220 S. St Francis Dr. Santa Fe, NM 87505

Form C-102 August 1, 2011

Permit 319999

WELL LOCATION AND ACREAGE DEDICATION PLAT

1. API Number	2. Pool Code	3. Pool Name
30-045-05824	71629	BASIN FRUITLAND COAL (GAS)
4. Property Code	5. Property Name	6. Well No.
318452	BALLARD	009
7. OGRID No. 372171	8. Operator Name HILCORP ENERGY COMPANY	9. Elevation 6323

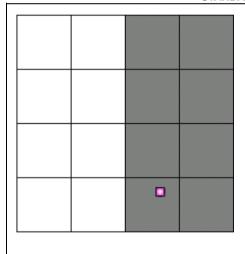
10. Surface Location

UL	Lot	Section	Township	Range	Lot Idn	Feet From	N/S Line	Feet From	E/W Line	County	
	0	15	26N	09W		990	S	1800	Е		SAN JUAN

11. Bottom Hole Location If Different From Surface

UL - Lot	Section	Township	Range	Lot Idn	Feet From	N/S Line	Feet From	E/W Line	County
12. Dedicated A	Acres 1.00 E/2	L	13. Joint or Infill		14. Consolidatio	n Code	<u> </u>	15. Order No.	

NO ALLOWABLE WILL BE ASSIGNED TO THIS COMPLETION UNTIL ALL INTERESTS HAVE BEEN CONSOLIDATED OR A NON-STANDARD UNIT HAS BEEN APPROVED BY THE DIVISION



OPERATOR CERTIFICATION

I hereby certify that the information contained herein is true and complete to the best of my knowledge and belief, and that this organization either owns a working interest or unleased mineral interest in the land including the proposed bottom hole location(s) or has a right to drill this well at this location pursuant to a contract with an owner of such a mineral or working interest, or to a voluntary pooling agreement or a compulsory pooling order heretofore entered by the division.

E-Signed By: Kandis Roland Title: Regulatory Tech 6/23/22

Date: 6/23/2

SURVEYOR CERTIFICATION

I hereby certify that the well location shown on this plat was plotted from field notes of actual surveys made by me or under my supervision, and that the same is true and correct to the best of my belief.

Surveyed By: Charles J. Finklea

Date of Survey: 5/10/1954
Certificate Number: 1302

State of New Mexico Energy, Minerals and Natural Resources Department

Submit Electronically Via E-permitting

Oil Conservation Division 1220 South St. Francis Dr. Santa Fe, NM 87505

NATURAL GAS MANAGEMENT PLAN

This Natural Gas Management Plan must be submitted with each Application for Permit to Drill (APD) for a new or recompleted well.

Section 1 – Plan Description Effective May 25, 2021

		<u>Ef</u>	fective May 25,	2021			
I. Operator: Hilcorp Energy	y Company		OGRID:3	72171	_ Date:6	/27/2022	
II. Type: ⊠ Original □ Ar	mendment due to	□ 19.15.27.	9.D(6)(a) NMA	C □ 19.15.27.9.I	O(6)(b) NMA	AC □ Other.	
If Other, please describe:							
III. Well(s): Provide the foll be recompleted from a single					wells propo	sed to be drille	ed or proposed to
Well Name	API	ULSTR	F	Footages	Anticipat ed Oil BBL/D	Anticipated Gas MCF/D	Anticipated Produced Water BBL/D
Ballard 9	3004505824	O-15-26N-9	W 990' FSL	& 1800' FEL	0	110	5
IV. Central Delivery Point NMAC]V. Anticipated Schedule: Proposed to be recompleted in the proposed to be recompleted in the	rovide the follow	ving informat		v or recompleted			19.15.27.9(D)(1) ed to be drilled or
Well Name	API	Spud Date	TD Reached Date	Completion Commenceme Date	Initial nt Back		Production Date
Ballard 9	3004505824	N/A	N/A	N/A	N/A	Not Y	et Scheduled
VI. Separation Equipment: VII. Operational Practices	: ⊠ Attach a co	mplete descr	•				
VIII. Best Management Pr during active and planned ma	actices: ⊠ Atta		te description of	Operator's best	managemen	t practices to 1	minimize venting

Section 2 – Enhanced Plan EFFECTIVE APRIL 1, 2022

Beginning April 1, 2022, an operator that is not in compliance with its statewide natural gas capture requirement for the applicable reporting area must complete this section.

🗵 Operator certifies that it is not required to complete this section because Operator is in compliance with its statewide natural gas capture requirement for the applicable reporting area.

IX. Anticipated Natural Gas Production:

Well	API	Anticipated Average Natural Gas Rate MCF/D	Anticipated Volume of Natural Gas for the First Year MCF

X. Natural Gas Gathering System (NGGS):

Operator	System	ULSTR of Tie-in	Anticipated Gathering	Available Maximum Daily Capacity
_	-		Start Date	of System Segment Tie-in

XI. Map. \square Attach an accurate and legible map depicting the location of the well(s), the anticipated pipeline route(s) connecting the
production operations to the existing or planned interconnect of the natural gas gathering system(s), and the maximum daily capacity of
the segment or portion of the natural gas gathering system(s) to which the well(s) will be connected.

XII. Li	ne Capacity	• The natural	gas gatheri	ng system	\square will \square	□ will no	t have o	capacity 1	to gather	100%	of the	anticipated	natural	gas
product	ion volume f	from the well	prior to the	date of firs	st produc	tion.								

XIII. Line Pressure. Operator \square does \square does not anticipate that its existing well(s) connected to the same segment, or	portion, c	of the
natural gas gathering system(s) described above will continue to meet anticipated increases in line pressure caused by the	e new wel	ll(s).

Attach (Operator'	'e nlan	to manage	production	in recoonse	to the	increased	line precen	rρ
 Attach	Oberator	S Dian	по ппапаче	DIOGUCTION	III Testionise	s io me	mereased	Time Dressu	.10

XIV. Confidentiality: Operator asserts confidentiality pursuant to Section 71-2-8 NMSA 1978 for the information provided	in
Section 2 as provided in Paragraph (2) of Subsection D of 19.15.27.9 NMAC, and attaches a full description of the specific information	ion
for which confidentiality is asserted and the basis for such assertion.	

Section 3 - Certifications Effective May 25, 2021

Operator certifies that, after reasonable inquiry and based on the available information at the time of submittal: 🖂 Operator will be able to connect the well(s) to a natural gas gathering system in the general area with sufficient capacity to transport one hundred percent of the anticipated volume of natural gas produced from the well(s) commencing on the date of first production, taking into account the current and anticipated volumes of produced natural gas from other wells connected to the pipeline gathering system; or ☐ Operator will not be able to connect to a natural gas gathering system in the general area with sufficient capacity to transport one hundred percent of the anticipated volume of natural gas produced from the well(s) commencing on the date of first production, taking into account the current and anticipated volumes of produced natural gas from other wells connected to the pipeline gathering system. If Operator checks this box, Operator will select one of the following: Well Shut-In. □ Operator will shut-in and not produce the well until it submits the certification required by Paragraph (4) of Subsection D of 19.15.27.9 NMAC; or Venting and Flaring Plan.

Operator has attached a venting and flaring plan that evaluates and selects one or more of the potential alternative beneficial uses for the natural gas until a natural gas gathering system is available, including: power generation on lease; (a) **(b)** power generation for grid; compression on lease; (c) (d) liquids removal on lease; reinjection for underground storage; (e) reinjection for temporary storage; **(f)** (g) reinjection for enhanced oil recovery;

Section 4 - Notices

other alternative beneficial uses approved by the division.

fuel cell production; and

(h)

(i)

- 1. If, at any time after Operator submits this Natural Gas Management Plan and before the well is spud:
- (a) Operator becomes aware that the natural gas gathering system it planned to connect the well(s) to has become unavailable or will not have capacity to transport one hundred percent of the production from the well(s), no later than 20 days after becoming aware of such information, Operator shall submit for OCD's approval a new or revised venting and flaring plan containing the information specified in Paragraph (5) of Subsection D of 19.15.27.9 NMAC; or
- (b) Operator becomes aware that it has, cumulatively for the year, become out of compliance with its baseline natural gas capture rate or natural gas capture requirement, no later than 20 days after becoming aware of such information, Operator shall submit for OCD's approval a new or revised Natural Gas Management Plan for each well it plans to spud during the next 90 days containing the information specified in Paragraph (2) of Subsection D of 19.15.27.9 NMAC, and shall file an update for each Natural Gas Management Plan until Operator is back in compliance with its baseline natural gas capture rate or natural gas capture requirement.
- 2. OCD may deny or conditionally approve an APD if Operator does not make a certification, fails to submit an adequate venting and flaring plan which includes alternative beneficial uses for the anticipated volume of natural gas produced, or if OCD determines that Operator will not have adequate natural gas takeaway capacity at the time a well will be spud.

I certify that, after reasonable inquiry, the statements in and attached to this Natural Gas Management Plan are true and correct to the best of my knowledge and acknowledge that a false statement may be subject to civil and criminal penalties under the Oil and Gas Act.

Signature: Kandís Roland
Printed Name: Kandis Roland
Title: Operations/Regulatory Tech Sr.
E-mail Address: kroland@hilcorp.com
Date: 6/27/22
Phone:713-757-5246
OIL CONSERVATION DIVISION
(Only applicable when submitted as a standalone form)
Approved By:
Title:
Approval Date:
Conditions of Approval:

VI. Separation Equipment:

Hilcorp Energy Company (HEC or Operator) production facilities include separation equipment designed to efficiently separate gas from liquid phases to optimize gas capture based on projected and estimated volumes from the targeted pool of our recomplete project. HEC will utilize flowback separation equipment and production separation equipment designed and built to industry specifications after the recomplete to optimize gas capture and send gas to sales or flare based on analytical composition. HEC operates facilities that are typically one-well facilities. Production separation equipment is upgraded prior to well being completed, if determined to be undersized or inadequate. This equipment is already on-site and tied into our sales gas lines prior to the recomplete operations.

VII. Operational Practices:

- 1. Subsection (A) Venting and Flaring of Natural Gas
 - HEC understands the requirements of NMAC 19.15.27.8 which outlines that the venting and flaring of natural gas during drilling, completion or production operations that constitutes waste as defined in 19.15.2 are prohibited.
- 2. Subsection (B) Venting and Flaring during drilling operations
 - o This gas capture plan isn't for a well being drilled.
- 3. Subsection (C) Venting and flaring during completion or recompletion
 - Flowlines will be routed for flowback fluids into a completion or storage tank and if feasible under well
 conditions, flare rather than vent and commence operation of a separator as soon as it is technically feasible for
 a separator to function.
 - At any point in the well life (completion, production, inactive) an audio, visual and olfactory inspection be performed at prescribed intervals (weekly or monthly) pursuant to Subsection D of 19.15.27.8 NMAC, to confirm that all production equipment is operating properly and there are no leaks or releases.
- 4. Subsection (D) Venting and flaring during production operations
 - At any point in the well life (completion, production, inactive) an audio, visual and olfactory inspection be performed at prescribed intervals (weekly or monthly) pursuant to Subsection D of 19.15.27.8 NMAC, to confirm that all production equipment is operating properly and there are no leaks or releases.
 - Monitor manual liquid unloading for wells on-site or in close proximity (<30 minutes' drive time), take
 reasonable actions to achieve a stabilized rate and pressure at the earliest practical time, and take reasonable
 actions to minimize venting to the maximum extent practicable.
 - HEC will not vent or flare except during the approved activities listed in NMAC 19.15.27.8 (D) 1-4.
- 5. Subsection (E) Performance standards
 - All tanks and separation equipment are designed for maximum throughput and pressure to minimize waste.
 - If a flare is utilized during production operations it will have a continuous pilot and is located more than 100 feet from any known well or storage tanks.
 - At any point in the well life (completion, production, inactive) an audio, visual and olfactory inspection be performed at prescribed intervals (weekly or monthly) pursuant to Subsection D of 19.15.27.8 NMAC, to confirm that all production equipment is operating properly and there are no leaks or releases.
- 6. Subsection (F) Measurement or estimation of vented and flared natural gas
 - o Measurement equipment is installed to measure the volume of natural gas flared from process piping.
 - When measurement isn't practicable, estimation of vented and flared natural gas will be completed as noted in 19.15.27.8 (F) 5-6.

VIII. Best Management Practices:

- 1. Operator has adequate storage and takeaway capacity for wells it chooses to recomplete as the flowlines at the sites are already in place and tied into a gathering system.
- 2. Operator will flare rather than vent vessel blowdown gas when technically feasible during active and/or planned maintenance to equipment on-site.
- 3. Operator combusts natural gas that would otherwise be vented or flared, when technically feasible.
- 4. Operator will shut in wells in the event of a takeaway disruption, emergency situation, or other operations where venting or flaring may occur due to equipment failures.

Hilcorp Energy
Recomplete Reclamation Plan
Ballard 9

API: 30-045-05824 T26N-R9W-Sec.15-O LAT: 36.48358 LONG: -107.77312

Footage: 990' FSL & 1800' FEL San Juan County, NM

1. PRE- RECLAMATION SITE INSPECTION

A pre-reclamation site inspection was completed with Roger Herrera from the BLM and Eufracio Trujillo, Hilcorp Energy SJ South Construction Foreman, on June 8, 2022.

2. LOCATION RECLAMATION PROCEDURE

- 1. Reclamation work will begin in summer period.
- 2. All trash and debris will be removed within a 25' buffer outside of the location disturbance during reclamation.
- 3. Brush hog location and fence off area for disturbance.
- 4. Level off pad to accommodate for equipment.
- 5. Strip and test line drip.
- 6. Reclaim all disturbed area being used for recompletion activities.
- 7. Reestablish teardrop on location.
- 8. Reestablish roadway for adjacent location.
- 9. Reclaim areas damaged by moving crews in.

3. **SEEDING PROCEDURE**

- 1. A Sagebrush seed mix with some Sage will be used for all reclaimed and disturbed areas of the well pad(s) and lease road.
- 2. Drill seed will be done where applicable and all other disturbed areas will be broadcast seeded and harrowed. Broadcast seeding will be applied at a double the rate of seed.
- 3. Timing of the seeding will be when the ground is not frozen or saturated.

4. WEED MANAGEMENT

1. No action is required at this time for weed management, no noxious weeds were identified during this onsite.

District I
1625 N. French Dr., Hobbs, NM 88240
Phone: (575) 393-6161 Fax: (575) 393-0720

District II 811 S. First St., Artesia, NM 88210 Phone:(575) 748-1283 Fax:(575) 748-9720

District III 1000 Rio Brazos Rd., Aztec, NM 87410 Phone:(505) 334-6178 Fax:(505) 334-6170

1220 S. St Francis Dr., Santa Fe, NM 87505 Phone:(505) 476-3470 Fax:(505) 476-3462

State of New Mexico Energy, Minerals and Natural Resources Oil Conservation Division 1220 S. St Francis Dr. **Santa Fe, NM 87505**

CONDITIONS

Action 121701

CONDITIONS

Operator:	OGRID:
HILCORP ENERGY COMPANY	372171
1111 Travis Street	Action Number:
Houston, TX 77002	121701
	Action Type:
	[C-103] NOI Recompletion (C-103E)

CONDITIONS

Created By		Condition Date
kpickford	DHC required	7/6/2022
kpickford	Notify NMOCD 24 Hours Prior to beginning operations	7/6/2022