Form 3160-5 (June 2019)

UNITED STATES DEPARTMENT OF THE INTERIOR BUREAU OF LAND MANAGEMENT

FORM APPROVED	,
OMB No. 1004-0137	!
Expires: October 31, 20	2

5.	Lease	Serial	No

DOKI	EAU OF LAND MANAGEMENT				
Do not use this fo	OTICES AND REPORTS ON Worm for proposals to drill or to Use Form 3160-3 (APD) for suc	6. If Indian, Allottee o	r Tribe Name		
abandoned wen. C	ose Form 3160-3 (APD) for suc	TARTE COATA			
	TRIPLICATE - Other instructions on page	2	/. If Unit of CA/Agree	ement, Name and/or No.	
1. Type of Well			8. Well Name and No.		
Oil Well Gas W	Vell Other		8. Well Name and No.		
2. Name of Operator			9. API Well No.		
3a. Address	3b. Phone No.	(include area code)	10. Field and Pool or I	Exploratory Area	
		•			
4. Location of Well (Footage, Sec., T.,R	.,M., or Survey Description)		11. Country or Parish,	State	
12. CHE	CK THE APPROPRIATE BOX(ES) TO INC	DICATE NATURE OF NOTI	ICE, REPORT OR OTH	IER DATA	
TYPE OF SUBMISSION		TYPE OF AC	TION		
Notice of Intent	Acidize Deep	en Prod	luction (Start/Resume)	Water Shut-Off	
Notice of filterit	Alter Casing Hydra	nulic Fracturing Recla	amation	Well Integrity	
Subsequent Report	Casing Repair New	Construction Reco	omplete	Other	
		and Abandon Temp	porarily Abandon		
Final Abandonment Notice	Convert to Injection Plug	Back Wate	er Disposal		
	ns. If the operation results in a multiple comices must be filed only after all requirements				
14. I hereby certify that the foregoing is	true and correct. Name (Printed/Typed)				
		Title			
Signature		Date			
	THE SPACE FOR FEDE	RAL OR STATE OF	ICE USE		
Approved by					
		Title	I	Date	
	ned. Approval of this notice does not warrant quitable title to those rights in the subject lead duct operations thereon.				
Fitle 18 U.S.C Section 1001 and Title 43	U.S.C Section 1212, make it a crime for an	y person knowingly and will	Ifully to make to any de	partment or agency of the United States	

any false, fictitious or fraudulent statements or representations as to any matter within its jurisdiction.

(Instructions on page 2)

GENERAL INSTRUCTIONS

This form is designed for submitting proposals to perform certain well operations and reports of such operations when completed as indicated on Federal and Indian lands pursuant to applicable Federal law and regulations. Any necessary special instructions concerning the use of this form and the number of copies to be submitted, particularly with regard to local area or regional procedures and practices, are either shown below, will be issued by or may be obtained from the local Federal office.

SPECIFIC INSTRUCTIONS

Item 4 - Locations on Federal or Indian land should be described in accordance with Federal requirements. Consult the local Federal office for specific instructions.

Item 13: Proposals to abandon a well and subsequent reports of abandonment should include such special information as is required by the local Federal office. In addition, such proposals and reports should include reasons for the abandonment; data on any former or present productive zones or other zones with present significant fluid contents not sealed off by cement or otherwise; depths (top and bottom) and method of placement of cement plugs; mud or other material placed below, between and above plugs; amount, size, method of parting of any casing, liner or tubing pulled and the depth to the top of any tubing left in the hole; method of closing top of well and date well site conditioned for final inspection looking for approval of the abandonment. If the proposal will involve **hydraulic fracturing operations**, you must comply with 43 CFR 3162.3-3, including providing information about the protection of usable water. Operators should provide the best available information about all formations containing water and their depths. This information could include data and interpretation of resistivity logs run on nearby wells. Information may also be obtained from state or tribal regulatory agencies and from local BLM offices.

NOTICES

The privacy Act of 1974 and the regulation in 43 CFR 2.48(d) provide that you be furnished the following information in connection with information required by this application.

AUTHORITY: 30 U.S.C. 181 et seq., 351 et seq., 25 U.S.C. 396; 43 CFR 3160.

PRINCIPAL PURPOSE: The information is used to: (1) Evaluate, when appropriate, approve applications, and report completion of subsequent well operations, on a Federal or Indian lease; and (2) document for administrative use, information for the management, disposal and use of National Resource lands and resources, such as: (a) evaluating the equipment and procedures to be used during a proposed subsequent well operation and reviewing the completed well operations for compliance with the approved plan; (b) requesting and granting approval to perform those actions covered by 43 CFR 3162.3-2, 3162.3-3, and 3162.3-4; (c) reporting the beginning or resumption of production, as required by 43 CFR 3162.4-1(c)and (d) analyzing future applications to drill or modify operations in light of data obtained and methods used.

ROUTINE USES: Information from the record and/or the record will be transferred to appropriate Federal, State, local or foreign agencies, when relevant to civil, criminal or regulatory investigations or prosecutions in connection with congressional inquiries or to consumer reporting agencies to facilitate collection of debts owed the Government.

EFFECT OF NOT PROVIDING THE INFORMATION: Filing of this notice and report and disclosure of the information is mandatory for those subsequent well operations specified in 43 CFR 3162.3-2, 3162.3-3, 3162.3-4.

The Paperwork Reduction Act of 1995 requires us to inform you that:

The BLM collects this information to evaluate proposed and/or completed subsequent well operations on Federal or Indian oil and gas leases.

Response to this request is mandatory.

The BLM would like you to know that you do not have to respond to this or any other Federal agency-sponsored information collection unless it displays a currently valid OMB control number.

BURDEN HOURS STATEMENT: Public reporting burden for this form is estimated to average 8 hours per response, including the time for reviewing instructions, gathering and maintaining data, and completing and reviewing the form. Direct comments regarding the burden estimate or any other aspect of this form to U.S. Department of the Interior, Bureau of Land Management (1004-0137), Bureau Information Collection Clearance Officer (WO-630), 1849 C St., N.W., Mail Stop 401 LS, Washington, D.C. 20240

Additional Information

Location of Well

0. SHL: NWNW / 1131 FNL / 1129 FWL / TWSP: 23S / RANGE: 29E / SECTION: 8 / LAT: 32.3238792 / LONG: -104.0119804 (TVD: 0 feet, MD: 0 feet)
PPP: SWNW / 1917 FNL / 211 FEL / TWSP: 23S / RANGE: 29E / SECTION: 8 / LAT: 32.3216875 / LONG: -104.016061 (TVD: 10672 feet, MD: 10743 feet)
PPP: SENW / 1914 FNL / 2510 FWL / TWSP: 23S / RANGE: 29E / SECTION: 8 / LAT: 32.3217353 / LONG: -104.0075109 (TVD: 10215 feet, MD: 10400 feet)
BHL: SENE / 1914 FNL / 130 FEL / TWSP: 23S / RANGE: 29E / SECTION: 9 / LAT: 32.3218845 / LONG: -103.9816518 (TVD: 10830 feet, MD: 18758 feet)

District I

District III

1625 N. French Dr., Hobbs, NM 88240 Phone: (575) 393-6161 Fax: (575) 393-0720 District II

811 S. First St., Artesia, NM 88210 Phone: (575) 748-1283 Fax: (575) 748-9720

1000 Rio Brazos Road, Aztec, NM 87410 Phone: (505) 334-6178 Fax: (505) 334-6170 District IV

1220 S. St. Francis Dr., Santa Fe, NM 87505 Phone: (505) 476-3460 Fax: (505) 476-3462 State of New Mexico

Energy, Minerals & Natural Resources Department OIL CONSERVATION DIVISION 1220 South St. Francis Dr.

Santa Fe, NM 87505

Form C-102
Revised August 1, 2011
Submit one copy to appropriate
District Office

☐ AMENDED REPORT

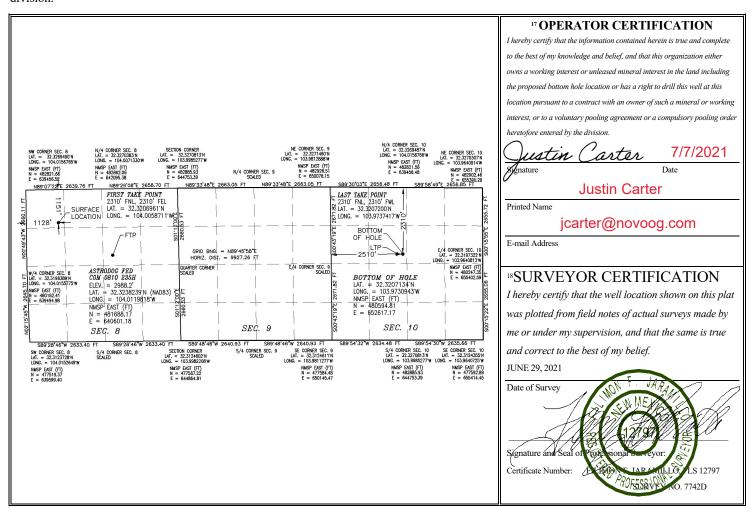
WELL LOCATION AND ACREAGE DEDICATION PLAT

¹ API Number 30-015-48655		² Pool Code 98220	Purple Sage; Wolfcamp G	as Pool			
⁴ Property Code		⁵ Property Name					
		ASTRODOG FED COM 0810					
⁷ OGRID No.		⁸ Operator Name					
372920		2988.2					

¹⁰ Surface Location

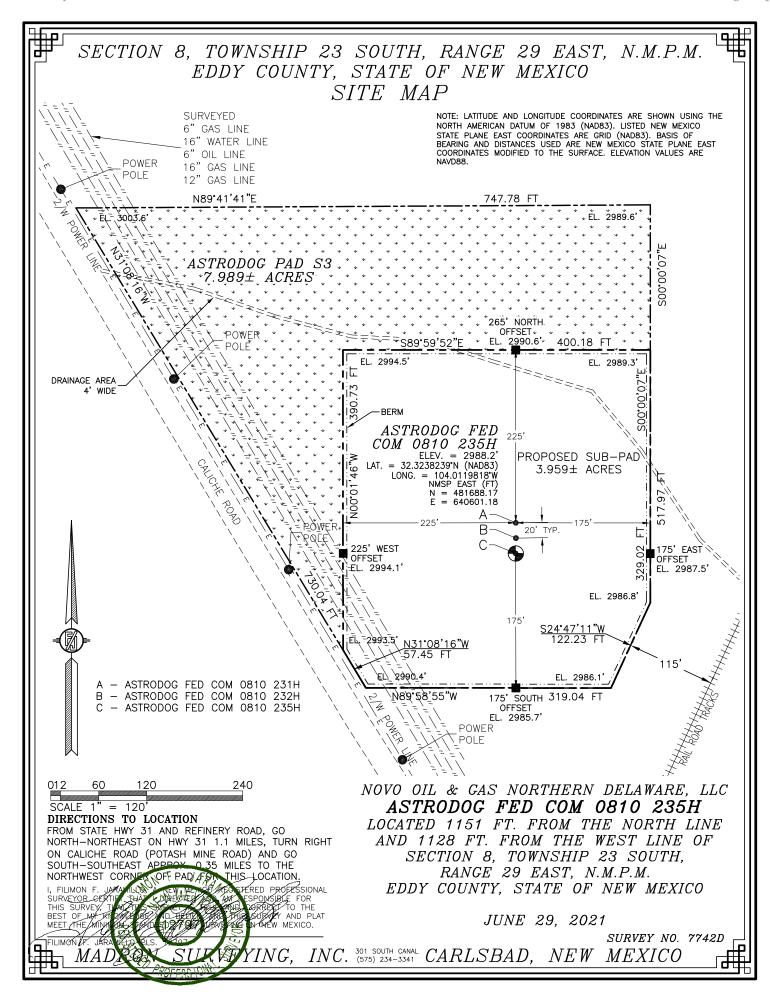
					Surrae	c Location				
UL or lot no.	Section	Township	Range	Lot Idn	Feet from the	North/South line	Feet from the	East/West line	County	
D	8	23 S	29 E		1151	NORTH	1128	WEST	EDDY	
	" Bottom Hole Location If Different From Surface									
UL or lot no.	Section	Township	Range	Lot Idn	Feet from the	North/South line	Feet from the	East/West line	County	
F	10	23 S	29 E		2310	NORTH	2510	WEST	EDDY	
12 Dedicated Acre	s 13 Joint	or Infill	Consolidation	n Code			15 Order No.			

No allowable will be assigned to this completion until all interests have been consolidated or a non-standard unit has been approved by the division.



Inten	nt	As Dril	led										
API #	‡												
NO	erator Nai VO OIL LAWAR		-	erty N			COM 08	310		Well Number 235H			
Kick (Off Point	(KOP)											
UL	Section	Township	Range	Lot	Feet		From N	N/S	Feet	Fro	m E/W	County	
Latit	ude				Longitu	ıde						NAD	
	Take Poir												
UL G	Section 8	Township 23S	Range 29E	Lot	Feet 2310		From N NOR		Feet 2310	Fro EA	m E/W ST	County EDDY	
Latit	_{ude} 320696	1			Longitu 104.0	ude 0058	711			·		NAD 83	
Last ⁻	Take Poin	t (LTP)	Range	Lot	Feet	From	n N/S	Feet		From E/W	Coun	ty	
F Latit	10 ude	23S	29E		2310 Longitu	2310 NORTH 2310 WEST EDD Longitude NAD					Y		
32.	320720	0			103.9737417 83								
		defining v	vell for th	e Hori:	zontal S _l	pacing	; Unit?						
is this	s well an	ınını wenr			_								
	II is yes p ing Unit.	lease prov	ide API if	availak	ole, Ope	rator N	Name	and v	vell nur	mber for	Definii	ng well fo	r Horizontal
API #	‡												
Operator Name:						Property Name:					Well Number		
L						I .							K2 06/20/2019

KZ 06/29/2018



District I

1625 N. French Dr., Hobbs, NM 88240 Phone: (575) 393-6161 Fax: (575) 393-0720 District II

811 S. First St., Artesia, NM 88210 Phone: (575) 748-1283 Fax: (575) 748-9720 <u>District III</u> 1000 Rio Brazos Road, Aztec, NM 87410

Phone: (505) 334-6178 Fax: (505) 334-6170 <u>District IV</u>
1220 S. St. Francis Dr., Santa Fe, NM 87505
Phone: (505) 476-3460 Fax: (505) 476-3462 State of New Mexico

Energy, Minerals & Natural Resources Department OIL CONSERVATION DIVISION 1220 South St. Francis Dr. Santa Fe, NM 87505 Form C-102 Revised August 1, 2011 Submit one copy to appropriate District Office

☐ AMENDED REPORT

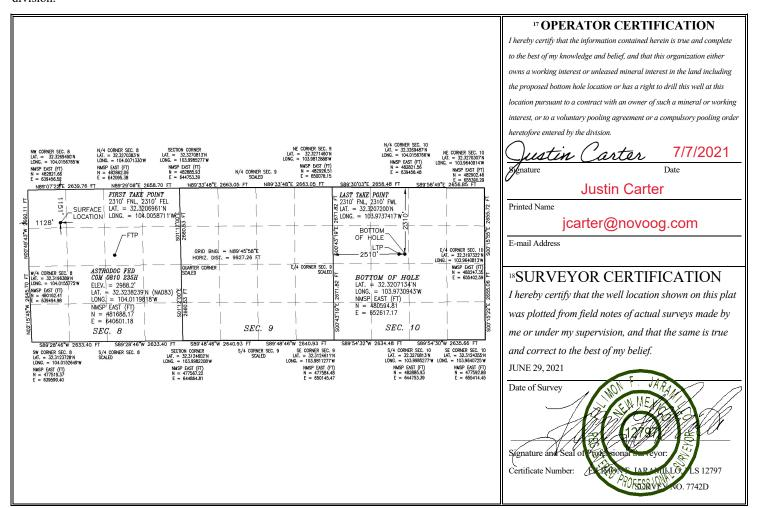
WELL LOCATION AND ACREAGE DEDICATION PLAT

	¹ API Number 30-015-48655		² Pool Code 98220	Purple Sage; Wolfcamp G	as Pool			
4 F	Property Code		⁵ Property Name					
			ASTRODOG FED COM 0810					
7	OGRID No.		⁸ Operator Name					
	372920		2988.2					

¹⁰ Surface Location

·	" Surface Location											
UL or lot no.	Section	Township	Range	Lot Idn	Feet from the	North/South line	Feet from the	East/West line	County			
D	8	23 S	29 E		1151	NORTH	1128	WEST	EDDY			
	" Bottom Hole Location If Different From Surface											
UL or lot no.	Section	Township	Range	Lot Idn	Feet from the	North/South line	Feet from the	East/West line	County			
F	10	23 S	29 E		2310	NORTH	2510	WEST	EDDY			
12 Dedicated Acre	² Dedicated Acres 13 Joint or Infill 14 Consolidation Code		n Code	¹⁵ Order No.								
İ												

No allowable will be assigned to this completion until all interests have been consolidated or a non-standard unit has been approved by the division.



District I
1625 N. French Dr., Hobbs, NM 88240
Phone: (575) 393-6161 Fax: (575) 393-0720

District II 811 S. First St., Artesia, NM 88210 Phone: (575) 748-1283 Fax: (575) 748-9720

District III 1000 Rio Brazos Rd., Aztec, NM 87410 Phone:(505) 334-6178 Fax:(505) 334-6170

1220 S. St Francis Dr., Santa Fe, NM 87505 Phone:(505) 476-3470 Fax:(505) 476-3462

State of New Mexico Energy, Minerals and Natural Resources Oil Conservation Division 1220 S. St Francis Dr. **Santa Fe, NM 87505**

COMMENTS

Action 112762

COMMENTS

Operator:	OGRID:
NOVO OIL & GAS NORTHERN DELAWARE, LLC	372920
1001 West Wilshire Blvd	Action Number:
Oklahoma City, OK 73116	112762
	Action Type:
	[C-103] NOI Change of Plans (C-103A)

COMMENTS

Created By	Comment	Comment Date
jagarcia	Approved, John Garcia, Petroleum Engineer	9/6/2022

District I
1625 N. French Dr., Hobbs, NM 88240
Phone: (575) 393-6161 Fax: (575) 393-0720

District II 811 S. First St., Artesia, NM 88210 Phone: (575) 748-1283 Fax: (575) 748-9720

District III 1000 Rio Brazos Rd., Aztec, NM 87410 Phone:(505) 334-6178 Fax:(505) 334-6170

1220 S. St Francis Dr., Santa Fe, NM 87505 Phone:(505) 476-3470 Fax:(505) 476-3462

State of New Mexico Energy, Minerals and Natural Resources Oil Conservation Division 1220 S. St Francis Dr. **Santa Fe, NM 87505**

CONDITIONS

Action 112762

CONDITIONS

Operator:	OGRID:
NOVO OIL & GAS NORTHERN DELAWARE, LLC	372920
1001 West Wilshire Blvd	Action Number:
Oklahoma City, OK 73116	112762
	Action Type:
	[C-103] NOI Change of Plans (C-103A)

CONDITIONS

Created By	Condition	Condition Date
jagarcia	New property code is 332882	9/6/2022