eceined by Och &ppropriate District 14	State of New Mex	xico	Form C-183
Office <u>District I</u> – (575) 393-6161	Energy, Minerals and Natur	ral Resources	Revised July 18, 2013 WELL API NO.
1625 N. French Dr., Hobbs, NM 88240 <u>District II</u> – (575) 748-1283	OIL CONSERVATION	DIVISION	30-025-03826
811 S. First St., Artesia, NM 88210 <u>District III</u> – (505) 334-6178	1220 South St. Fran		5. Indicate Type of Lease
1000 Rio Brazos Rd., Aztec, NM 87410 District IV – (505) 476-3460	Santa Fe, NM 87		STATE FEE 6. State Oil & Gas Lease No.
1220 S. St. Francis Dr., Santa Fe, NM 87505			
SUNDRY NOT (DO NOT USE THIS FORM FOR PROPO	TICES AND REPORTS ON WELLS OSALS TO DRILL OR TO DEEPEN OR PLU		7. Lease Name or Unit Agreement Name
DIFFERENT RESERVOIR. USE "APPLI PROPOSALS.)	ICATION FOR PERMIT" (FORM C-101) FO	R SUCH	Lovington Paddock Unit
1. Type of Well: Oil Well Gas Well Other INJECTION		8. Well Number 59	
2. Name of Operator CHEVRON MIDCONTINENT, L	P.		9. OGRID Number 241333
3. Address of Operator			10. Pool name or Wildcat
6301 Deauville BLVD, Mid	land TX 79706		[40660] Lovington, Paddock
4. Well Location Unit Letter G:	2080 feet from the NORTH	line and 19	80feet from the EASTline
Section 01		nge 36E	NMPM County LEA
	11. Elevation (Show whether DR,	•	
12. Check	Appropriate Box to Indicate Na	ature of Notice.	Report or Other Data
			•
NOTICE OF IT	NTENTION TO: PLUG AND ABANDON ✓	SUB REMEDIAL WOR	SSEQUENT REPORT OF: K
TEMPORARILY ABANDON	CHANGE PLANS	COMMENCE DR	
PULL OR ALTER CASING	MULTIPLE COMPL	CASING/CEMEN	T JOB 🔲
DOWNHOLE COMMINGLE			
CLOSED-LOOP SYSTEM OTHER:		OTHER:	П
	pleted operations. (Clearly state all p		d give pertinent dates, including estimated dat
		. For Multiple Co	mpletions: Attach wellbore diagram of
proposed completion or re-	completion.		
Snot 26 earks Class C	cement from 5966' to 5716'.		
Spot 38 sacks Class C	cement from 4588' to 4218'.		
Spot 19 sacks Class C	cement from 3864' to 3685'.		
Perforate & squeeze 12	24 sacks Class C cement fro	m 2063' to 150	63'.
WOC, TAG, PRESSUR	test prior to pumping final pl	lua	
	26 sacks Class C cement fro		
·			
4" diameter 4' tall Above G	round Marker	(SEE ATTACHED CONDITIONS
			OF APPROVAL
Carrel Dates	Dia Dalacca Day		
Spud Date:	Rig Release Dat	ie:	
I hereby certify that the information	above is true and complete to the be	st of my knowledg	ge and belief.
,			
SIGNATURE Hayes Th	hibodeaux TITLE Engine	eer	DATE 8/25/2022
Type or print name Hayes Thib	odeaux E-mail address:	. Hayes.Thibodeaux	@chevron.com PHONE: 281-726-9683
For State Use Only	L-man address.	•	THORE.
	Forther TITLE COMP	oliance Officer A	DATE 9/21/22
APPROVED BY:Conditions of Approval (if any):	IIILE COM	onarios Officer A	DAIE SIZIIZZ

CONDITIONS OF APPROVAL FOR PLUGGING AND ABANDONMENT OCD - Southern District

The following is a guide or checklist in preparation of a plugging program, this is not all inclusive and care must be exercised in establishing special plugging programs in unique and unusual cases, Notify NMOCD District Office I (Hobbs) at (575)-263-6633 at least 24 hours before beginning work. After MIRU rig will remain on well until it is plugged to surface. OCD is to be notified before rig down.

Company representative will be on location during plugging procedures.

- **1.** A notice of intent to plug and abandon a wellbore is required to be approved before plugging operations are conducted. A cement evaluation tool is required in order to ensure isolation of producing formations, protection of water and correlative rights. A cement bond log or other accepted cement evaluation tool is to be provided to the division for evaluation if one has not been previously run or if the well did not have cement circulated to surface during the original casing cementing job or subsequent cementing jobs. Insure all bradenheads have been exposed, identified and valves are operational prior to rig up.
- **2.** Closed loop system is to be used for entire plugging operation. Upon completion, contents of steel pits are to be hauled to a permitted disposal location.
- **3.** Trucking companies being used to haul oilfield waste fluids to a disposal commercial or private- shall have an approved NMOCD C-133 permit. A copy of this permit shall be available in each truck used to haul waste products. It is the responsibility of the operator as well as the contractor, to verify that this permit is in place prior to performing work. Drivers shall be able to produce a copy upon request of an NMOCD Field inspector.
- 4. Filing a subsequent C-103 will serve as notification that the well has been plugged.
- **5.** A final C-103 shall be filed (and a site inspection by NMOCD Inspector to determine if the location is satisfactorily cleaned, all equipment, electric poles and trash has been removed to Meet NMOCD standards) before bonding can +be released.
- **6.** If work has not begun within 1 Year of the approval of this procedure, an extension request must be file stating the reason the well has not been plugged.
- 7. Squeeze pressures are not to exceed 500 psi, unless approval is given by NMOCD.
- **8.** Produced water will not be used during any part of the plugging operation.
- 9. Mud laden fluids must be placed between all cement plugs mixed at 25 sacks per 100 bbls of water.
- **10.** All cement plugs will be a minimum of 100' in length or a minimum of 25 sacks of cement, whichever is greater. 50' of calculated cement excess required for inside casing plugs and 100% calculated cement excess required on outside casing plugs.
- 11. Class 'C' cement will be used above 7500 feet.
- 12. Class 'H' cement will be used below 7500 feet.
- **13.** A cement plug is required to be set 50' above and 50' below, casing stubs, DV tools, attempted casing cut offs, cement tops outside casing, salt sections and anywhere the casing is perforated, these plugs require a 4 hour WOC and then will be tagged
- **14.** All Casing Shoes Will Be Perforated 50' below shoe depth and Attempted to be Squeezed, cement needs to be 50' above and 50' Below Casing Shoe inside the Production Casing.
- **16.** When setting the top out cement plug in production, intermediate and surface casing, wellbores should remain full at least 30 minutes after plugs are set
- 17. A CIBP is to be set within 100' of production perforations, capped with 100' of cement, WOC 4 hours and tag.
- **18.** A CIBP with 35' of cement may be used in lieu of the 100' plug if set with a bailer. This plug will be placed within 100' of the top perforation, (WOC 4 hrs and tag).

- 19. No more than 3000' is allowed between cement plugs in cased hole and 2000' in open hole.
- 20. Some of the Formations to be isolated with cement plugs are: These plugs to be set to isolate formation tops
- A) Fusselman
- B) Devonian
- C) Morrow
- D) Wolfcamp
- E) Bone Springs
- F) Delaware
- G) Any salt sections
- H) Abo
- I) Glorieta
- J) Yates.
- K) Potash---(In the R-111-P Area (Potash Mine Area),

A solid cement plug must be set across the salt section. Fluid used to mix the cement shall be saturated with the salts that are common to the section penetrated and in suitable proportions, not more than 3% calcium chloride (by weight of cement) will be considered the desired mixture whenever possible, WOC 4 hours and tag, this plug will be 50' below the bottom and 50' above the top of the Formation.

21. If cement does not exist behind casing strings at recommended formation depths, the casing can be cut and pulled with plugs set at recommended depths. If casing is not pulled, perforations will be shot and cement squeezed behind casing, WOC and tagged. These plugs will be set 50' below formation bottom to 50' above formation top inside the casing.

DRY HOLE MARKER REQ.UIRMENTS

The operator shall mark the exact location of the plugged and abandoned well with a steel marker not less than four inches in diameter, 3' below ground level with a plate of at least ¼" welded to the top of the casing and the dry hole marker welded on the plate with the following information welded on the dry hole marker:

- 1. Operator name
- 2. Lease and Well Number
- 3. API Number
- 4. Unit letter
- 5. Quarter Section (feet from the North, South, East or West)
- 6. Section, Township and Range
- 7. Plugging Date
- 8. County

SPECIAL CASES ----AGRICULTURE OR PRARIE CHICKEN BREEDING AREAS

In these areas, a below ground marker is required with all pertinent information mentioned above on a plate, set 3' below ground level, a picture of the plate will be supplied to NMOCD for record, the exact location of the marker (longitude and latitude by GPS) will be provided to NMOCD (We typically require a current survey to verify the GPS)

SITE REMEDIATION DUE WITHIN ONE YEAR OF WELL PLUGGING COMPLETION

Plugging Plan – Lovington Paddock Unit #059

API: 30-025-03826

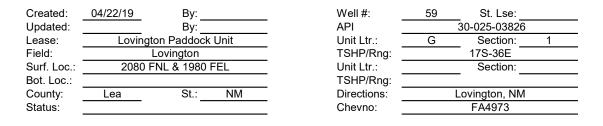
Note:

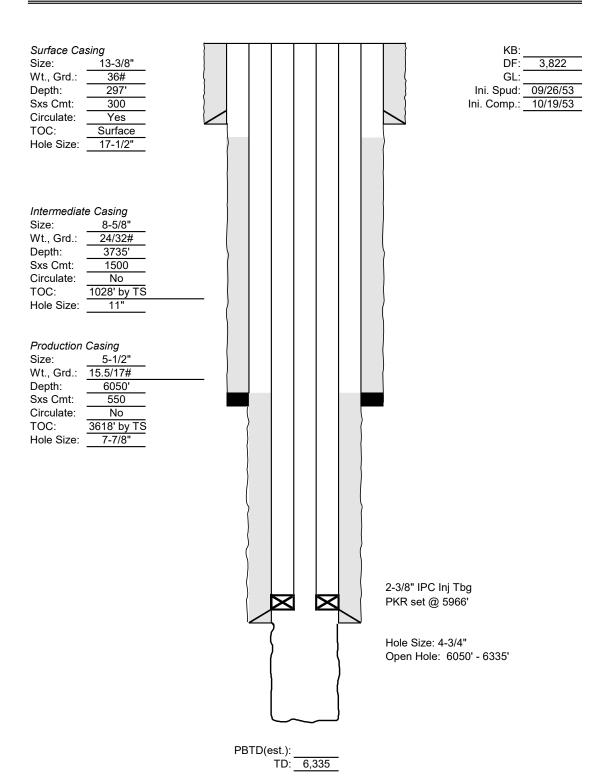
Injection well with IPC tubing installed

Proposed procedure:

- 1. Move in P&A spread, N/U BOPE and pressure test same to 250 psi low for 5 minutes / 2500 psi high for 10 minutes.
- 2. Conduct bubble tests on all annuli. Adjust forward plan as necessary to perforate and squeeze any intervals listed below with the approval of NMOCD.
- 3. Pressure test casing/tubing string to 500 psi. If tubing tests, Sunset Well Services has frequently opted to bullhead cement below packer to assist in killing well. If this is selected as path forward, bullhead agreed upon cement volume per NMOCD. WOC. Plan to spot cement plug #1 per C-103 above the packer once released. If tubing does not test, see next job steps.
- 4. [Option if tubing does not test] Plan to set mechanical plug inside packer profile to form mechanical barrier at 5966'.
 - a. Attempt to run gauge ring through IPC tubing to 5966'
 - b. If successful, plan to set cast iron tubing plug adjacent to packer
 - c. If unsuccessful, plan to release from packer and TOH with IPC tubing. Run gauge ring then CIBP and set above packer left in hole.
- 5. TIH with pressure tested workstring to tag mechanical barrier
- 6. Spot 26 sacks Class C cement from 5966' to 5716'.
- 7. Spot 38 sacks Class C cement from 4588' to 4218'.
- 8. Spot 19 sacks Class C cement from 3864' to 3685'.
- 9. Perforate & squeeze 124 sacks Class C cement from 2063' to 1563'. WOC, tag, pressure test.
- 10. Conduct 30 minute bubble test in all annuli. Discuss contingency plan for additional perforation and squeezes or casing cut/pull. Confirm forward plan with NMOCD.
- 11. Once a passing bubble test is achieved, Perforate 5-1/2" and 8-5/8" & squeeze 226 sacks Class C cement from 350' to 0'.
- 12. Confirm cement returns at surface
- 13. Rig down move off location

CURRENT Wellbore Diagram

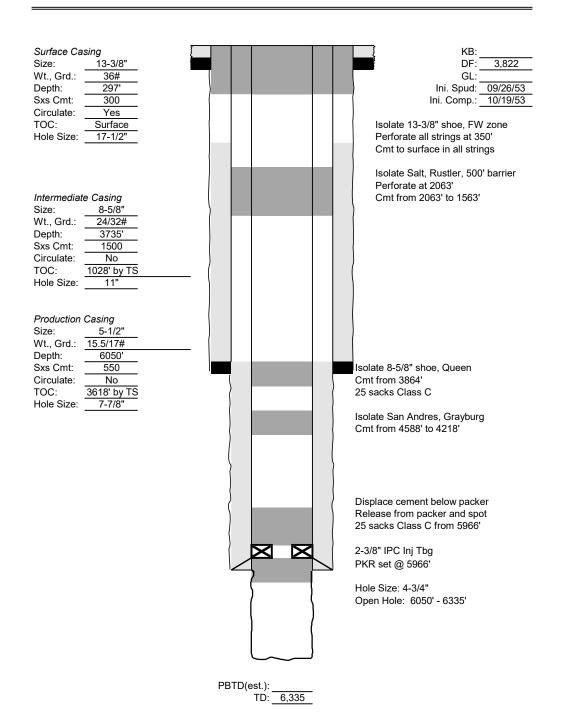




PROPOSED Wellbore Diagram

Created:	04/22/19	By:	
Updated:		By:	
Lease:	Lovington Paddock Unit		
Field:	Lovington		
Surf. Loc.:	2080 FNL & 1980 FEL		
Bot. Loc.:			
County:	Lea	St.:	NM
Status:		_	

Nell #:	59	St. Lse:		
API		30-025-03826		
Jnit Ltr.:	G	Section:	1	
TSHP/Rng:		17S-36E		
Jnit Ltr.:		Section:		
TSHP/Rng:				
Directions:		Lovington, NM		
Chevno:		FA4973		



District I
1625 N. French Dr., Hobbs, NM 88240
Phone: (575) 393-6161 Fax: (575) 393-0720 District II

811 S. First St., Artesia, NM 88210 Phone:(575) 748-1283 Fax:(575) 748-9720

District III 1000 Rio Brazos Rd., Aztec, NM 87410 Phone:(505) 334-6178 Fax:(505) 334-6170

1220 S. St Francis Dr., Santa Fe, NM 87505 Phone:(505) 476-3470 Fax:(505) 476-3462

State of New Mexico Energy, Minerals and Natural Resources Oil Conservation Division 1220 S. St Francis Dr. **Santa Fe, NM 87505**

COMMENTS

Action 137805

COMMENTS

	CODID
Operator:	OGRID:
CHEVRON U S A INC	4323
6301 Deauville Blvd	Action Number:
Midland, TX 79706	137805
	Action Type:
	[C-103] NOI Plug & Abandon (C-103F)

COMMENTS

Created By		Comment Date
plmartinez	DATA ENTRY PM	9/22/2022

District I
1625 N. French Dr., Hobbs, NM 88240
Phone: (575) 393-6161 Fax: (575) 393-0720

District II 811 S. First St., Artesia, NM 88210 Phone:(575) 748-1283 Fax:(575) 748-9720

District III 1000 Rio Brazos Rd., Aztec, NM 87410 Phone:(505) 334-6178 Fax:(505) 334-6170

1220 S. St Francis Dr., Santa Fe, NM 87505 Phone:(505) 476-3470 Fax:(505) 476-3462

State of New Mexico Energy, Minerals and Natural Resources Oil Conservation Division 1220 S. St Francis Dr. **Santa Fe, NM 87505**

CONDITIONS

Action 137805

CONDITIONS

Operator:	OGRID:
CHEVRON U S A INC	4323
6301 Deauville Blvd	Action Number:
Midland, TX 79706	137805
	Action Type:
	[C-103] NOI Plug & Abandon (C-103F)

CONDITIONS

Created By		Condition Date
kfortner	See attached COA	9/21/2022