Form 3160-3 FORM APPROVED OMB No. 1004-0137 (June 2015) Expires: January 31, 2018 **UNITED STATES** DEPARTMENT OF THE INTERIOR 5. Lease Serial No. BUREAU OF LAND MANAGEMENT APPLICATION FOR PERMIT TO DRILL OR REENTER 6. If Indian, Allotee or Tribe Name 7. If Unit or CA Agreement, Name and No. DRILL REENTER 1a. Type of work: 1b. Type of Well: Oil Well Gas Well Other 8. Lease Name and Well No. 1c. Type of Completion: Hydraulic Fracturing Single Zone Multiple Zone 2. Name of Operator 9. API Well No. 30-015-50104 3a. Address 3b. Phone No. (include area code) 10. Field and Pool, or Exploratory 4. Location of Well (Report location clearly and in accordance with any State requirements.*) 11. Sec., T. R. M. or Blk. and Survey or Area At surface At proposed prod. zone 14. Distance in miles and direction from nearest town or post office* 12. County or Parish 13. State 15. Distance from proposed* 16. No of acres in lease 17. Spacing Unit dedicated to this well location to nearest property or lease line, ft. (Also to nearest drig. unit line, if any) 18. Distance from proposed location* 19. Proposed Depth 20. BLM/BIA Bond No. in file to nearest well, drilling, completed, applied for, on this lease, ft. 23. Estimated duration 21. Elevations (Show whether DF, KDB, RT, GL, etc.) 22. Approximate date work will start* 24. Attachments The following, completed in accordance with the requirements of Onshore Oil and Gas Order No. 1, and the Hydraulic Fracturing rule per 43 CFR 3162.3-3 (as applicable) 1. Well plat certified by a registered surveyor. 4. Bond to cover the operations unless covered by an existing bond on file (see 2. A Drilling Plan. Item 20 above) 3. A Surface Use Plan (if the location is on National Forest System Lands, the 5. Operator certification. 6. Such other site specific information and/or plans as may be requested by the SUPO must be filed with the appropriate Forest Service Office). 25. Signature Name (Printed/Typed) Date Title Approved by (Signature) Name (Printed/Typed) Date Title Office Application approval does not warrant or certify that the applicant holds legal or equitable title to those rights in the subject lease which would entitle the applicant to conduct operations thereon. Conditions of approval, if any, are attached. Title 18 U.S.C. Section 1001 and Title 43 U.S.C. Section 1212, make it a crime for any person knowingly and willfully to make to any department or agency of the United States any false, fictitious or fraudulent statements or representations as to any matter within its jurisdiction

APPROVED WITH CONDITIONS Released to Imaging: 10/28/2022 8:31:43 AM Approval Date: 09/20/2022

*(Instructions on page 2)

District I 1625 N. French Dr., Hobbs, NM 88240 Phone: (575) 393-6161 Fax: (575) 393-0720 District II 811 S. First St., Artesia, NM 88210 Phone: (575) 748-1283 Fax: (575) 748-9720

District III 1000 Rio Brazos Road, Aztec, NM 87410 Phone: (505) 334-6178 Fax: (505) 334-6170 District IV

1220 S. St. Francis Dr., Santa Fe, NM 87505 Phone: (505) 476-3460 Fax: (505) 476-3462

State of New Mexico Energy, Minerals & Natural Resources Department OIL CONSERVATION DIVISION 1220 South St. Francis Dr. Santa Fe, NM 87505

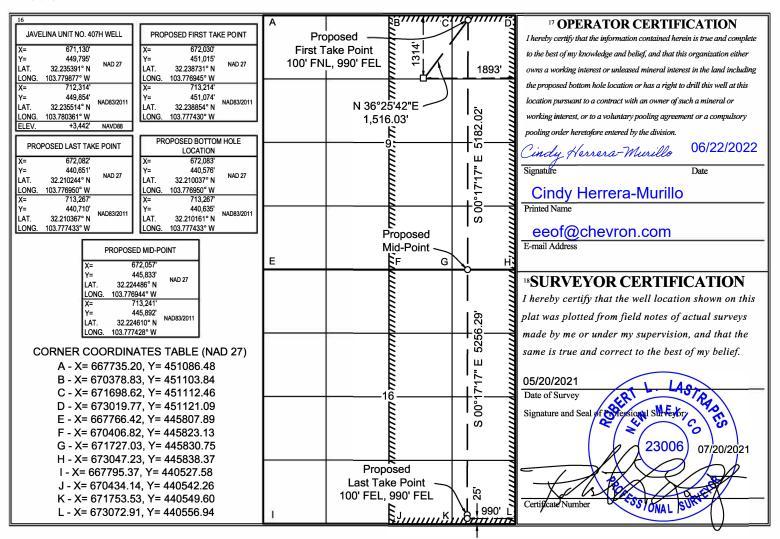
Form C-102 Revised August 1, 2011 Submit one copy to appropriate District Office

WELL LOCATION AND ACREAGE DEDICATION PLAT

20.01	¹ API Nun 5-50104	iber	² Pool Co	ode	³ Pool Name								
30-01	3-30104		1336	13367 COTTON DRAW;BONE SP									
⁴ Proper	ty Code			⁵ P	roperty Name				6 -	⁶ Well Number			
333352			SNI	SND JAVELINA UNIT 9 16 P405									
⁷ OGR	ID No.			8 O	perator Name				⁹ Elevation				
43:	23			CHEVRON U.S.A. INC.									
0:				10 Sur	face Locat	ion				- Val			
UL or lot no.	Section	Township	Range	Lot Idn	Feet from the	North/South line	Feet from the East		West line	County			
В	9	24 SOUTH	SOUTH 31 EAST, N.M.P.M. 1314' NORTH 1893 EAST					ST	ST EDDY				
			11 Bottom H	ole Locat	ion If Diffe	erent From S	Surface			NE NE			
UL or lot no.	Section	Township	Range	Lot Idn	Feet from the	Feet from the North/South line Feet from the East/			West line	County			

24 SOUTH 31 EAST, N.M.P.M. 25' **SOUTH** 990' **EAST EDDY** Consolidation Code 12 Dedicated Acres ⁵ Order No R-20250. Total Unit Acres 5119.76. 640 **INFILL** Defining well is SND JAVELINA UNIT 9 16 P35 205H (30-015-48014)

No allowable will be assigned to this completion until all interests have been consolidated or a non-standard unit has been approved by the division.



State of New Mexico Energy, Minerals and Natural Resources Department

Submit Electronically Via E-permitting

Oil Conservation Division 1220 South St. Francis Dr. Santa Fe, NM 87505

NATURAL GAS MANAGEMENT PLAN

This Natural Gas Management Plan must be submitted with each Application for Permit to Drill (APD) for a new or recompleted well.

Section 1 – Plan Description Effective May 25, 2021

I. Operator: Che	vron USA		_OGRID:	<u>4323</u>		Date: <u>7 / 8 / 21</u>			
II. Type: ⊠ Original □ A	Amendment	due to □ 19.15.27.9.	O(6)(a) NMAC	□ 19.15.27.9.D	(6)(b) NMAC □	Other.			
If Other, please describe: _									
III. Well(s): Provide the forbe recompleted from a sing					wells proposed to	be drilled or proposed to			
Well Name	API ULSTR		Footages	Anticipated Oil BBL/D	Anticipated Gas MCF/D	Anticipated Produced Water BBL/D			
JAVELINA UNIT 405H	Pending	UL:B, Sec 9, T24S-R31E	1314' FNL, 1943' FEL	1610 BBL/D 2305MCF/		2800 BBL/D			
JAVELINA UNIT 406H	Pending	UL:B, Sec 9, T24S- R31E	1314' FNL, 1893' FEL	1610 BBL/D	2305MCF/D	2800 BBL/D			
JAVELINA UNIT 407H	Pending	UL:B, Sec 9, T24S- R31E	1314' FNL, 1868' FEL	1610 BBL/D	2305MCF/D	2800 BBL/D			
JAVELINA UNIT 408H	Pending	UL:B, Sec 9, T24S- R31E	1314' FNL, 1918' FEL	1610 BBL/D	2305MCF/D	2800 BBL/D			
IV. Central Delivery Poin						19.15.27.9(D)(1) NMAC]			

V. Anticipated Schedule: Provide the following information for each new or recompleted well or set of wells proposed to be drilled or proposed to be recompleted from a single well pad or connected to a central delivery point.

Well Name	API	Spud Date	TD Reached	Completion	Initial Flow	First Production
			Date	Commencement Date	Back Date	Date
JAVELINA UNIT 405H	Pending	October 2024	N/A	N/A	N/A	N/A
JAVELINA UNIT 406H	Pending	October 2024	N/A	N/A	N/A	N/A
JAVELINA UNIT 407H	Pending	October 2024	N/A	N/A	N/A	N/A
JAVELINA UNIT 408H	Pending	October 2024	N/A	N/A	N/A	N/A

VI. Separation Equipment:
☐ Attach a complete description of how Operator will size separation equipment to optimize gas capture.

VII. Operational Practices: ☐ Attach a complete description of the actions Operator will take to comply with the requirements of Subsection A through F of 19.15.27.8 NMAC.

VIII. Best Management Practices:

Attach a complete description of Operator's best management practices to minimize venting during active and planned maintenance.

Page 1 of 4

Section 2 – Enhanced Plan EFFECTIVE APRIL 1, 2022

Beginning April 1, 2022, an operator that is not in compliance with its statewide natural gas capture requirement for the applicable reporting area must complete this section.

Departor certifies that it is not required to complete this section because Operator is in compliance with its statewide natural gas capture requirement for the applicable reporting area.

IX. Anticipated Natural Gas Production:

Well	API	Anticipated Average Natural Gas Rate MCF/D	Anticipated Volume of Natural Gas for the First Year MCF

X. Natural Gas Gathering System (NGGS):

Operator	System	ULSTR of Tie-in	Anticipated Gathering Start Date	Available Maximum Daily Capacity of System Segment Tie-in

XI. Map. \square Attach an accurate and legible map depicting the location of the well(s), the anticipated pipeline route(s) connecting the
production operations to the existing or planned interconnect of the natural gas gathering system(s), and the maximum daily capacity of
the segment or portion of the natural gas gathering system(s) to which the well(s) will be connected.

XII. Line	Capacity.	The natural	gas gathering	system [🛘 will 🗆 wil	not have	capacity to	gather	100% of the	anticipated	natural g	as
production	n volume fr	rom the well p	prior to the da	te of first	production.							

XIII. Line Pressure. Operator \square does \square does not anticipate that its existing well(s) connected to the same segment,	or portion,	, of the
natural gas gathering system(s) described above will continue to meet anticipated increases in line pressure caused by	the new w	ell(s).

☐ Attach
Operato
r's nlan
to manage
production
in response
to the
e increased
Hine pre
ssure

XIV. Confidentiality: \square Operator asserts confidentiality pursuant to Section 71-2-8 NMSA 1978 for the information p	provided in
Section 2 as provided in Paragraph (2) of Subsection D of 19.15.27.9 NMAC, and attaches a full description of the specific i	nformation
for which confidentiality is asserted and the basis for such assertion.	

Section 3 - Certifications Effective May 25, 2021

Operator certifies that, after reasonable inquiry and based on the available information at the time of submittal:

☑ Operator will be able to connect the well(s) to a natural gas gathering system in the general area with sufficient capacity to transport one hundred percent of the anticipated volume of natural gas produced from the well(s) commencing on the date of first production, taking into account the current and anticipated volumes of produced natural gas from other wells connected to the pipeline gathering system; or
 ☐ Operator will not be able to connect to a natural gas gathering system in the general area with sufficient capacity to transport one hundred percent of the anticipated volume of natural gas produced from the well(s) commencing on the date of first production, taking into account the current and anticipated volumes of produced natural gas from other wells connected to the pipeline gathering system. If Operator checks this box, Operator will select one of the following:
 Well Shut-In. ☐ Operator will shut-in and not produce the well until it submits the certification required by Paragraph (4) of Subsection D of 19.15.27.9 NMAC; or

Venting and Flaring Plan. □ Operator has attached a venting and flaring plan that evaluates and selects one or more of the potential alternative beneficial uses for the natural gas until a natural gas gathering system is available, including:

- (a) power generation on lease;
- **(b)** power generation for grid;
- (c) compression on lease;
- (d) liquids removal on lease;
- (e) reinjection for underground storage;
- **(f)** reinjection for temporary storage;
- (g) reinjection for enhanced oil recovery;
- (h) fuel cell production; and
- (i) other alternative beneficial uses approved by the division.

Section 4 - Notices

- 1. If, at any time after Operator submits this Natural Gas Management Plan and before the well is spud:
- (a) Operator becomes aware that the natural gas gathering system it planned to connect the well(s) to has become unavailable or will not have capacity to transport one hundred percent of the production from the well(s), no later than 20 days after becoming aware of such information, Operator shall submit for OCD's approval a new or revised venting and flaring plan containing the information specified in Paragraph (5) of Subsection D of 19.15.27.9 NMAC; or
- (b) Operator becomes aware that it has, cumulatively for the year, become out of compliance with its baseline natural gas capture rate or natural gas capture requirement, no later than 20 days after becoming aware of such information, Operator shall submit for OCD's approval a new or revised Natural Gas Management Plan for each well it plans to spud during the next 90 days containing the information specified in Paragraph (2) of Subsection D of 19.15.27.9 NMAC, and shall file an update for each Natural Gas Management Plan until Operator is back in compliance with its baseline natural gas capture rate or natural gas capture requirement.
- 2. OCD may deny or conditionally approve an APD if Operator does not make a certification, fails to submit an adequate venting and flaring plan which includes alternative beneficial uses for the anticipated volume of natural gas produced, or if OCD determines that Operator will not have adequate natural gas takeaway capacity at the time a well will be spud.

I certify that, after reasonable inquiry, the statements in and attached to this Natural Gas Management Plan are true and correct to the best of my knowledge and acknowledge that a false statement may be subject to civil and criminal penalties under the Oil and Gas Act.

Signature: Cindy Herrera-Murillo
Printed Name: CINDY HERRERA-MURILLO
Title: SN REGULATORY AFFAIRS COORDINATOR
E-mail Address: eeof@chevron.com
Date: 01/31/2022
Phone: 575-263-0431
OIL CONSERVATION DIVISION
(Only applicable when submitted as a standalone form)
Approved By:
Title:
Approval Date:
Conditions of Approval:

VI. Separation Equipment:

Separation equipment installed at each Chevron facility is designed for maximum anticipated throughput and pressure to minimize waste. Separation equipment is designed and built according to ASME Sec VIII Div I to ensure gas is separated from liquid streams according to projected production.

VII./VIII. Operational & Best Management Practices:

- 1. General Requirements for Venting and Flaring of Natural Gas:
 - In all circumstances, Chevron will flare rather than vent unless flaring is technically infeasible and venting of natural gas will avoid a risk of an immediate and substantial adverse impact on safety, public health, or the environment.
 - Chevron installs and operates vapor recovery units (VRUs) in new facilities to minimize venting and flaring.
 If a VRU experiences operating issues, it is quickly assessed so that action can be taken to return the VRU to operation or, if necessary, facilities are shut-in to reduce the venting or flaring of natural gas.

2. During Drilling Operations:

- Flare stacks will be located a minimum of 110 feet from the nearest surface hole location.
- If an emergency or malfunction occurs, gas will be flared or vented to avoid a risk of an immediate and substantial adverse impact on public health, safety or the environment and be properly reported to the NMOCD pursuant to 19.15.27.8.G.
- Natural gas is captured or combusted if technically feasible using best industry practices and control technologies, such as the use of separators (e.g., Sand Commanders) during normal drilling and completions operations.

3. During Completions:

- Chevron typically does not complete traditional flowback, instead Chevron will flow produced oil, water, and gas to a centralized tank battery and continuously recover salable quality gas. If Chevron completes traditional flowback, Chevron conducts reduced emission completions as required by 40 CFR 60.5375a by routing gas to a gas flow line as soon as practicable once there is enough gas to operate a separator.
 Venting does not occur once there is enough gas to operate a separator
- Normally, during completions a flare is not on-site. A Snubbing Unit will have a flare on-site, and the flare volume will be estimated.
- If natural gas does not meet pipeline quality specification, the gas is sampled twice per week until the gas meets the specifications.

4. During Production:

- An audio, visual and olfactory (AVO) inspection will be performed daily (at minimum) for active wells and
 facilities to confirm that all production equipment is operating properly and there are no leaks or releases
 except as allowed in Subsection D of 19.15.27.8 NMAC. Inactive, temporarily abandoned, or shut-in wells
 and facilities will be inspected weekly. Inspection records will be kept for a minimum of five years and will
 be available upon request by the division.
- Monitor manual liquid unloading for wells on-site, takes all reasonable actions to achieve a stabilized rate
 and pressure at the earliest practical time and takes reasonable actions to minimize venting to the
 maximum extent practicable.
- In all circumstances, Chevron will flare rather than vent unless flaring is technically infeasible and venting
 of natural gas will avoid a risk of an immediate and substantial adverse impact on safety, public health, or
 the environment.
- Chevron's design for new facilities utilizes air-activated pneumatic controllers and pumps.
- If natural gas does not meet pipeline quality specification, the gas is sampled twice per week until the gas meets the specifications.
- Chevron does not produce oil or gas until all flowlines, tank batteries, and oil/gas takeaway are installed, tested, and determined operational.

5. Performance Standards

- Equipment installed at each facility is designed for maximum anticipated throughput and pressure to minimize waste. Tank pressure relief systems utilize a soft seated or metal seated PSVs, as appropriate, which are both designed to not leak.
- Flare stack has been designed for proper size and combustion efficiency. New flares will have a
 continuous pilot and will be located at least 100 feet from the well and storage tanks and will be securely
 anchored.
- New tanks will be equipped with an automatic gauging system.
- An audio, visual and olfactory (AVO) inspection will be performed daily (at minimum) for active wells and
 facilities to confirm that all production equipment is operating properly and there are no leaks or releases
 except as allowed in Subsection D of 19.15.27.8 NMAC. Inactive, temporarily abandoned, or shut-in wells
 and facilities will be inspected weekly. Inspection records will be kept for a minimum of five years and will
 be available upon request by the division.

6. Measurement or Estimation of Vented and Flared Natural Gas

- Chevron estimates or measures the volume of natural gas that is vented, flared, or beneficially used during drilling, operations, regardless of the reason or authorization for such venting or flaring.
- Where technically practicable, Chevron will install meters on flares installed after May 25, 2021. Meters
 will conform to industry standards. Bypassing the meter will only occur for inspecting and servicing of the
 meter.

Well Name: SND JAVELINA UNIT 9 16 P405 Well Number: 407H

BOP test. No BOP components nor any break will ever surpass 21 days between testing. A break test will consist of a 250 psi low / 5,000 psi high for 10 min each test against the connection that was broken when skidding the rig. Upon the first nipple up of the pad a full BOP test will be performed. A full BOP test will be completed prior to drilling the production liner hole sections, unless the BOP connection was not broken prior to drilling that hole section (example: drilling straight from production into production liner hole section). A break test will only be performed on operations where BLM documentation states a 5M or less BOP can be utilized. Break Tests will not be performed on Production hole sections. - Chevron requests a variance to use a FMC Technologies UH-S Multibowl wellhead, which will be run through the rig floor on surface casing. BOPE will be nippled up and tested after cementing surface casing. Subsequent tests will be performed as needed, not to exceed 30 days. The field report from FMC Technologies and BOP test information will be provided in a subsequent report at the end of the well. Please see the attached wellhead schematic. An installation manual has been placed on file with the BLM office and remains unchanged from previous submittal. All tests performed by third party. - Chevron also requests a variance to use a CoFlex hose with a metal protective covering that will be utilized between the BOP and Choke manifold. Please refer to the attached testing and specification documents. - Authorization to follow Onshore Order 2 Section B - Casing and Cementing Requirements to wait to 500 psi comprehensive strength (CS) of the tail cement slurry, for primary cement operations in both the Surface and Intermediate casing string(s). WOC time is considered the time between bumping the plug (cement in place), until beginning to drill the shoe track. This will ensure that cement will be at sufficient strength prior to performing a shoe test and drilling ahead through the next hole section.

Testing Procedure: Stack will be tested as specified in the attached testing requirements, upon NU and not to exceed 30 days. Test BOP from 250 psi to 5000 psi in Ram and 250 psi to 3500 psi in annular. BOP/BOPE will be tested by an independent service company to 250 psi low and a minimum of the high pressure indicated above. Batch drilling of the surface, intermediate, and production will take place. A full BOP test will be performed each hole section unless approval from the BLM is received otherwise. Flex choke hose will be used for all wells on the pad (see attached specs). BOP test will be conducted by a third party.

Choke Diagram Attachment:

D2.1a_BLM_5M_Choke_Manifold_Diagram_20210823122058.pdf

D2.2a_BLM_Choke_Hose_Test_Specs_and_Pressure_Test_Continental_20210823122144.pdf

BOP Diagram Attachment:

D2.1b_NM_Slim_Hole_Wellhead_6650_psi_UH_S_20210823122152.pdf

 $D2.3a_BLM_5M_Annular_10M_Rams_Stackup_and_Test_Plan_20210823122216.pdf$

Sundry_Break_Testing_and_WOC_500_psi_SND_Pad_405_20211105100233.pdf

Section 3 - Casing

Casing ID	String Type	Hole Size	Csg Size	Condition	Standard	Tapered String	Top Set MD	Bottom Set MD	Top Set TVD	Bottom Set TVD	Top Set MSL	Bottom Set MSL	Calculated casing length MD	Grade	Weight	Joint Type	Collapse SF	Burst SF	Joint SF Type	Joint SF	Body SF Type	Body SF
1	SURFACE	16	13.375	NEW	API	N	0	792	0	792	3442	2650	792	J-55	54.4	ST&C	2.13	1.43	DRY	4.07	DRY	4.07
2	INTERMED IATE	12.2 5	9.625	NEW	API	N	0	4357	0	4347	3442	-905	4357	L-80	40	BUTT	1.24	1.64	DRY	2.78	DRY	2.78
3	LINER	8.75	7.0	NEW	API	N	0	9855	0	9668	3442	-6226	9855	P- 110		OTHER - BLUE	1.63	1.15	DRY	2.39	DRY	2.39

Well Name: SND JAVELINA UNIT 9 16 P405

Well Number: 407H

Casing ID	String Type	Hole Size	Csg Size	Condition	Standard	Tapered String	Top Set MD	Bottom Set MD	Top Set TVD	Bottom Set TVD	Top Set MSL	Bottom Set MSL	Calculated casing length MD	Grade	Weight	Joint Type	Collapse SF	Burst SF	Joint SF Type	Joint SF	Body SF Type	Body SF
4	PRODUCTI ON	6.12 5	5.0	NEW	API	N	9555	10355	9555	9805	-6113	-6363	800	P- 110	_	OTHER - W513	1.39	1.1	DRY	1.32	DRY	1.32
5	PRODUCTI ON	6.12 5	4.5	NEW	API	N	10355	20672	9805	10309	-6363	-6867	10317	P- 110	II.	OTHER - W521	1.39	1.1	DRY	1.32	DRY	1.32

Casing <i>I</i>	Attachments
-----------------	-------------

Casing ID: 1	String	SURFACE
--------------	--------	---------

Inspection Document:

Spec Document:

Tapered String Spec:

Casing Design Assumptions and Worksheet(s):

D3_13.375_54.5ppf_J55_STC_20210823123505.pdf

Casing ID: 2 String INTERMEDIATE

Inspection Document:

Spec Document:

Tapered String Spec:

Casing Design Assumptions and Worksheet(s):

9.625_40.0lb_L80IC_BTC_20211105100324.pdf

Well Name: SND JAVELINA UNIT 9 16 P405 Well Number: 407H

Casing ID: 3

String

LINER

Inspection Document:

Spec Document:

Tapered String Spec:

Casing Design Assumptions and Worksheet(s):

7_29ppf_TN110SS_TSH_Blue_20211105100358.pdf

Casing ID: 4

String

PRODUCTION

Inspection Document:

Spec Document:

Tapered String Spec:

Casing Design Assumptions and Worksheet(s):

5_18ppf_P110_Flush_W513_20211105100530.pdf

String

Casing ID: 5

PRODUCTION

Inspection Document:

Spec Document:

Tapered String Spec:

Casing Design Assumptions and Worksheet(s):

4.5_11.6ppf_P110_TSH_W521_20211105100650.pdf

Section 4 - Cement

Well Name: SND JAVELINA UNIT 9 16 P405 Well Number: 407H

String Type	Lead/Tail	Stage Tool Depth	Top MD	Bottom MD	Quantity(sx)	Yield	Density	Cu Ft	Excess%	Cement type	Additives
SURFACE	Lead		0	792	0	0	0	0	0	С	NONE
SURFACE	Tail		0	792	497	1.34	14.8	667	100	С	EXTENDER, ANTIFOAM, RETARDER
INTERMEDIATE	Lead		0	3357	1051	2	13.2	2103	100	С	Extender, Antifoam, Retarder
INTERMEDIATE	Tail		3357	4357	336	1.4	13.2	470	50	CLASS C	Extender, Antifoam, Retarder
LINER	Lead		3857	8855	567	2	13.2	1127	20	CLASS C	Extender, Antifoam, Retarder, Viscosifier
LINER	Tail		8855	9855	134	1.4	14.8	188	25	С	Extender, Antifoam, Retarder, Viscosifier
PRODUCTION	Lead		9555	2067 2	711	1.84	13.2	1309	25	Class C	Extender, Antifoam, Retarder, Viscosifier

Section 5 - Circulating Medium

Mud System Type: Closed

Will an air or gas system be Used? NO

Description of the equipment for the circulating system in accordance with Onshore Order #2:

Diagram of the equipment for the circulating system in accordance with Onshore Order #2:

Describe what will be on location to control well or mitigate other conditions: A closed system will be used consisting of above ground steel tanks. All wastes accumulated during drilling operations will be contained in a portable trash cage and removed from location and deposited in an approved sanitary landfill. Sanitary wastes will be contained in a chemical portatoilet and then hauled to an approved sanitary landfill. If a reserve pit is approved, then the operation will utilize a open loop system via the permitted reserve pit and a closed system will be used consisting of above ground steel tanks All fluids and cuttings will be disposed of in accordance with New Mexico Oil Conservation Division rules and regulations. And transporting of E&P waste will follow EPA regulations and accompanying manifests.

Describe the mud monitoring system utilized: A mud test shall be performed every 24 hours after muddling up to determine, as applicable: density, viscosity, gel strength, filtration, and pH. Visual mud monitoring equipment shall be in place to detect volume changes indicating loss or gain of circulating fluid volume. When abnormal pressures are anticipated a PVT, stroke counter, flow sensor will be used to detect volume changes indicating loss or gain of circulating fluid volume in compliance with Onshore Order #2. A weighting agent and lost circulating material (LCM) will be onsite to mitigate pressure or lost circulation as hole conditions dictate.

Circulating Medium Table

Well Name: SND JAVELINA UNIT 9 16 P405 Well Number: 407H

Top Depth	Bottom Depth	Mud Type	Min Weight (lbs/gal)	Max Weight (lbs/gal)	Density (lbs/cu ft)	Gel Strength (lbs/100 sqft)	РН	Viscosity (CP)	Salinity (ppm)	Filtration (cc)	Additional Characteristics
9855	2067 2	OIL-BASED MUD	8.7	10.5							Viscosity 50-70 Filtrate 5-10
4357	9855	OTHER: WBM/SALT- STURATED	8.7	10.6							Viscosity: 26-36 Filtrate: 15-25
0	792	SPUD MUD	8.3	8.9							Viscosity: 26-36 Filtrate: 15-25
762	4357	SALT SATURATED	8.3	10.6							Viscosity: 26-36 Filtrate: 15-25

Section 6 - Test, Logging, Coring

List of production tests including testing procedures, equipment and safety measures:

Drill stem tests are not planned

The logging program will be as follows:

Type: Mudlogs Logs: 2 man mudlog Interval: Surf csg shoe through Prod hole TD Timing: While drilling or circulating

Type: LWD Logs: MWD gamma Interval: Int. and Prod. Hole Timing: While drilling

List of open and cased hole logs run in the well:

GAMMA RAY LOG, MUD LOG/GEOLOGIC LITHOLOGY LOG, MUD LOG/GEOLOGICAL LITHOLOGY LOG, DIRECTIONAL SURVEY.

Coring operation description for the well:

Conventional whole core samples are not planned; direction survey will be run - will send log(s) when run.

Section 7 - Pressure

Anticipated Bottom Hole Pressure: 5146 Anticipated Surface Pressure: 2877

Anticipated Bottom Hole Temperature(F): 150

Anticipated abnormal pressures, temperatures, or potential geologic hazards? NO

Describe:

Contingency Plans geoharzards description:

Contingency Plans geohazards

Hydrogen Sulfide drilling operations plan required? YES

Hydrogen sulfide drilling operations

Well Name: SND JAVELINA UNIT 9 16 P405 Well Number: 407H

D8.1_H2S_Contingency_Plan_20210823132430.pdf

Section 8 - Other Information

Proposed horizontal/directional/multi-lateral plan submission:

JavelinaUnit407H_Directional_20211105101428.pdf Javelina_Unit_407H_DP_20211105101433.pdf

Other proposed operations facets description:

- Authorization to use the spudder rig to spud the well and set surface casing. The drilling rig will move in less than 90 days to continue drilling operations. Rig layouts attached.
- ***Drilling plan attached contains a contingency cement program.

Other proposed operations facets attachment:

D8.2_Rig_layout_20210823132532.pdf

Operational_Best_Management_Practices_V2_20211105101522.pdf

Javelina_Unit_Pad_405_Gas_Management_Plan___NMOCD__1_20211105101531.pdf

Other Variance attachment:

Schlumberger

Javelina Unit 407H R0 mdv 22Jul21 Proposal Geodetic Report



(Def Plan)

Report Date: Client: Field: Structure / Slot: Well:

Borehole:

UWI / API#: Survey Name: Survey Date:

Survey Date:
Tort / AHD / DDI / ERD Ratio:
Coordinate Reference System:
Location Lat / Long:
Location Grid N/E Y/X:
CRS Grid Convergence Angle:
Grid Scale Factor: Version / Patch:

July 23, 2021 - 05:40 PM

Chevron NM, Eddy County (NAD 27 EZ)

Chevron Javelina Unit Pad 405 / Javelina Unit 407H Javelina Unit 407H Javelina Unit 407H

Unknown / Unknown Javelina Unit 407H R0 mdv 22Jul21

July 22, 2021 119,624 ° / 12045,553 ft / 6.461 / 1.168 NAD27 New Mexico State Plane, Eastern Zone, US Feet N 32° 14' 7.40955', W 103° 46' 47.55634' N 449795,000 ftUS, E 671130.000 ftUS 0.2952 ° 0.99994263

2.10.825.0

Survey / DLS Computation: Vertical Section Azimuth: Vertical Section Origin: 179.710 ° (Grid North) 0.000 ft, 0.000 ft TVD Reference Datum: TVD Reference Elevation:

Seabed / Ground Elevation: Magnetic Declination: Total Gravity Field Strength: Gravity Model:

Total Magnetic Field Strength: Magnetic Dip Angle: Declination Date: Magnetic Declination Model: North Reference: Grid Convergence Used:

0.2952° Total Corr Mag North->Grid North: $6.2637\ ^{\circ}$ Local Coord Referenced To:

Minimum Curvature / Lubinski KB 28ft (TBD) 3470.000 ft above MSL 3442.000 ft above MSL

6.559 ° 998.4397mgn (9.80665 Based) GARM 47700.662 nT 59.881 °

July 22, 2021 HDGM 2021 Grid North

Comments	MD (ft)	Incl (°)	Azim Grid (°)	TVD (ft)	VSEC (ft)	NS (ft)	EW (ft)	DLS (°/100ft)	Northing (ftUS)	Easting (ftUS)	Latitude Longitude (N/S ° ' ") (E/W ° ' ")
Surface	0.00	0.00	0.00	0.00	0.00	0.00	0.00	N/A	449795.00	671130.00	N 32 14 7.41 W 103 46 47.56
	100.00	0.00	35.32	100.00	0.00	0.00	0.00	0.00	449795.00	671130.00	N 32 14 7.41 W 103 46 47.56
	200.00 300.00	0.00	35.32 35.32	200.00 300.00	0.00	0.00	0.00	0.00	449795.00 449795.00	671130.00 671130.00	N 32 14 7.41 W 103 46 47.56 N 32 14 7.41 W 103 46 47.56
	400.00	0.00	35.32	400.00	0.00	0.00	0.00	0.00	449795.00	671130.00	N 32 14 7.41 W 103 46 47.56
Build 1.5°/100ft	500.00	0.00	35.32	500.00	0.00	0.00	0.00	0.00	449795.00	671130.00	N 32 14 7.41 W 103 46 47.56
Rustler (RSLR)	535.91	0.54	35.32	535.91	-0.14	0.14	0.10	1.50	449795.14	671130.10	N 32 14 7.41 W 103 46 47.56
	600.00	1.50	35.32	599.99	-1.06	1.07	0.76	1.50	449796.07	671130.76	N 32 14 7.42 W 103 46 47.55
	700.00 800.00	3.00 4.50	35.32 35.32	699.91 799.69	-4.26 -9.57	4.27 9.61	3.03 6.81	1.50 1.50	449799.27 449804.61	671133.03 671136.81	N 32 14 7.45 W 103 46 47.52 N 32 14 7.50 W 103 46 47.48
	900.00	6.00	35.32	899.27	-17.01	17.07	12.10	1.50	449812.07	671142.10	N 32 14 7.50 W 103 46 47.46 N 32 14 7.58 W 103 46 47.41
Saldo (SLDO)	908.20	6.12	35.32	907.42	-17.71	17.78	12.60	1.50	449812.78	671142.60	N 32 14 7.58 W 103 46 47.41
	1000.00	7.50	35.32	998.57	-26.57	26.66	18.89	1.50	449821.66	671148.89	N 32 14 7.67 W 103 46 47.33
	1100.00	9.00	35.32	1097.54	-38.23	38.37	27.19	1.50	449833.37	671157.19	N 32 14 7.79 W 103 46 47.24
	1200.00 1300.00	10.50 12.00	35.32 35.32	1196.09 1294.16	-52.00 -67.86	52.19 68.10	36.98 48.26	1.50 1.50	449847.18 449863.10	671166.98 671178.26	N 32 14 7.92 W 103 46 47.12 N 32 14 8.08 W 103 46 46.99
	1400.00	13.50	35.32	1391.70	-85.80	86.11	61.02	1.50	449881.10	671191.02	N 32 14 8.26 W 103 46 46.84
	1500.00	15.00	35.32	1488.62	-105.81	106.19	75.26	1.50	449901.18	671205.25	N 32 14 8.46 W 103 46 46.67
Hold	1500.30	15.00	35.32	1488.90	-105.87	106.25	75.30	1.50	449901.25	671205.30	N 32 14 8.46 W 103 46 46.67
	1600.00 1700.00	15.00 15.00	35.32 35.32	1585.21 1681.80	-126.86 -147.90	127.31 148.44	90.23 105.19	0.00	449922.31 449943.43	671220.22 671235.19	N 32 14 8.66 W 103 46 46.50 N 32 14 8.87 W 103 46 46.32
	1800.00	15.00	35.32	1778.39	-168.95	169.56	120.16	0.00	449964.55	671250.16	N 32 14 9.08 W 103 46 46.15
	1900.00	15.00	35.32	1874.98	-190.00	190.68	135.13	0.00	449985.67	671265.13	N 32 14 9.29 W 103 46 45.97
	2000.00	15.00	35.32	1971.57	-211.04	211.81	150.10	0.00	450006.79	671280.09	N 32 14 9.50 W 103 46 45.80
	2100.00	15.00	35.32	2068.16	-232.09	232.93	165.07	0.00	450027.91	671295.06	N 32 14 9.71 W 103 46 45.62
	2200.00 2300.00	15.00 15.00	35.32 35.32	2164.75 2261.34	-253.14 -274.18	254.05 275.17	180.04 195.01	0.00	450049.04 450070.16	671310.03 671325.00	N 32 14 9.91 W 103 46 45.45 N 32 14 10.12 W 103 46 45.27
	2400.00	15.00	35.32	2357.93	-295.23	296.30	209.98	0.00	450091.28	671339.97	N 32 14 10.33 W 103 46 45.09
	2500.00	15.00	35.32	2454.52	-316.28	317.42	224.95	0.00	450112.40	671354.94	N 32 14 10.54 W 103 46 44.92
	2600.00	15.00	35.32	2551.11	-337.32	338.54	239.92	0.00	450133.52	671369.91	N 32 14 10.75 W 103 46 44.74
	2700.00 2800.00	15.00 15.00	35.32 35.32	2647.70 2744.29	-358.37 -379.42	359.67 380.79	254.89 269.86	0.00	450154.64 450175.77	671384.87 671399.84	N 32 14 10.96 W 103 46 44.57 N 32 14 11.16 W 103 46 44.39
Castile (CSTL)	2827.64	15.00	35.32	2770.99	-379.42	386.63	274.00	0.00	450175.77	671403.98	N 32 14 11.16 W 103 46 44.39 N 32 14 11.22 W 103 46 44.34
()	2900.00	15.00	35.32	2840.88	-400.46	401.91	284.83	0.00	450196.89	671414.81	N 32 14 11.37 W 103 46 44.22
	3000.00	15.00	35.32	2937.47	-421.51	423.03	299.80	0.00	450218.01	671429.78	N 32 14 11.58 W 103 46 44.04
	3100.00 3200.00	15.00 15.00	35.32 35.32	3034.07 3130.66	-442.56 -463.61	444.16 465.28	314.77 329.74	0.00	450239.13 450260.25	671444.75 671459.72	N 32 14 11.79 W 103 46 43.87 N 32 14 12.00 W 103 46 43.69
	3300.00	15.00	35.32	3227.25	-484.65	486.40	344.71	0.00	450280.25	671474.68	N 32 14 12.20 W 103 46 43.69 N 32 14 12.21 W 103 46 43.51
	3400.00	15.00	35.32	3323.84	-505.70	507.53	359.67	0.00	450302.50	671489.65	N 32 14 12.41 W 103 46 43.34
	3500.00	15.00	35.32	3420.43	-526.75	528.65	374.64	0.00	450323.62	671504.62	N 32 14 12.62 W 103 46 43.16
	3600.00	15.00	35.32	3517.02	-547.79	549.77	389.61	0.00	450344.74	671519.59	N 32 14 12.83 W 103 46 42.99 N 32 14 13.04 W 103 46 42.81
	3700.00 3800.00	15.00 15.00	35.32 35.32	3613.61 3710.20	-568.84 -589.89	570.89 592.02	404.58 419.55	0.00	450365.86 450386.98	671534.56 671549.53	N 32 14 13.04 W 103 46 42.81 N 32 14 13.25 W 103 46 42.64
	3900.00	15.00	35.32	3806.79	-610.93	613.14	434.52	0.00	450408.10	671564.50	N 32 14 13.45 W 103 46 42.46
	4000.00	15.00	35.32	3903.38	-631.98	634.26	449.49	0.00	450429.23	671579.46	N 32 14 13.66 W 103 46 42.29
	4100.00	15.00	35.32	3999.97	-653.03	655.39	464.46	0.00	450450.35	671594.43	N 32 14 13.87 W 103 46 42.11
	4200.00 4300.00	15.00 15.00	35.32 35.32	4096.56 4193.15	-674.07 -695.12	676.51 697.63	479.43 494.40	0.00	450471.47 450492.59	671609.40 671624.37	N 32 14 14.08 W 103 46 41.93 N 32 14 14.29 W 103 46 41.76
	4400.00	15.00	35.32	4289.74	-716.17	718.75	509.37	0.00	450513.71	671639.34	N 32 14 14.50 W 103 46 41.58
Lamar (LMAR)	4459.21	15.00	35.32	4346.93	-728.63	731.26	518.23	0.00	450526.22	671648.20	N 32 14 14.62 W 103 46 41.48
Bell Canyon (BLCN)	4466.19	15.00	35.32	4353.68	-730.10	732.74	519.28	0.00	450527.69	671649.25	N 32 14 14.63 W 103 46 41.47
	4500.00 4600.00	15.00 15.00	35.32 35.32	4386.33 4482.92	-737.21 -758.26	739.88 761.00	524.34 539.31	0.00	450534.83 450555.96	671654.31 671669.28	N 32 14 14.70 W 103 46 41.41 N 32 14 14.91 W 103 46 41.23
	4700.00	15.00	35.32	4579.51	-779.31	782.12	554.28	0.00	450555.96	671684.24	N 32 14 15.12 W 103 46 41.06
	4800.00	15.00	35.32	4676.11	-800.36	803.25	569.25	0.00	450598.20	671699.21	N 32 14 15.33 W 103 46 40.88
	4900.00	15.00	35.32	4772.70	-821.40	824.37	584.22	0.00	450619.32	671714.18	N 32 14 15.54 W 103 46 40.71
	5000.00	15.00	35.32	4869.29	-842.45	845.49	599.19	0.00	450640.44	671729.15	N 32 14 15.75 W 103 46 40.53
	5100.00 5200.00	15.00 15.00	35.32 35.32	4965.88 5062.47	-863.50 -884.54	866.62 887.74	614.16 629.12	0.00	450661.56 450682.69	671744.12 671759.09	N 32 14 15.95 W 103 46 40.35 N 32 14 16.16 W 103 46 40.18
	5300.00	15.00	35.32	5159.06	-905.59	908.86	644.09	0.00	450703.81	671774.06	N 32 14 16.37 W 103 46 40.00
Cherry Canyon (CRCN)	5397.11	15.00	35.32	5252.86	-926.03	929.37	658.63	0.00	450724.32	671788.59	N 32 14 16.57 W 103 46 39.83
	5400.00	15.00	35.32	5255.65	-926.64	929.98	659.06	0.00	450724.93	671789.02	N 32 14 16.58 W 103 46 39.83
	5500.00 5600.00	15.00 15.00	35.32 35.32	5352.24 5448.83	-947.68 -968.73	951.11 972.23	674.03 689.00	0.00	450746.05 450767.17	671803.99 671818.96	N 32 14 16.79 W 103 46 39.65 N 32 14 16.99 W 103 46 39.48
	5700.00	15.00	35.32	5545.42	-989.78	993.35	703.97	0.00	450788.29	671833.93	N 32 14 17.20 W 103 46 39.30
	5800.00	15.00	35.32	5642.01	-1010.82	1014.48	718.94	0.00	450809.42	671848.90	N 32 14 17.41 W 103 46 39.13
	5900.00	15.00	35.32	5738.60	-1031.87	1035.60	733.91	0.00	450830.54	671863.87	N 32 14 17.62 W 103 46 38.95
D 7504006	6000.00 6002.14	15.00 15.00	35.32 35.32	5835.19	-1052.92	1056.72 1057.17	748.88 749.20	0.00	450851.66 450852.11	671878.84 671879.16	N 32 14 17.83 W 103 46 38.77 N 32 14 17.83 W 103 46 38.77
Drop .75°/100ft	6100.00	15.00 14.27	35.32 35.32	5837.26 5931.94	-1053.37 -1073.47	1057.17 1077.35	749.20 763.50	0.00	450852.11 450872.29	671879.16	N 32 14 17.83 W 103 46 38.77 N 32 14 18.03 W 103 46 38.60
	6200.00	13.52	35.32	6029.02	-1092.99	1096.94	777.38	0.75	450891.88	671907.34	N 32 14 18.22 W 103 46 38.44
	6300.00	12.77	35.32	6126.39	-1111.48	1115.50	790.53	0.75	450910.43	671920.49	N 32 14 18.41 W 103 46 38.29
	6400.00	12.02	35.32	6224.06	-1128.93	1133.01	802.95	0.75	450927.94	671932.90	N 32 14 18.58 W 103 46 38.14
	6500.00 6600.00	11.27 10.52	35.32 35.32	6322.00 6420.20	-1145.34 -1160.71	1149.48 1164.90	814.62 825.55	0.75 0.75	450944.41 450959.83	671944.57 671955.50	N 32 14 18.74 W 103 46 38.00 N 32 14 18.89 W 103 46 37.88
Brushy Canyon (BCN)	6681.27	9.91	35.32	6500.18	-1172.43	1176.66	833.88	0.75	450959.83	671963.83	N 32 14 19.01 W 103 46 37.78
y y - 1 y	6700.00	9.77	35.32	6518.64	-1175.03	1179.27	835.73	0.75	450974.20	671965.68	N 32 14 19.04 W 103 46 37.76
	6800.00	9.02	35.32	6617.29	-1188.30	1192.59	845.17	0.75	450987.52	671975.12	N 32 14 19.17 W 103 46 37.65
	6900.00 7000.00	8.27 7.52	35.32 35.32	6716.16 6815.21	-1200.52 -1211.69	1204.86 1216.07	853.86 861.80	0.75 0.75	450999.79 451010.99	671983.81	N 32 14 19.29 W 103 46 37.54 N 32 14 19.40 W 103 46 37.45
	7000.00	1.52	33.32	0013.21	-1211.03	12.10.07	001.00	0.73	-01010.33	01 1331.73	52 17 15.70 W 105 40 57.45

...Javelina Unit 407H\Javelina Unit 407H\Javelina Unit 407H R0 mdv 22Jul21

1. 1. 1. 1. 1. 1. 1. 1.	Comments	MD (ft)	Incl (°)	Azim Grid (°)	TVD (ft)	VSEC (ft)	NS (ft)	EW (ft)	DLS (°/100ft)	Northing (ftUS)	Easting Latitude Longitude (ftUS) (N/S ° ' ") (E/W ° ' ")
1	-	7100.00	6.77	35.32	6914.43	-1221.80	1226.21	869.00	0.75	451021.14	671998.94 N 32 14 19.50 W 103 46 37.37
. 1900											
1982 1982											
Part											
The Property of the Property o											
Many Many Many Many Many Many Many Many		7800.00	1.52	35.32	7612.35	-1262.92	1267.49	898.24	0.75	451062.41	672028.19 N 32 14 19.91 W 103 46 37.02
March Marc											
March Marc	Hold										
March Marc											
See See New Anterly (A)											
Separa Andrew (Ambre) March Marc	Bone Spring (BSGL)	8390.27	0.00	35.32	8202.60	-1265.11	1269.68	899.80	0.00	451064.60	672029.75 N 32 14 19.93 W 103 46 37.00
Basel	Unner Avalon (AVM)										
March Marc	oppor rivaion (rivin)						1269.68				
March Marc											
Camer Anaber (ALL) Fig. 1. 1. 1. 1. 1. 1. 1. 1. 1. 1. 1. 1. 1.											
1000 100	Lower Avaion (AVL)										
		9100.00		35.32		-1265.11	1269.68	899.80		451064.60	
The fire the firm 1960 100 5.22 2012 165 11 150 10											
Second Prival Prival Second Prival Priva		9400.00	0.00	35.32	9212.33	-1265.11	1269.68	899.80	0.00	451064.60	672029.75 N 32 14 19.93 W 103 46 37.00
Part Rams Spenty Lawer (PR)	First Bone Spring Upper (FBS)										
STORON 1900											
Design 1900 100	First Bone Spring Lower (FBL)	9698.46	0.00	35.32	9510.79	-1265.11	1269.68	899.80		451064.60	672029.75 N 32 14 19.93 W 103 46 37.00
Build 1970 965-72 0.00 5.5 966 00 175 00 126-61 106-60 966 00 400 400 600 500 7											
	Build 10°/100ft	9855.73	0.00	35.32	9668.06	-1265.11	1269.68	899.80	0.00	451064.60	672029.75 N 32 14 19.93 W 103 46 37.00
Second approximate Spany (apper (SEU) 1931-31 (7.70) (7.70) (984.72) (7.27.67) (141.76) (89.85) (10.00) (40.00) (40.00) (7.00) (7.27.67) (7.70											
Dame Spring 2 Target 2 (1910.00) 24-43 (77.70 (1900.00) 1-213.02 (77.00) 27.00 (1910.00) 27.00	Second Bone Spring Upper (SBU)										
Sepang	FTP Cross										
1000000 44-54 777.70 1000013 -101013 105004 00005 1000 4000013 570000 10 24 148.31 10004 4000013 1000000 1000000 1000000 1000000 1000000 1000000 1000000 1000000 10000000 100000000	Bone Spring 2 Target 2										
1000,000 54-24 179.70 10134.09 -1025-46 1030.04 991.05 10.00 45072-399 82 14.77.26 V130-257.00 10.00 45072-399 10.00											
1,000,000 74-48 179.70 10218-98 -96.597 883.55 981.88 10,00 405947-58 872.94 15.70 10.04 4.50 47.70 10.04 4.50 47.70 10.04 4.50 47.70 10.04 4.50 47.70 10.04 4.50 47.70 10.04 4.50 47.70 10.04 4.50 47.70 10.04 4.50 47.70 47.											
Lednig Point 1970 64-48 173 70 10228-31 7-87 73 792-37 80-28 10.00 446447-38 872-14 1-48 1971-44 34 37 20											
Lending Peint											
1900.00 1900.00 179.70 1002424 -547.88 559.46 200.4 4094743 872.04 N 22 14 12.84 N 193.45 N 23 14 12.84 N 193.45 N 1	Landing Point	10751.72	89.60	179.70	10241.00	-696.16	700.73	902.76	10.00	450495.69	672032.71 N 32 14 14.30 W 103 46 37.00
1900.00 88.00 1797.07 10024.27 4-47.99 469.47 99.06.00 00 450274.74 97334.00 N 241.18.84 V103.49.37.00 1100.00 1100.00 1003.44 4 347.29 150.44 90.00 1003.44 1100.00 1003.44 1100.00 1003.44 1100.00 1003.44 1100.00 1003.44 1100.00 1003.44 1100.00 1003.44 1100.00 1003.00 1797.07 1004.45 4 1-47.89 150.48 150.00 14097.47 1000.00 1003.40 1100.00 1100.00 1170.00 1004.53 1 1000.00 1170.0											
1200.00 86.00 1797.00 1004448 -247.98 282.48 960.10 0.00 450047.69 672055.60 N 24 8.89 1703.067 1004489 147.00 1004497 147.00 147.0											
110000 179.00 179.00 179.00 10244.64 -147.19 152.48 906.62 0.00 44997.47 1720.057 N 2 14 8.97 1024.52 1024.53 1224.54 1024.57 1024.53 1024.53 1224.54 1024.57 1024.53 1024.5											
1500.00 88.60 178.70 10246.23 152.10 -47.51 90.66 0.00 4497.74 97206.61 N 2 14 6.89 \ \tag{9.01} \ 43.70 \ \tag{9.01} \ 43.70 \ \tag{9.01} \ 13.00 \ 13.00 13.00 \ 13.											
1800.00 98.00 178.70 10264.93 12-10 1-147.51 997.18 0.00 449847.50 67207.76 N. 3.2 14 5.50 W 1034.937.00 179.70 10264.93 32.2 10 2.47.50 90.770 0.00 449847.52 67203.76 N. 3.2 14 5.50 W 1034.937.00 179.70 10263.33 32.2 19 2.47.50 90.272 0.00 44947.22 67203.77 N. 3.2 14 3.52 W 1104.937.00 1206.00 179.70 10263.33 32.2 19 2.47.60 90.272 0.00 44947.55 67203.77 N. 3.2 14 1.52 W 1104.937.00 1206.00 179.70 1025.01 179.70 10											
1700.00 89.00 179.70 10247.63 322.10 2.47.50 907.70 10.00 44847.55 87.2738.17 N 21 432.8 W 103.48 270.00 141.00 141.00 141.00 141.00 179.70 10248.03 32.00 447.60 908.22 0.00 44847.55 87.2738.17 N 21 43.28 W 103.48 270.00 141.0										449747.49	
1900.00 88.60 173.70 10249.03 452.09 -447.49 969.72 0.00 448247.51 67208.21 N. 21 1.98 W10.46 870.00 1210.00 88.60 173.70 1025.13 1752.08 -474.49 969.73 0.00 448247.53 67208.21 N. 21 1.98 W10.46 870.00 1210.00 1210.00 88.60 173.70 1025.13 1752.08 -474.49 969.73 0.00 448247.53 67208.21 N. 21 1.98 W10.46 870.00 1210.00				179.70	10247.63	252.10	-247.50	907.70		449547.51	672037.65 N 32 14 4.91 W 103 46 37.00
1200000											
12200.00		12000.00	89.60	179.70	10249.73	552.09	-547.49	909.27	0.00	449247.54	672039.21 N 32 14 1.95 W 103 46 37.00
1200000											
12500 0		12300.00	89.60	179.70	10251.83	852.08	-847.48	910.83	0.00	448947.57	672040.78 N 32 13 58.98 W 103 46 37.00
12600.00 88.60 179.70 10253.92 1152.07 -1147.47 912.39 0.00 448947.60 672042.84 N 32.13.60.07 1400.00 12600.00 88.60 179.70 10255.92 1352.07 -1347.46 913.43 0.00 448947.62 672042.86 N 32.13.60.07 1400.00 12600.00 88.60 179.70 10255.92 1352.07 -1347.46 913.45 0.00 448947.62 672043.89 N 32.13.54.03 W103.46.70.00 1300.00 88.60 179.70 10255.62 1352.07 1447.46 913.45 0.00 448947.66 672043.94 N 32.13.54.03 W103.46.70.00 1300.00 88.60 179.70 10255.62 1552.06 -1547.46 913.40 0.00 448947.66 672043.94 N 32.13.54.03 W103.46.70.00 1300.00 88.60 179.70 10255.72 1552.06 -1547.46 915.00 0.00 448947.66 672044.94 N 32.13.52.05 W103.46.70.00 1300.00 88.60 179.70 10258.22 1852.06 -1547.46 915.00 0.00 448947.67 672044.94 N 32.13.52.05 W103.46.70.00 1300.00 88.60 179.70 10258.22 1852.06 -1547.46 915.00 0.00 444947.67 672045.98 N 32.13.40.00 W103.46.70.00 1300.00 88.60 179.70 10258.22 1852.06 -1547.44 916.04 0.00 4447947.67 672045.80 N 32.13.40.00 W103.46.70.00 13500.00 88.60 179.70 10268.92 1852.05 -1547.44 917.08 0.00 4447947.67 672045.90 N 32.13.40.00 W103.46.70.00 13500.00 88.60 179.70 10268.91 22.252.05 -2247.43 917.08 0.00 4447947.69 672045.91 N 32.13.40.00 W103.46.70.00 13500.00 88.60 179.70 10268.91 22.252.05 -2247.43 917.08 0.00 4447947.69 672045.91 N 32.13.45.10 W103.46.70.00 13500.00 88.60 179.70 10268.91 22.252.05 -2247.43 918.12 0.00 4447947.78 672045.91 N 32.13.45.11 W103.46.70.00 13500.00 88.60 179.70 10268.91 22.252.05 -2247.43 918.60 0.00 4447947.78 672045.91 N 32.13.45.11 W103.46.70.00 14000.00 88.60 179.70 10268.91 22.252.05 -2247.43 918.60 0.00 4447947.78 672045.91 N 32.13.45.11 W103.46.70.00 14000.00 88.60 179.70 10268.91 22.252.05 -2247.43 918.60 0.00 4447947.77 672045.91 N 32.13.45.11 W103.46.70.00 14000.00 88.60 179.70 10268.91 22.252.05 -2247.43 918.60 0.00 4447947.77 672045.91 N 32.13.45.11 W103.46.70.00 14000.00 88.60 179.70 10268.91 22.252.05 -2247.43 918.60 0.00 4447947.77 672045.91 N 32.13.45.11 W103.46.70.00 14000.00 88.60 179.70 10268.91 22.252.05 -2247.43 918.00 0.00 4447947.77 672045.91 N 32.13.45.1											
12800.00 89.00 179.70 10255.32 1332.07 -1347.48 973.43 0.00 44847.62 67204.38 N. 32 134.03 W 103.46 37.00 13000.00 89.00 179.70 10256.62 1552.06 -1547.48 971.48 0.00 448347.64 67204.42 N. 32 135.05 W 103.46 37.00 13000.00 89.00 179.70 10257.42 1552.06 -1547.45 971.50 0.00 448347.66 67204.58 N. 32 135.05 W 103.46 37.00 13200.00 89.00 179.70 10258.42 1752.06 -1747.45 971.52 0.00 448347.66 67204.58 N. 32 135.00 W 103.46 37.00 13000.00 89.00 179.70 10258.42 1952.05 -1947.44 971.55 0.00 44747.67 67204.59 N. 32 134.09 W 103.46 37.00 13000.00 89.00 179.70 10259.52 1952.05 -1947.44 971.50 0.00 44774.76 67204.59 N. 32 134.69 W 103.46 37.00 13000.00 89.00 179.70 10250.21 0.252.05 -2147.43 971.50 0.00 44774.76 67204.59 N. 32 134.61 W 103.46 37.00 13000.00 89.00 179.70 10250.21 0.252.05 -2147.43 971.50 0.00 44767.67 67204.55 N. 32 134.61 W 103.46 37.00 13000.00 89.00 179.70 10250.21 0.252.05 -2147.43 971.50 0.00 44767.67 67204.50 N. 32 134.61 W 103.46 37.00 13000.00 89.00 179.70 10250.21 0.252.05 -2247.43 971.50 0.00 44767.75 67204.50 N. 32 134.61 W 103.46 37.00 13000.00 89.00 179.70 10250.21 0.252.05 0.252.0		12600.00	89.60	179.70	10253.92	1152.07	-1147.47	912.39	0.00	448647.60	672042.34 N 32 13 56.01 W 103 46 37.00
12900.00 88.60 178.70 10256.02 1452.07 -1447.46 913.95 0.00 448947.83 672043.09 N 2218 53.04 W 103 46 97.00 1310.00 88.60 178.70 10256.72 1652.06 -1647.45 915.00 0.00 448947.85 672043.49 N 2218 53.05 W 103 46 97.00 13200.00 88.60 178.70 10258.12 1652.06 -1647.45 915.00 0.00 448047.85 672043.49 N 2218 50.05 W 103 46 97.00 13200.00 88.60 178.70 10258.82 1852.06 -1847.44 916.04 0.00 447947.67 672043.49 N 2218 50.00 W 103 46 97.00 13400.00 88.60 178.70 10258.82 1852.05 -1847.44 916.04 0.00 447947.67 672043.69 N 3218 50.07 W 103 46 97.00 13400.00 88.60 178.70 10258.22 1852.05 -2647.44 917.04 0.00 447947.67 672043.69 N 3218 50.00 W 103 46 97.00 13400.00 88.60 178.70 10258.22 1852.05 -2647.44 917.04 0.00 447947.67 672043.69 N 3218 40.00 W 103 46 97.00 13400.00 88.60 178.70 10258.22 12252.05 92.04 4.04 917.04 0.00 447947.77 672048.00 N 3218 40.00 13400.00 88.60 178.70 10258.21 2252.05 92.04 4.04 47.44 917.04 0.00 447947.70 672048.00 N 3218 40.00 13400.00 88.60 178.70 10258.21 2252.05 92.04 4.24 4.2 918.60 0.00 447447.71 67204.69 N 3218 41.30 W 103 46 97.00 13800.00 88.60 178.70 10258.31 2252.04 22547.43 918.64 0.00 447447.71 67204.69 N 3218 41.30 W 103 46 97.00 13800.00 88.60 178.70 10258.31 2552.04 22547.42 918.68 0.00 447247.73 67204.68 N 3218 40.00 147047.75 67204.69 N 3218 41.00 W 103 46 97.00 14000.00 88.60 178.70 10268.51 2552.03 4247.42 918.68 0.00 447247.73 67204.68 N 3218 41.00 W 103 46 97.00 14000.00 88.60 178.70 10268.51 2552.03 4247.42 918.68 0.00 447247.73 67204.68 N 3218 41.00 W 103 46 97.00 14000.00 88.60 178.70 10264.51 2552.03 4247.42 918.68 0.00 447247.73 67204.68 N 3218 40.00 W 103 46 97.00 14000.00 88.60 178.70 10264.51 2552.03 4247.41 920.73 0.00 447047.75 67206.05 N 3218 41.10 W 103 46 97.00 14000.00 88.60 178.70 10265.51 2552.03 4247.41 920.73 0.00 447047.75 67206.05 N 3218 41.10 W 103 46 97.00 14000.00 88.60 178.70 10265.51 2552.03 4247.41 920.73 0.00 447047.75 67206.05 N 3218 40.00 W 103 46 97.00 14000.00 88.60 178.70 10265.51 2552.03 3252.04 4247.41 920.73 0.00 447047.75 67206.05 N 3218 40.00											
13100.00											
13200.00 88.60 179.70 10258.12 1752.06 1747.45 915.52 0.00 446047.66 67204.54 N 2213 50.07 W 103 46 37.00 1350.00 88.60 179.70 10258.52 1852.05 1947.44 916.66 0.00 447497.67 672045.98 N 2213 49.08 W 103 46 37.00 1350.00 88.60 179.70 10258.52 1952.05 1947.44 917.08 0.00 447497.68 672045.05 N 2213 49.08 W 103 46 37.00 1350.00 88.60 179.70 10260.91 2152.05 2417.43 917.60 0.00 447647.69 672047.05 N 2213 47.10 W 103 46 37.00 1370.00 88.60 179.70 10260.91 2152.05 2417.43 918.12 0.00 447647.69 672045.05 N 2213 47.10 W 103 46 37.00 1370.00 88.60 179.70 10262.91 2352.04 2347.43 918.12 0.00 447647.71 672045.69 N 2213 45.12 W 103 46 37.00 13800.00 88.60 179.70 10262.31 2352.04 2347.43 918.12 0.00 447647.71 672045.69 N 2213 45.12 W 103 46 37.00 13800.00 88.60 179.70 10262.31 2352.04 2347.43 918.12 0.00 447647.71 672045.69 N 2213 45.12 W 103 46 37.00 1400.00 88.60 179.70 10263.71 2552.04 2347.42 919.68 0.00 447747.77 672045.69 N 2213 45.12 W 103 46 37.00 14100.00 88.60 179.70 10263.71 2552.04 2347.44 920.21 0.00 447747.77 672045.60 N 2213 41.12 W 103 46 37.00 1420.00 88.60 179.70 10265.11 2752.03 2747.41 920.21 0.00 447747.77 67205.01 N 2213 41.12 W 103 46 37.00 14500.00 88.60 179.70 10265.11 2752.03 2747.41 920.21 0.00 447747.77 67205.01 N 2213 41.12 W 103 46 37.00 14500.00 88.60 179.70 10265.11 2952.03 2347.39 922.31 0.00 446947.77 67205.01 N 2213 91.12 W 103 46 37.00 14500.00 88.60 179.70 10265.11 2952.03 2347.39 922.31 0.00 446947.76 67205.02 N 2213 91.31 91.00											
13300.00 88.60 179.70 10258.52 1852.06 1-1947.44 916.66 0.00 447947.67 672045.59 N. 32 13 4,00 W 103 46 37.00 13500.00 88.60 179.70 10258.52 1852.06 12047.44 916.66 0.00 447747.76 672045.50 N. 32 13 4,00 W 103 46 37.00 13500.00 88.60 179.70 10260.91 2152.05 2247.43 917.80 0.00 447647.76 672045.50 N. 32 13 4,61 W 103 46 37.00 13500.00 88.60 179.70 10261.61 2252.05 2247.43 918.12 0.00 447647.76 672045.50 N. 32 13 4,61 W 103 46 37.00 13500.00 88.60 179.70 10261.61 2252.05 2247.43 918.12 0.00 447647.70 672045.50 N. 32 13 4,61 W 103 46 37.00 13500.00 88.60 179.70 10263.01 2452.04 2247.43 918.64 0.00 447447.71 672045.10 N. 32 13 4,61 W 103 46 37.00 14000.00 88.60 179.70 10263.01 2452.04 2247.42 919.6 0.00 447447.71 672045.10 N. 32 13 4,61 W 103 46 37.00 14000.00 88.60 179.70 10263.01 2452.04 2247.43 918.64 0.00 447447.71 672045.10 N. 32 13 4,61 W 103 46 37.00 14200.00 88.60 179.70 10263.01 2452.04 2247.43 919.6 0.00 447447.71 672045.10 N. 32 13 4,14 W 103 46 37.00 14200.00 88.60 179.70 10263.11 2752.04 2247.41 92.01 0.00 447447.74 67205.10 N. 32 13 4,14 W 103 46 37.00 14200.00 88.60 179.70 10263.11 2752.04 2247.41 92.01 0.00 447447.74 67205.10 N. 32 13 4,14 W 103 46 37.00 14200.00 88.60 179.70 10263.11 2752.04 2247.41 92.01 0.00 447047.75 672048.61 N. 32 13 4,14 W 103 46 37.00 14200.00 88.60 179.70 10265.11 2752.03 23 2247.41 92.01 0.00 447047.75 67205.10 N. 32 13 4,11 W 103 46 37.00 14000.00 88.60 179.70 10265.11 2852.03 2247.41 92.01 0.00 446947.76 67205.10 N. 32 13 4,11 W 103 46 37.00 14000.00 88.60 179.70 10267.20 3152.03 352.00 3247.40 92.17 0.00 446947.76 67205.10 N. 32 13 3,13 W 103 46 37.00 14000.00 88.60 179.70 10267.20 3152.03 352.00 3352.02 3247.41 92.01 0.00 446947.60 67205.12 N. 32 13 3,13 E. W 103 46 37.00 14000.00 88.60 179.70 10267.20 3152.00 3352.02 3447.40 92.17 0.00 446947.80 67205.20 N. 32 13 3,22 W 103 46 37.00 14000.00 88.60 179.70 10267.20 3152.00 3352.02 3447.40 92.17 0.00 446947.80 67205.20 N. 32 13 3,22 W 103 46 37.00 14000.00 88.60 179.70 10267.20 3152.20 31 352.20 W 103 453.70 14000.00 446											
1,500,00		13300.00	89.60	179.70	10258.82	1852.06	-1847.44	916.04	0.00	447947.67	672045.98 N 32 13 49.08 W 103 46 37.00
13900.00											
13800.00 89.60 179.70 10263.01 2352.04 -2347.43 918.64 0.00 447447.71 67204.59 N 321 344.13 W 1034 637.00 1400.00 89.60 179.70 10263.01 2552.04 -2447.42 919.68 0.00 447247.73 67204.81 N 321 34.14 W 1034 637.00 1400.00 89.60 179.70 10263.11 2552.04 -2547.41 920.21 0.00 447247.73 67204.81 N 321 34.14 W 1034 637.00 14200.00 89.60 179.70 10265.11 275.20 -2247.41 920.27 0.00 447047.75 67205.07 N 321 34.17 W 1034 637.00 14200.00 89.60 179.70 10265.11 275.20 -2247.41 920.27 0.00 447047.75 67205.07 N 321 34.01 W 1034 637.00 14400.00 89.60 179.70 10265.81 2852.03 -2847.40 921.77 0.00 446947.75 67205.07 N 321 34.01 W 1034 637.00 14400.00 89.60 179.70 10266.51 2852.03 -2847.40 921.77 0.00 446947.76 67205.23 N 321 33.91 W 1034 637.00 14400.00 89.60 179.70 10266.51 2852.03 -2847.40 921.77 0.00 446947.77 67205.17 N 321 33.91 W 1034 637.00 14400.00 89.60 179.70 10267.80 3052.03 -3047.40 922.29 0.00 446747.78 67205.23 N 321 33.92 W 1034 637.00 14400.00 89.60 179.70 10267.80 3052.03 -3047.40 922.29 0.00 446947.78 67205.25 N 321 33.22 W 1034 637.00 14400.00 89.60 179.70 10267.80 3052.02 -3247.39 923.33 0.00 446947.80 67205.25 N 321 33.22 W 1034 637.00 14400.00 89.60 179.70 10269.30 325.02 -3247.39 923.33 0.00 446947.80 67205.28 N 321 33.22 W 1034 637.00 14900.00 89.60 179.70 10269.30 3352.02 -3347.39 923.35 0.00 446947.81 67205.38 N 321 33.22 W 1034 637.00 14900.00 89.60 179.70 10270.70 3452.02 -3447.38 924.37 0.00 446447.81 67205.38 N 321 33.22 W 1034 637.00 14900.00 89.60 179.70 10270.70 3452.02 -3447.38 924.87 0.00 446447.81 67205.58 N 321 33.22 W 1034 637.00 14900.00 89.60 179.70 10270.70 3452.02 -3447.38 924.89 0.00 446447.81 67205.58 N 321 33.22 W 1034 637.00 14900.00 89.60 179.70 10271.00 3452.02 -3447.38 924.89 0.00 446447.81 67205.58 N 321 33.22 W 1034 637.00 14900.00 89.60 179.70 10271.00 3452.02 -3447.38 924.89 0.00 446447.81 67205.58 N 321 33.22 W 1034 637.00 14900.00 89.60 179.70 10271.00 3452.02 -3447.38 924.89 0.00 446447.81 67205.58 N 321 33.22 W 1034 637.00 14900.00 89.60 179.70 10271.00 3452.01 3862.01 -3447.35		13600.00	89.60	179.70	10260.91	2152.05	-2147.43	917.60	0.00	447647.69	672047.55 N 32 13 46.11 W 103 46 37.00
13900 88.60 179.70 10263.01 2452.04 -2447.42 919.16 0.00 447247.72 672049.11 N 3 21 34.14 W 103.46 37.00 1400.00 88.60 179.70 10263.71 2552.04 -2547.41 920.21 0.00 44747.74 672050.15 N 3 21 341.17 W 103.46 37.00 1400.00 88.60 179.70 10264.41 2652.04 -2547.41 920.73 0.00 447047.75 672050.67 N 3 21 341.17 W 103.46 37.00 1400.00 88.60 179.70 10265.51 2852.03 -2547.41 921.25 0.00 446847.76 672051.19 N 3 21 38.19 W 103.46 37.00 1400.00 88.60 179.70 10265.51 2852.03 -2547.40 921.77 0.00 446847.76 672051.19 N 3 21 38.19 W 103.46 37.00 1400.00 89.60 179.70 10265.51 2852.03 -2947.40 921.77 0.00 446847.76 672051.71 N 3 21 38.20 W 103.46 37.00 1400.00 89.60 179.70 10267.90 3152.03 -3447.39 922.81 0.00 446647.78 672052.27 N 3 21 37.21 W 103.46 37.00 1400.00 89.60 179.70 10268.69 3352.02 -3347.39 923.33 0.00 446647.80 672052.36 N 3 21 33.22 W 103.46 37.00 1400.00 89.60 179.70 10268.90 3352.02 -3347.39 923.35 0.00 446647.80 672053.80 N 3 21 33.22 W 103.46 37.00 1400.00 89.60 179.70 10270.70 3552.02 -3347.39 923.35 0.00 446647.81 672053.80 N 3 21 33.22 W 103.46 37.00 1500.00 89.60 179.70 10270.70 3552.02 -3347.39 923.35 0.00 446647.81 672053.80 N 3 21 33.22 W 103.46 37.00 1500.00 89.60 179.70 10272.10 3752.01 -3747.37 925.41 0.00 446647.81 672055.36 N 3 21 33.22 W 103.46 37.00 1500.00 89.60 179.70 10272.10 3752.01 -3747.37 925.41 0.00 446647.81 672055.88 N 3 21 33.02 W 103.46 37.00 446647.81 672055.88 N 3 21 33.02 W 103.46 37.00 446647.81 672055.88 N 3 21 33.02 W 103.46 37.00 446647.81 672055.88 N 3 21 33.02 W 103.46 37.00 446647.81 672055.88 N 3 21 33.02 W 103.46 37.00 446647.81 672055.88 N 3 21 33.02 W 103.46 37.00 446647.81 672055.88 N 3 21 33.02 W 103.46 37.00 446647											
14100.00 89.60 179.70 10268.41 255.24 -2647.41 920.21 0.00 447147.74 672050.15 N 21 34 1.17 W 103 46 37.00 1420.00 14300.00 89.60 179.70 10268.51 255.23 -2247.41 921.25 0.00 446947.75 67205.17 N 32 13 40.18 W 103 46 37.00 1400.00 89.60 179.70 10268.51 255.23 -2247.40 921.27 0.00 446947.76 67205.17 N 32 13 38.20 W 103 46 37.00 1400.00 89.60 179.70 10267.90 3152.03 -3047.40 922.29 0.00 446747.78 67205.23 N 32 13 37.21 W 103 46 37.00 1400.00 89.60 179.70 10267.90 3152.03 -3147.39 922.81 0.00 446647.79 67205.27 N 32 13 36.22 W 103 46 37.00 1400.00 89.60 179.70 10268.90 3352.02 -3347.39 923.83 0.00 446647.80 67205.28 N 32 13 352.20 W 103 46 37.00 1400.00 89.60 179.70 10269.30 3352.02 -3347.39 923.85 0.00 446447.81 67205.32 N 32 13 36.22 W 103 46 37.00 1400.00 89.60 179.70 10270.00 3452.02 -3347.39 923.85 0.00 446447.81 67205.32 N 32 13 36.22 W 103 46 37.00 1400.00 89.60 179.70 10270.00 3452.02 -3347.39 923.85 0.00 446447.81 67205.32 N 32 13 32.52 W 103 46 37.00 1400.00 89.60 179.70 10270.00 3452.02 -3347.39 923.85 0.00 446447.81 67205.32 N 32 13 32.52 W 103 46 37.00 1400.00 89.60 179.70 10270.00 3452.02 -3347.39 923.85 0.00 446447.81 67205.42 N 32 13 32.52 W 103 46 37.00 1400.00 89.60 179.70 10270.00 3552.01 -3347.39 924.89 0.00 446447.81 67205.42 N 32 13 32.52 W 103 46 37.00 1400.00 89.60 179.70 10271.00 3752.01 -3347.37 925.44 0.00 44647.85 67205.64 N 32 13 32.52 W 103 46 37.00 1500.00 89.60 179.70 10271.00 3752.01 -3347.37 925.44 0.00 446947.85 67205.64 N 32 13 32.52 W 103 46 37.00 1500.00 89.60 179.70 10273.50 3852.01 -3347.37 925.44 0.00 445947.86 67205.64 N 32 13 32.52 W 103 46 37.00 1500.00 89.60 179.70 10273.50 3852.01 -3347.37 925.44 0.00 445947.86 67205.64 N 32 13 32.52 W 103 46 37.00 1400.00 89.60 179.70 10273.50 3852.01 -3347.37 925.44 0.00 445947.86 67205.64 N 32 13 32.52 W 103 46 37.00 1400.00 89.60 179.70 10273.60 3965.80 3965.81 3965.24 927.06 0.00 445947.86 67205.80 N 32 13 22.50 W 103 46 37.00 1400.00 89.60 179.70 10273.60 3965.80 3965.80 3965.24 927.06 0.00 445947.88 67205.00 N 32 13 22.50 W 103 4											
14200.00											
14300.00											
14500		14300.00	89.60	179.70	10265.81	2852.03	-2847.41	921.25	0.00	446947.76	672051.19 N 32 13 39.19 W 103 46 37.00
14800											
14800 00								922.81			672052.76 N 32 13 36.22 W 103 46 37.00
14900 0											
15100											
15200 0		15000.00	89.60	179.70	10270.70	3552.02	-3547.38	924.89	0.00	446247.83	672054.84 N 32 13 32.26 W 103 46 37.00
15300 0											
MP, Tum 2°/100ft 15414.87 89.60 179.70 10273.60 3966.88 3-986.24 927.06 0.00 445833.00 672057.00 N 32 13 28.15 W 103 46 37.00 100 15500.00 89.60 179.72 10273.61 3967.66 -3963.01 927.06 2.00 44583.22 672057.00 N 32 13 28.15 W 103 46 37.00 15500.00 89.60 179.72 10274.19 4052.00 -4047.36 927.48 0.00 44547.88 672057.42 N 32 13 27.31 W 103 46 37.00 15500.00 89.60 179.72 10274.88 4152.00 -4147.36 927.97 0.00 445647.89 672057.42 N 32 13 28.32 W 103 46 37.00 15500.00 89.60 179.72 10275.57 4252.00 -4247.35 928.47 0.00 445647.90 672058.41 N 32 13 25.33 W 103 46 37.00 15500.00 89.60 179.72 10276.27 4352.00 -4347.35 928.47 0.00 445547.90 672058.41 N 32 13 25.33 W 103 46 37.00 15500.00 89.60 179.72 10276.56 4451.99 -4447.35 928.45 0.00 44547.91 67205.80 N 32 13 23.35 W 103 46 37.00 15500.00 89.60 179.72 10276.56 4451.99 -4447.35 928.45 0.00 445347.92 672059.80 N 32 13 23.35 W 103 46 37.00 15500.00 89.60 179.72 10276.56 4551.99 -4447.35 929.5 0.00 445347.93 672059.80 N 32 13 23.36 W 103 46 37.00 15500.00 89.60 179.72 10278.54 4551.99 -4647.34 930.44 0.00 445147.94 672060.39 N 32 13 23.36 W 103 46 37.00 15500.00 89.60 179.72 10279.73 4851.99 -4647.34 930.94 0.00 445047.95 672066.88 N 32 13 23.38 W 103 46 37.00 15500.00 89.60 179.72 10279.73 4851.99 -4647.34 930.94 0.00 445047.95 672066.88 N 32 13 23.38 W 103 46 37.00 15500.00 89.60 179.72 10279.73 4851.99 -4647.34 930.94 0.00 445047.95 672066.88 N 32 13 23.38 W 103 46 37.00 15500.00 89.60 179.72 10279.73 4851.99 -4647.34 930.94 0.00 445047.95 672061.88 N 32 13 21.38 W 103 46 37.00 15500.00 89.60 179.72 10279.73 4851.99 -4647.34 930.94 0.00 445047.95 672061.88 N 32 13 13.40 W 103 46 37.00 15500.00 89.60 179.72 10279.73 4851.99 -4847.33 931.43 0.00 445047.95 672061.88 N 32 13 13.14 0 W 103 46 37.00 15500.00 89.60 179.72 10279.73 4851.99 -4847.34 930.94 0.00 445047.95 672061.88 N 32 13 13.14 0 W 103 46 37.00 15500.00 89.60 179.72 10279.75 4851.99 -4847.34 930.94 0.00 445047.95 672061.88 N 32 13 13.14 0 W 103 46 37.00 15500.00 89.60 179.72 10279.75 4851.99 -4847.34 930.94 0.00 44		15300.00	89.60	179.70	10272.80	3852.01	-3847.37	926.46	0.00	445947.86	672056.40 N 32 13 29.29 W 103 46 37.00
Hold 15415.65 89.60 179.72 10273.61 3967.66 -3963.01 927.06 2.00 445832.22 672057.00 N 32 13 28.15 W 103 46 37.00 15500.00 89.60 179.72 10274.19 4052.00 -4047.36 927.48 0.00 445647.88 672057.42 N 32 13 27.31 W 103 46 37.00 15600.00 89.60 179.72 10274.88 4152.00 -4147.36 927.97 0.00 445647.99 672057.92 N 32 13 25.33 W 103 46 37.00 15700.00 89.60 179.72 10276.27 4352.00 -4247.35 928.47 0.00 445647.90 672058.40 N 32 13 25.33 W 103 46 37.00 15900.00 89.60 179.72 10276.27 4352.00 -4347.35 928.96 0.00 445447.91 672058.90 N 32 13 24.34 W 103 46 37.00 15900.00 89.60 179.72 10276.96 4451.99 -4447.35 929.45 0.00 445347.92 672059.40 N 32 13 23.35 W 103 46 37.00 16000.00 89.60 179.72 10277.65 4551.99 -4547.34 929.95 0.00 445147.94 672059.09 N 32 13 22.36 W 103 46 37.00 16000.00 89.60 179.72 10278.34 4651.99 -4647.34 930.44 0.00 445147.94 672060.39 N 32 13 21.38 W 103 46 37.00 16000.00 89.60 179.72 10278.34 4651.99 -4647.34 930.44 0.00 445147.94 672060.39 N 32 13 21.38 W 103 46 37.00 16200.00 89.60 179.72 10278.34 4651.99 -4647.34 930.44 0.00 445147.94 672060.39 N 32 13 21.38 W 103 46 37.00 16200.00 89.60 179.72 10278.34 4651.99 -4647.34 930.44 0.00 445147.94 672060.39 N 32 13 21.38 W 103 46 37.00 16200.00 89.60 179.72 10278.34 4651.99 -4647.34 930.44 0.00 445147.94 672060.39 N 32 13 21.38 W 103 46 37.00 16200.00 89.60 179.72 10278.34 4651.99 -4647.34 930.44 0.00 445147.94 672060.39 N 32 13 21.38 W 103 46 37.00 16200.00 89.60 179.72 10278.34 4651.99 -4647.34 930.44 0.00 445147.94 672060.39 N 32 13 21.38 W 103 46 37.00 16200.00 89.60 179.72 10278.34 4651.99 -4647.34 930.44 0.00 445147.94 672060.39 N 32 13 21.38 W 103 46 37.00 16200.00 89.60 179.72 10278.34 4651.99 -4647.34 930.44 0.00 445147.94 672060.39 N 32 13 21.38 W 103 46 37.00 16200.00 89.60 179.72 10278.34 4651.99 -4647.34 930.44 0.00 445147.94 672060.39 N 32 13 21.38 W 103 46 37.00 16200.00 89.60 179.72 10278.34 4651.99 84647.34 930.44 0.00 445147.94 672060.39 N 32 13 21.38 W 103 46 37.00 16200.00 89.60 179.72 10278.34 4651.99 84647.34 930.44 0.00 445147.94 672060.38	MP. Turn 2°/100ft										
15600 00 89.60 179.72 10274.88 4152.00 -4147.36 927.97 0.00 445647.89 672057.92 N 32 13 26.32 W 103 46 37.00 15700.00 89.60 179.72 10275.57 4252.00 -4247.35 928.47 0.00 445647.90 672058.91 N 32 13 25.33 W 103 46 37.00 15800.00 89.60 179.72 10276.27 4352.00 -4347.35 928.96 0.00 445447.91 672058.90 N 32 13 24.34 W 103 46 37.00 16000.00 89.60 179.72 10276.56 4551.99 -4447.35 929.45 0.00 445347.93 672059.80 N 32 13 22.36 W 103 46 37.00 16100.00 89.60 179.72 10278.34 4651.99 -4647.34 930.44 0.00 445147.94 672060.39 N 32 13 23.38 W 103 46 37.00 16200.00 89.60 179.72 10278.34 4651.99 -4647.34 930.44 0.00 445147.94 672060.39 N 32 13 23.38 W 103 46 37.00 16300.00 89.60 179.72 10279.73 4751.99 -4747.34 930.44 0.00 445047.95 672066.38 N 32 13 20.39 W 103 46 37.00 16300.00 89.60 179.72 10279.73		15415.65	89.60	179.72	10273.61	3967.66	-3963.01	927.06	2.00	445832.22	672057.00 N 32 13 28.15 W 103 46 37.00
15700.00 89.60 179.72 10275.57 4252.00 -4247.35 928.47 0.00 445547.90 672058.41 N 32 13 25.33 W 103 46 37.00 15800.00 89.60 179.72 10276.96 4451.99 -4447.35 929.45 0.00 445347.91 672058.90 N 32 13 24.34 W 103 46 37.00 15900.00 89.60 179.72 10276.96 4451.99 -4447.35 929.45 0.00 445347.92 672059.40 N 32 13 24.34 W 103 46 37.00 16000.00 89.60 179.72 10278.54 4651.99 -4547.34 929.95 0.00 445247.93 672059.89 N 32 13 22.36 W 103 46 37.00 16000.00 89.60 179.72 10278.34 4651.99 -4647.34 930.44 0.00 445147.94 672060.39 N 32 13 21.38 W 103 46 37.00 16000.00 89.60 179.72 10278.34 4651.99 -4647.34 930.44 0.00 445147.94 672060.39 N 32 13 21.38 W 103 46 37.00 16000.00 89.60 179.72 10279.73 4851.98 -4847.33 931.43 0.00 445047.95 672061.38 N 32 13 21.31 W 103 46 37.00 16000.00 89.60 179.72 10279.73 4851.98 -4847.33 931.43 0.00 44547.96 672061.38 N 32 13 13 13.04 W 103 46 37.00 16000.00 89.60 179.72 10279.73 4851.98 -4847.33 931.43 0.00 44547.95 672061.38 N 32 13 13 13.04 W 103 46 37.00 16000.00 89.60 179.72 10279.73 4851.98 -4847.33 931.43 0.00 44547.95 672061.38 N 32 13 13 13.04 W 103 46 37.00 16000.00 89.60 179.72 10279.73 4851.98 -4847.33 931.43 0.00 44547.95 672061.38 N 32 13 13 13.04 W 103 46 37.00 16000.00 89.60 179.72 10279.73 4851.98 8457.30 931.43 0.00 844947.95 672061.38 N 32 13 13 13.04 W 103 46 37.00 16000.00 89.60 179.72 10279.73 4851.98 8457.30 931.43 0.00 844947.95 672061.38 N 32 13 13.04 W 103 46 37.00 16000.00 89.60 179.72 10279.73 8851.98 8457.30 931.43 0.00 844947.95 672061.38 N 32 13 13.04 W 103 46 37.00 16000.00 89.60 179.72 10279.73 8851.98 8457.30 931.43 0.00 844947.95 672061.38 N 32 13 13.04 W 103 46 37.00 16000.00 89.60 179.72 10279.73 8851.98 8457.30 931.43 0.00 844947.95 672061.38 N 32 13 13.04 W 103 46 37.00 16000.00 89.60 179.72 10279.73 8851.98 8457.30 931.43 0.00 844947.95 672061.38 N 32 13 13.04 W 103 46 37.00 16000.00 89.60 179.72 10279.73 8851.98 8457.30 931.43 0.00 844947.95 672061.38 N 32 13 13.04 W 103 46 37.00 16000.00 89.60 179.72 10279.73 8851.98 8457.30 931.43 0.00 844947.95 672061.38 N											
15900.00 89.60 179.72 10276.96 4451.99 -4447.35 929.45 0.00 445347.92 672059.40 N 32 13 23.35 W 103 46 37.00 16000.00 89.60 179.72 10277.85 4551.99 -4547.34 929.95 0.00 445247.93 672059.89 N 32 13 22.36 W 103 46 37.00 16200.00 89.60 179.72 10278.34 4651.99 -4647.34 930.44 0.00 445147.94 672060.39 N 32 13 22.38 W 103 46 37.00 16200.00 89.60 179.72 10279.04 4751.99 -4747.34 930.94 0.00 445047.95 672060.88 N 32 13 20.39 W 103 46 37.00 16300.00 89.60 179.72 10279.73 4851.98 -4847.33 931.43 0.00 444947.96 672061.88 N 32 13 19.40 W 103 46 37.00 16300.00 89.60 179.72 10279.73 4851.98 -4847.33 931.43 0.00 444947.96 672061.88 N 32 13 19.40 W 103 46 37.00 16300.00 89.60 179.72 10279.73 4851.98 -4847.33 931.43 0.00 444947.96 672061.88 N 32 13 19.40 W 103 46 37.00 16300.00 89.60 179.72 10279.73 4851.98 -4847.33 931.43 0.00 444947.96 672061.88 N 32 13 19.40 W 103 46 37.00 16300.00 89.60 179.72 10279.73 4851.98 -4847.33 931.43 0.00 444947.96 672061.88 N 32 13 19.40 W 103 46 37.00 16300.00 89.60 179.72 10279.73 4851.98 -4847.33 931.43 0.00 444947.96 672061.88 N 32 13 19.40 W 103 46 37.00 16300.00 89.60 179.72 10279.73 4851.98 -4847.33 931.43 0.00 444947.96 672061.88 N 32 13 19.40 W 103 46 37.00 16300.00 16300.00 16300.00 179.72 10279.73 4851.98 -4847.33 931.43 0.00 144947.96 672061.88 N 32 13 19.40 W 103 46 37.00 16300.00 16300.00 179.72 10279.73 4851.98 179.72 10279.73 179.72 10279.73 179.72 10279.73 179.72 10279.73 179.72 179.72 179.72 179.73 179.72 179.		15700.00	89.60	179.72	10275.57	4252.00	-4247.35	928.47	0.00	445547.90	672058.41 N 32 13 25.33 W 103 46 37.00
16000.00 89.60 179.72 10277.65 4551.99 -4547.34 929.95 0.00 445247.93 672059.89 N 32 13 22.36 W 103 46 37.00 16100.00 89.60 179.72 10278.34 4651.99 -4647.34 930.44 0.00 445147.94 672060.39 N 32 13 21.38 W 103 46 37.00 16200.00 89.60 179.72 10279.04 4751.99 -4747.34 930.94 0.00 445047.95 672060.88 N 32 13 22.36 W 103 46 37.00 16300.00 89.60 179.72 10279.73 4851.98 -4847.33 931.43 0.00 445047.95 672061.38 N 32 13 19.40 W 103 46 37.01 16300.00 89.60 179.72 10279.73 4851.98 -4847.33 931.43 0.00 444947.96 672061.38 N 32 13 19.40 W 103 46 37.01		15800.00									
16100.00 89.60 179.72 10278.34 4651.99 -4647.34 930.44 0.00 445147.94 672060.39 N 32 13 21.38 W 103 46 37.00 16200.00 89.60 179.72 10279.73 4851.98 -4847.33 931.43 0.00 444947.96 672061.38 N 32 13 20.39 W 103 46 37.00 16300.00 89.60 179.72 10279.73 4851.98 -4847.33 931.43 0.00 444947.96 672061.38 N 32 13 19.40 W 103 46 37.01											
16300.00 89.60 179.72 10279.73 4851.98 -4847.33 931.43 0.00 444947.96 672061.38 N 32 13 19.40 W 103 46 37.01		16100.00	89.60	179.72	10278.34	4651.99	-4647.34	930.44	0.00	445147.94	672060.39 N 32 13 21.38 W 103 46 37.00

...Javelina Unit 407H\Javelina Unit 407H\Javelina Unit 407H R0 mdv 22Jul21

Comments	MD (ft)	Incl (°)	Azim Grid	TVD (ft)	VSEC (ft)	NS (ft)	EW (ft)	DLS (°/100ft)	Northing (ftUS)	Easting (ftUS)	Latitude (N/S ° ' ")	Longitude (E/W ° ' ")
-	16500.00	89.60	179.72	10281.11	5051.98	-5047.32	932.42	0.00	444747.98		32 13 17.42	
	16600.00	89.60	179.72	10281.81	5151.98	-5147.32	932.92	0.00	444647.98		32 13 16.43	
	16700.00	89.60	179.72	10282.50	5251.97	-5247.32	933.41	0.00	444547.99		32 13 15.44	
	16800.00	89.60	179.72	10283.19	5351.97	-5347.31	933.91	0.00	444448.00		32 13 14.45	
	16900.00	89.60	179.72	10283.88	5451.97	-5447.31	934.40	0.00	444348.01		32 13 13.46	
	17000.00	89.60	179.72	10284.57	5551.97	-5547.31	934.89	0.00	444248.02		32 13 12.47	
	17100.00	89.60	179.72	10285.27	5651.96	-5647.30	935.39	0.00	444148.03	672065.33 N	32 13 11.48	W 103 46 37.01
	17200.00	89.60	179.72	10285.96	5751.96	-5747.30	935.88	0.00	444048.04	672065.83 N	32 13 10.49	W 103 46 37.01
	17300.00	89.60	179.72	10286.65	5851.96	-5847.30	936.38	0.00	443948.05	672066.32 N	32 13 9.50	W 103 46 37.01
	17400.00	89.60	179.72	10287.34	5951.96	-5947.29	936.87	0.00	443848.06	672066.82 N	32 13 8.51	W 103 46 37.01
	17500.00	89.60	179.72	10288.04	6051.96	-6047.29	937.37	0.00	443748.07	672067.31 N	32 13 7.52	W 103 46 37.01
	17600.00	89.60	179.72	10288.73	6151.95	-6147.28	937.86	0.00	443648.08	672067.81 N	32 13 6.53	W 103 46 37.01
	17700.00	89.60	179.72	10289.42	6251.95	-6247.28	938.36	0.00	443548.09	672068.30 N	32 13 5.54	W 103 46 37.01
	17800.00	89.60	179.72	10290.11	6351.95	-6347.28	938.85	0.00	443448.10	672068.80 N	32 13 4.55	W 103 46 37.01
	17900.00	89.60	179.72	10290.81	6451.95	-6447.27	939.35	0.00	443348.11	672069.29 N	32 13 3.56	W 103 46 37.01
	18000.00	89.60	179.72	10291.50	6551.94	-6547.27	939.84	0.00	443248.12	672069.78 N	32 13 2.57	W 103 46 37.01
	18100.00	89.60	179.72	10292.19	6651.94	-6647.27	940.33	0.00	443148.13		1 32 13 1.58	
	18200.00	89.60	179.72	10292.88	6751.94	-6747.26	940.83	0.00	443048.14		32 13 0.60	
	18300.00	89.60	179.72	10293.58	6851.94	-6847.26	941.32	0.00	442948.15		32 12 59.61	
	18400.00	89.60	179.72	10294.27	6951.93	-6947.26	941.82	0.00	442848.16		32 12 58.62	
	18500.00	89.60	179.72	10294.96	7051.93	-7047.25	942.31	0.00	442748.17		32 12 57.63	
	18600.00	89.60	179.72	10295.65	7151.93	-7147.25	942.81	0.00	442648.18		32 12 56.64	
	18700.00	89.60	179.72	10296.34	7251.93	-7247.24	943.30	0.00	442548.19		32 12 55.65	
	18800.00	89.60	179.72	10297.04	7351.92	-7347.24	943.80	0.00	442448.20		32 12 54.66	
	18900.00	89.60	179.72	10297.73	7451.92	-7447.24	944.29	0.00	442348.20		32 12 53.67	
	19000.00	89.60	179.72	10298.42	7551.92	-7547.23	944.79	0.00	442248.21		32 12 52.68	
	19100.00	89.60	179.72	10299.11	7651.92	-7647.23	945.28	0.00	442148.22		32 12 51.69	
	19200.00	89.60	179.72	10299.81	7751.91	-7747.23	945.77	0.00	442048.23		32 12 50.70	
	19300.00	89.60	179.72	10300.50	7851.91	-7847.22	946.27	0.00	441948.24		32 12 49.71	
	19400.00	89.60	179.72	10301.19	7951.91	-7947.22	946.76	0.00	441848.25		32 12 48.72	
	19500.00	89.60	179.72	10301.88	8051.91	-8047.22	947.26	0.00	441748.26		32 12 47.73	
	19600.00	89.60	179.72	10302.58	8151.90	-8147.21	947.75	0.00	441648.27		32 12 46.74	
	19700.00	89.60	179.72	10303.27	8251.90	-8247.21	948.25	0.00	441548.28		32 12 45.75	
	19800.00 19900.00	89.60	179.72	10303.96 10304.65	8351.90	-8347.20 -8447.20	948.74 949.24	0.00	441448.29		32 12 44.76	
	20000.00	89.60 89.60	179.72 179.72	10304.65	8451.90	-8547.20 -8547.20	949.24	0.00	441348.30 441248.31		32 12 43.77	
	20000.00	89.60		10305.34	8551.90	-8547.20 -8647.19	949.73 950.23		441248.31			W 103 46 37.02
	20200.00	89.60	179.72 179.72	10306.04	8651.89 8751.89	-8647.19 -8747.19	950.23 950.72	0.00	441148.32			W 103 46 37.02
	20200.00	89.60	179.72	10306.73	8751.89 8851.89	-8747.19 -8847.19	950.72 951.21	0.00	441048.33			W 103 46 37.02 W 103 46 37.02
	20400.00	89.60	179.72	10307.42	8951.89	-8947.19 -8947.18	951.21	0.00	440848.35			W 103 46 37.02 W 103 46 37.02
	20500.00	89.60	179.72	10308.81	9051.88	-9047.18	952.20	0.00	440748.36			W 103 46 37.02 W 103 46 37.02
LTP Cross	20597.32	89.60	179.72	10309.48	9149.20	-9144.50	952.69	0.00	440651.04		32 12 37.64	
LIF GIUSS	20600.00	89.60	179.72	10309.48	9149.20 9151.88	-9144.50 -9147.18	952.69 952.70	0.00	440651.04			W 103 46 37.02 W 103 46 37.02
Javelina Unit 407H BHL	20672.37	89.60	179.72	10310.00	9224.25	-9147.16	952.70	0.00	440576.00			W 103 46 37.02 W 103 46 37.02
Javenna Offit 40711 DITE	20012.31	05.00	113.12	10310.00	3224.23	-32 13.33	333.00	0.00	-140370.00	372003.00 P	02 12 30.13	** 100 40 01.02

Survey Type:

Def Plan

Survey Error Model: Survey Program: ISCWSA Rev 3 *** 3-D 97.071% Confidence 3.0000 sigma

Description	Part	MD From (ft)	MD To (ft)	EOU Freq (ft)	Hole Size Casi (in)	ing Diameter (in)	Expected Max Inclination (deg)	Survey Tool Type	Borehole / Survey
	1	0.000	28.000	1/100.000	30.000	30.000		B001Mb_MWD+HRGM-Depth Only	Javelina Unit 407H / Javelina Unit 407H R0 mdv 22Jul21
	1	28.000	20672.374	1/100.000	30.000	30.000		B001Mb_MWD+HRGM	Javelina Unit 407H / Javelina Unit

PECOS DISTRICT DRILLING CONDITIONS OF APPROVAL

OPERATOR'S NAME: | Chervon

LEASE NO.: | NMNM63757

WELL NAME & NO.: | SND Javelina Unit 9 16 P405 407H

SURFACE HOLE FOOTAGE: 1314'/N & 1893'/E **BOTTOM HOLE FOOTAGE** 25'/S & 990'/E

LOCATION: | Section 9, T.24 S., R.31 E., NMPM

COUNTY: Eddy County, New Mexico

COA

H2S	C Yes	⊙ No	
Potash	O None	Secretary	⊙ R-111-P
Cave/Karst Potential	• Low	Medium	C High
Cave/Karst Potential	Critical		
Variance	O None	• Flex Hose	Other
Wellhead	Conventional	• Multibowl	C Both
Other	☐4 String Area	☐ Capitan Reef	□WIPP
Other	☐ Fluid Filled	☐ Cement Squeeze	☐ Pilot Hole
Special Requirements	☐ Water Disposal	\square COM	✓ Unit
Break Testing	• Yes	O No	

A. HYDROGEN SULFIDE

Hydrogen Sulfide (H2S) monitors shall be installed prior to drilling out the surface shoe. If H2S is detected in concentrations greater than 100 ppm, the Hydrogen Sulfide area shall meet Onshore Order 6 requirements, which includes equipment and personnel/public protection items. If Hydrogen Sulfide is encountered, provide measured values and formations to the BLM.

B. CASING

- 1. The 13-3/8 inch surface casing shall be set at approximately 792 feet (a minimum of 70 feet (Eddy County) into the Rustler Anhydrite and above the salt) and cemented to the surface.
 - a. If cement does not circulate to the surface, the appropriate BLM office shall be notified and a temperature survey utilizing an electronic type temperature survey with surface log readout will be used or a cement bond log shall be run to verify the top of the cement. Temperature survey will be run a minimum of

- six hours after pumping cement and ideally between 8-10 hours after completing the cement job.
- b. Wait on cement (WOC) time for a primary cement job will be a minimum of **24 hours in the Potash Area** or 500 pounds compressive strength, whichever is greater. (This is to include the lead cement)
- c. Wait on cement (WOC) time for a remedial job will be a minimum of 4 hours after bringing cement to surface or 500 pounds compressive strength, whichever is greater.
- d. If cement falls back, remedial cementing will be done prior to drilling out that string.
- 2. The minimum required fill of cement behind the 9-5/8 inch intermediate casing is:
- Cement to surface. If cement does not circulate see B.1.a, c-d above. Wait on cement (WOC) time for a primary cement job is to include the lead cement slurry due to cave/karst or potash.
 - ❖ In <u>R111 Potash Areas</u> if cement does not circulate to surface on the first two salt protection casing strings, the cement on the 3rd casing string must come to surface.
- 3. The minimum required fill of cement behind the 7 inch production casing is:
 - Cement to surface. If cement does not circulate, contact the appropriate BLM office. Excess calculates to -13%. Additional cement maybe required.
- 4. The minimum required fill of cement behind the $5 \times 4-1/2$ inch production liner is:
 - Cement should tie-back **100 feet** into the previous casing. Operator shall provide method of verification.

C. PRESSURE CONTROL

- 1. Variance approved to use flex line from BOP to choke manifold. Manufacturer's specification to be readily available. No external damage to flex line. Flex line to be installed as straight as possible (no hard bends).
 - 2. Operator has proposed a multi-bowl wellhead assembly. This assembly will only be tested when installed on the surface casing. Minimum working pressure of the blowout preventer (BOP) and related equipment (BOPE) required for drilling below the surface casing shoe shall be **5000** (**5M**) psi.
 - a. Wellhead shall be installed by manufacturer's representatives, submit documentation with subsequent sundry.
 - b. If the welding is performed by a third party, the manufacturer's representative shall monitor the temperature to verify that it does not exceed the maximum temperature of the seal.

- c. Manufacturer representative shall install the test plug for the initial BOP test.
- d. If the cement does not circulate and one inch operations would have been possible with a standard wellhead, the well head shall be cut off, cementing operations performed and another wellhead installed.
- e. Whenever any seal subject to test pressure is broken, all the tests in OOGO2.III.A.2.i must be followed.

D. SPECIAL REQUIREMENT (S)

Unit Wells

The well sign for a unit well shall include the unit number in addition to the surface and bottom hole lease numbers. This also applies to participating area numbers. If a participating area has not been established, the operator can use the general unit designation, but will replace the unit number with the participating area number when the sign is replaced.

Commercial Well Determination

A commercial well determination shall be submitted after production has been established for at least six months. (This is not necessary for secondary recovery unit wells)

BOPE Break Testing Variance (Note: For 5M BOPE or less)

- BOPE Break Testing is ONLY permitted for 5M BOPE or less.
- BOPE Break Testing is NOT permitted to drilling the production hole section.
- While in transfer between wells, the BOPE shall be secured by the hydraulic carrier or cradle.
- Any well control event while drilling require notification to the BLM Petroleum Engineer prior to the commencement of any BOPE Break Testing operations.
- A full BOPE test is required prior to drilling the first deep intermediate hole section. If any subsequent hole interval is deeper than the first, a full BOPE test will be required.
- The BLM is to be contacted (575-361-2822 Eddy County) 4 hours prior to BOPE tests.
- As a minimum, a full BOPE test shall be performed at 21-day intervals.
- In the event any repairs or replacement of the BOPE is required, the BOPE shall test as per Onshore Oil and Gas Order No. 2.

GENERAL REQUIREMENTS

The BLM is to be notified in advance for a representative to witness:

- a. Spudding well (minimum of 24 hours)
- b. Setting and/or Cementing of all casing strings (minimum of 4 hours)
- c. BOPE tests (minimum of 4 hours)
 - Eddy County
 Call the Carlsbad Field Office, 620 East Greene St., Carlsbad, NM 88220, (575) 361-2822
 - Lea County
 Call the Hobbs Field Station, 414 West Taylor, Hobbs NM 88240, (575)
 689-5981
- 1. Unless the production casing has been run and cemented or the well has been properly plugged, the drilling rig shall not be removed from over the hole without prior approval.
 - a. In the event the operator has proposed to drill multiple wells utilizing a skid/walking rig. Operator shall secure the wellbore on the current well, after installing and testing the wellhead, by installing a blind flange of like pressure rating to the wellhead and a pressure gauge that can be monitored while drilling is performed on the other well(s).
 - b. When the operator proposes to set surface casing with Spudder Rig
 - Notify the BLM when moving in and removing the Spudder Rig.
 - Notify the BLM when moving in the 2nd Rig. Rig to be moved in within 90 days of notification that Spudder Rig has left the location.
 - BOP/BOPE test to be conducted per Onshore Oil and Gas Order No. 2 as soon as 2nd Rig is rigged up on well.
- 2. Floor controls are required for 3M or Greater systems. These controls will be on the rig floor, unobstructed, readily accessible to the driller and will be operational at all times during drilling and/or completion activities. Rig floor is defined as the area immediately around the rotary table; the area immediately above the substructure on which the draw works are located, this does not include the dog house or stairway area.
- 3. The record of the drilling rate along with the GR/N well log run from TD to surface (horizontal well vertical portion of hole) shall be submitted to the BLM office as well as all other logs run on the borehole 30 days from completion. If available, a digital copy of the logs is to be submitted in addition to the paper copies. The Rustler top and top and bottom of Salt are to be recorded on the Completion Report.

Α. **CASING**

- 1. Changes to the approved APD casing program need prior approval if the items substituted are of lesser grade or different casing size or are Non-API. The Operator can exchange the components of the proposal with that of superior strength (i.e. changing from J-55 to N-80, or from 36# to 40#). Changes to the approved cement program need prior approval if the altered cement plan has less volume or strength or if the changes are substantial (i.e. Multistage tool, ECP, etc.). The initial wellhead installed on the well will remain on the well with spools used as needed.
- 2. Wait on cement (WOC) for Potash Areas: After cementing but before commencing any tests, the casing string shall stand cemented under pressure until both of the following conditions have been met: 1) cement reaches a minimum compressive strength of 500 psi for all cement blends, 2) until cement has been in place at least 24 hours. WOC time will be recorded in the driller's log. The casing intergrity test can be done (prior to the cement setting up) immediately after bumping the plug.
- 3. Wait on cement (WOC) for Water Basin: After cementing but before commencing any tests, the casing string shall stand cemented under pressure until both of the following conditions have been met: 1) cement reaches a minimum compressive strength of 500 psi at the shoe, 2) until cement has been in place at least 8 hours. WOC time will be recorded in the driller's log. See individual casing strings for details regarding lead cement slurry requirements. The casing intergrity test can be done (prior to the cement setting up) immediately after bumping the plug.
- 4. Provide compressive strengths including hours to reach required 500 pounds compressive strength prior to cementing each casing string. Have well specific cement details onsite prior to pumping the cement for each casing string.
- 5. No pea gravel permitted for remedial or fall back remedial without prior authorization from the BLM engineer.
- 6. On that portion of any well approved for a 5M BOPE system or greater, a pressure integrity test of each casing shoe shall be performed. Formation at the shoe shall be tested to a minimum of the mud weight equivalent anticipated to control the formation pressure to the next casing depth or at total depth of the well. This test shall be performed before drilling more than 20 feet of new hole.
- 7. If hardband drill pipe is rotated inside casing, returns will be monitored for metal. If metal is found in samples, drill pipe will be pulled and rubber protectors which have a larger diameter than the tool joints of the drill pipe will be installed prior to continuing drilling operations.
- 8. Whenever a casing string is cemented in the R-111-P potash area, the NMOCD requirements shall be followed.

B. PRESSURE CONTROL

- 1. All blowout preventer (BOP) and related equipment (BOPE) shall comply with well control requirements as described in Onshore Oil and Gas Order No. 2 and API RP 53 Sec. 17.
- 2. If a variance is approved for a flexible hose to be installed from the BOP to the choke manifold, the following requirements apply: The flex line must meet the requirements of API 16C. Check condition of flexible line from BOP to choke manifold, replace if exterior is damaged or if line fails test. Line to be as straight as possible with no hard bends and is to be anchored according to Manufacturer's requirements. The flexible hose can be exchanged with a hose of equal size and equal or greater pressure rating. Anchor requirements, specification sheet and hydrostatic pressure test certification matching the hose in service, to be onsite for review. These documents shall be posted in the company man's trailer and on the rig floor.
- 3. 5M or higher system requires an HCR valve, remote kill line and annular to match. The remote kill line is to be installed prior to testing the system and tested to stack pressure.
- 4. If the operator has proposed a multi-bowl wellhead assembly in the APD. The following requirements must be met:
 - a. Wellhead shall be installed by manufacturer's representatives, submit documentation with subsequent sundry.
 - b. If the welding is performed by a third party, the manufacturer's representative shall monitor the temperature to verify that it does not exceed the maximum temperature of the seal.
 - c. Manufacturer representative shall install the test plug for the initial BOP test
 - d. Whenever any seal subject to test pressure is broken, all the tests in OOGO2.III.A.2.i must be followed.
 - e. If the cement does not circulate and one inch operations would have been possible with a standard wellhead, the well head shall be cut off, cementing operations performed and another wellhead installed.
- 5. The appropriate BLM office shall be notified a minimum of 4 hours in advance for a representative to witness the tests.
 - a. In a water basin, for all casing strings utilizing slips, these are to be set as soon as the crew and rig are ready and any fallback cement remediation has been done. The casing cut-off and BOP installation can be initiated four hours after installing the slips, which will be approximately six hours after bumping the plug. For those casing strings not using slips, the minimum wait time before cut-off is eight hours after bumping the plug. BOP/BOPE testing can begin after cut-off or once cement reaches 500 psi compressive strength (including

- lead when specified), whichever is greater. However, if the float does not hold, cut-off cannot be initiated until cement reaches 500 psi compressive strength (including lead when specified).
- b. In potash areas, for all casing strings utilizing slips, these are to be set as soon as the crew and rig are ready and any fallback cement remediation has been done. For all casing strings, casing cut-off and BOP installation can be initiated at twelve hours after bumping the plug. However, **no tests** shall commence until the cement has had a minimum of 24 hours setup time, except the casing pressure test can be initiated immediately after bumping the plug (only applies to single stage cement jobs).
- c. The tests shall be done by an independent service company utilizing a test plug not a cup or J-packer. The operator also has the option of utilizing an independent tester to test without a plug (i.e. against the casing) pursuant to Onshore Order 2 with the pressure not to exceed 70% of the burst rating for the casing. Any test against the casing must meet the WOC time for water basin (8 hours) or potash (24 hours) or 500 pounds compressive strength, whichever is greater, prior to initiating the test (see casing segment as lead cement may be critical item).
- d. The test shall be run on a 5000 psi chart for a 2-3M BOP/BOP, on a 10000 psi chart for a 5M BOP/BOPE and on a 15000 psi chart for a 10M BOP/BOPE. If a linear chart is used, it shall be a one hour chart. A circular chart shall have a maximum 2 hour clock. If a twelve hour or twenty-four hour chart is used, tester shall make a notation that it is run with a two hour clock.
- e. The results of the test shall be reported to the appropriate BLM office.
- f. All tests are required to be recorded on a calibrated test chart. A copy of the BOP/BOPE test chart and a copy of independent service company test will be submitted to the appropriate BLM office.
- g. The BOP/BOPE test shall include a low pressure test from 250 to 300 psi. The test will be held for a minimum of 10 minutes if test is done with a test plug and 30 minutes without a test plug. This test shall be performed prior to the test at full stack pressure.
- h. BOP/BOPE must be tested by an independent service company within 500 feet of the top of the Wolfcamp formation if the time between the setting of the intermediate casing and reaching this depth exceeds 20 days. This test does not exclude the test prior to drilling out the casing shoe as per Onshore Order No. 2.

C. DRILLING MUD

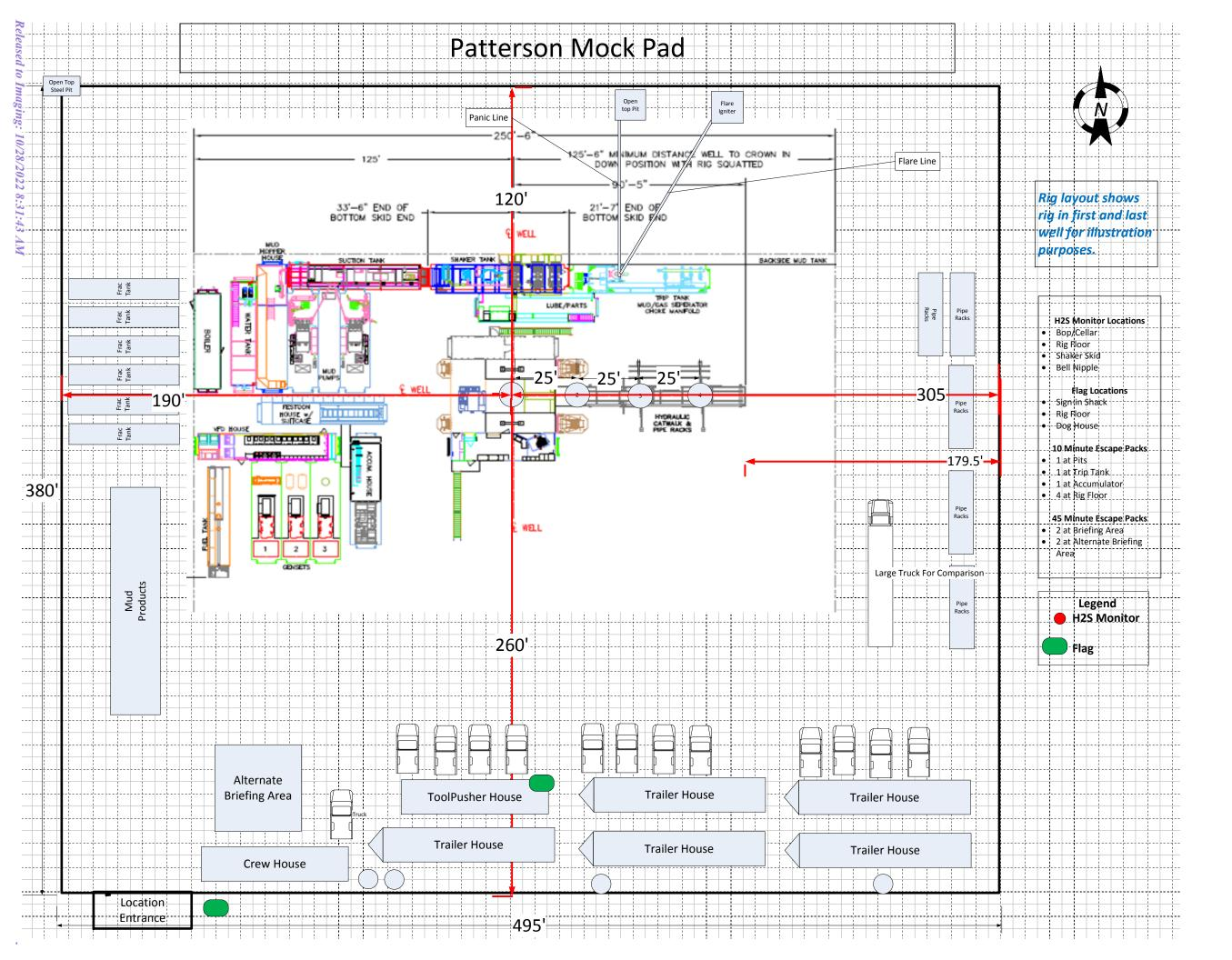
Mud system monitoring equipment, with derrick floor indicators and visual and audio alarms, shall be operating before drilling into the Wolfcamp formation, and shall be used until production casing is run and cemented.

D. WASTE MATERIAL AND FLUIDS

All waste (i.e. drilling fluids, trash, salts, chemicals, sewage, gray water, etc.) created as a result of drilling operations and completion operations shall be safely contained and disposed of properly at a waste disposal facility. No waste material or fluid shall be disposed of on the well location or surrounding area.

Porto-johns and trash containers will be on-location during fracturing operations or any other crew-intensive operations.

ZS091822





U.S. Department of the Interior BUREAU OF LAND MANAGEMENT

Drilling Plan Data Report

Submission Date: 11/05/2021

Operator Name: CHEVRON USA INCORPORATED

Well Name: SND JAVELINA UNIT 9 16 P405

Well Number: 407H

Well Type: OIL WELL

APD ID: 10400080154

Well Work Type: Drill

Highlighted data reflects the most recent changes

Show Final Text

Section 1 - Geologic Formations

Formation ID	Formation Name	Elevation	True Vertical	Measured Depth	Lithologies	Mineral Resources	Producing Formatio
6952894	RUSTLER	3470	524	524	DOLOMITE	NONE	N
7774551	SALADO	2611	859	859	HALITE, SALT	NONE	N
6952911	CASTILE	699	2771	2781	ANHYDRITE	NONE	N
6952913	LAMAR	-877	4347	4357	LIMESTONE	NONE	N
6952895	BELL CANYON	-884	4354	4364	SANDSTONE	NONE	N
6952897	CHERRY CANYON	-1783	5253	5353	SANDSTONE	NONE	N
6952898	BRUSHY CANYON	-3030	6500	6655	SANDSTONE	NONE	N
6952899	BONE SPRING	-4733	8203	8358	LIMESTONE	NATURAL GAS, OIL	N
6952909	UPPER AVALON SHALE	-4785	8255	8410	LIMESTONE, SHALE	NATURAL GAS, OIL	N
6952901	BONE SPRING 1ST	-5768	9238	9394	SANDSTONE	NATURAL GAS, OIL	N
6952902	BONE SPRING 2ND	-6465	9935	20672	SANDSTONE	NATURAL GAS, OIL	Y

Section 2 - Blowout Prevention

Pressure Rating (PSI): 5M Rating Depth: 10604

Equipment: Chevron will have a minimum of a 5,000 psi rig stack for drill out below surface casing. The stack will be tested as specified in the attached testing requirements. Batch drilling of the surface, intermediate, and production will take place. A full BOP test will be performed per hole section, unless approval from BLM is received otherwise. Flex choke hose will be used for all wells on the pad (see attached specs and variance). BOP test will be conducted by a third party.

Requesting Variance? YES

Variance request: - Chevron respectfully request to vary from the Onshore Order 2 where it states: "(A full BOP Test) shall be performed: when initially installed and whenever any seal subject to test pressure is broken." We propose to break test if able to finish the next hole section within 21 days of the previous full

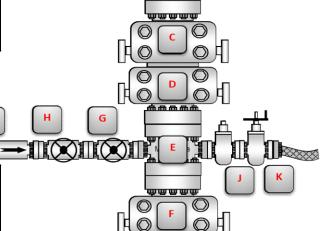
BLOWOUT PREVENTER SCHEMATIC

Operation: **Intermediate & Production Drilling Operations**

Minimum System operation pressure **BOP Stack Pressure Part** Size Description Rating 13-5/8" N/A Rotating Head/Bell nipple 13-5/8" 5,000 Annular В 13-5/8" C 10,000 Blind Ram 13-5/8" 10,000 D Pipe Ram Ē 13-5/8" 10,000 **Mud Cross** F 13-5/8" 10,000 Pipe Ram **Kill Line Pressure Part** Size Description Rating Inside Kill Line Valve (gate 2" G 10,000 valve) Outside Kill Line Valve 2" 10,000 (gate valve) 2" 10,000 Kill Line Check valve



Flow Line



Choke line Pressure Part Size Description Rating 3" 10,000 HCR (gate valve) 3" K 10,000 Manual HCR (gate valve) Wellhead Pressure **Part** Size Description Rating

13-5/8" 5,000 FMC Multibowl wellhead

BOP Installation Checklist: The following items must be verified and checked off prior to pressure testing BOP equipment

The installed BOP equipment meets at least the minimum requirements (rating, type, size, configuration) as shown on this schematic. Components may be substituted for equivalent equipment rated to higher pressures. Additional components may be put into place as long as they meet or exceed the minimum pressure rating of the system.

All valves on the kill line and choke line will be full opening and will allow straight flow through.

Manual (hand wheels) or automatic locking devices will be installed on all ram preventers. Hand wheels will also be install on all manual valves on the choke and

A valve will be installed in the closing line as close as possible to the annular preventer to act as a locking device. This valve will remain open unless accumulator is inoperative.

Upper kelly cock valve with handle will be available on rig floor along with saved valve and subs to fit all drill string connections in use.

District I
1625 N. French Dr., Hobbs, NM 88240
Phone: (575) 393-6161 Fax: (575) 393-0720

District II 811 S. First St., Artesia, NM 88210 Phone: (575) 748-1283 Fax: (575) 748-9720

District III 1000 Rio Brazos Rd., Aztec, NM 87410 Phone:(505) 334-6178 Fax:(505) 334-6170

1220 S. St Francis Dr., Santa Fe, NM 87505 Phone:(505) 476-3470 Fax:(505) 476-3462

State of New Mexico Energy, Minerals and Natural Resources Oil Conservation Division 1220 S. St Francis Dr. **Santa Fe, NM 87505**

CONDITIONS

Action 146399

CONDITIONS

Operator:	OGRID:
CHEVRON U S A INC	4323
6301 Deauville Blvd	Action Number:
Midland, TX 79706	146399
	Action Type:
	[C-101] BLM - Federal/Indian Land Lease (Form 3160-3)

CONDITIONS

Created By	Condition	Condition Date
kpickford	Well Name must be changed to Javelina Unit prior to production. (Hold C-104)	10/28/2022
kpickford	Will require administrative order for non-standard spacing unit	10/28/2022
kpickford	Notify OCD 24 hours prior to casing & cement	10/28/2022
kpickford	Will require a File As Drilled C-102 and a Directional Survey with the C-104	10/28/2022
kpickford	Once the well is spud, to prevent ground water contamination through whole or partial conduits from the surface, the operator shall drill without interruption through the fresh water zone or zones and shall immediately set in cement the water protection string	10/28/2022
kpickford	Cement is required to circulate on both surface and intermediate1 strings of casing	10/28/2022
kpickford	Oil base muds are not to be used until fresh water zones are cased and cemented providing isolation from the oil or diesel. This includes synthetic oils. Oil based mud, drilling fluids and solids must be contained in a steel closed loop system	10/28/2022