Form 3160-3 FORM APPROVED OMB No. 1004-0137 (June 2015) Expires: January 31, 2018 **UNITED STATES** DEPARTMENT OF THE INTERIOR 5. Lease Serial No. BUREAU OF LAND MANAGEMENT APPLICATION FOR PERMIT TO DRILL OR REENTER 6. If Indian, Allotee or Tribe Name 7. If Unit or CA Agreement, Name and No. DRILL REENTER 1a. Type of work: 1b. Type of Well: Oil Well Gas Well Other 8. Lease Name and Well No. 1c. Type of Completion: Hydraulic Fracturing Single Zone Multiple Zone 2. Name of Operator 9. API Well No. 30-015-50180 3a. Address 3b. Phone No. (include area code) 10. Field and Pool, or Exploratory 4. Location of Well (Report location clearly and in accordance with any State requirements.*) 11. Sec., T. R. M. or Blk. and Survey or Area At surface At proposed prod. zone 14. Distance in miles and direction from nearest town or post office* 12. County or Parish 13. State 15. Distance from proposed* 16. No of acres in lease 17. Spacing Unit dedicated to this well location to nearest property or lease line, ft. (Also to nearest drig. unit line, if any) 18. Distance from proposed location* 19. Proposed Depth 20. BLM/BIA Bond No. in file to nearest well, drilling, completed, applied for, on this lease, ft. 23. Estimated duration 21. Elevations (Show whether DF, KDB, RT, GL, etc.) 22. Approximate date work will start* 24. Attachments The following, completed in accordance with the requirements of Onshore Oil and Gas Order No. 1, and the Hydraulic Fracturing rule per 43 CFR 3162.3-3 (as applicable) 1. Well plat certified by a registered surveyor. 4. Bond to cover the operations unless covered by an existing bond on file (see 2. A Drilling Plan. Item 20 above) 3. A Surface Use Plan (if the location is on National Forest System Lands, the 5. Operator certification. 6. Such other site specific information and/or plans as may be requested by the SUPO must be filed with the appropriate Forest Service Office). 25. Signature Name (Printed/Typed) Date Title Approved by (Signature) Name (Printed/Typed) Date Title Office Application approval does not warrant or certify that the applicant holds legal or equitable title to those rights in the subject lease which would entitle the applicant to conduct operations thereon. Conditions of approval, if any, are attached. Title 18 U.S.C. Section 1001 and Title 43 U.S.C. Section 1212, make it a crime for any person knowingly and willfully to make to any department or agency of the United States any false, fictitious or fraudulent statements or representations as to any matter within its jurisdiction

APPROVED WITH CONDITIONS Released to Imaging: 11/28/2022 11:33:29 AM Approval Date: 10/25/2022

*(Instructions on page 2)

<u>District 1</u>
1625 N. French Dr., Hobbs, NM 88240
Phone: (575) 393-6161 Fax: (575) 393-0720
<u>District III</u>
811 S. First St., Artesia, NM 88210

Phone: (575) 748-1283 Fax: (575) 748-9720 <u>District IIII</u> 1000 Rio Brazos Road, Aztec, NM 87410 Phone: (505) 334-6178 Fax: (505) 334-6170

District IV 1220 S. St. Francis Dr., Santa Fe, NM 87505 Phone: (505) 476-3460 Fax: (505) 476-3462

12 Dedicated Acres

640

13 Joint or Infill

Infill

¹⁴ Consolidation Code

State of New Mexico Energy, Minerals & Natural Resources Department OIL CONSERVATION DIVISION 1220 South St. Francis Dr. Santa Fe, NM 87505

Form C-102 Revised August 1, 2011 Submit one copy to appropriate District Office

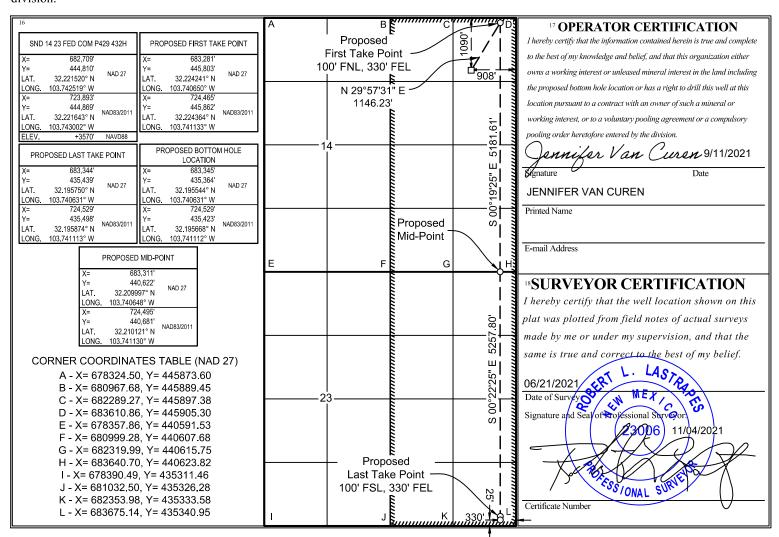
☐ AMENDED REPORT

WELL LOCATION AND ACREAGE DEDICATION PLAT

00.0	¹ API Num		² Pool Co	ode		³ Pool Name								
30-0	15-501	80	13367	13367 COTTON DRAW;BONE SPRII										
⁴ Proper	•		•	⁵ P	roperty Name				6	Well Number				
33356	5 9			SND 14 23 FED COM P429										
7 OGRI	ID No.			8 O	perator Name					⁹ Elevation				
433	23			CHEVRON U.S.A. INC.										
				10 Sur	face Locat	ion								
UL or lot no.	Section	Township	Range Lot Idn Feet from the North/South line Feet from the East/		West line	County								
A	14	24 SOUTH	31 EAST, N.M.P.M.	ST	EDDY									
Bottom Hole Location If Different From Surface														
UL or lot no.	Section	Township	Range	Lot Idn	Feet from the	North/South line	Feet from the	East/V	West line	County				
P	23	24 SOUTH	31 EAST, N.M.P.M.		25'	SOUTH	330'	EA	ST	EDDY				

No allowable will be assigned to this completion until all interests have been consolidated or a non-standard unit has been approved by the division.

¹⁵ Order No.



VI. Separation Equipment:

Separation equipment installed at each Chevron facility is designed for maximum anticipated throughput and pressure to minimize waste. Separation equipment is designed and built according to ASME Sec VIII Div I to ensure gas is separated from liquid streams according to projected production.

VII./VIII. Operational & Best Management Practices:

- 1. General Requirements for Venting and Flaring of Natural Gas:
 - In all circumstances, Chevron will flare rather than vent unless flaring is technically infeasible and venting of natural gas will avoid a risk of an immediate and substantial adverse impact on safety, public health, or the environment.
 - Chevron installs and operates vapor recovery units (VRUs) in new facilities to minimize venting and flaring. If a VRU experiences operating issues, it is quickly assessed so that action can be taken to return the VRU to operation or, if necessary, facilities are shut-in to reduce the venting or flaring of natural gas.

2. During Drilling Operations:

- Flare stacks will be located a minimum of 110 feet from the nearest surface hole location.
- If an emergency or malfunction occurs, gas will be flared or vented to avoid a risk of an immediate and substantial adverse impact on public health, safety or the environment and be properly reported to the NMOCD pursuant to 19.15.27.8.G.
- Natural gas is captured or combusted if technically feasible using best industry practices and control technologies, such as the use of separators (e.g., Sand Commanders) during normal drilling and completions operations.

3. During Completions:

- Chevron typically does not complete traditional flowback, instead Chevron will flow produced oil, water, and gas to a centralized tank battery and continuously recover salable quality gas. If Chevron completes traditional flowback, Chevron conducts reduced emission completions as required by 40 CFR 60.5375a by routing gas to a gas flow line as soon as practicable once there is enough gas to operate a separator.
 Venting does not occur once there is enough gas to operate a separator
- Normally, during completions a flare is not on-site. A Snubbing Unit will have a flare on-site, and the flare volume will be estimated.
- If natural gas does not meet pipeline quality specification, the gas is sampled twice per week until the gas meets the specifications.

4. During Production:

- An audio, visual and olfactory (AVO) inspection will be performed daily (at minimum) for active wells and
 facilities to confirm that all production equipment is operating properly and there are no leaks or releases
 except as allowed in Subsection D of 19.15.27.8 NMAC. Inactive, temporarily abandoned, or shut-in wells
 and facilities will be inspected weekly. Inspection records will be kept for a minimum of five years and will
 be available upon request by the division.
- Monitor manual liquid unloading for wells on-site, takes all reasonable actions to achieve a stabilized rate
 and pressure at the earliest practical time and takes reasonable actions to minimize venting to the
 maximum extent practicable.
- In all circumstances, Chevron will flare rather than vent unless flaring is technically infeasible and venting
 of natural gas will avoid a risk of an immediate and substantial adverse impact on safety, public health, or
 the environment.
- Chevron's design for new facilities utilizes air-activated pneumatic controllers and pumps.
- If natural gas does not meet pipeline quality specification, the gas is sampled twice per week until the gas meets the specifications.
- Chevron does not produce oil or gas until all flowlines, tank batteries, and oil/gas takeaway are installed, tested, and determined operational.

5. Performance Standards

- Equipment installed at each facility is designed for maximum anticipated throughput and pressure to minimize waste. Tank pressure relief systems utilize a soft seated or metal seated PSVs, as appropriate, which are both designed to not leak.
- Flare stack has been designed for proper size and combustion efficiency. New flares will have a continuous pilot and will be located at least 100 feet from the well and storage tanks and will be securely anchored.
- New tanks will be equipped with an automatic gauging system.
- An audio, visual and olfactory (AVO) inspection will be performed daily (at minimum) for active wells and facilities to confirm that all production equipment is operating properly and there are no leaks or releases except as allowed in Subsection D of 19.15.27.8 NMAC. Inactive, temporarily abandoned, or shut-in wells and facilities will be inspected weekly. Inspection records will be kept for a minimum of five years and will be available upon request by the division.

6. Measurement or Estimation of Vented and Flared Natural Gas

- Chevron estimates or measures the volume of natural gas that is vented, flared, or beneficially used during drilling, operations, regardless of the reason or authorization for such venting or flaring.
- Where technically practicable, Chevron will install meters on flares installed after May 25, 2021. Meters
 will conform to industry standards. Bypassing the meter will only occur for inspecting and servicing of the
 meter.

State of New Mexico Energy, Minerals and Natural Resources Department

Submit Electronically Via E-permitting

Oil Conservation Division 1220 South St. Francis Dr. Santa Fe, NM 87505

NATURAL GAS MANAGEMENT PLAN

This Natural Gas Management Plan must be submitted with each Application for Permit to Drill (APD) for a new or recompleted well.

Section 1 – Plan Description Effective May 25, 2021

I. Operator:Chevron USA	Inc	0	GRID:	4323	Date: _1_/_31	
II. Type: ⊠ Original □ Amend	dment due to \Box	19.15.27.9.D(6)(a) NMAC 🗆 19	9.15.27.9.D(6)(b)	NMAC □ Other.	
If Other, please describe:						
III. Well(s): Provide the following be recompleted from a single we				ll or set of wells p	proposed to be drill	led or proposed to
Well Name	API	ULSTR	Footages	Anticipated Oil BBL/D	Anticipated Gas MCF/D	Anticipated Produced Water BBL/D
SND 14 23 FED COM 429H	Pending	UL:A, Sec 14, T24S-R31E	1090' FNL, 983' FEL	2230 BBL/D	3980 MCF/D	3220 BBL/D
SND 14 23 FED COM 430H	Pending	UL:A, Sec 14, T24S-R31E	1089' FNL, 958' FEL	2230 BBL/D	3980 MCF/D	3220 BBL/D
SND 14 23 FED COM 431H	Pending	UL:A, Sec 14, T24S-R31E	1089' FNL, 933' FEL	2230 BBL/D	3980 MCF/D	3220 BBL/D
SND 14 23 FED COM 432H	Pending	UL:A, Sec 14, T24S-R31E	1090' FNL, 908' FEL	2230 BBL/D	3980 MCF/D	3220 BBL/D
IV. Central Delivery Point Nar	ne: Sa	and Dunes CTB 1	2	[S	ee 19.15.27.9(D)(l) NMAC]

V. Anticipated Schedule: Provide the following information for each new or recompleted well or set of wells proposed to be drilled or proposed to be recompleted from a single well pad or connected to a central delivery point.

Well Name	API	Spud Date	TD Reached	Completion	Initial Flow	First Production
			Date	Commencement	Back Date	Date
				Date		
SND 14 23 FED COM 429H	Pending	7/14/2024	N/A	<u>N/A</u>	N/A	<u>N/A</u>
SND 14 23 FED COM 430H	Pending	8/1/2024	N/A	<u>N/A</u>	N/A	<u>N/A</u>
SND 14 23 FED COM 431H	Pending	8/19/2024	N/A	<u>N/A</u>	N/A	<u>N/A</u>
SND 14 23 FED COM 432H	Pending	9/6/2024	<u>N/A</u>	<u>N/A</u>	<u>N/A</u>	<u>N/A</u>

VI. Separation Equipment:

Attach a complete description of how Operator will size separation equipment to optimize gas capture.

VII. Operational Practices: ⊠ Attach a complete description of the actions Operator will take to comply with the requirements of Subsection A through F of 19.15.27.8 NMAC.

VIII. Best Management Practices: ⊠ Attach a complete description of Operator's best management practices to minimize venting during active and planned maintenance.

Section 2 – Enhanced Plan EFFECTIVE APRIL 1, 2022

Beginning April 1, 2022, an operator that is not in compliance with its statewide natural gas capture requirement for the applicable reporting area must complete this section.

☑ Operator certifies that it is not required to complete this section because Operator is in compliance with its statewide natural gas capture requirement for the applicable reporting area.

IX. Anticipated Natural Gas Production:

Well	API	Anticipated Average Natural Gas Rate MCF/D	Anticipated Volume of Natural Gas for the First Year MCF

X. Natural Gas Gathering System (NGGS):

Operator	System	ULSTR of Tie-in	Anticipated Gathering Start Date	Available Maximum Daily Capacity of System Segment Tie-in

XI. Map. Attach an accurate and legible map depicting the location of the well(s), the anticipated pipeline route(s) connecting the
production operations to the existing or planned interconnect of the natural gas gathering system(s), and the maximum daily capacity of
the segment or portion of the natural gas gathering system(s) to which the well(s) will be connected.

XII. Line Capacity. The natural	gas gathering system \square	l will □ will no	t have capacity to	gather 1	00% of the an	ticipated n	atural gas
production volume from the well	prior to the date of first	production.					

XIII.	Line Pressure	. Operator \square	does 🗆 does n	ot anticipate th	nat its existing	well(s) conn	ected to the	same segment	, or portion,	of the
natura	al gas gathering	system(s) des	cribed above v	will continue to	meet anticipa	ted increases	s in line pre	ssure caused by	y the new w	ell(s).

П	⊥ ∆ttac	·h ()nerator's	าก	lan to	manage	produ	ction	in re	enonce	to 1	the	increased	11	ine	nreceiir	٠,
ш	1111111	/II C	perator	, P.	iuii ic	manage	produ	CHOII	111 1	oponse	io i	uic	mercasea		illic	pressur	

XIV. Confidentiality: \Box Operator asserts confidentiality pursuant to Section 71-2-8 NMSA 1978 for the information proving	ided in
Section 2 as provided in Paragraph (2) of Subsection D of 19.15.27.9 NMAC, and attaches a full description of the specific infor	mation
for which confidentiality is asserted and the basis for such assertion.	

(h)

(i)

Section 3 - Certifications <u>Effective May 25, 2021</u>

Operator certifies that, after reasonable inquiry and based on the available information at the time of submittal: 🖂 Operator will be able to connect the well(s) to a natural gas gathering system in the general area with sufficient capacity to transport one hundred percent of the anticipated volume of natural gas produced from the well(s) commencing on the date of first production, taking into account the current and anticipated volumes of produced natural gas from other wells connected to the pipeline gathering system; or ☐ Operator will not be able to connect to a natural gas gathering system in the general area with sufficient capacity to transport one hundred percent of the anticipated volume of natural gas produced from the well(s) commencing on the date of first production, taking into account the current and anticipated volumes of produced natural gas from other wells connected to the pipeline gathering system. If Operator checks this box, Operator will select one of the following: Well Shut-In. ☐ Operator will shut-in and not produce the well until it submits the certification required by Paragraph (4) of Subsection D of 19.15.27.9 NMAC; or Venting and Flaring Plan.

Operator has attached a venting and flaring plan that evaluates and selects one or more of the potential alternative beneficial uses for the natural gas until a natural gas gathering system is available, including: power generation on lease; (a) **(b)** power generation for grid; compression on lease; (c) (d) liquids removal on lease; reinjection for underground storage; (e) **(f)** reinjection for temporary storage; **(g)** reinjection for enhanced oil recovery; fuel cell production; and

Section 4 - Notices

1. If, at any time after Operator submits this Natural Gas Management Plan and before the well is spud:

other alternative beneficial uses approved by the division.

- Operator becomes aware that the natural gas gathering system it planned to connect the well(s) to has become (a) unavailable or will not have capacity to transport one hundred percent of the production from the well(s), no later than 20 days after becoming aware of such information, Operator shall submit for OCD's approval a new or revised venting and flaring plan containing the information specified in Paragraph (5) of Subsection D of 19.15.27.9 NMAC; or
- Operator becomes aware that it has, cumulatively for the year, become out of compliance with its baseline natural gas capture rate or natural gas capture requirement, no later than 20 days after becoming aware of such information, Operator shall submit for OCD's approval a new or revised Natural Gas Management Plan for each well it plans to spud during the next 90 days containing the information specified in Paragraph (2) of Subsection D of 19.15.27.9 NMAC, and shall file an update for each Natural Gas Management Plan until Operator is back in compliance with its baseline natural gas capture rate or natural gas capture requirement.
- 2. OCD may deny or conditionally approve an APD if Operator does not make a certification, fails to submit an adequate venting and flaring plan which includes alternative beneficial uses for the anticipated volume of natural gas produced, or if OCD determines that Operator will not have adequate natural gas takeaway capacity at the time a well will be spud.

I certify that, after reasonable inquiry, the statements in and attached to this Natural Gas Management Plan are true and correct to the best of my knowledge and acknowledge that a false statement may be subject to civil and criminal penalties under the Oil and Gas Act.

Signature:	edy Herrera-Murillo
	ndy Herrera-Murillo
Title:	Sn Regulatory Affairs Coordinator
E-mail Address: eeof@chevron.com	1
Date:	01/31/2022
Phone: 575-263-0431	
	OIL CONSERVATION DIVISION
	(Only applicable when submitted as a standalone form)
Approved By:	
Title:	
Approval Date:	
Conditions of Approv	val:

Well Name: SND 14 23 FED COM P429 Well Number: 432H

variance to use a CoFlex hose with a metal protective covering that will be utilized between the BOP and Choke manifold. Please refer to the attached testing and specification documents. -A variance from the Onshore Order 2 where it states: "(A full BOP Test) shall be performed: when initially installed and whenever any seal subject to test pressure is broken." We propose to break test if able to finish the next hole section within 21 days of the previous full BOP test. No BOP components nor any break will ever surpass 21 days between testing. A break test will consist of a 250 psi low / 5,000 psi high for 10 min each test against the connection that was broken when skidding the rig. Upon the first nipple up of the pad a full BOP test will be performed. A full BOP test will be completed prior to drilling the production liner hole sections, unless the BOP connection was not broken prior to drilling that hole section (example: drilling straight from production into production liner hole section). A break test will only be performed on operations where BLM documentation states a 5M or less BOP can be utilized.

Testing Procedure: Stack will be tested as specified in the attached testing requirements, upon NU and not to exceed 30 days. Test BOP from 250 psi to 5000 psi in Ram and 250 psi to 3500 psi in annular. BOP/BOPE will be tested by an independent service company to 250 psi low and a minimum of the high pressure indicated above. Batch drilling of the surface, intermediate, and production will take place. A full BOP test will be performed each hole section unless approval from the BLM is received otherwise. Flex choke hose will be used for all wells on the pad (see attached specs). BOP test will be conducted by a third party.

Choke Diagram Attachment:

BLM_5M_Choke_Manifold_Diagram_20220124054143.pdf

BLM_Choke_Hose_Test_Specs_and_Pressure_Test_Continental_20220124054150.pdf

BOP Diagram Attachment:

BLM_5M_Annular_10M_Rams_Stackup_and_Test_Plan_20220124054323.pdf Sundry_Break_Testing_and_WOC_500_psi_SND_Pad_429_20220124054540.pdf

Section 3 - Casing

Casing ID	String Type	Hole Size	Csg Size	Condition	Standard	Tapered String	Top Set MD	Bottom Set MD	Top Set TVD	Bottom Set TVD	Top Set MSL	Bottom Set MSL	Calculated casing length MD	Grade	Weight	Joint Type	Collapse SF	Burst SF	Joint SF Type	Joint SF	Body SF Type	Body SF
1	SURFACE	16	13.37	NEW	API	N	0	1033	0	1033	3569	2536	1033	J-55	54.5	ST&C	2.13	1.43	BUOY	4.04	BUOY	4.04
2	INTERMED IATE	12.2 5	9.625	NEW	API	N	0	4640	0	4540	3538	-971	4640	L-80	40	BUTT	1.24	1.64	BUOY	2.78	BUOY	2.78
3	PRODUCTI ON	8.75	7.0	NEW	API	N	0	10157	0	10011	3538	-6442	10157	OTH ER		OTHER - BLUE	1.63	1.15	BUOY	2.39	BUOY	2.39
4	PRODUCTI ON	6.12 5	5.0	NEW	API	N	9857	10657	9711	10411	-6142	-6842	800	OTH ER		OTHER - W513	1.39	1.1	BUOY	1.32	BUOY	1.32
5	PRODUCTI ON	6.12 5	4.5	NEW	API	N	10657	20974	10411	10551	-6842	-6982	10317	P- 110		OTHER - W521	1.39	1.1	BUOY	1.32	BUOY	1.32

Well Name: SND 14 23 FED COM P429 Well Number: 432H

Casing	Attachments
--------	--------------------

Casing ID: 1

String

SURFACE

Inspection Document:

Spec Document:

Tapered String Spec:

Casing Design Assumptions and Worksheet(s):

 $13.375_54.5ppf_J55_STC_20220124054718.pdf$

Casing ID: 2

String

INTERMEDIATE

Inspection Document:

Spec Document:

Tapered String Spec:

Casing Design Assumptions and Worksheet(s):

9.625_40.0lb_L80IC_BTC_20220124055053.pdf

Casing ID: 3

String

PRODUCTION

Inspection Document:

Spec Document:

Tapered String Spec:

Casing Design Assumptions and Worksheet(s):

7_29ppf_TN110SS_TSH_Blue_20220124055203.pdf

Well Name: SND 14 23 FED COM P429 Well Number: 432H

Casing Attachments

Casing ID: 4

String

PRODUCTION

Inspection Document:

Spec Document:

Tapered String Spec:

Casing Design Assumptions and Worksheet(s):

 $5_18ppf_P110_Flush_W513_20220124054958.pdf$

Casing ID: 5

String

PRODUCTION

Inspection Document:

Spec Document:

Tapered String Spec:

Casing Design Assumptions and Worksheet(s):

4.5_11.6ppf_P110_TSH_W521_20220124055419.pdf

Section 4 - Cement

String Type	Lead/Tail	Stage Tool Depth	Top MD	Bottom MD	Quantity(sx)	Yield	Density	Cu Ft	Excess%	Cement type	Additives
SURFACE	Lead		0	0	0	0	0	0		NONE	NONE
SURFACE	Tail		0	1033	483	1.34	14.8	647	100	CLASS C	Extender, Antifoam, Retarder
INTERMEDIATE	Lead		0	3640	1140	2	13.2	2280	100	Class C	Extender, Antifoam, Retarder
INTERMEDIATE	Tail		3640	4640	336	1.4	14.8	470	50	Class C	Extender, Antifoam, Retarder
PRODUCTION	Lead		4140	9157	566	2	13.2	1131	50	Class C	Extender, Antifoam, Retarder, Viscosifier

Well Name: SND 14 23 FED COM P429 Well Number: 432H

String Type	Lead/Tail	Stage Tool Depth	Top MD	Bottom MD	Quantity(sx)	Yield	Density	Cu Ft	Excess%	Cement type	Additives
PRODUCTION	Tail		9157	1015 7	134	1.4	14.8	188	25	Class C	Extender, Antifoam, Retarder, Viscosifier
PRODUCTION	Lead		9857	2097 4	756	1.84	13.2	1309	25	Class C	Extender, Antifoam, Retarder, Viscosifier

Section 5 - Circulating Medium

Mud System Type: Closed

Will an air or gas system be Used? NO

Description of the equipment for the circulating system in accordance with Onshore Order #2:

Diagram of the equipment for the circulating system in accordance with Onshore Order #2:

Describe what will be on location to control well or mitigate other conditions: A closed system will be used consisting of above ground steel tanks. All wastes accumulated during drilling operations will be contained in a portable trash cage and removed from location and deposited in an approved sanitary landfill. Sanitary wastes will be contained in a chemical portatoilet and then hauled to an approved sanitary landfill. All fluids and cuttings will be disposed of in accordance with New Mexico Oil Conservation Division rules and regulations. And transporting of E&P waste will follow EPA regulations and accompanying manifests.

Describe the mud monitoring system utilized: A mud test shall be performed every 24 hours after muddling up to determine, as applicable: density, viscosity, gel strength, filtration, and pH. Visual mud monitoring equipment shall be in place to detect volume changes indicating loss or gain of circulating fluid volume. When abnormal pressures are anticipated a PVT, stroke counter, flow sensor will be used to detect volume changes indicating loss or gain of circulating fluid volume in compliance with Onshore Order #2. A weighting agent and lost circulating material (LCM) will be onsite to mitigate pressure or lost circulation as hole conditions dictate.

Circulating Medium Table

Top Depth	Bottom Depth	Mud Type	Min Weight (lbs/gal)	Max Weight (lbs/gal)	Density (lbs/cu ft)	Gel Strength (lbs/100 sqft)	PH	Viscosity (CP)	Salinity (ppm)	Filtration (cc)	Additional Characteristics
0	1033	SPUD MUD	8.3	8.9							Viscosity: 26-36 Filtrate: 15-25
1033	4640	OTHER : Brine	8.3	10.6							Viscosity: 26-36, Filtrate: 15- 25 10# will be used in salt zone

Well Name: SND 14 23 FED COM P429 Well Number: 432H

Top Depth	Bottom Depth	Mud Type	Min Weight (lbs/gal)	Max Weight (lbs/gal)	Density (lbs/cu ft)	Gel Strength (lbs/100 sqft)	Hd	Viscosity (CP)	Salinity (ppm)	Filtration (cc)	Additional Characteristics
4640	1015 7	OTHER : Water Based Mud / Brine	8.7	10.6							Viscosity: 26-36, Filtrate: 15- 25
1015 7	2097 4	OIL-BASED MUD	8.7	10.5							Viscosity: 50-70, Filtrate: 5-10

Section 6 - Test, Logging, Coring

List of production tests including testing procedures, equipment and safety measures:

No production tests are not planned.

List of open and cased hole logs run in the well:

GAMMA RAY LOG, MUD LOG/GEOLOGIC LITHOLOGY LOG, DIRECTIONAL SURVEY,

Coring operation description for the well:

Conventional whole core samples are not planned

Section 7 - Pressure

Anticipated Bottom Hole Pressure: 5267 Anticipated Surface Pressure: 2945

Anticipated Bottom Hole Temperature(F): 150

Anticipated abnormal pressures, temperatures, or potential geologic hazards? NO

Describe:

Contingency Plans geoharzards description:

Contingency Plans geohazards

Hydrogen Sulfide drilling operations plan required? YES

Hydrogen sulfide drilling operations

Chevron_Standard_H2S_Contingency_Plan_20220124060037.pdf

Well Name: SND 14 23 FED COM P429 Well Number: 432H

Section 8 - Other Information

Proposed horizontal/directional/multi-lateral plan submission:

DefPlan100ft_SND_14_23_Fed_Com_P429_432H_R0_20220124060051.pdf SND_14_23_Fed_Com_P429_432H_20220124060227.pdf

Other proposed operations facets description:

- Authorization to use the spudder rig to spud the well and set surface and intermediate casing. The drilling rig will move in less than 90 days to continue drilling operations. Rig layouts attached.

Other proposed operations facets attachment:

Surface_Rig___20220124060441.pdf 4well_rig_layout_20220124060507.pdf

Other Variance attachment:

^{***}Drilling plan attached contains a contingency casing and cement program.

Received by OCD: 11/4/2022 7:58:24 AM

Schlumberger

R0 mdv 03Sep21 Proposal Geodetic Report

(Def Plan)

Report Date: September 08, 2021 - 10:45 AM Client: Chevron

Field: NM, Eddy County (NAD 27 EZ)
Structure / Slot: Chevron SND 14 23 FED COM P429/
Well: SND 14 23 FED COM P429 432H
Borehole:

UWI / API#:
Unknown / Unknown

Survey Name: SND 14 23 FED COM P429 432H R0 mdv 03Sep21

Survey Date: September 03, 2021
Tort / AHD / DDI / ERD Ratio: 123 111 ° / 11670 23

Coordinate Reference System:

Location Lat / Long:

Location Grid N/E Y/X:

123.111 ° / 11679.237 ft / 6.455 / 1.103

NAD27 New Mexico State Plane, Eastern Zone, US Feet

N 32° 13' 17.46837", W 103° 44' 33.06872"

N 444810 000 ft US E 682700 000 ft US

CRS Grid Convergence Angle:

Grid Scale Factor:

Version / Patch:

N 444810.000 ftUS, E 682709.000 ftUS
0.3150 °
0.99994732

2.10.826.8

Survey / DLS Computation:
Vertical Section Azimuth:
Vertical Section Origin:
TVD Reference Datum:
TVD Reference Elevation:
Seabed / Ground Elevation:
Magnetic Declination:
Total Gravity Field Strongth:

3570.000 ft above MSL 6.500° **Total Gravity Field Strength:** 998.4284mgn (9.80665 Based) **GARM Gravity Model: Total Magnetic Field Strength:** 47674.682 nT **Magnetic Dip Angle:** 59.855° **Declination Date:** September 03, 2021 **Magnetic Declination Model:** HDGM 2021 Grid North **North Reference: Grid Convergence Used:** 0.3150°

Minimum Curvature / Lubinski

179.650 ° (Grid North)

3598.000 ft above MSL

0.000 ft, 0.000 ft

KB - 28ft (TBD)

Total Corr Mag North->Grid
North:

Local Coord Referenced To:

Well Head



Chevron

Comments	MD (ft)	Incl (°)	Azim Grid (°)	TVD (ft)	VSEC (ft)	NS (ft)	EW (ft)	DLS (°/100ft)	Northing (ftUS)	Easting (ftUS)	Latitude (N/S ° ' ")	Longitude (E/W ° ' ")
Surface	0.00	0.00	0.00	0.00	0.00	0.00	0.00	N/A	444810.00		N 32 13 17.47	
	100.00	0.00	28.73	100.00	0.00	0.00	0.00	0.00	444810.00	682709.00	N 32 13 17.47	W 103 44 33.07
	200.00	0.00	28.73	200.00	0.00	0.00	0.00	0.00	444810.00		N 32 13 17.47	
	300.00	0.00	28.73	300.00	0.00	0.00	0.00	0.00	444810.00		N 32 13 17.47	
	400.00	0.00	28.73	400.00	0.00	0.00	0.00	0.00	444810.00		N 32 13 17.47	
	500.00	0.00	28.73	500.00	0.00	0.00	0.00	0.00	444810.00		N 32 13 17.47	
	600.00	0.00	28.73	600.00	0.00	0.00	0.00	0.00 0.00	444810.00 444810.00		N 32 13 17.47 N 32 13 17.47	
Rustler (RSLR)	700.00 797.10	0.00 <i>0.00</i>	28.73 28.73	700.00 <i>797.10</i>	0.00 <i>0.00</i>	0.00 <i>0.00</i>	0.00 <i>0.00</i>	0.00	444810.00 444810.00		N 32 13 17.47 N 32 13 17.47	
Build 1.5°/100ft	800.00	0.00	28.73 28.73	800.00	0.00	0.00	0.00	0.00	444810.00		N 32 13 17.47 N 32 13 17.47	
Dulia 1.3 / 10011	900.00	1.50	28.73	899.99	-1.14	1.15	0.63	1.50	444811.15		N 32 13 17.47	
	1000.00	3.00	28.73	999.91	-4.57	4.59	2.52	1.50	444814.59		N 32 13 17.51	
Rustler Los Medaños Member	1011.47	3.17	28.73	1011.36	-5.11	5.13	2.81	1.50	444815.13		N 32 13 17.52	
Wernber	1100.00	4.50	28.73	1099.69	-10.29	10.33	5.66	1.50	444820.32	682714 66	N 32 13 17.57	W 103 44 33 00
Saldo (SLDO)	1108.08	4.62	28.73	1107.75	-10.85	10.89	5.97	1.50	444820.89		N 32 13 17.58	
Galad (GLD G)	1200.00	6.00	28.73	1199.27	-18.29	18.35	10.06	1.50	444828.35		N 32 13 17.65	
	1300.00	7.50	28.73	1298.57	-28.56	28.66	15.71	1.50	444838.65		N 32 13 17.75	
	1400.00	9.00	28.73	1397.54	-41.10	41.24	22.60	1.50	444851.24		N 32 13 17.88	
	1500.00	10.50	28.73	1496.09	-55.90	56.09	30.74	1.50	444866.09	682739.74	N 32 13 18.02	W 103 44 32.71
	1600.00	12.00	28.73	1594.16	-72.95	73.20	40.12	1.50	444883.19		N 32 13 18.19	
	1700.00	13.50	28.73	1691.70	-92.24	92.55	50.73	1.50	444902.54		N 32 13 18.38	
	1800.00	15.00	28.73	1788.62	-113.75	114.13	62.56	1.50	444924.13		N 32 13 18.59	
Hold	1866.90	16.00	28.73	1853.09	-129.38	129.81	71.15	1.50	444939.81		N 32 13 18.75	
	1900.00	16.00	28.73	1884.90	-137.35	137.81	75.54	0.00	444947.81		N 32 13 18.83	
	2000.00	16.00	28.73	1981.02	-161.44	161.99	88.79	0.00	444971.98		N 32 13 19.07	
	2100.00	16.00	28.73	2077.15	-185.54	186.17	102.04	0.00	444996.16		N 32 13 19.30	
	2200.00	16.00	28.73	2173.27	-209.63	210.34	115.30	0.00	445020.33		N 32 13 19.54	
	2300.00	16.00	28.73	2269.40	-233.73	234.52	128.55	0.00	445044.51		N 32 13 19.78	
	2400.00 2500.00	16.00 16.00	28.73 28.73	2365.52 2461.65	-257.82 -281.92	258.69 282.87	141.80 155.05	0.00 0.00	445068.68 445092.86		N 32 13 20.02 N 32 13 20.26	
	2600.00	16.00	28.73	2557.77	-306.01	307.05	168.30	0.00	445092.00		N 32 13 20.20 N 32 13 20.50	
	2700.00	16.00	28.73	2653.89	-330.11	331.22	181.55	0.00	445117.03		N 32 13 20.74	
	2800.00	16.00	28.73	2750.02	-354.20	355.40	194.81	0.00	445165.38		N 32 13 20.74 N 32 13 20.97	
	2900.00	16.00	28.73	2846.14	-378.30	379.58	208.06	0.00	445189.55		N 32 13 21.21	
	3000.00	16.00	28.73	2942.27	-402.39	403.75	221.31	0.00	445213.73		N 32 13 21.45	
	3100.00	16.00	28.73	3038.39	-426.49	427.93	234.56	0.00	445237.90		N 32 13 21.69	
Castile (CSTL)	3116.76	16.00	28.73	3054.50	-430.52	431.98	236.78	0.00	445241.95		N 32 13 21.73	
,	3200.00	16.00	28.73	3134.52	-450.58	452.10	247.81	0.00	445262.08		N 32 13 21.93	
	3300.00	16.00	28.73	3230.64	-474.68	476.28	261.06	0.00	445286.25		N 32 13 22.17	
	3400.00	16.00	28.73	3326.77	-498.77	500.46	274.32	0.00	445310.43	682983.30	N 32 13 22.41	W 103 44 29.84
	3500.00	16.00	28.73	3422.89	-522.87	524.63	287.57	0.00	445334.60	682996.55	N 32 13 22.64	W 103 44 29.69
	3600.00	16.00	28.73	3519.01	-546.96	548.81	300.82	0.00	445358.78		N 32 13 22.88	
	3700.00	16.00	28.73	3615.14	-571.05	572.98	314.07	0.00	445382.95		N 32 13 23.12	
	3800.00	16.00	28.73	3711.26	-595.15	597.16	327.32	0.00	445407.13		N 32 13 23.36	
	3900.00	16.00	28.73	3807.39	-619.24	621.34	340.57	0.00	445431.30		N 32 13 23.60	
	4000.00	16.00	28.73	3903.51	-643.34	645.51	353.82	0.00	445455.48		N 32 13 23.84	
	4100.00	16.00	28.73	3999.64	-667.43	669.69	367.08	0.00	445479.65		N 32 13 24.08	
	4200.00	16.00	28.73	4095.76	-691.53	693.86	380.33	0.00	445503.83 445528.00		N 32 13 24.31 N 32 13 24.55	
	4300.00 4400.00	16.00 16.00	28.73 28.73	4191.89 4288.01	-715.62 -739.72	718.04 742.22	393.58 406.83	0.00 0.00	445526.00 445552.18		N 32 13 24.55 N 32 13 24.79	
	4500.00	16.00	28.73	4384.13	-763.81	766.39	420.08	0.00	445576.35		N 32 13 25.03	
Drop 0.75°/100ft	4570.46	16.00	28.73	4451.87	-780.79	783.43	429.42	0.00	445593.39		N 32 13 25.20	
	4600.00	15.78	28.73	4480.27	-787.86	790.52	433.31	0.75	445600.48	683142.28	N 32 13 25.27	W 103 44 27.97
Lamar (LMAR)	4672.99	15.23	28.73	4550.61	-804.92	807.63	442.69	0.75	445617.59	683151.67	N 32 13 25.44	W 103 44 27.86
Bell Canyon	4700.00 4713.88	15.03 <i>14.9</i> 3	28.73 28.73	4576.68 <i>45</i> 90.09	-811.08 <i>-814.21</i>	813.82 <i>816</i> .96	446.08 <i>447.80</i>	0.75 <i>0.75</i>	445623.77 445626.92		N 32 13 25.50 N 32 13 25.53	
(BLCN)												
	4800.00	14.28	28.73	4673.43	-833.19	836.01	458.24	0.75	445645.96		N 32 13 25.72	
	4900.00	13.53	28.73	4770.49	-854.20	857.08	469.79	0.75	445667.04		N 32 13 25.92	
	5000.00	12.78	28.73	4867.87	-874.09	877.04	480.73	0.75	445686.99		N 32 13 26.12	
	5100.00 5200.00	12.03 11.28	28.73 28.73	4965.53 5063.47	-892.87 -910.52	895.88 913.60	491.06 500.77	0.75 0.75	445705.83 445723.55		N 32 13 26.31	
	5300.00	11.28 10.53	28.73 28.73	5063.47 5161.66	-910.52 -927.06	930.19	500.77 509.87	0.75 0.75	445723.55 445740.14		N 32 13 26.48 N 32 13 26.65	
	5400.00	9.78	28.73 28.73	5260.09	-942.47	930.19 945.66	518.34	0.75 0.75	445740.14 445755.61		N 32 13 26.80	
	5500.00	9.03	28.73	5358.75	-942.47 -956.76	945.66 959.99	526.20	0.75	445769.94		N 32 13 26.94	
	5600.00	8.28	28.73	5457.61	-969.91	973.19	533.43	0.75	445783.14		N 32 13 27.07	
Cherry Canyon (CRCN)	5619.14	8.14	28.73	5476.55	-972.30	975.59	534.75	0.75	445785.53		N 32 13 27.09	
	5700.00	7.53	28.73	5556.66	-981.93	985.25	540.05	0.75	445795.20		N 32 13 27.19	
	5800.00	6.78	28.73	5655.88	-992.82	996.18	546.04	0.75	445806.12		N 32 13 27.30	
	5900.00	6.03	28.73	5755.25	-1002.58	1005.96	551.40	0.75	445815.91		N 32 13 27.39	
	6000.00	5.28	28.73	5854.76	-1011.19	1014.61	556.14	0.75	445824.55		N 32 13 27.48	
	6100.00	4.53	28.73	5954.40	-1018.67	1022.11	560.25	0.75	445832.05		N 32 13 27.55	
	6200.00	3.78	28.73	6054.13	-1025.00	1028.46	563.73	0.75	445838.41		N 32 13 27.61	
	6300.00	3.03	28.73	6153.95	-1030.20	1033.68	566.59	0.75	445843.62		N 32 13 27.67	
	6400.00	2.28	28.73	6253.85	-1034.25	1037.74	568.82	0.75	445847.68	683277.79	N 32 13 27.71	vv 103 44 26.38

...Javelina Unit 432H\Javelina Unit 432H\Javelina Unit 432H R0 mdv 03Sep21

Comments	MD (ft)	Incl (°)	Azim Grid (°)	TVD (ft)	VSEC (ft)	NS (ft)	EW (ft)	DLS (°/100ft)	Northing (ftUS)	Easting (ftUS)	Latitude (N/S ° ' ")	Longitude (E/W°'")
	6500.00	1.53	28.73	6353.79	-1037.16	1040.66	570.42	0.75	445850.60	683279.39	N 32 13 27.73 \	W 103 44 26.36
	6600.00 6700.00	0.78 0.03	28.73 28.73	6453.77 6553.77	-1038.92 -1039.54	1042.43 1043.05	571.39 571.73	0.75 0.75	445852.37 445853.00		N 32 13 27.75 N 32 13 27.76 N	
Hold Vertical	6704.27	0.00	28.73	6558.04	-1039.54	1043.05	571.73	0.75	445853.00	683280.70	N 32 13 27.76 V	W 103 44 26.35
Brushy Canyon	6800.00	0.00	28.73	6653.77	-1039.54	1043.05	571.73	0.00	445853.00		N 32 13 27.76 V	
(BCN)	6835.08	0.00	28.73	6688.85	-1039.54	1043.05	571.73	0.00	445853.00		N 32 13 27.76 I	
	6900.00 7000.00	0.00 0.00	28.73 28.73	6753.77 6853.77	-1039.54 -1039.54	1043.05 1043.05	571.73 571.73	0.00 0.00	445853.00 445853.00		N 32 13 27.76 N 32 13 27.76 N	
	7100.00	0.00	28.73	6953.77	-1039.54	1043.05	571.73	0.00	445853.00		N 32 13 27.76 V	
	7200.00 7300.00	0.00 0.00	28.73 28.73	7053.77 7153.77	-1039.54 -1039.54	1043.05 1043.05	571.73 571.73	0.00 0.00	445853.00 445853.00		N 32 13 27.76 N 32 13 27.76 N	
	7400.00	0.00	28.73 28.73	7153.77 7253.77	-1039.54	1043.05	571.73 571.73	0.00	445853.00		N 32 13 27.76 N	
	7500.00	0.00	28.73	7353.77	-1039.54	1043.05	571.73	0.00	445853.00		N 32 13 27.76 V	
	7600.00 7700.00	0.00 0.00	28.73 28.73	7453.77 7553.77	-1039.54 -1039.54	1043.05 1043.05	571.73 571.73	0.00 0.00	445853.00 445853.00		N 32 13 27.76 N 32 13 27.76 N	
	7800.00	0.00	28.73	7653.77	-1039.54	1043.05	571.73	0.00	445853.00	683280.70	N 32 13 27.76 V	W 103 44 26.35
	7900.00 8000.00	0.00 0.00	28.73 28.73	7753.77 7853.77	-1039.54 -1039.54	1043.05 1043.05	571.73 571.73	0.00 0.00	445853.00 445853.00		N 32 13 27.76 N 32 13 27.76 N	
	8100.00	0.00	28.73	7953.77	-1039.54	1043.05	571.73	0.00	445853.00	683280.70	N 32 13 27.76 V	W 103 44 26.35
	8200.00 8300.00	0.00 0.00	28.73 28.73	8053.77 8153.77	-1039.54 -1039.54	1043.05 1043.05	571.73 571.73	0.00 0.00	445853.00 445853.00		N 32 13 27.76 N 32 13 27.76 N	
	8400.00	0.00	28.73	8253.77	-1039.54	1043.05	571.73	0.00	445853.00		N 32 13 27.76 V	
Bone Spring	8500.00	0.00	28.73	8353.77	-1039.54	1043.05	571.73	0.00	445853.00	683280.70	N 32 13 27.76 V	W 103 44 26.35
(BSGL)	8570.12	0.00	28.73	8423.89	-1039.54	1043.05	571.73	0.00	445853.00	683280.70	N 32 13 27.76 I	N 103 44 26.35
	8600.00	0.00	28.73	8453.77	-1039.54	1043.05	571.73	0.00	445853.00	683280.70	N 32 13 27.76 V	W 103 44 26.35
Upper Avalon (AVN)	8628.57	0.00	28.73	8482.34	-1039.54	1043.05	571.73	0.00	445853.00	683280.70	N 32 13 27.76 I	N 103 44 26.35
(* * * * * /	8700.00	0.00	28.73	8553.77	-1039.54	1043.05	571.73	0.00	445853.00		N 32 13 27.76 V	
	8800.00 8900.00	0.00 0.00	28.73 28.73	8653.77 8753.77	-1039.54 -1039.54	1043.05 1043.05	571.73 571.73	0.00 0.00	445853.00 445853.00		N 32 13 27.76 N 32 13 27.76 N	
	9000.00	0.00	28.73	8853.77	-1039.54	1043.05	571.73	0.00	445853.00		N 32 13 27.76 N N 32 13 27.76 N	
Lauran Arrata	9100.00	0.00	28.73	8953.77	-1039.54	1043.05	571.73	0.00	445853.00		N 32 13 27.76	
Lower Avalon (AVL)	9104.39	0.00	28.73	8958.16	-1039.54	1043.05	571.73	0.00	445853.00	683280.70	N 32 13 27.76 I	N 103 44 26.35
···-/	9200.00	0.00	28.73	9053.77	-1039.54	1043.05	571.73	0.00	445853.00		N 32 13 27.76	
	9300.00 9400.00	0.00 0.00	28.73 28.73	9153.77 9253.77	-1039.54 -1039.54	1043.05 1043.05	571.73 571.73	0.00 0.00	445853.00 445853.00		N 32 13 27.76 N 32 13 27.76 N	
	9500.00	0.00	28.73 28.73	9353.77	-1039.54	1043.05	571.73 571.73	0.00	445853.00		N 32 13 27.76 N	
First Bone	9600.00	0.00	28.73	9453.77	-1039.54	1043.05	571.73	0.00	445853.00	683280.70	N 32 13 27.76 V	W 103 44 26.35
Spring Upper (FBS)	9625.60	0.00	28.73	9479.37	-1039.54	1043.05	571.73	0.00	445853.00		N 32 13 27.76 I	
	9700.00 9800.00	0.00 0.00	28.73 28.73	9553.77 9653.77 9753.77	-1039.54 -1039.54	1043.05 1043.05	571.73 571.73	0.00 0.00	445853.00 445853.00	683280.70	N 32 13 27.76 N 32 13 27.76 N 32 13 27.76 N	W 103 44 26.35
First Bone	9900.00	0.00	28.73	9755.77	-1039.54	1043.05	571.73	0.00	445853.00	003200.70	N 32 13 21.10	W 103 44 20.33
Spring Lower (FBL)	9913.36	0.00	28.73	9767.13	-1039.54	1043.05	571.73	0.00	445853.00		N 32 13 27.76 I	
	10000.00 10100.00	0.00 0.00	28.73 28.73	9853.77 9953.77	-1039.54 -1039.54	1043.05 1043.05	571.73 571.73	0.00 0.00	445853.00 445853.00		N 32 13 27.76 N 32 13 27.76 N	
Build 10°/100ft	10157.27	0.00	28.73	10011.04	-1039.54	1043.05	571.73	0.00	445853.00	683280.70	N 32 13 27.76 V	W 103 44 26.35
Second Bone	10200.00 10229.14	4.27	179.67	10053.73 10082.72	-1037.95	1041.46	571.74 571.76	10.00	445851.40 445848.50		N 32 13 27.74 \n\ N 32 13 27.71 \n\	
Spring Upper (SBU)	10229.14	7.19 14.27	<i>179.67</i> 179.67	10082.72	-1035.04 -1021.86	1038.55 1025.37	571.76	10.00 10.00	445835.31		N 32 13 27.71 N	
FTP Cross	10398.42	24.11	179.67	10245.13	-989.54	993.05	572.02	10.00	445803.00	683280.99	N 32 13 27.26 I	N 103 44 26.35
Bone Spring	10400.00	24.27	179.67	10246.57	-988.89	992.41	572.02	10.00	445802.35	683280.99	N 32 13 27.26 \	W 103 44 26.35
Upper Target 2	10420.95	26.37	179.67	10265.51	-979.93	983.44	572.08	10.00	445793.39	683281.04	N 32 13 27.17 I	N 103 44 26.35
	10500.00	34.27	179.67	10333.69	-940.06	943.57	572.31	10.00	445753.52		N 32 13 26.77 N	
	10600.00 10700.00	44.27 54.27	179.67 179.67	10411.01 10476.17	-876.84 -801.15	880.35 804.67	572.67 573.11	10.00 10.00	445690.30 445614.62		N 32 13 26.15 N 32 13 25.40 N	
	10800.00	64.27	179.67	10527.20	-715.30	718.82	573.61	10.00	445528.78		N 32 13 24.55	
	10900.00 11000.00	74.27 84.27	179.67 179.67	10562.55 10581.14	-621.89 -523.76	625.41 527.28	574.15 574.72	10.00 10.00	445435.38 445337.25		N 32 13 23.63 N 32 13 22.65 N	
Landing Point	11057.89	90.06	179.67	10584.00	-465.97	469.49	575.05	10.00	445279.47	683284.02	N 32 13 22.08 V	W 103 44 26.35
	11100.00 11200.00	90.06 90.06	179.67 179.67	10583.95 10583.84	-423.86 -323.86	427.38 327.38	575.30 575.88	0.00 0.00	445237.36 445137.36		N 32 13 21.67 N 32 13 20.68 N	
	11300.00	90.06	179.67	10583.74	-223.86	227.38	575.88 576.45	0.00	445037.37		N 32 13 19.69 V	
	11400.00	90.06	179.67	10583.63	-123.86	127.39	577.03	0.00	444937.38		N 32 13 18.70 N	
	11500.00 11600.00	90.06 90.06	179.67 179.67	10583.52 10583.42	-23.86 76.14	27.39 -72.61	577.61 578.19	0.00 0.00	444837.39 444737.39		N 32 13 17.71 N 32 13 16.72 N	
	11700.00	90.06	179.67	10583.31	176.14	-172.61	578.77	0.00	444637.40	683287.74	N 32 13 15.73 \	W 103 44 26.34
	11800.00 11900.00	90.06 90.06	179.67 179.67	10583.20 10583.09	276.14 376.14	-272.61 -372.61	579.35 579.93	0.00 0.00	444537.41 444437.41		N 32 13 14.74 N 32 13 13.75 N	
	12000.00	90.06	179.67	10582.99	476.14	-472.60	580.51	0.00	444337.42	683289.48	N 32 13 12.76 V	W 103 44 26.34
	12100.00 12200.00	90.06 90.06	179.67	10582.88 10582.77	576.14 676.14	-572.60 -672.60	581.09 581.67	0.00 0.00	444237.43 444137.44		N 32 13 11.77 N 32 13 10.78 N	
	12300.00	90.06	179.67 179.67	10582.77	776.14	-672.60 -772.60	582.25	0.00	444137.44		N 32 13 10.76 N	
	12400.00	90.06	179.67	10582.56	876.14	-872.60	582.83	0.00	443937.45		N 32 13 8.80 V	
	12500.00 12600.00	90.06 90.06	179.67 179.67	10582.45 10582.34	976.14 1076.14	-972.60 -1072.59	583.41 583.99	0.00 0.00	443837.46 443737.47		N 32 13 7.81 N 32 13 6.82 N	
	12700.00	90.06	179.67	10582.24	1176.14	-1172.59	584.56	0.00	443637.47		N 32 13 5.83 \	
	12800.00 12900.00	90.06 90.06	179.67 179.67	10582.13 10582.02	1276.14 1376.14	-1272.59 -1372.59	585.14 585.72	0.00 0.00	443537.48 443437.49		N 32 13 4.84 N 32 13 3.85 N	
	13000.00	90.06	179.67	10582.02	1476.14	-1472.59 -1472.59	586.30	0.00	443437.49		N 32 13 3.86 N	
	13100.00	90.06	179.67	10581.81	1576.14	-1572.58	586.88	0.00	443237.50		N 32 13 1.88 V	
	13200.00 13300.00	90.06 90.06	179.67 179.67	10581.70 10581.59	1676.14 1776.14	-1672.58 -1772.58	587.46 588.04	0.00 0.00	443137.51 443037.52		N 32 13 0.89 N N 32 12 59.90 N	
	13400.00	90.06	179.67	10581.48	1876.14	-1872.58	588.62	0.00	442937.52	683297.59	N 32 12 58.91 \	W 103 44 26.34
	13500.00 13600.00	90.06 90.06	179.67 179.67	10581.38 10581.27	1976.14 2076.14	-1972.58 -2072.58	589.20 589.78	0.00 0.00	442837.53 442737.54		N 32 12 57.92 N 32 12 56.93 N	
	13700.00	90.06	179.67	10581.27	2176.14	-2172.57	590.36	0.00	442637.54		N 32 12 56.93 N	
	13800.00	90.06	179.67	10581.06	2276.14	-2272.57	590.94	0.00	442537.55		N 32 12 54.95 N	
	13900.00 14000.00	90.06 90.06	179.67 179.67	10580.95 10580.84	2376.14 2476.14	-2372.57 -2472.57	591.52 592.09	0.00 0.00	442437.56 442337.57		N 32 12 53.96 N 32 12 52.97 N	
	14100.00	90.06	179.67	10580.73	2576.14	-2572.57	592.67	0.00	442237.57	683301.64	N 32 12 51.98 \	W 103 44 26.34
	14200.00 14300.00	90.06 90.06	179.67 179.67	10580.63 10580.52	2676.14 2776.14	-2672.57 -2772.56	593.25 593.83	0.00 0.00	442137.58 442037.59		N 32 12 50.99 N 32 12 50.00 N	
	14400.00	90.06	179.67	10580.41	2876.14	-2872.56	594.41	0.00	441937.59	683303.38	N 32 12 49.01 \	W 103 44 26.33
	14500.00	90.06	179.67 179.67	10580.30	2976.14 3076.14	-2972.56 -3072.56	594.99 595.57	0.00	441837.60 441737.61		N 32 12 48.02 N	
	14600.00 14700.00	90.06 90.06	179.67 179.67	10580.20 10580.09	3076.14 3176.14	-3072.56 -3172.56	595.57 596.15	0.00 0.00	441737.61 441637.62		N 32 12 47.03 N 32 12 46.04 N	
	14800.00	90.06	179.67	10579.98	3276.14	-3272.56	596.73	0.00	441537.62	683305.70	N 32 12 45.05 \	W 103 44 26.33
	14900.00 15000.00	90.06 90.06	179.67 179.67	10579.88 10579.77	3376.14 3476.14	-3372.55 -3472.55	597.31 597.89	0.00 0.00	441437.63 441337.64		N 32 12 44.06 N 32 12 43.07 N	
	- 3 - 3 - 3	32,00						2.00	220.			

Received by OCD: 11/4/2022 7:58:24 AM

Comments	MD	Incl	Azim Grid	TVD	VSEC	NS	EW	DLS	Northing	Easting	Latitude	Longitude
	(ft)	(°)	(°)	(ft)	(ft)	(ft)	(ft)	(°/100ft)	(ftUS)	(ftUS)	(N/S ° ' ")	(E/W ° ' ")
	15100.00	90.06	179.67	10579.66	3576.14	-3572.55	598.47	0.00	441237.65	683307.43		
	15200.00	90.06	179.67	10579.55	3676.14	-3672.55	599.05	0.00	441137.65		N 32 12 41.09 W	
	15300.00	90.06	179.67	10579.45	3776.14	-3772.55	599.63	0.00	441037.66		N 32 12 40.11 W	
	15400.00	90.06	179.67	10579.34	3876.14	-3872.54	600.20	0.00	440937.67		N 32 12 39.12 W	
	15500.00	90.06	179.67	10579.23	3976.14	-3972.54	600.78	0.00	440837.67		N 32 12 38.13 W	
	15600.00	90.06	179.67	10579.12	4076.14	-4072.54	601.36	0.00	440737.68		N 32 12 37.14 W	
MP, Build/Turn	15700.00 15715.69	90.06 90.06	179.67 179.67	10579.02 10579.00	4176.14 4191.83	-4172.54 -4188.23	601.94 602.03	0.00 0.00	440637.69 440622.00		N 32 12 36.15 W N 32 12 35.99 W	
2°/100ft Hold	15739.48	90.54	179.67	10579.00	4215.62	-4100.23 -4212.02	602.03	2.00	440598.21		N 32 12 35.99 W	
Tiolu	15739.40	90.54	179.63	10578.31	4276.14	-4272.53	602.57	0.00	440537.70		N 32 12 35.76 W	
	15900.00	90.54	179.63	10577.37	4376.13	-4372.53	603.21	0.00	440437.71		N 32 12 33.10 W	
	16000.00	90.54	179.63	10576.44	4476.13	-4472.52	603.85	0.00	440337.72		N 32 12 33.18 W	
	16100.00	90.54	179.63	10575.50	4576.12	-4572.52	604.49	0.00	440237.73		N 32 12 32.19 W	
	16200.00	90.54	179.63	10574.57	4676.12	-4672.51	605.14	0.00	440137.75		N 32 12 31.20 W	
	16300.00	90.54	179.63	10573.63	4776.11	-4772.50	605.78	0.00	440037.76		N 32 12 30.21 W	
	16400.00	90.54	179.63	10572.70	4876.11	-4872.50	606.42	0.00	439937.77		N 32 12 29.22 W	
	16500.00	90.54	179.63	10571.76	4976.11	-4972.49	607.06	0.00	439837.78		N 32 12 28.23 W	
	16600.00	90.54	179.63	10570.83	5076.10	-5072.48	607.70	0.00	439737.79		N 32 12 27.24 W	
	16700.00	90.54	179.63	10569.89	5176.10	-5172.48	608.35	0.00	439637.81	683317.31	N 32 12 26.25 W	V 103 44 26.32
	16800.00	90.54	179.63	10568.96	5276.09	-5272.47	608.99	0.00	439537.82	683317.96	N 32 12 25.26 W	V 103 44 26.32
	16900.00	90.54	179.63	10568.02	5376.09	-5372.46	609.63	0.00	439437.83	683318.60	N 32 12 24.27 W	V 103 44 26.32
	17000.00	90.54	179.63	10567.08	5476.08	-5472.46	610.27	0.00	439337.84	683319.24	N 32 12 23.28 W	V 103 44 26.32
	17100.00	90.54	179.63	10566.15	5576.08	-5572.45	610.91	0.00	439237.85	683319.88	N 32 12 22.29 W	V 103 44 26.32
	17200.00	90.54	179.63	10565.21	5676.07	-5672.44	611.56	0.00	439137.87	683320.52	N 32 12 21.30 W	V 103 44 26.31
	17300.00	90.54	179.63	10564.28	5776.07	-5772.44	612.20	0.00	439037.88	683321.17	N 32 12 20.31 W	V 103 44 26.31
	17400.00	90.54	179.63	10563.34	5876.07	-5872.43	612.84	0.00	438937.89	683321.81	N 32 12 19.33 W	V 103 44 26.31
	17500.00	90.54	179.63	10562.41	5976.06	-5972.43	613.48	0.00	438837.90	683322.45	N 32 12 18.34 W	V 103 44 26.31
	17600.00	90.54	179.63	10561.47	6076.06	-6072.42	614.13	0.00	438737.91		N 32 12 17.35 W	
	17700.00	90.54	179.63	10560.54	6176.05	-6172.41	614.77	0.00	438637.93		N 32 12 16.36 W	
	17800.00	90.54	179.63	10559.60	6276.05	-6272.41	615.41	0.00	438537.94		N 32 12 15.37 W	
	17900.00	90.54	179.63	10558.66	6376.04	-6372.40	616.05	0.00	438437.95		N 32 12 14.38 W	
	18000.00	90.54	179.63	10557.73	6476.04	-6472.39	616.69	0.00	438337.96		N 32 12 13.39 W	
	18100.00	90.54	179.63	10556.79	6576.03	-6572.39	617.34	0.00	438237.97		N 32 12 12.40 W	
	18200.00	90.54	179.63	10555.86	6676.03	-6672.38	617.98	0.00	438137.98		N 32 12 11.41 W	
	18300.00 18400.00	90.54	179.63 179.63	10554.92 10553.99	6776.03 6876.02	-6772.37 -6872.37	618.62 619.26	0.00 0.00	438038.00 437938.01		N 32 12 10.42 W N 32 12 9.43 W	
	18500.00	90.54 90.54	179.63	10553.99	6976.02	-6972.36	619.90	0.00	437838.02		N 32 12 9.43 W	
	18600.00	90.54	179.63	10552.12	7076.01	-7072.35	620.55	0.00	437738.03		N 32 12 7.45 W	
	18700.00	90.54	179.63	10551.18	7176.01	-7172.35	621.19	0.00	437638.04		N 32 12 7.45 W	
	18800.00	90.54	179.63	10550.25	7276.00	-7272.34	621.83	0.00	437538.06		N 32 12 5.47 W	
IFP2, Drop 2°/100ft	18826.26	90.54	179.63	10550.00	7302.26	-7298.60	622.00	0.00	437511.80	683330.97	N 32 12 5.21 W	V 103 44 26.30
Hold	18854.58	89.97	179.63	10549.88	7330.58	-7326.92	622.18	2.00	437483.48	683331.15	N 32 12 4.93 W	V 103 44 26.30
	18900.00	89.97	179.63	10549.90								
		00.07	179.03	10349.90	7376.00	-7372.34	622.48	0.00	437438.07	683331.45	N 32 12 4.48 W	V 103 44 26.30
	19000.00	89.97	179.63	10549.95	7376.00 7476.00	-7372.34 -7472.34	622.48 623.13	0.00 0.00	437438.07 437338.07			
	19100.00	89.97 89.97		10549.95 10550.01		-7472.34 -7572.33	623.13 623.79		437338.07 437238.08	683332.10 683332.75	N 32 12 4.48 W N 32 12 3.49 W N 32 12 2.50 W	V 103 44 26.30 V 103 44 26.29
	19100.00 19200.00	89.97 89.97 89.97	179.63 179.63 179.63	10549.95 10550.01 10550.06	7476.00 7576.00 7676.00	-7472.34 -7572.33 -7672.33	623.13 623.79 624.44	0.00 0.00 0.00	437338.07 437238.08 437138.09	683332.10 683332.75 683333.41	N 32 12 4.48 W N 32 12 3.49 W N 32 12 2.50 W N 32 12 1.51 W	V 103 44 26.30 V 103 44 26.29 V 103 44 26.29
	19100.00 19200.00 19300.00	89.97 89.97 89.97 89.97	179.63 179.63 179.63 179.63	10549.95 10550.01 10550.06 10550.11	7476.00 7576.00 7676.00 7776.00	-7472.34 -7572.33 -7672.33 -7772.33	623.13 623.79 624.44 625.09	0.00 0.00 0.00 0.00	437338.07 437238.08 437138.09 437038.10	683332.10 683332.75 683333.41 683334.06	N 32 12 4.48 W N 32 12 3.49 W N 32 12 2.50 W N 32 12 1.51 W N 32 12 0.52 W	V 103 44 26.30 V 103 44 26.29 V 103 44 26.29 V 103 44 26.29
	19100.00 19200.00 19300.00 19400.00	89.97 89.97 89.97 89.97 89.97	179.63 179.63 179.63 179.63 179.63	10549.95 10550.01 10550.06 10550.11 10550.16	7476.00 7576.00 7676.00 7776.00 7876.00	-7472.34 -7572.33 -7672.33 -7772.33 -7872.33	623.13 623.79 624.44 625.09 625.75	0.00 0.00 0.00 0.00 0.00	437338.07 437238.08 437138.09 437038.10 436938.10	683332.10 683332.75 683333.41 683334.06 683334.71	N 32 12 4.48 W N 32 12 3.49 W N 32 12 2.50 W N 32 12 1.51 W N 32 12 0.52 W N 32 11 59.53 W	V 103 44 26.30 V 103 44 26.29 V 103 44 26.29 V 103 44 26.29 V 103 44 26.29
	19100.00 19200.00 19300.00 19400.00 19500.00	89.97 89.97 89.97 89.97 89.97	179.63 179.63 179.63 179.63 179.63	10549.95 10550.01 10550.06 10550.11 10550.16 10550.22	7476.00 7576.00 7676.00 7776.00 7876.00 7976.00	-7472.34 -7572.33 -7672.33 -7772.33 -7872.33 -7972.32	623.13 623.79 624.44 625.09 625.75 626.40	0.00 0.00 0.00 0.00 0.00 0.00	437338.07 437238.08 437138.09 437038.10 436938.10 436838.11	683332.10 683332.75 683333.41 683334.06 683334.71 683335.37	N 32 12 4.48 W N 32 12 3.49 W N 32 12 2.50 W N 32 12 1.51 W N 32 12 0.52 W N 32 11 59.53 W N 32 11 58.55 W	V 103 44 26.30 V 103 44 26.29 V 103 44 26.29 V 103 44 26.29 V 103 44 26.29 V 103 44 26.29
	19100.00 19200.00 19300.00 19400.00 19500.00 19600.00	89.97 89.97 89.97 89.97 89.97 89.97	179.63 179.63 179.63 179.63 179.63 179.63	10549.95 10550.01 10550.06 10550.11 10550.16 10550.22 10550.27	7476.00 7576.00 7676.00 7776.00 7876.00 7976.00 8076.00	-7472.34 -7572.33 -7672.33 -7772.33 -7872.33 -7972.32 -8072.32	623.13 623.79 624.44 625.09 625.75 626.40 627.05	0.00 0.00 0.00 0.00 0.00 0.00	437338.07 437238.08 437138.09 437038.10 436938.10 436838.11 436738.12	683332.10 683332.75 683333.41 683334.06 683334.71 683335.37 683336.02	N 32 12 4.48 W N 32 12 3.49 W N 32 12 2.50 W N 32 12 1.51 W N 32 12 0.52 W N 32 11 59.53 W N 32 11 58.55 W N 32 11 57.56 W	V 103 44 26.30 V 103 44 26.29 V 103 44 26.29
	19100.00 19200.00 19300.00 19400.00 19500.00 19600.00 19700.00	89.97 89.97 89.97 89.97 89.97 89.97 89.97	179.63 179.63 179.63 179.63 179.63 179.63 179.63	10549.95 10550.01 10550.06 10550.11 10550.16 10550.22 10550.27 10550.32	7476.00 7576.00 7676.00 7776.00 7876.00 7976.00 8076.00 8176.00	-7472.34 -7572.33 -7672.33 -7772.33 -7872.33 -7972.32 -8072.32 -8172.32	623.13 623.79 624.44 625.09 625.75 626.40 627.05 627.71	0.00 0.00 0.00 0.00 0.00 0.00 0.00	437338.07 437238.08 437138.09 437038.10 436938.10 436838.11 436738.12 436638.13	683332.10 683332.75 683333.41 683334.06 683334.71 683335.37 683336.02 683336.67	N 32 12 4.48 W N 32 12 3.49 W N 32 12 2.50 W N 32 12 1.51 W N 32 12 0.52 W N 32 11 59.53 W N 32 11 58.55 W N 32 11 57.56 W N 32 11 56.57 W	V 103 44 26.30 V 103 44 26.29 V 103 44 26.29
	19100.00 19200.00 19300.00 19400.00 19500.00 19600.00 19700.00 19800.00	89.97 89.97 89.97 89.97 89.97 89.97 89.97 89.97	179.63 179.63 179.63 179.63 179.63 179.63 179.63 179.63	10549.95 10550.01 10550.06 10550.11 10550.16 10550.22 10550.27 10550.32 10550.38	7476.00 7576.00 7676.00 7776.00 7876.00 7976.00 8076.00 8176.00 8276.00	-7472.34 -7572.33 -7672.33 -7772.33 -7872.33 -7972.32 -8072.32 -8172.32 -8272.32	623.13 623.79 624.44 625.09 625.75 626.40 627.05 627.71 628.36	0.00 0.00 0.00 0.00 0.00 0.00 0.00 0.0	437338.07 437238.08 437138.09 437038.10 436938.10 436838.11 436738.12 436638.13 436538.13	683332.10 683332.75 683333.41 683334.06 683334.71 683335.37 683336.02 683336.67 683337.33	N 32 12 4.48 W N 32 12 3.49 W N 32 12 2.50 W N 32 12 1.51 W N 32 12 0.52 W N 32 11 59.53 W N 32 11 58.55 W N 32 11 56.57 W N 32 11 55.58 W	V 103 44 26.30 V 103 44 26.29 V 103 44 26.29
	19100.00 19200.00 19300.00 19400.00 19500.00 19600.00 19700.00 19800.00	89.97 89.97 89.97 89.97 89.97 89.97 89.97 89.97 89.97	179.63 179.63 179.63 179.63 179.63 179.63 179.63 179.63 179.63	10549.95 10550.01 10550.06 10550.11 10550.16 10550.22 10550.27 10550.32 10550.38 10550.43	7476.00 7576.00 7676.00 7776.00 7876.00 7976.00 8076.00 8176.00 8276.00 8376.00	-7472.34 -7572.33 -7672.33 -7772.33 -7872.33 -7972.32 -8072.32 -8172.32 -8272.32 -8372.32	623.13 623.79 624.44 625.09 625.75 626.40 627.05 627.71 628.36 629.02	0.00 0.00 0.00 0.00 0.00 0.00 0.00 0.0	437338.07 437238.08 437138.09 437038.10 436938.10 436838.11 436738.12 436638.13 436538.13 436438.14	683332.10 683332.75 683333.41 683334.06 683334.71 683335.37 683336.02 683337.33 683337.98	N 32 12 4.48 W N 32 12 3.49 W N 32 12 2.50 W N 32 12 1.51 W N 32 12 0.52 W N 32 11 59.53 W N 32 11 58.55 W N 32 11 57.56 W N 32 11 55.58 W N 32 11 55.58 W N 32 11 54.59 W	V 103 44 26.30 V 103 44 26.29 V 103 44 26.29
	19100.00 19200.00 19300.00 19400.00 19500.00 19600.00 19700.00 19800.00 19900.00	89.97 89.97 89.97 89.97 89.97 89.97 89.97 89.97 89.97	179.63 179.63 179.63 179.63 179.63 179.63 179.63 179.63 179.63	10549.95 10550.01 10550.06 10550.11 10550.16 10550.22 10550.27 10550.32 10550.38 10550.43	7476.00 7576.00 7676.00 7776.00 7876.00 7976.00 8076.00 8176.00 8276.00 8376.00	-7472.34 -7572.33 -7672.33 -7772.33 -7872.33 -7972.32 -8072.32 -8172.32 -8272.32 -8372.32 -8472.31	623.13 623.79 624.44 625.09 625.75 626.40 627.05 627.71 628.36 629.02 629.67	0.00 0.00 0.00 0.00 0.00 0.00 0.00 0.0	437338.07 437238.08 437138.09 437038.10 436938.10 436838.11 436738.12 436638.13 436538.13 436438.14 436338.15	683332.10 683332.75 683333.41 683334.06 683335.37 683335.37 683336.02 683337.33 683337.98 683338.63	N 32 12 4.48 W N 32 12 3.49 W N 32 12 2.50 W N 32 12 1.51 W N 32 12 0.52 W N 32 11 59.53 W N 32 11 58.55 W N 32 11 57.56 W N 32 11 55.58 W N 32 11 54.59 W N 32 11 53.60 W	V 103 44 26.30 V 103 44 26.29 V 103 44 26.28 V 103 44 26.28
	19100.00 19200.00 19300.00 19400.00 19500.00 19600.00 19700.00 19800.00 19900.00 20000.00	89.97 89.97 89.97 89.97 89.97 89.97 89.97 89.97 89.97 89.97	179.63 179.63 179.63 179.63 179.63 179.63 179.63 179.63 179.63 179.63	10549.95 10550.01 10550.06 10550.11 10550.16 10550.22 10550.27 10550.32 10550.38 10550.43 10550.48 10550.54	7476.00 7576.00 7676.00 7776.00 7876.00 8076.00 8176.00 8276.00 8376.00 8476.00	-7472.34 -7572.33 -7672.33 -7772.33 -7872.33 -7972.32 -8072.32 -8172.32 -8272.32 -8372.32 -8472.31 -8572.31	623.13 623.79 624.44 625.09 625.75 626.40 627.05 627.71 628.36 629.02 629.67 630.32	0.00 0.00 0.00 0.00 0.00 0.00 0.00 0.0	437338.07 437238.08 437138.09 437038.10 436938.10 436838.11 436738.12 436638.13 436538.13 436438.14 436338.15 436238.16	683332.10 683332.75 683333.41 683334.06 683334.71 683335.37 683336.02 683336.67 683337.33 683337.98 683338.63 683339.29	N 32 12 4.48 W N 32 12 3.49 W N 32 12 2.50 W N 32 12 1.51 W N 32 12 0.52 W N 32 11 59.53 W N 32 11 58.55 W N 32 11 57.56 W N 32 11 56.57 W N 32 11 55.58 W N 32 11 54.59 W N 32 11 53.60 W N 32 11 52.61 W	V 103 44 26.30 V 103 44 26.29 V 103 44 26.28 V 103 44 26.28 V 103 44 26.28
	19100.00 19200.00 19300.00 19400.00 19500.00 19600.00 19700.00 19800.00 19900.00 20100.00 20200.00	89.97 89.97 89.97 89.97 89.97 89.97 89.97 89.97 89.97 89.97 89.97	179.63 179.63 179.63 179.63 179.63 179.63 179.63 179.63 179.63 179.63 179.63	10549.95 10550.01 10550.06 10550.11 10550.22 10550.27 10550.32 10550.38 10550.43 10550.43 10550.54 10550.54	7476.00 7576.00 7676.00 7776.00 7876.00 8076.00 8176.00 8276.00 8376.00 8476.00 8576.00	-7472.34 -7572.33 -7672.33 -7772.33 -7872.33 -7972.32 -8072.32 -8172.32 -8272.32 -8272.32 -8472.31 -8572.31 -8672.31	623.13 623.79 624.44 625.09 625.75 626.40 627.05 627.71 628.36 629.02 629.67 630.32 630.98	0.00 0.00 0.00 0.00 0.00 0.00 0.00 0.00 0.00 0.00 0.00	437338.07 437238.08 437138.09 437038.10 436938.10 436838.11 436738.12 436638.13 436538.13 436438.14 436338.15 436238.16 436138.16	683332.10 683332.75 683333.41 683334.06 683334.71 683335.37 683336.02 683337.33 683337.98 683337.98 683339.29 683339.94	N 32 12 4.48 W N 32 12 3.49 W N 32 12 2.50 W N 32 12 1.51 W N 32 12 0.52 W N 32 11 59.53 W N 32 11 58.55 W N 32 11 57.56 W N 32 11 55.58 W N 32 11 54.59 W N 32 11 53.60 W N 32 11 52.61 W N 32 11 51.62 W	V 103 44 26.30 V 103 44 26.29 V 103 44 26.28 V 103 44 26.28 V 103 44 26.28 V 103 44 26.28
	19100.00 19200.00 19300.00 19400.00 19500.00 19600.00 19700.00 19800.00 19900.00 20100.00 20200.00 20300.00	89.97 89.97 89.97 89.97 89.97 89.97 89.97 89.97 89.97 89.97 89.97 89.97	179.63 179.63 179.63 179.63 179.63 179.63 179.63 179.63 179.63 179.63 179.63 179.63	10549.95 10550.01 10550.06 10550.11 10550.16 10550.22 10550.27 10550.32 10550.38 10550.43 10550.48 10550.59 10550.64	7476.00 7576.00 7676.00 7776.00 7876.00 8076.00 8176.00 8276.00 8376.00 8476.00 8576.00 8676.00	-7472.34 -7572.33 -7672.33 -7772.33 -7872.33 -7972.32 -8072.32 -8172.32 -8272.32 -8272.32 -8472.31 -8572.31 -8672.31	623.13 623.79 624.44 625.09 625.75 626.40 627.05 627.71 628.36 629.02 629.67 630.32 630.98 631.63	0.00 0.00 0.00 0.00 0.00 0.00 0.00 0.00 0.00 0.00 0.00 0.00	437338.07 437238.08 437138.09 437038.10 436938.10 436838.11 436738.12 436638.13 436538.13 436438.14 436338.15 436238.16 436138.16 436038.17	683332.10 683332.75 683333.41 683334.06 683334.71 683335.37 683336.02 683336.67 683337.98 683337.98 683339.29 683339.29 683339.29 683339.94 683340.59	N 32 12 4.48 W N 32 12 3.49 W N 32 12 2.50 W N 32 12 1.51 W N 32 12 0.52 W N 32 11 59.53 W N 32 11 58.55 W N 32 11 57.56 W N 32 11 55.58 W N 32 11 55.58 W N 32 11 54.59 W N 32 11 52.61 W N 32 11 51.62 W N 32 11 51.62 W N 32 11 50.63 W	V 103 44 26.30 V 103 44 26.29 V 103 44 26.28 V 103 44 26.28
	19100.00 19200.00 19300.00 19400.00 19500.00 19600.00 19700.00 19800.00 20000.00 20100.00 20200.00 20300.00 20400.00	89.97 89.97 89.97 89.97 89.97 89.97 89.97 89.97 89.97 89.97 89.97 89.97	179.63 179.63 179.63 179.63 179.63 179.63 179.63 179.63 179.63 179.63 179.63 179.63 179.63	10549.95 10550.01 10550.06 10550.11 10550.16 10550.22 10550.27 10550.32 10550.38 10550.43 10550.48 10550.54 10550.54 10550.59 10550.64 10550.70	7476.00 7576.00 7676.00 7776.00 7876.00 8076.00 8176.00 8276.00 8376.00 8476.00 8576.00 8676.00 8776.00	-7472.34 -7572.33 -7672.33 -7772.33 -7872.33 -7972.32 -8072.32 -8172.32 -8272.32 -8272.32 -8472.31 -8572.31 -8672.31 -8772.31	623.13 623.79 624.44 625.09 625.75 626.40 627.05 627.71 628.36 629.02 629.67 630.32 630.98 631.63 632.28	0.00 0.00 0.00 0.00 0.00 0.00 0.00 0.00 0.00 0.00 0.00 0.00 0.00	437338.07 437238.08 437138.09 437038.10 436938.10 436838.11 436738.12 436638.13 436538.13 436438.14 436338.15 436138.16 436038.17 435938.18	683332.10 683332.75 683333.41 683334.06 683334.71 683335.37 683336.02 683337.33 683337.98 683337.98 683339.29 683339.29 683339.29 683340.59 683341.25	N 32 12 4.48 W N 32 12 3.49 W N 32 12 2.50 W N 32 12 1.51 W N 32 12 0.52 W N 32 11 59.53 W N 32 11 58.55 W N 32 11 57.56 W N 32 11 55.58 W N 32 11 54.59 W N 32 11 54.59 W N 32 11 52.61 W N 32 11 51.62 W N 32 11 50.63 W N 32 11 49.64 W	V 103 44 26.30 V 103 44 26.29 V 103 44 26.28 V 103 44 26.28
	19100.00 19200.00 19300.00 19400.00 19500.00 19600.00 19700.00 19800.00 20000.00 20100.00 20200.00 20300.00 20400.00 20500.00	89.97 89.97 89.97 89.97 89.97 89.97 89.97 89.97 89.97 89.97 89.97 89.97 89.97	179.63 179.63 179.63 179.63 179.63 179.63 179.63 179.63 179.63 179.63 179.63 179.63 179.63 179.63	10549.95 10550.01 10550.06 10550.11 10550.16 10550.22 10550.27 10550.32 10550.38 10550.43 10550.43 10550.54 10550.54 10550.59 10550.64 10550.70	7476.00 7576.00 7676.00 7776.00 7876.00 8076.00 8176.00 8276.00 8376.00 8476.00 8576.00 8676.00 876.00 876.00	-7472.34 -7572.33 -7672.33 -7772.33 -7872.33 -7972.32 -8072.32 -8172.32 -8272.32 -8272.32 -8372.32 -8472.31 -8672.31 -8772.31 -8872.31 -8872.31	623.13 623.79 624.44 625.09 625.75 626.40 627.05 627.71 628.36 629.02 629.67 630.32 630.98 631.63 632.28 632.94	0.00 0.00 0.00 0.00 0.00 0.00 0.00 0.00 0.00 0.00 0.00 0.00 0.00	437338.07 437238.08 437138.09 437038.10 436938.10 436838.11 436738.12 436638.13 436538.13 436438.14 436338.15 436238.16 436138.16 436038.17 435938.18 435838.19	683332.10 683332.75 683333.41 683334.06 683334.71 683335.37 683336.67 683337.33 683337.98 683337.98 683339.29 683339.29 683339.29 683340.59 683341.25 683341.90	N 32 12 4.48 W N 32 12 3.49 W N 32 12 2.50 W N 32 12 0.52 W N 32 12 0.52 W N 32 11 59.53 W N 32 11 58.55 W N 32 11 57.56 W N 32 11 56.57 W N 32 11 55.58 W N 32 11 54.59 W N 32 11 53.60 W N 32 11 52.61 W N 32 11 50.63 W N 32 11 49.64 W N 32 11 48.65 W	V 103 44 26.29 V 103 44 26.28 V 103 44 26.28
	19100.00 19200.00 19300.00 19400.00 19500.00 19600.00 19700.00 19800.00 20000.00 20100.00 20200.00 20300.00 20400.00 20500.00	89.97 89.97 89.97 89.97 89.97 89.97 89.97 89.97 89.97 89.97 89.97 89.97 89.97 89.97	179.63 179.63 179.63 179.63 179.63 179.63 179.63 179.63 179.63 179.63 179.63 179.63 179.63 179.63 179.63	10549.95 10550.01 10550.06 10550.11 10550.16 10550.22 10550.27 10550.32 10550.38 10550.43 10550.43 10550.54 10550.54 10550.59 10550.64 10550.70 10550.70	7476.00 7576.00 7676.00 7776.00 7876.00 8076.00 8176.00 8276.00 8376.00 8476.00 8576.00 8676.00 876.00 8976.00	-7472.34 -7572.33 -7672.33 -7772.33 -7872.33 -7972.32 -8072.32 -8172.32 -8272.32 -8272.32 -8472.31 -8572.31 -8672.31 -8772.31 -8872.31 -8972.30 -9072.30	623.13 623.79 624.44 625.09 625.75 626.40 627.05 627.71 628.36 629.02 629.67 630.32 630.98 631.63 632.28 632.94 633.59	0.00 0.00 0.00 0.00 0.00 0.00 0.00 0.00 0.00 0.00 0.00 0.00 0.00 0.00	437338.07 437238.08 437138.09 437038.10 436938.10 436838.11 436738.12 436638.13 436538.13 436438.14 436338.15 436238.16 436138.16 436038.17 435938.18 435838.19 435738.19	683332.10 683332.75 683333.41 683334.06 683334.71 683335.37 683336.02 683337.33 683337.98 683337.98 683339.29 683339.29 683340.59 683341.25 683341.25 683342.55	N 32 12 4.48 W N 32 12 3.49 W N 32 12 2.50 W N 32 12 1.51 W N 32 12 0.52 W N 32 11 59.53 W N 32 11 58.55 W N 32 11 57.56 W N 32 11 55.58 W N 32 11 55.58 W N 32 11 54.59 W N 32 11 54.59 W N 32 11 54.59 W N 32 11 54.60 W N 32 11 50.63 W N 32 11 49.64 W N 32 11 49.64 W N 32 11 48.65 W N 32 11 47.66 W	V 103 44 26.30 V 103 44 26.29 V 103 44 26.28 V 103 44 26.28
	19100.00 19200.00 19300.00 19400.00 19500.00 19600.00 19700.00 19800.00 20000.00 20100.00 20200.00 20300.00 20400.00 20500.00 20600.00	89.97 89.97 89.97 89.97 89.97 89.97 89.97 89.97 89.97 89.97 89.97 89.97 89.97 89.97 89.97	179.63 179.63 179.63 179.63 179.63 179.63 179.63 179.63 179.63 179.63 179.63 179.63 179.63 179.63 179.63 179.63	10549.95 10550.01 10550.06 10550.11 10550.16 10550.22 10550.27 10550.32 10550.38 10550.43 10550.48 10550.54 10550.54 10550.59 10550.64 10550.70 10550.70 10550.75 10550.80	7476.00 7576.00 7676.00 7776.00 7876.00 8076.00 8176.00 8276.00 8376.00 8476.00 8576.00 8676.00 876.00 876.00 9076.00 9176.00	-7472.34 -7572.33 -7672.33 -7772.33 -7872.33 -7972.32 -8072.32 -8172.32 -8272.32 -8272.32 -8472.31 -8572.31 -8672.31 -8772.31 -8972.30 -9072.30 -9172.30	623.13 623.79 624.44 625.09 625.75 626.40 627.05 627.71 628.36 629.02 629.67 630.32 630.98 631.63 632.28 632.94 633.59 634.24	0.00 0.00 0.00 0.00 0.00 0.00 0.00 0.00 0.00 0.00 0.00 0.00 0.00 0.00	437338.07 437238.08 437138.09 437038.10 436938.10 436838.11 436738.12 436638.13 436538.13 436438.14 436338.15 436238.16 436138.16 436038.17 435938.18 435838.19 435738.19 435638.20	683332.10 683332.75 683333.41 683334.06 683334.71 683335.37 683336.02 683337.33 683337.98 683337.98 683339.29 683339.29 683340.59 683341.25 683341.90 683342.55 683343.21	N 32 12 4.48 W N 32 12 3.49 W N 32 12 2.50 W N 32 12 0.52 W N 32 12 59.53 W N 32 11 59.53 W N 32 11 57.56 W N 32 11 56.57 W N 32 11 55.58 W N 32 11 54.59 W N 32 11 54.59 W N 32 11 52.61 W N 32 11 51.62 W N 32 11 50.63 W N 32 11 49.64 W N 32 11 49.64 W N 32 11 47.66 W N 32 11 47.66 W N 32 11 47.66 W N 32 11 46.67 W	V 103 44 26.30 V 103 44 26.29 V 103 44 26.28 V 103 44 26.28
I TP Cross	19100.00 19200.00 19300.00 19400.00 19500.00 19600.00 19700.00 19800.00 20000.00 20100.00 20200.00 20300.00 20400.00 20500.00 20600.00 20700.00	89.97 89.97 89.97 89.97 89.97 89.97 89.97 89.97 89.97 89.97 89.97 89.97 89.97 89.97 89.97 89.97	179.63 179.63 179.63 179.63 179.63 179.63 179.63 179.63 179.63 179.63 179.63 179.63 179.63 179.63 179.63 179.63 179.63	10549.95 10550.01 10550.06 10550.11 10550.16 10550.22 10550.32 10550.32 10550.43 10550.48 10550.54 10550.59 10550.64 10550.70 10550.70 10550.75 10550.80 10550.85	7476.00 7576.00 7676.00 7776.00 7876.00 8076.00 8176.00 8276.00 8376.00 8476.00 8576.00 8676.00 876.00 8976.00 9076.00 9176.00	-7472.34 -7572.33 -7672.33 -7772.33 -7872.33 -7972.32 -8072.32 -8172.32 -8272.32 -8272.32 -8472.31 -8572.31 -8672.31 -8772.31 -8772.31 -8972.30 -9072.30 -9172.30 -9272.30	623.13 623.79 624.44 625.09 625.75 626.40 627.05 627.71 628.36 629.02 629.67 630.32 630.98 631.63 632.28 632.28 632.94 633.59 634.24 634.90	0.00 0.00 0.00 0.00 0.00 0.00 0.00 0.0	437338.07 437238.08 437138.09 437038.10 436938.10 436838.11 436738.12 436638.13 436538.13 436438.14 436338.15 436238.16 436138.16 436038.17 435938.18 435738.19 435738.19 435638.20 435538.21	683332.10 683332.75 683333.41 683334.06 683334.71 683335.37 683336.02 683336.67 683337.98 683337.98 683339.29 683339.29 683340.59 683341.25 683341.25 683342.55 683343.21 683343.86	N 32 12 4.48 W N 32 12 3.49 W N 32 12 2.50 W N 32 12 1.51 W N 32 12 0.52 W N 32 11 59.53 W N 32 11 58.55 W N 32 11 57.56 W N 32 11 55.58 W N 32 11 55.58 W N 32 11 54.59 W N 32 11 52.61 W N 32 11 52.61 W N 32 11 50.63 W N 32 11 49.64 W N 32 11 49.64 W N 32 11 47.66 W N 32 11 47.66 W N 32 11 46.67 W N 32 11 45.68 W	V 103 44 26.30 V 103 44 26.29 V 103 44 26.28 V 103 44 26.28
LTP Cross SND 14 23 FED COM	19100.00 19200.00 19300.00 19400.00 19500.00 19600.00 19700.00 19800.00 20000.00 20100.00 20200.00 20300.00 20400.00 20500.00 20600.00 20800.00 20899.22	89.97 89.97 89.97 89.97 89.97 89.97 89.97 89.97 89.97 89.97 89.97 89.97 89.97 89.97 89.97 89.97	179.63 179.63 179.63 179.63 179.63 179.63 179.63 179.63 179.63 179.63 179.63 179.63 179.63 179.63 179.63 179.63 179.63 179.63	10549.95 10550.01 10550.06 10550.11 10550.16 10550.22 10550.27 10550.32 10550.38 10550.43 10550.48 10550.54 10550.59 10550.64 10550.70 10550.70 10550.75 10550.80 10550.85 10550.91 10550.96	7476.00 7576.00 7676.00 7776.00 7876.00 8076.00 8176.00 8276.00 8376.00 8476.00 8576.00 8676.00 876.00 9076.00 9076.00 9176.00 9375.22	-7472.34 -7572.33 -7672.33 -7772.33 -7872.33 -7972.32 -8072.32 -8172.32 -8272.32 -8272.32 -8372.32 -8472.31 -8672.31 -8672.31 -8772.31 -8772.31 -8972.30 -9072.30 -9172.30 -9272.30 -9371.51	623.13 623.79 624.44 625.09 625.75 626.40 627.05 627.71 628.36 629.02 629.67 630.32 630.98 631.63 632.28 632.28 632.94 633.59 634.24 634.90 635.54	0.00 0.00 0.00 0.00 0.00 0.00 0.00 0.0	437338.07 437238.08 437138.09 437038.10 436938.10 436838.11 436738.12 436638.13 436538.13 436438.14 436338.15 436138.16 436138.16 436038.17 435938.18 435738.19 435738.19 435638.20 435538.21 435439.00	683332.10 683332.75 683333.41 683334.06 683334.71 683335.37 683336.02 683337.33 683337.98 683337.98 683339.29 683339.29 683340.59 683341.25 683341.90 683342.55 683343.21 683343.86 683344.51	N 32 12 4.48 W N 32 12 3.49 W N 32 12 2.50 W N 32 12 1.51 W N 32 12 0.52 W N 32 11 59.53 W N 32 11 58.55 W N 32 11 56.57 W N 32 11 55.58 W N 32 11 55.58 W N 32 11 54.59 W N 32 11 54.59 W N 32 11 54.60 W N 32 11 50.63 W N 32 11 50.63 W N 32 11 49.64 W N 32 11 49.64 W N 32 11 47.66 W N 32 11 46.67 W N 32 11 45.68 W N 32 11 44.70 W	V 103 44 26.29 V 103 44 26.28 V 103 44 26.27 V 103 44 26.27 V 103 44 26.27
	19100.00 19200.00 19300.00 19400.00 19500.00 19600.00 19700.00 19800.00 20000.00 20100.00 20200.00 20300.00 20400.00 20500.00 20600.00 20700.00	89.97 89.97 89.97 89.97 89.97 89.97 89.97 89.97 89.97 89.97 89.97 89.97 89.97 89.97 89.97 89.97	179.63 179.63 179.63 179.63 179.63 179.63 179.63 179.63 179.63 179.63 179.63 179.63 179.63 179.63 179.63 179.63 179.63	10549.95 10550.01 10550.06 10550.11 10550.16 10550.22 10550.32 10550.32 10550.43 10550.48 10550.54 10550.59 10550.64 10550.70 10550.70 10550.75 10550.80 10550.85	7476.00 7576.00 7676.00 7776.00 7876.00 8076.00 8176.00 8276.00 8376.00 8476.00 8576.00 8676.00 876.00 8976.00 9076.00 9176.00	-7472.34 -7572.33 -7672.33 -7772.33 -7872.33 -7972.32 -8072.32 -8172.32 -8272.32 -8272.32 -8472.31 -8572.31 -8672.31 -8772.31 -8772.31 -8972.30 -9072.30 -9172.30 -9272.30	623.13 623.79 624.44 625.09 625.75 626.40 627.05 627.71 628.36 629.02 629.67 630.32 630.98 631.63 632.28 632.28 632.94 633.59 634.24 634.90	0.00 0.00 0.00 0.00 0.00 0.00 0.00 0.0	437338.07 437238.08 437138.09 437038.10 436938.10 436838.11 436738.12 436638.13 436538.13 436438.14 436338.15 436238.16 436138.16 436038.17 435938.18 435738.19 435738.19 435638.20 435538.21	683332.10 683332.75 683333.41 683334.06 683334.71 683335.37 683336.02 683337.33 683337.98 683337.98 683339.29 683339.29 683340.59 683341.25 683341.90 683342.55 683343.21 683343.86 683344.51 683344.51	N 32 12 4.48 W N 32 12 3.49 W N 32 12 2.50 W N 32 12 1.51 W N 32 12 0.52 W N 32 11 59.53 W N 32 11 58.55 W N 32 11 57.56 W N 32 11 55.58 W N 32 11 55.58 W N 32 11 54.59 W N 32 11 52.61 W N 32 11 52.61 W N 32 11 50.63 W N 32 11 49.64 W N 32 11 49.64 W N 32 11 47.66 W N 32 11 47.66 W N 32 11 46.67 W N 32 11 45.68 W	V 103 44 26.30 V 103 44 26.29 V 103 44 26.28 V 103 44 26.27 V 103 44 26.27 V 103 44 26.27 V 103 44 26.27 V 103 44 26.27

Survey Type:

Def Plan

Survey Error Model: Survey Program: ISCWSA Rev 3 *** 3-D 97.071% Confidence 3.0000 sigma

Description	Part	MD From (ft)	MD To (ft)	EOU Freq (ft)	Hole Size Casing Diameter (in) (in)		Expected Max Inclination (deg)	Survey Tool Type	Borehole / Survey
	1	0.000	28.000	1/100.000	30.000	30.000		B001Mb_MWD+HRGM-Depth Only	Javelina Unit 432H / Javelina Unit 432H R0 mdv 03Sep21
	1	28.000	20974.223	1/100.000	30.000	30.000		B001Mb_MWD+HRGM	Javelina Unit 432H / Javelina Unit 432H R0 mdv 03Sep21

PECOS DISTRICT DRILLING CONDITIONS OF APPROVAL

OPERATOR'S NAME: Chevron

> LEASE NO.: NMNM141882

WELL NAME & NO.: SND 14 23 FED COM P249 432H

SURFACE HOLE FOOTAGE: 1090'/N & 908'/E **BOTTOM HOLE FOOTAGE** 25'/S & 330'/E

> LOCATION: Section 14, T.24 S., R.31 E., NMPM

COUNTY: Eddy County, New Mexico

COA

H2S	O Yes	• No	
Potash	O None	Secretary	© R-111-P
Cave/Karst Potential	• Low	Medium	O High
Cave/Karst Potential	Critical		
Variance	O None	Flex Hose	Other
Wellhead	Conventional	• Multibowl	O Both
Other	☐ 4 String Area	☐ Capitan Reef	□WIPP
Other	☐ Fluid Filled	☐ Cement Squeeze	☐ Pilot Hole
Special Requirements	☐ Water Disposal	☑ COM	□ Unit
Break Testing	Yes	O No	

A. HYDROGEN SULFIDE

Hydrogen Sulfide (H2S) monitors shall be installed prior to drilling out the surface shoe. If H2S is detected in concentrations greater than 100 ppm, the Hydrogen Sulfide area shall meet Onshore Order 6 requirements, which includes equipment and personnel/public protection items. If Hydrogen Sulfide is encountered, provide measured values and formations to the BLM.

B. CASING

- 1. The 13-3/8 inch surface casing shall be set at approximately 1033 feet (a minimum of 70 feet (Eddy County) into the Rustler Anhydrite and above the salt) and cemented to the surface.
 - a. If cement does not circulate to the surface, the appropriate BLM office shall be notified and a temperature survey utilizing an electronic type temperature survey with surface log readout will be used or a cement bond log shall be run to verify the top of the cement. Temperature survey will be run a minimum of six hours after pumping cement and ideally between 8-10 hours after completing the cement job.

- b. Wait on cement (WOC) time for a primary cement job will be a minimum of **24 hours in the Potash Area** or 500 pounds compressive strength, whichever is greater. (This is to include the lead cement)
- c. Wait on cement (WOC) time for a remedial job will be a minimum of 4 hours after bringing cement to surface or 500 pounds compressive strength, whichever is greater.
- d. If cement falls back, remedial cementing will be done prior to drilling out that string.
- 2. The minimum required fill of cement behind the **9-5/8**Cement to surface. If cement does not circulate see B.1.a, c-d above.

Wait on cement (WOC) time for a primary cement job is to include the lead cement slurry due to cave/karst or potash.

- ❖ In <u>Secretary Potash Areas</u> if cement does not circulate to surface on the first two casing strings, the cement on the 3rd casing string must come to surface.
- 3. The minimum required fill of cement behind the 7 inch production casing is:
 - Cement should tie-back at least **500 feet** into previous casing string. Operator shall provide method of verification.
- 4. The minimum required fill of cement behind the $5 \times 4-1/2$ inch production liner is:
 - Cement should tie-back **100 feet** into the previous casing. Operator shall provide method of verification.

C. PRESSURE CONTROL

- 1. Variance approved to use flex line from BOP to choke manifold. Manufacturer's specification to be readily available. No external damage to flex line. Flex line to be installed as straight as possible (no hard bends).
- 2. Operator has proposed a multi-bowl wellhead assembly. This assembly will only be tested when installed on the surface casing. Minimum working pressure of the blowout preventer (BOP) and related equipment (BOPE) required for drilling below the surface casing shoe shall be **5000** (**5M**) psi.
 - a. Wellhead shall be installed by manufacturer's representatives, submit documentation with subsequent sundry.
 - b. If the welding is performed by a third party, the manufacturer's representative shall monitor the temperature to verify that it does not exceed the maximum temperature of the seal.
 - c. Manufacturer representative shall install the test plug for the initial BOP test.

- d. If the cement does not circulate and one inch operations would have been possible with a standard wellhead, the well head shall be cut off, cementing operations performed and another wellhead installed.
- e. Whenever any seal subject to test pressure is broken, all the tests in OOGO2.III.A.2.i must be followed.

D. SPECIAL REQUIREMENT (S)

Communitization Agreement

- The operator will submit a Communitization Agreement to the Santa Fe Office, 301 Dinosaur Trail Santa Fe, New Mexico 87508, at least 90 days before the anticipated date of first production from a well subject to a spacing order issued by the New Mexico Oil Conservation Division. The Communitization Agreement will include the signatures of all working interest owners in all Federal and Indian leases subject to the Communitization Agreement (i.e., operating rights owners and lessees of record), or certification that the operator has obtained the written signatures of all such owners and will make those signatures available to the BLM immediately upon request.
- If the operator does not comply with this condition of approval, the BLM may take enforcement actions that include, but are not limited to, those specified in 43 CFR 3163.1.
- In addition, the well sign shall include the surface and bottom hole lease numbers. When the Communitization Agreement number is known, it shall also be on the sign.

BOPE Break Testing Variance (Note: For 5M BOPE or less)

- BOPE Break Testing is ONLY permitted for 5M BOPE or less.
- BOPE Break Testing is NOT permitted to drilling the production hole section.
- While in transfer between wells, the BOPE shall be secured by the hydraulic carrier or cradle.
- Any well control event while drilling require notification to the BLM Petroleum Engineer prior to the commencement of any BOPE Break Testing operations.
- A full BOPE test is required prior to drilling the first deep intermediate hole section. If any subsequent hole interval is deeper than the first, a full BOPE test will be required.
- The BLM is to be contacted (575-361-2822 Eddy County) 4 hours prior to BOPE tests.
- As a minimum, a full BOPE test shall be performed at 21-day intervals.
- In the event any repairs or replacement of the BOPE is required, the BOPE shall test as per Onshore Oil and Gas Order No. 2.

GENERAL REQUIREMENTS

The BLM is to be notified in advance for a representative to witness:

- a. Spudding well (minimum of 24 hours)
- b. Setting and/or Cementing of all casing strings (minimum of 4 hours)
- c. BOPE tests (minimum of 4 hours)
 - Eddy County
 Call the Carlsbad Field Office, 620 East Greene St., Carlsbad, NM 88220, (575) 361-2822
- 1. Unless the production casing has been run and cemented or the well has been properly plugged, the drilling rig shall not be removed from over the hole without prior approval.
 - a. Operator has is approve to drill multiple wells utilizing a skid/walking rig. Operator shall secure the wellbore on the current well, after installing and testing the wellhead, by installing a blind flange of like pressure rating to the wellhead and a pressure gauge that can be monitored while drilling is performed on the other well(s).
 - b. Operator is approved to set surface casing with Spudder Rig
 - Notify the BLM when moving in and removing the Spudder Rig.
 - Notify the BLM when moving in the 2nd Rig. Rig to be moved in within 90 days of notification that Spudder Rig has left the location.
 - BOP/BOPE test to be conducted per Onshore Oil and Gas Order No. 2 as soon as 2nd Rig is rigged up on well.
- 2. Floor controls are required for 3M or Greater systems. These controls will be on the rig floor, unobstructed, readily accessible to the driller and will be operational at all times during drilling and/or completion activities. Rig floor is defined as the area immediately around the rotary table; the area immediately above the substructure on which the draw works are located, this does not include the dog house or stairway area.
- 3. The record of the drilling rate along with the GR/N well log run from TD to surface (horizontal well vertical portion of hole) shall be submitted to the BLM office as well as all other logs run on the borehole 30 days from completion. If available, a digital copy of the logs is to be submitted in addition to the paper copies. The Rustler top and top and bottom of Salt are to be recorded on the Completion Report.

A. CASING

- 1. Changes to the approved APD casing program need prior approval if the items substituted are of lesser grade or different casing size or are Non-API. The Operator can exchange the components of the proposal with that of superior strength (i.e. changing from J-55 to N-80, or from 36# to 40#). Changes to the approved cement program need prior approval if the altered cement plan has less volume or strength or if the changes are substantial (i.e. Multistage tool, ECP, etc.). The initial wellhead installed on the well will remain on the well with spools used as needed.
- 2. Wait on cement (WOC) for Potash Areas: After cementing but before commencing any tests, the casing string shall stand cemented under pressure until both of the following conditions have been met: 1) cement reaches a minimum compressive strength of 500 psi for all cement blends, 2) until cement has been in place at least 24 hours. WOC time will be recorded in the driller's log. The casing intergrity test can be done (prior to the cement setting up) immediately after bumping the plug.
- 3. Wait on cement (WOC) for Water Basin: After cementing but before commencing any tests, the casing string shall stand cemented under pressure until both of the following conditions have been met: 1) cement reaches a minimum compressive strength of 500 psi at the shoe, 2) until cement has been in place at least 8 hours. WOC time will be recorded in the driller's log. See individual casing strings for details regarding lead cement slurry requirements. The casing intergrity test can be done (prior to the cement setting up) immediately after bumping the plug.
- 4. Provide compressive strengths including hours to reach required 500 pounds compressive strength prior to cementing each casing string. Have well specific cement details onsite prior to pumping the cement for each casing string.
- 5. No pea gravel permitted for remedial or fall back remedial without prior authorization from the BLM engineer.
- 6. On that portion of any well approved for a 5M BOPE system or greater, a pressure integrity test of each casing shoe shall be performed. Formation at the shoe shall be tested to a minimum of the mud weight equivalent anticipated to control the formation pressure to the next casing depth or at total depth of the well. This test shall be performed before drilling more than 20 feet of new hole.
- 7. If hardband drill pipe is rotated inside casing, returns will be monitored for metal. If metal is found in samples, drill pipe will be pulled and rubber protectors which have a larger diameter than the tool joints of the drill pipe will be installed prior to continuing drilling operations.
- 8. Whenever a casing string is cemented in the R-111-P potash area, the NMOCD requirements shall be followed.

B. PRESSURE CONTROL

- 1. All blowout preventer (BOP) and related equipment (BOPE) shall comply with well control requirements as described in Onshore Oil and Gas Order No. 2 and API RP 53 Sec. 17.
- 2. If a variance is approved for a flexible hose to be installed from the BOP to the choke manifold, the following requirements apply: The flex line must meet the requirements of API 16C. Check condition of flexible line from BOP to choke manifold, replace if exterior is damaged or if line fails test. Line to be as straight as possible with no hard bends and is to be anchored according to Manufacturer's requirements. The flexible hose can be exchanged with a hose of equal size and equal or greater pressure rating. Anchor requirements, specification sheet and hydrostatic pressure test certification matching the hose in service, to be onsite for review. These documents shall be posted in the company man's trailer and on the rig floor.
- 3. 5M or higher system requires an HCR valve, remote kill line and annular to match. The remote kill line is to be installed prior to testing the system and tested to stack pressure.
- 4. If the operator has proposed a multi-bowl wellhead assembly in the APD. The following requirements must be met:
 - a. Wellhead shall be installed by manufacturer's representatives, submit documentation with subsequent sundry.
 - b. If the welding is performed by a third party, the manufacturer's representative shall monitor the temperature to verify that it does not exceed the maximum temperature of the seal.
 - c. Manufacturer representative shall install the test plug for the initial BOP
 - d. Whenever any seal subject to test pressure is broken, all the tests in OOGO2.III.A.2.i must be followed.
 - e. If the cement does not circulate and one inch operations would have been possible with a standard wellhead, the well head shall be cut off, cementing operations performed and another wellhead installed.
- 5. The appropriate BLM office shall be notified a minimum of 4 hours in advance for a representative to witness the tests.
 - a. In a water basin, for all casing strings utilizing slips, these are to be set as soon as the crew and rig are ready and any fallback cement remediation has been done. The casing cut-off and BOP installation can be initiated four hours after installing the slips, which will be approximately six hours after bumping the plug. For those casing strings not using slips, the minimum wait time before cut-off is eight hours after bumping the plug. BOP/BOPE testing can begin after cut-off or once cement reaches 500 psi compressive strength (including

- lead when specified), whichever is greater. However, if the float does not hold, cut-off cannot be initiated until cement reaches 500 psi compressive strength (including lead when specified).
- b. In potash areas, for all casing strings utilizing slips, these are to be set as soon as the crew and rig are ready and any fallback cement remediation has been done. For all casing strings, casing cut-off and BOP installation can be initiated at twelve hours after bumping the plug. However, **no tests** shall commence until the cement has had a minimum of 24 hours setup time, except the casing pressure test can be initiated immediately after bumping the plug (only applies to single stage cement jobs).
- c. The tests shall be done by an independent service company utilizing a test plug not a cup or J-packer. The operator also has the option of utilizing an independent tester to test without a plug (i.e. against the casing) pursuant to Onshore Order 2 with the pressure not to exceed 70% of the burst rating for the casing. Any test against the casing must meet the WOC time for water basin (8 hours) or potash (24 hours) or 500 pounds compressive strength, whichever is greater, prior to initiating the test (see casing segment as lead cement may be critical item).
- d. The test shall be run on a 5000 psi chart for a 2-3M BOP/BOP, on a 10000 psi chart for a 5M BOP/BOPE and on a 15000 psi chart for a 10M BOP/BOPE. If a linear chart is used, it shall be a one hour chart. A circular chart shall have a maximum 2 hour clock. If a twelve hour or twenty-four hour chart is used, tester shall make a notation that it is run with a two hour clock.
- e. The results of the test shall be reported to the appropriate BLM office.
- f. All tests are required to be recorded on a calibrated test chart. A copy of the BOP/BOPE test chart and a copy of independent service company test will be submitted to the appropriate BLM office.
- g. The BOP/BOPE test shall include a low pressure test from 250 to 300 psi. The test will be held for a minimum of 10 minutes if test is done with a test plug and 30 minutes without a test plug. This test shall be performed prior to the test at full stack pressure.
- h. BOP/BOPE must be tested by an independent service company within 500 feet of the top of the Wolfcamp formation if the time between the setting of the intermediate casing and reaching this depth exceeds 20 days. This test does not exclude the test prior to drilling out the casing shoe as per Onshore Order No. 2.

C. DRILLING MUD

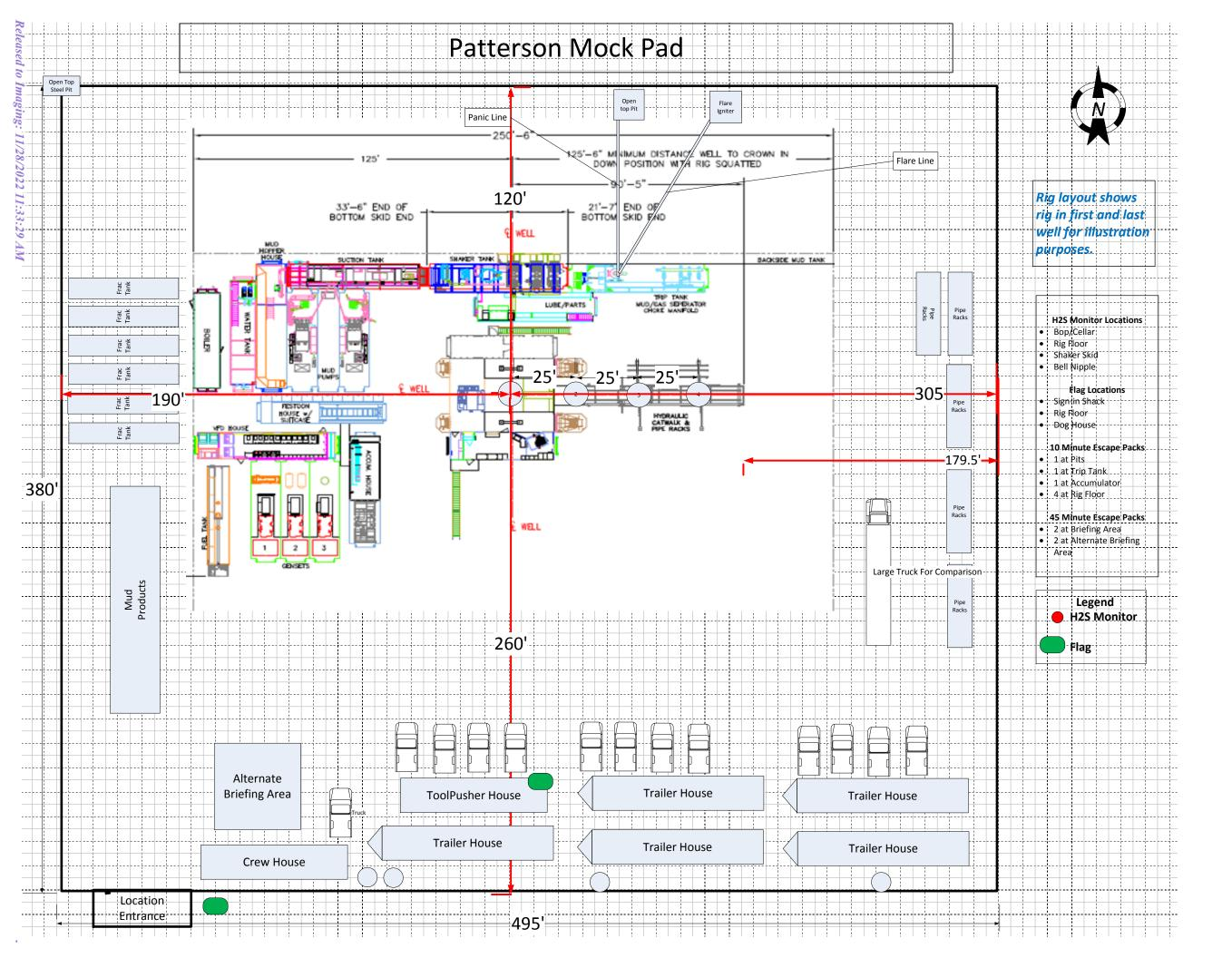
Mud system monitoring equipment, with derrick floor indicators and visual and audio alarms, shall be operating before drilling into the Wolfcamp formation, and shall be used until production casing is run and cemented.

D. WASTE MATERIAL AND FLUIDS

All waste (i.e. drilling fluids, trash, salts, chemicals, sewage, gray water, etc.) created as a result of drilling operations and completion operations shall be safely contained and disposed of properly at a waste disposal facility. No waste material or fluid shall be disposed of on the well location or surrounding area.

Porto-johns and trash containers will be on-location during fracturing operations or any other crew-intensive operations.

ZS 100322



Inten ⁻	t	As Dril	led									
API#												
Ope	rator Nai	me:				Property N	lame					Well Number
Kick C	Off Point	(KOP)										
UL	Section	Township	Range	Lot	Feet	From N	1/S	Feet	Fro	om E/W	County	
Latitu	ıde				Longitu	ıde					NAD	
UL	Section	t (FTP)	Range	Lot	Feet	From N	1/S	Feet	Fro	om E/W	County	
Latitu	ıde				Longitu	ıde					NAD	
Last T UL Latitu	Section	t (LTP) Township	Range	Lot	Feet	From N/S	Feet		From E/W	Coun	ty	
					Longico					, with		
s this	well the	defining w	vell for th	e Hori	zontal Տլ	pacing Unit?]			
s this	well an	infill well?										
	l is yes p ng Unit.	lease provi	de API if	availal	ole, Ope	rator Name	and v	vell nu	umber fo	r Defini	ng well fo	or Horizontal
API#												
Ope	rator Nai	me:	ı			Property N	lame					Well Number

KZ 06/29/2018



APD ID: 10400082329

U.S. Department of the Interior BUREAU OF LAND MANAGEMENT

Drilling Plan Data Report

Submission Date: 01/24/2022

Operator Name: CHEVRON USA INCORPORATED

Well Name: SND 14 23 FED COM P429 Well Number: 432H

Well Type: OIL WELL Well Work Type: Drill Show Final Text

Highlighted data reflects the most recent changes

Section 1 - Geologic Formations

Formation ID	Formation Name	Elevation	True Vertical	Measured Depth	Lithologies	Mineral Resources	Producing Formatio
7924553	RUSTLER	3538	794	794	DOLOMITE	NONE	N
7924570	CASTILE	444	3094	3099	ANHYDRITE	NONE	N
7924572	LAMAR	-1002	4540	4640	LIMESTONE	NONE	N
7924554	BELL CANYON	-1045	4583	4683	SANDSTONE	NONE	N
7924556	CHERRY CANYON	-1931	5469	5569	SANDSTONE	NONE	N
7924557	BRUSHY CANYON	-3140	6678	6778	SANDSTONE	NONE	N
7924558	BONE SPRING LIME	-4876	8414	8560	LIMESTONE	NONE	N
7924568	UPPER AVALON SHALE	-4935	8473	8619	LIMESTONE, SHALE	NATURAL GAS, OIL	N
8055670	BONE SPRING 1ST	-5927	9465	9611	SANDSTONE	NATURAL GAS, OIL	N
8055671	BONE SPRING 2ND	-6535	10073	20974	SANDSTONE	NATURAL GAS, OIL	Y

Section 2 - Blowout Prevention

Pressure Rating (PSI): 5M Rating Depth: 10551

Equipment: Chevron will have a minimum of a 5,000 psi rig stack (see proposed schematic) for drill out below surface casing. The stack will be tested as specified in the attached testing requirements. Batch drilling of the surface, production, and production liner will take place. A full BOP test will be performed per hole section, unless approval from BLM is received otherwise (see variance request below). Flex choke hose will be used for all wells on the pad. BOP test will be conducted by a third party.

Requesting Variance? YES

Variance request: Chevron requests the following variances: -A variance to use a FMC Technologies UH-S Multibowl wellhead, which will be run through the rig floor on surface casing. BOPE will be nippled up and tested after cementing surface casing. Subsequent tests will be performed as needed, not to exceed 30 days. The field report from FMC Technologies and BOP test information will be provided in a subsequent report at the end of the well. Please see the attached wellhead schematic. An installation manual has been placed on file with the BLM office and remains unchanged from previous submittal. All tests performed by third party. -A

13-5/8"

D

Ē

BLOWOUT PREVENTER SCHEMATIC

Operation: **Intermediate & Production Drilling Operations**

Pipe Ram

BOP Stack Pressure Part Size Description Rating 13-5/8" N/A Rotating Head/Bell nipple 13-5/8" 5,000 Annular В 13-5/8" C 10,000 Blind Ram

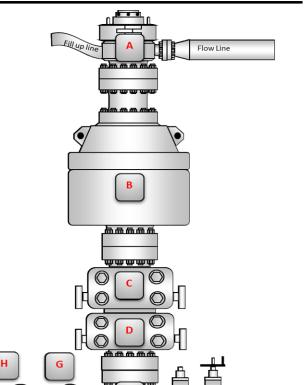
Minimum System operation pressure

13-5/8" 10,000 **Mud Cross** F 13-5/8" 10,000 Pipe Ram Kill Line

10,000

Part	Size	Pressure Rating	Description
G	2"	10,000	Inside Kill Line Valve (gate valve)
Н	2"	10,000	Outside Kill Line Valve (gate valve)
I	2"	10,000	Kill Line Check valve





<u>Choke line</u>						
Part	Size	Pressure	Description			
		Rating				
J	3"	10,000	HCR (gate valve)			
K	3"	10,000	Manual HCR (gate valve)			
<u>Wellhead</u>						
Part	Size	Pressure	Description			
		Rating				
L	13-5/8"	5,000	FMC Multibowl wellhead			



The installed BOP equipment meets at least the minimum requirements (rating, type, size, configuration) as shown on this schematic. Components may be substituted for equivalent equipment rated to higher pressures. Additional components may be put into place as long as they meet or exceed the minimum pressure rating of the system.

All valves on the kill line and choke line will be full opening and will allow straight flow through.

Manual (hand wheels) or automatic locking devices will be installed on all ram preventers. Hand wheels will also be install on all manual valves on the choke and

A valve will be installed in the closing line as close as possible to the annular preventer to act as a locking device. This valve will remain open unless accumulator is inoperative.

Upper kelly cock valve with handle will be available on rig floor along with saved valve and subs to fit all drill string connections in use.

District I
1625 N. French Dr., Hobbs, NM 88240
Phone: (575) 393-6161 Fax: (575) 393-0720

District II 811 S. First St., Artesia, NM 88210 Phone:(575) 748-1283 Fax:(575) 748-9720

District III 1000 Rio Brazos Rd., Aztec, NM 87410 Phone:(505) 334-6178 Fax:(505) 334-6170

1220 S. St Francis Dr., Santa Fe, NM 87505 Phone:(505) 476-3470 Fax:(505) 476-3462

State of New Mexico Energy, Minerals and Natural Resources Oil Conservation Division 1220 S. St Francis Dr. **Santa Fe, NM 87505**

CONDITIONS

Action 156242

CONDITIONS

Operator:	OGRID:
CHEVRON U S A INC	4323
6301 Deauville Blvd	Action Number:
Midland, TX 79706	156242
	Action Type:
	[C-101] BLM - Federal/Indian Land Lease (Form 3160-3)

CONDITIONS

Created By	Condition	Condition Date
kpickford	Will require administrative order for non-standard spacing unit	11/28/2022
kpickford	Must submit a name change sundry prior to put the well into production.	11/28/2022
kpickford	Notify OCD 24 hours prior to casing & cement	11/28/2022
kpickford	Will require a File As Drilled C-102 and a Directional Survey with the C-104	11/28/2022
kpickford	Once the well is spud, to prevent ground water contamination through whole or partial conduits from the surface, the operator shall drill without interruption through the fresh water zone or zones and shall immediately set in cement the water protection string	11/28/2022
kpickford	Cement is required to circulate on both surface and intermediate1 strings of casing	11/28/2022
kpickford	Oil base muds are not to be used until fresh water zones are cased and cemented providing isolation from the oil or diesel. This includes synthetic oils. Oil based mud, drilling fluids and solids must be contained in a steel closed loop system	11/28/2022