R	U.S. Department of the Interior BUREAU OF LAND MANAGEMENT		Sundry Print Report 01/23/2023
	Well Name: FLOOFY CAT 21-16 FED STATE COM	Well Location: T23S / R32E / SEC 21 / SESW / 32.284217 / -103.6806822	County or Parish/State: LEA / NM
	Well Number: 122H	Type of Well: OIL WELL	Allottee or Tribe Name:
	Lease Number: NMNM86153	Unit or CA Name:	Unit or CA Number:
	<b>US Well Number:</b> 3002550040	Well Status: Drilling Well	<b>Operator:</b> DEVON ENERGY PRODUCTION COMPANY LP

## **Notice of Intent**

Sundry ID: 2711797

Type of Submission: Notice of Intent

Date Sundry Submitted: 01/20/2023

Date proposed operation will begin: 01/20/2023

Type of Action: APD Change Time Sundry Submitted: 08:01

**Procedure Description:** SPACING CHANGE -Engineer Review only Devon Energy Production Co., L.P. (Devon) respectfully requests to change the spacing to reflect the communization agreement. Please see attached plat.

**NOI Attachments** 

**Procedure Description** 

WA018369370\_FLOOFY\_CAT\_21\_16\_FED\_STATE\_COM\_122H\_1\_20\_23\_20230120080045.pdf

Received by OCD: 1/23/2023 8:39:13 AM Well Name: FLOOFY CAT 21-16 FED STATE COM	Well Location: T23S / R32E / SEC 21 / SESW / 32.284217 / -103.6806822	County or Parish/State: LEA
Well Number: 122H	Type of Well: OIL WELL	Allottee or Tribe Name:
Lease Number: NMNM86153	Unit or CA Name:	Unit or CA Number:
<b>US Well Number:</b> 3002550040	Well Status: Drilling Well	<b>Operator:</b> DEVON ENERGY PRODUCTION COMPANY LP

## Operator

I certify that the foregoing is true and correct. Title 18 U.S.C. Section 1001 and Title 43 U.S.C. Section 1212, make it a crime for any person knowingly and willfully to make to any department or agency of the United States any false, fictitious or fraudulent statements or representations as to any matter within its jurisdiction. Electronic submission of Sundry Notices through this system satisfies regulations requiring a

Operator Electronic Signature: SHAYDA OMOUMIName: DEVON ENERGY PRODUCTION COMPANY LPTitle: Regulatory Compliance Associate 3Street Address: 333 W SHERIDAN AVECity: OKLAHOMA CITYState: OKPhone: (405) 235-3611

Email address: SHAYDA.OMOUMI@DVN.COM

# **Field**

Representative Name: Street Address: City: State: Phone: Email address:

## **BLM Point of Contact**

BLM POC Name: LONG VO BLM POC Phone: 5752345972 Disposition: Accepted Signature: Long Vo

BLM POC Title: Petroleum Engineer BLM POC Email Address: LVO@BLM.GOV Disposition Date: 01/23/2023

Zip:

Signed on: JAN 20, 2023 08:01 AM

District II         O           811 S. First St., Artesia, NM 88210         O           Phone: (575) 748-1283 Fax: (575) 748-9720         O           District III         1000 Rio Brazos Road, Aztec, NM 87410           Phone: (505) 334-6178 Fax: (505) 334-6170         O           District IV         1220 S. St. Francis Dr., Santa Fe, NM 87505           Phone: (505) 476-3460 Fax: (505) 476-3462         O				OIL (		al Resources D ION DIVISIO Francis Dr.	1	Sub	omit one	Form C-102 sed August 1, 2011 copy to appropriate District Office IENDED REPORT	
		I.	WELL LO	<b>DCATI</b>	ON AND ACR	REAGE DEDIC	CATION PLA	Т			
<sup>1</sup> A	PI Numbe	r	[979	<sup>2</sup> Pool Co 33]	Code <sup>3</sup> Pool Name WC-025 G-07 S233204D;BONE SPRINC						
<sup>4</sup> Property C	ode				<sup>5</sup> Property	Name		<sup>6</sup> Well Number			
				FLOO	FY CAT 21-16	FED STATE CO	Μ		122H		
<sup>7</sup> OGRID N	lo.				<sup>8</sup> Operator	Name				<sup>9</sup> Elevation	
6137			DEV	ON ENI	ERGY PRODUC	CTION COMPA	NY, L.P.			3682.0	
					<sup>™</sup> Surfac	e Location					
UL or lot no.	Section	Township	Range	Lot Idn	Feet from the	North/South line	Feet from the	East/W	est line	County	
Ν	21	23 S	32 E		500	SOUTH	2310	WE	ST	LEA	
· · · ·			пF	Bottom	Hole Location	If Different Fr	om Surface			•	
UL or lot no. Section Township Range Lot Idn Feet from the North/South line Feet from the							East/W	est line	County		
C 16 23 S 32 E						NORTH	1980	WE	ST	LEA	
<sup>12</sup> Dedicated Acres 160	<sup>13</sup> Joint	or Infill	<sup>14</sup> Consolidation	n Code	<sup>15</sup> Order No.						

No allowable will be assigned to this completion until all interests have been consolidated or a non-standard unit has been approved by the division.

	N89'25'27"E 2643.70 FTN89'25'35"E 2640.19 FT		17 OPERATOR CERTIFICATION
NW CORNER SEC. 16 LAT. = 32.3118416℃N		NE CORNER SEC. 16 LAT. = 32.3118987*N	I hereby certify that the information contained herein is true and complete
LONG. = 103.6881673W	DOTTOM // LONG 107 0700101	1010 107 071000710	to the best of my knowledge and belief, and that this organization either
NMSP EAST (FT) 😽 N = 477780.18 👯	OF HOLE LTP NMSP EAST (FT) N = 477806.75	.; NMSP EAST (FT) ★ N = 477833.18	owns a working interest or unleased mineral interest in the land including
E = 740653.25	$-\frac{E}{BOTTOM OF HOLE} - \frac{E}{LAST TAKE POINT} - \frac{E}{LAST TAKE POINT}$	∾ E = 745935.72	the proposed bottom hole location or has a right to drill this well at this
21"	LAT. = 32.3118084*N 100' FNL, 1980' FWL	00	location pursuant to a contract with an owner of such a mineral or working
W/4 CORNER SEC. 16	NMSP EAST (FT) LONG. = 103.6817597W	N B E/4 CORNER SEC. 16 2 LAT = 32 3046362°N	interest, or to a voluntary pooling agreement or a compulsory pooling order
LAT. = 32.3045785'N 2 LONG. = 103.6881632'W	N = 477780.08 E = 742632.86 SEC 16	LAT. = 32.3046362*N LONG. = 103.6710674'W	heretofore entered by the division.
NMSP EAST (FT) N = 475137.91		NMSP EAST (FT) N = 475191.11	Jenny Hanno 1/20/23
E = 740670.42		E = 745952.33	Signature Date
2640.5		- L 6 4 1 .	JENNY HARMS
×.		لب م	Printed Name
20,59		212	JENNY.HARMS@DVN.COM
SECTION CORNER O LAT. = 32.2973218'N 2	QUARTER CORNER LAT. = 3212973519'N	B SECTION CORNER	E-mail Address
LONG. = 103.6881624'W	N89'24'55"E LONG. = 103.6796130'W N89'27'25"E 2642.35 FT NMSP FAST (FT) 2641.47 FT	LONG. = 103.6710664'W	
NMSP EAST (FT) N = 472497.97 문	2642.35 FT NMSP EAST (FT) 2641.47 FT N = 47/2524.93 E = 743328.17	NMSP EAST (FT) N = 472549.96 E = 745968.95	<sup>18</sup> SURVEYOR CERTIFICATION
E = 740686.53			I hereby certify that the well location shown on this plat
26t ×		2 Q	was plotted from field notes of actual surveys made by
5,21*		5.13	me or under my supervision, and that the same is true
W/4 CORNER SEC. 21		∾ 8 E/4 CORNER SEC. 21 ∽ LAT. = 32.2901167*N	and correct to the best of my belief.
LAT. = 32.2900582*N ≥ LONG. = 103.6881558'W	FLOOFY         CAT         21-16         FED         FIRST         TAKE         POINT           STATE_COM         122H        100'         FSL,         1980'         FWL	LONG. = 103.6710640'W	JULY 29, 2021
NMSP EAST (FT) N = 469855.52	ELEV. = 3682.0'   LAT. = 32.2831126'N LAT. = 32.2842170'N (NAD83) LONG. = 103.6817498'W	NMSP EAST (FT)	Date of Survey
E = 740704.48	LONG. = 103.6806822'W NMSP EAST (FT)	E = 745986.01	MERIN
2638.	N = 467744.49	2641	
SW CORNER SEC. 21 ≥	SURFACE S   S/4 CORNER SEC. 21	SE CORNER SEC. 21	
LAT. = 32.2828069*N [s] LONG. = 103.6881552*W [o]		to LAT. = 32.2828569°N ℃ LONG. = 103.6710470°W	Signature and Seal of Projectional Surveyor:
LUNG. = 103.6881552 W NMSP EAST (FT) N = 467217.53	N = 467249.45	NMSP EAST (FT) N = 467267.93	Certificate Number: DETAINS LARAMULO, LS 12797
E = 740720.53	E = 743359.23	E = 746007.58	PROF5558 VE NO. 8972
	S89'19'43"W 2639.45 F		

District I 1625 N. French Dr., Hol Phone: (575) 393-6161 <u>District II</u> 811 S. First St., Artesia, Phone: (575) 748-1283 I <u>District III</u> 1000 Rio Brazos Road, Phone: (505) 334-6178 I <u>District IV</u> 1220 S. St. Francis Dr., Phone: (505) 476-3460 I	Fax: (575) 39 NM 88210 Fax: (575) 748 Aztec, NM 87 Fax: (505) 334 Santa Fe, NM	3-0720 3-9720 410 4-6170 87505	Ener	OIL C		al Resources D ION DIVISIO Francis Dr.		Sub	omit one o	Form C-102 sed August 1, 2011 copy to appropriate District Office ENDED REPORT
		V	VELL LO	DCATIC	ON AND ACR	EAGE DEDIC	CATION PLA	ΔT		
<sup>1</sup> A	PI Numbe	r	[53	<sup>2</sup> Pool Cod 805]		UNES;BONE S	<sup>3</sup> Pool Na SPRING, SO			
<sup>4</sup> Property C	ode				<sup>5</sup> Property	Name		<sup>6</sup> Well Number		
				FLOOF	FY CAT 21-16 I		122H			
<sup>7</sup> OGRID N	lo.				<sup>8</sup> Operator	Name				<sup>9</sup> Elevation
6137			DEV	ON ENE	RGY PRODUC	CTION COMPA	NY, L.P.			3682.0
					<sup>™</sup> Surfac	e Location				
UL or lot no.	Section	Township	Range	Lot Idn	Feet from the	North/South line	Feet from the	East/W	est line	County
Ν	21	23 S	32 E		500	SOUTH	2310	WE	ST	LEA
		•	n ]	Bottom H	Hole Location	If Different Fr	om Surface	•		
UL or lot no.	Section	Township	Range	Lot Idn	Feet from the	North/South line	Feet from the	East/W	est line	County
С	C 16 23 S 32 E 20 NORTH 1980							WE	ST	LEA
<sup>12</sup> Dedicated Acres	<sup>13</sup> Joint	or Infill	<sup>4</sup> Consolidatio	n Code	•		<sup>15</sup> Order No.			
480										

No allowable will be assigned to this completion until all interests have been consolidated or a non-standard unit has been approved by the division.

	N89'25'27"E_2643.70 FTN89'25'35"E_2640.19 FT		17 OPERATOR CERTIFICATION
NW CORNER SEC. 16 LAT. = 32.3118416 N に		NE CORNER SEC. 16 LAT. = 32.3118987*N	I hereby certify that the information contained herein is true and complete
LONG. = 103.6881673W	BOTTOM _/ No   LONG. = 103.6796121'W	LONG. = 103.6710683'W	to the best of my knowledge and belief, and that this organization either
NMSP EAST (FT) 🖓 N = 477780.18 🔥	ITP - N = 477806.75	NMSP LASI (FI) N = 477833.18	owns a working interest or unleased mineral interest in the land including
E = 740653.25		∾ E = 745935.72	the proposed bottom hole location or has a right to drill this well at this
21"12	LAT. = 32.3118084'N   100' FNL, 1980' FWL	о. С	location pursuant to a contract with an owner of such a mineral or working
W/4 CORNER SEC. 16	LONG. = 103.6817598'W LAT. = 32.3115885'N NMSP EAST (FT) LONG. = 103.6817597'W	N B E/4 CORNER SEC. 16	interest, or to a voluntary pooling agreement or a compulsory pooling order
LAT. = 32.3045785'N 2 LONG. = 103.6881632'W	N = 477780.08 E = 742632.86 SEC6	LAT. = 32.3046362*N LONG. = 103.6710674'W	heretofore entered by the division.
NMSP EAST (FT) N = 475137.91		NMSP EAST (FT)	Jenny Hanno 1/20/23
E = 740670.42		E = 745952.33	Signature Date
2640.5		2641.	JENNY HARMS
2		ш м	Printed Name
20,20 50	QUARTER	R S SECTION CORNER	JENNY.HARMS@DVN.COM
SECTION CORNER O LAT. = 32.2973218 N Z LONG. = 103.6881624 W	LAT. = 32(2973519'N   N89'24'55"E LONG. = 103.6796130'W N89'27'25"E	SECTION CORNER LAT. = 32.2973762*N LONG. = 103.6710664'W	E-mail Address
NMSP EAST (FT)	2642.35 FT NMSP EAST (FT) 2641.47 FT	NMSP EAST (FT) ⊢ N = 472549.96	
N = 472497.97 E E = 740686.53	N = 472524.93 E = 743328.17	E = 745968.95	<b><sup>18</sup>SURVEYOR CERTIFICATION</b>
0.0	i i	41.6	I hereby certify that the well location shown on this plat
0 7 ≮		ت 20	was plotted from field notes of actual surveys made by
,21,		2,13	me or under my supervision, and that the same is true
W/4 CORNER SEC. 21 0 LAT. = 32.2900582*N 2	FLOOFY CAT 21-16 FED FIRST TAKE POINT	S 8 E/4 CORNER SEC. 21 9 LAT. = 32.2901167℃N	and correct to the best of my belief.
LONG. = 103.6881558'W	STATE COM 122H 100' FSL. 1980' FWL	LONG. = 103.6710640'W	JULY 29, 2021
NMSP EAST (FT) N = 469855.52	ELEV. = 3682.0'LAT. = 32.2831126'N LAT. = 32.2842170'N (NAD83) LONG. = 103.6817498'W	NMSP EAST (FT) □ N = 469908.98	Date of Survey
E = 740704.48	LONG. = 103.6806822'W NMSP EAST (FT)	E = 745986.01	ME A
0638 2638	N = 467744.49 E = 743026.88	2641	ANNO AND AN A
SW CORNER SEC. 21 ≥ LAT. = 32.2828069*N ♀		ビ SE CORNER SEC. 21	
LAT. = 52.2828069  N LONG. = 103.6881552 W	LOCATION LAT. = 32.2828480'N LONG. = 103.6796166'W	C LAT. = $52.2828569$ N C LONG. = $103.6710470$ W	Signature and Seal of Professional Surveyor:
NMSP EAST (FT) 0 N = 467217.53 2		NMSP EAST (FT) N = 467267.93	Certificate Number: (D. 149) NE LARAMULLO, LS 12797
E = 740720.53	E = 743359.23	E = 746007.58	PROFSESSIVE KO. 8972
	S89°19'43"W 2639.45 F		

Ir	J	t	e	r	J.	t

X As Drille
-------------

API	#		

Operator Name:	Property Name:	Well Number
DEVON ENERGY PRODUCTION COMPANY, L.P.	FLOOFY CAT 21-16 FED STATE COM	122H

### Kick Off Point (KOP)

UL	Section	Township	Range	Lot	Feet	From N/S	Feet	From E/W	County
	21	235	32E		51 FSL		1913 FWL		LEA
Latitu	Latitude					Longitude			NAD
32.282	32.28288406					57			83

## First Take Point (FTP)

UL N	Section 21	Township 23S	Range 32E	Lot	Feet 100	From N/S SOUTH	Feet 1980	From E/W WEST	County LEA
Latitu 32.2	<sup>de</sup> 83112	6			Longitude 103.6817	7498			NAD 83

# Last Take Point (LTP)

	Township 23S	Range 32E	Lot	Feet 100	From N/S	Feet 1980	From E/W WEST	County LEA
Latitude				Longitude			NAD	
32.3115885				103.6817597			83	

Is this well the defining well for the Horizontal Spacing Unit? NO

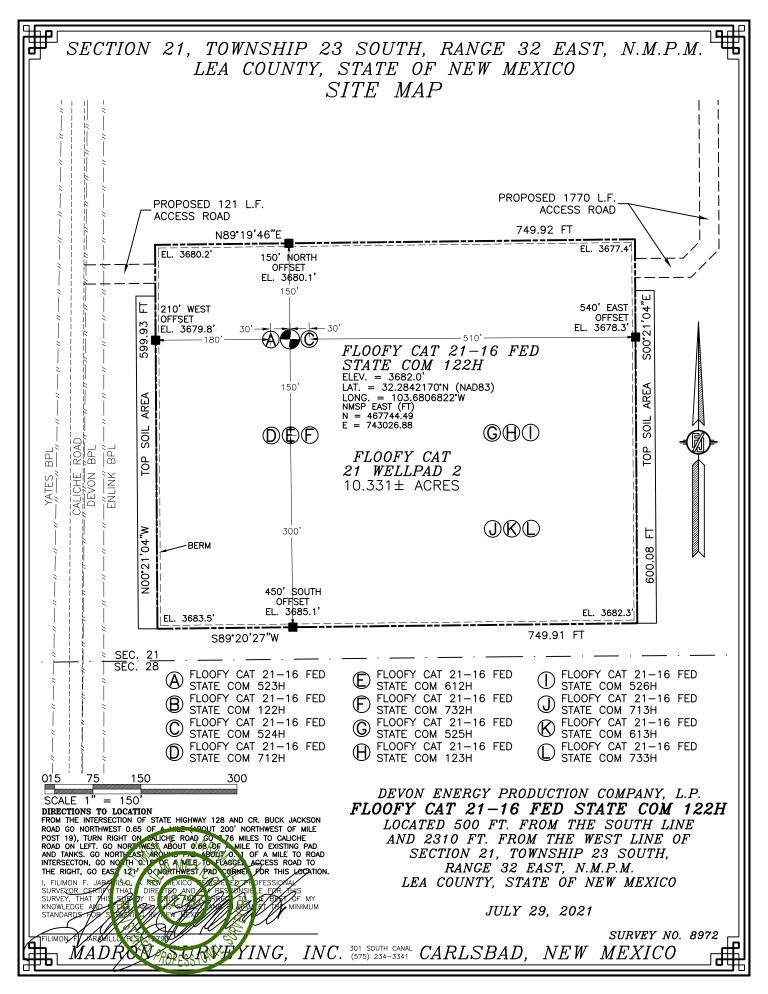
Is this well an infill well?

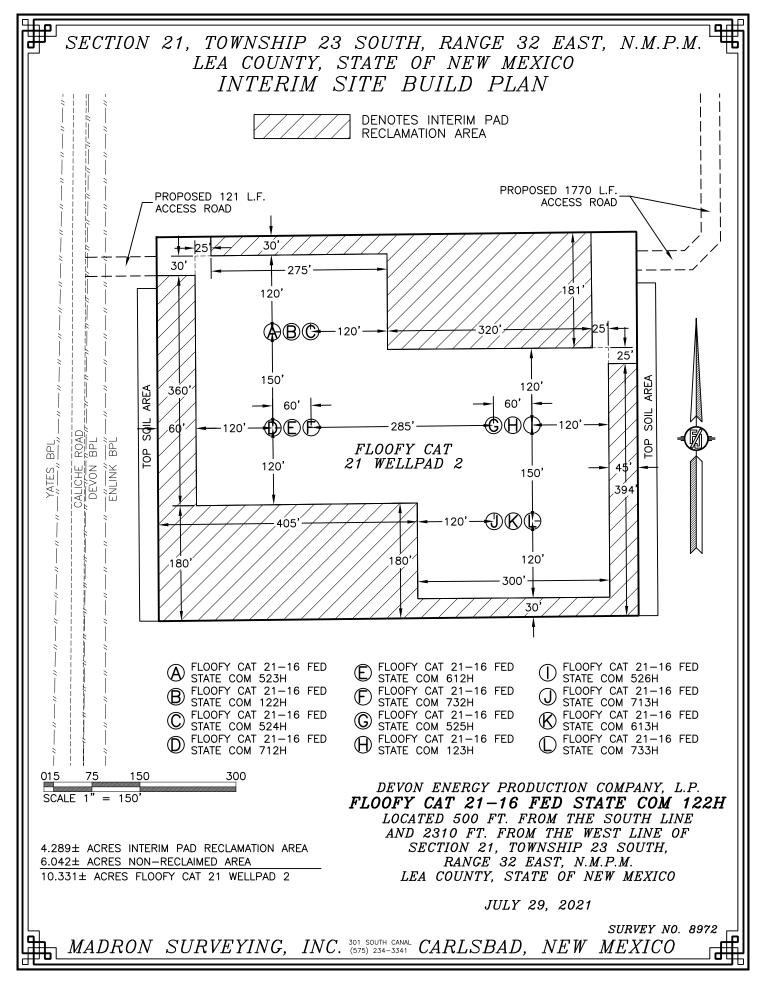
YES

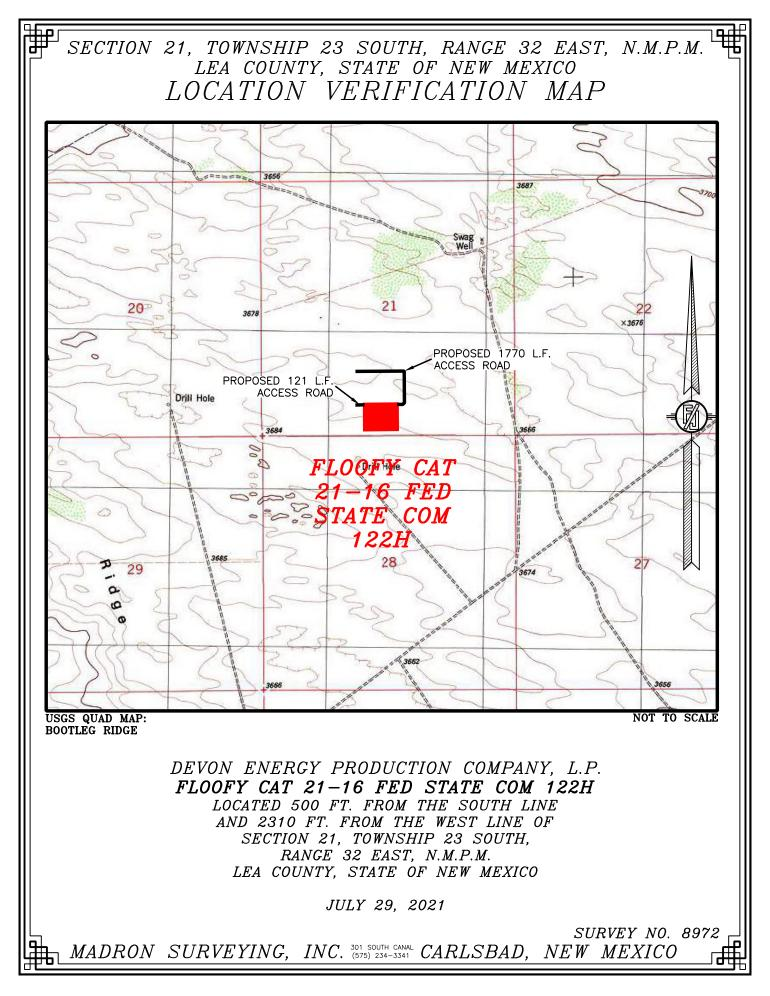
If infill is yes please provide API if available, Operator Name and well number for Defining well for Horizontal Spacing Unit.

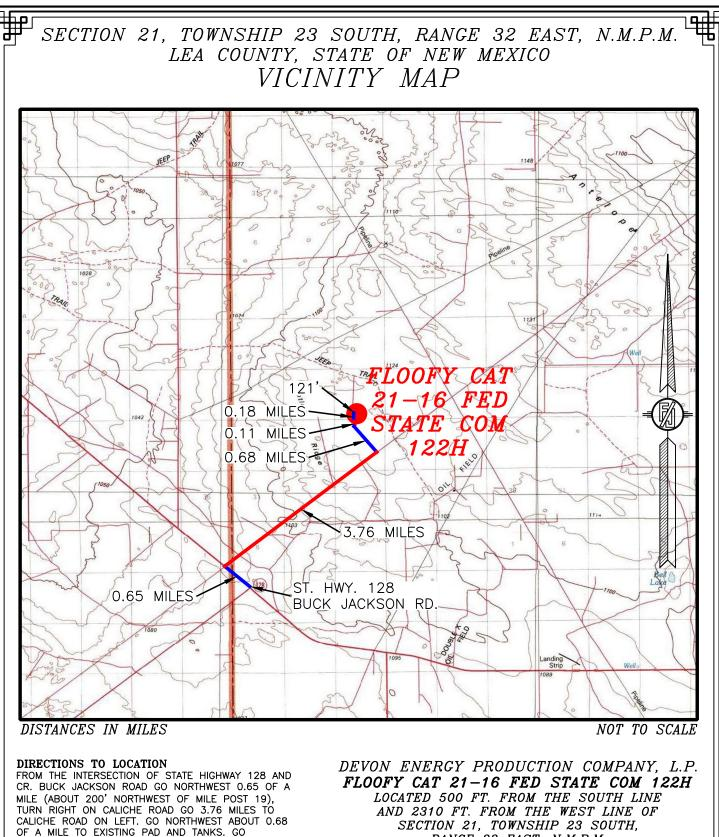
API #		
Operator Name:	Property Name:	Well Number
	•	

KZ 06/29/2018









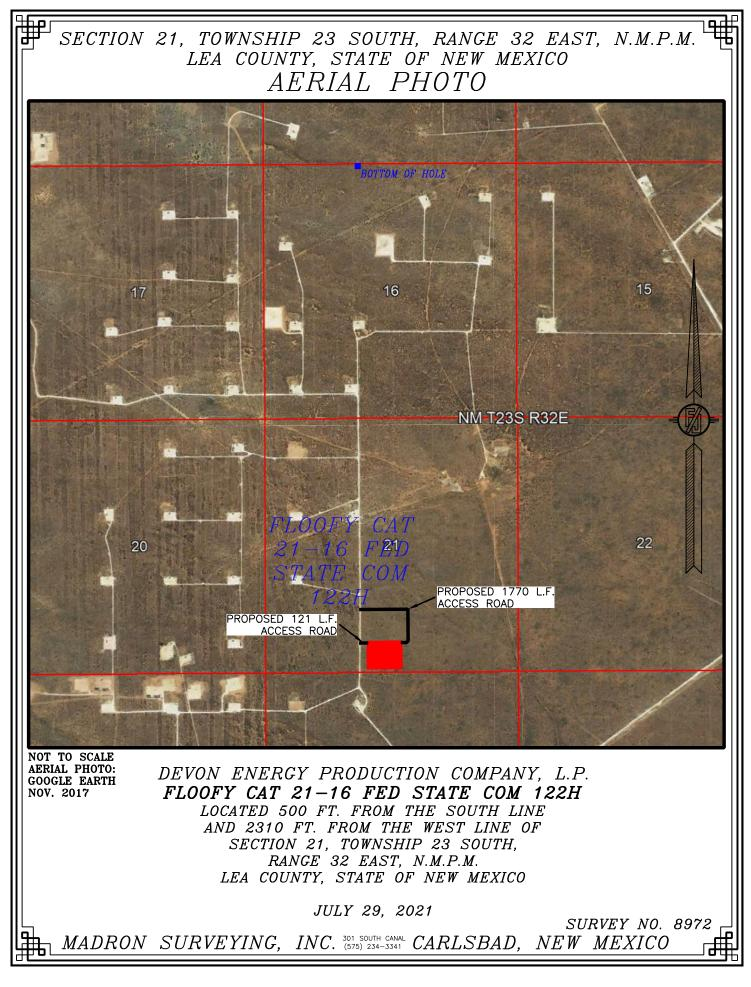
RANGE 32 EAST, N.M.P.M. LEA COUNTY, STATE OF NEW MEXICO

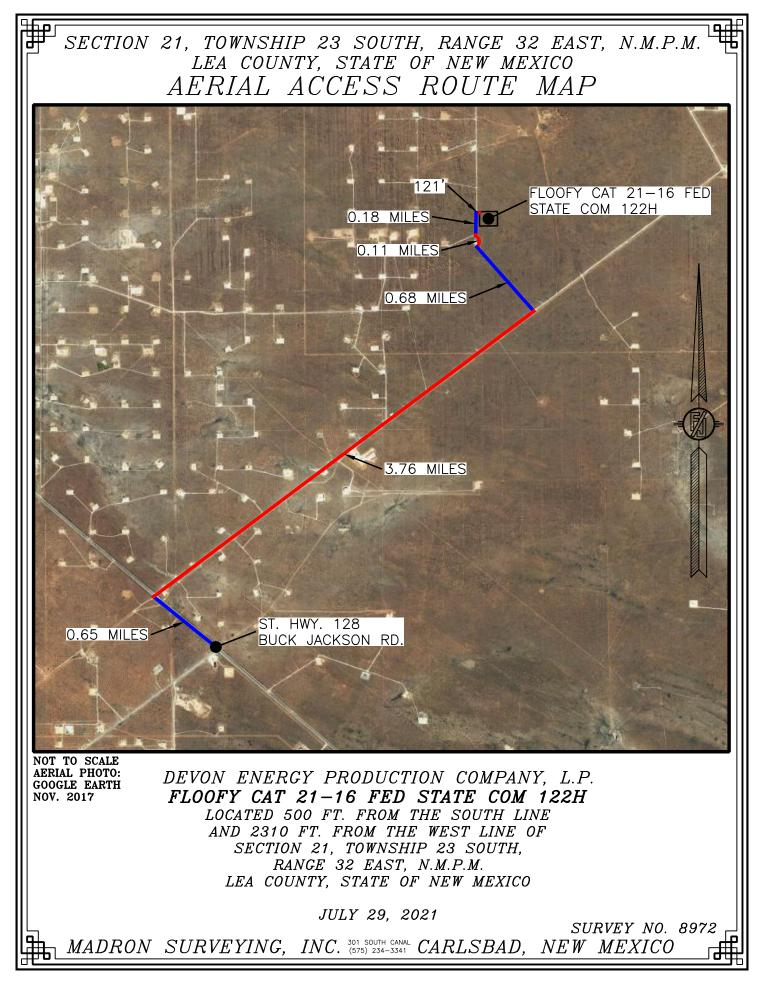
JULY 29, 2021

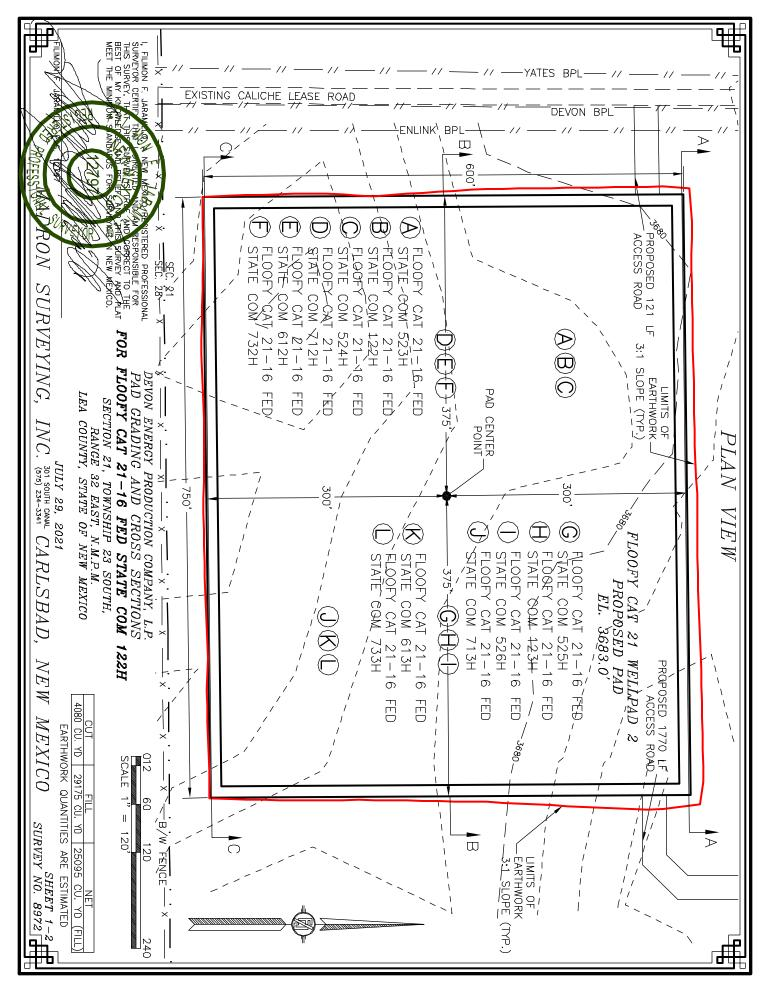
SURVEY NO. 8972 MADRON SURVEYING, INC. 301 SOUTH CANAL CARLSBAD, NEW MEXICO

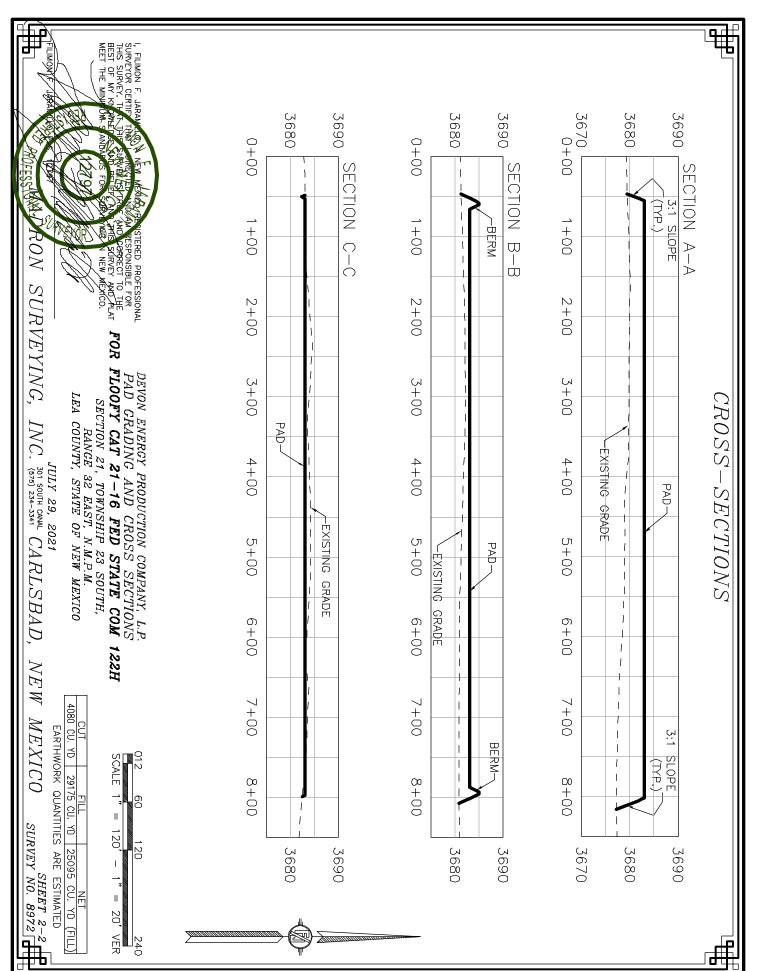
NORTHEAST AROUND PAD ABOUT 0.11 OF A MILE TO

ROAD INTERSECTON, GO NORTH 0.18 OF A MILE TO FLAGGED ACCESS ROAD TO THE RIGHT, GO EAST 121' TO NORTHWEST PAD CORNER FOR THIS LOCATION.

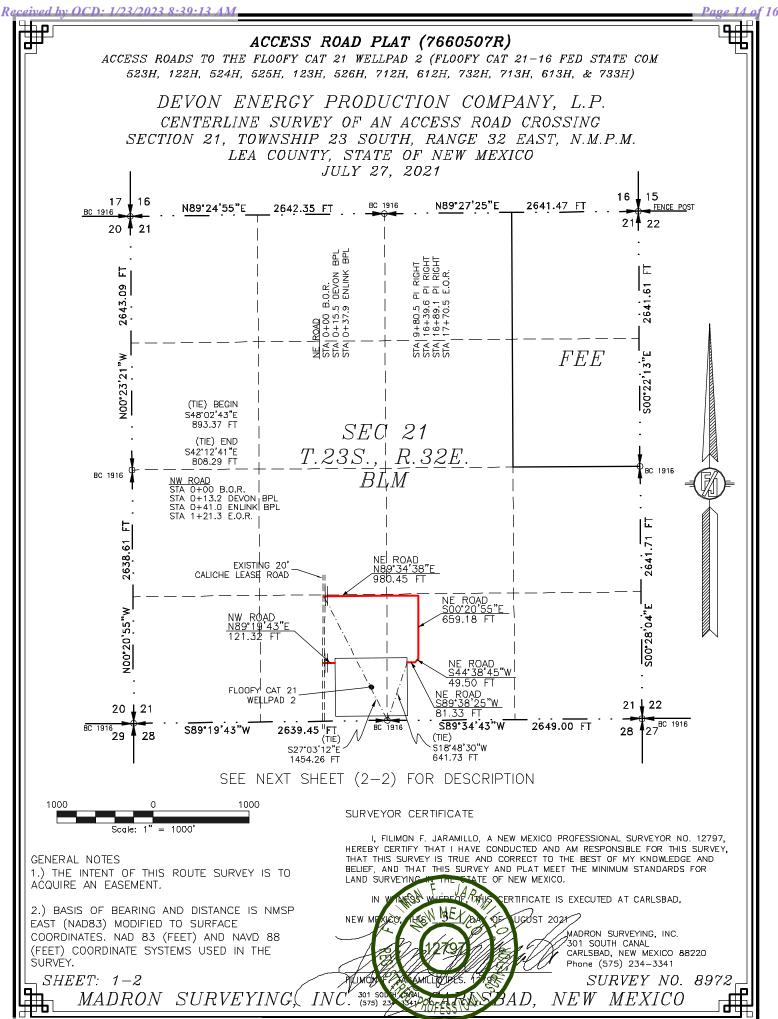












Released to Imaging: 1/24/2023 10:29:32 AM

ACCESS ROAD PLAT (7660507R)

ACCESS ROADS TO THE FLOOFY CAT 21 WELLPAD 2 (FLOOFY CAT 21-16 FED STATE COM 523H, 122H, 524H, 525H, 123H, 526H, 712H, 612H, 732H, 713H, 613H, & 733H)

DEVON ENERGY PRODUCTION COMPANY, L.P. CENTERLINE SURVEY OF AN ACCESS ROAD CROSSING SECTION 21, TOWNSHIP 23 SOUTH, RANGE 32 EAST, N.M.P.M. LEA COUNTY, STATE OF NEW MEXICO

. JULY 27, 2021

#### DESCRIPTION

A STRIP OF LAND 30 FEET WIDE CROSSING BUREAU OF LAND MANAGEMENT LAND IN SECTION 21, TOWNSHIP 23 SOUTH, RANGE 32 EAST, N.M.P.M., LEA COUNTY, STATE OF NEW MEXICO AND BEING 15 FEET EACH SIDE OF THE FOLLOWING DESCRIBED CENTERLINE SURVEY:

#### NORTHEAST ACCESS ROAD

BEGINNING AT A POINT WITHIN THE SE/4 SW/4 OF SAID SECTION 21. TOWNSHIP 23 SOUTH, RANGE 32 EAST, N.M.P.M., WHENCE THE SOUTH QUARTER CORNER OF SAID SECTION 21, TOWNSHIP 23 SDUTH, RANGE 32 EAST, N.M.P.M. BEARS S27'03'12"E, A DISTANCE OF 1454.26 FEET: THENCE N89'34'38"E A DISTANCE OF 980.45 FEET TO AN ANGLE POINT OF THE LINE HEREIN DESCRIBED; THENCE SOO"20'55"E A DISTANCE OF 659.18 FEET TO AN ANGLE POINT OF THE LINE HEREIN DESCRIBED; THENCE S44'38'45"W A DISTANCE OF 49.50 FEET TO AN ANGLE POINT OF THE LINE HEREIN DESCRIBED; THENCE S89'38'25"W A DISTANCE OF 81.33 FEET THE TERMINUS OF THIS CENTERLINE SURVEY, WHENCE THE SOUTH QUARTER CORNER OF SAID SECTION 21, TOWNSHIP 23 SOUTH, RANGE 32 EAST, N.M.P.M. BEARS S18"48'30"W, A DISTANCE OF 641.73 FEET; SAID STRIP OF LAND BEING 1770.46 FEET OR 107.30 RODS IN LENGTH, CONTAINING 1.219 ACRES MORE OR LESS AND BEING ALLOCATED BY FORTIES AS FOLLOWS: SE/4 SW/4 653.79 L.F. 39.62 RODS 0.450 ACRES SW/4 SE/4 1116.67 L.F. 67.68 RODS 0.769 ACRES NORTHWEST ACCESS ROAD BEGINNING AT A POINT WITHIN THE SE/4 SW/4 OF SAID SECTION 21, TOWNSHIP 23 SOUTH, RANGE 32 EAST, N.M.P.M., WHENCE THE SOUTH QUARTER CORNER OF SAID SECTION 21, TOWNSHIP 23 SOUTH, RANGE 32 EAST, N.M.P.M. BEARS S48'02'43"E, A DISTANCE OF 893.37 FEET; THENCE N89'19'43"E A DISTANCE OF 121.32 FEET THE TERMINUS OF THIS CENTERLINE SURVEY, WHENCE THE SOUTH QUARTER CORNER OF SAID SECTION 21, TOWNSHIP 23 SOUTH, RANGE 32 EAST, N.M.P.M. BEARS S42'12'41"E. A DISTANCE OF 808.29 FEET;

SAID STRIP OF LAND BEING 121.32 FEET OR 7.35 RODS IN LENGTH, CONTAINING 0.084 ACRES MORE OR LESS AND BEING ALLOCATED BY FORTIES AS FOLLOWS:

SE/4 SW/4 121.32 L.F. 7.35 RODS 0.084 ACRES

#### SURVEYOR CERTIFICATE

I, FILIMON F. JARAMILLO, A NEW MEXICO PROFESSIONAL SURVEYOR NO. 12797, HEREBY CERTIFY THAT I HAVE CONDUCTED AND AM RESPONSIBLE FOR THIS SURVEY, GENERAL NOTES THAT THIS SURVEY IS TRUE AND CORRECT TO THE BEST OF MY KNOWLEDGE AND BELIEF, AND THAT THIS SURVEY AND PLAT MEET THE MINIMUM STANDARDS FOR 1.) THE INTENT OF THIS ROUTE SURVEY IS TO LAND SURVEYIN TATE OF NEW MEXICO. ACQUIRE AN EASEMENT. ERTIFICATE IS EXECUTED AT CARLSBAD, 2.) BASIS OF BEARING AND DISTANCE IS NMSP NEW M IGUST 2021/ EAST (NAD83) MODIFIED TO SURFACE MADRON SURVEYING, INC. 301 SOUTH CANAL CARLSBAD, NEW MEXICO 88220 COORDINATES. NAD 83 (FEET) AND NAVD 88 (FEET) COORDINATE SYSTEMS USED IN THE SURVEY. Phone (575) 234-3341 SHEET: 2-2 SURVEY NO. 8972 MADRON SURVEYING, INC. (575) NEW MEXICO D

Page 15 of 16

District I 1625 N. French Dr., Hobbs, NM 88240 Phone:(575) 393-6161 Fax:(575) 393-0720 District II

811 S. First St., Artesia, NM 88210 Phone:(575) 748-1283 Fax:(575) 748-9720

District III

1000 Rio Brazos Rd., Aztec, NM 87410 Phone:(505) 334-6178 Fax:(505) 334-6170 District IV

1220 S. St Francis Dr., Santa Fe, NM 87505 Phone: (505) 476-3470 Fax: (505) 476-3462

**State of New Mexico Energy, Minerals and Natural Resources Oil Conservation Division** 1220 S. St Francis Dr. Santa Fe, NM 87505

CONDITIONS

Operator:	OGRID:	
DEVON ENERGY PRODUCTION COMPANY, LP	6137	
333 West Sheridan Ave.	Action Number:	
Oklahoma City, OK 73102	178363	
	Action Type:	
	[C-103] NOI Change of Plans (C-103A)	

#### CONDITIONS

Created Condition Condition By Date 1/24/2023 pkautz None

Page 16 of 16

.

Action 178363