Form 3160-3 (June 2015) UNITED STATES DEPARTMENT OF THE INTERIOR	FORM APPROVED OMB No. 1004-0137 Expires: January 31, 2018 5. Lease Serial No.
BUREAU OF LAND MANAGEMENT APPLICATION FOR PERMIT TO DRILL OR REENTER	6. If Indian, Allotee or Tribe Name
1a. Type of work: DRILL REENTER 1b. Type of Well: Oil Well Gas Well Other 1c. Type of Completion: Hydraulic Fracturing Single Zone Multiple Zone	7. If Unit or CA Agreement, Name and No. 8. Lease Name and Well No. [332895]
2. Name of Operator [260297]	9. API Well No. 30-025-51031
3a. Address 3b. Phone No. (include area code)	10, Field and Pool, or Exploratory [97903]
 4. Location of Well (<i>Report location clearly and in accordance with any State requirements.</i>*) At surface At proposed prod. zone 	11. Sec., T. R. M. or Blk. and Survey or Area
14. Distance in miles and direction from nearest town or post office*	12. County or Parish 13. State
location to nearest property or lease line, ft. (Also to nearest drig. unit line, if any) 18. Distance from proposed location* 18. Distance from proposed location* 19. Proposed Depth 20. B applied for, on this lease, ft.	LM/BIA Bond No. in file
21. Elevations (Show whether DF, KDB, RT, GL, etc.) 22. Approximate date work will start* 24. Attachments	23. Estimated duration
The following, completed in accordance with the requirements of Onshore Oil and Gas Order No. 1, and t (as applicable)	he Hydraulic Fracturing rule per 43 CFR 3162.3-3
2. A Drilling Plan.Item 20 above).3. A Surface Use Plan (if the location is on National Forest System Lands, the5. Operator certification.	tions unless covered by an existing bond on file (see nformation and/or plans as may be requested by the
25. Signature Name (Printed/Typed)	Date
Title	
Approved by (Signature) Name (Printed/Typed)	Date
Title Office Application approval does not warrant or certify that the applicant holds legal or equitable title to those rig applicant to conduct operations thereon. Conditions of approval, if any, are attached.	ghts in the subject lease which would entitle the
Title 18 U.S.C. Section 1001 and Title 43 U.S.C. Section 1212, make it a crime for any person knowingly of the United States any false, fictitious or fraudulent statements or representations as to any matter within	
NGMP Rec 01/26/2023	1
TONDITION	s KZ
SL (Continued on page 2)	02/02/2023 *(Instructions on page 2)



State of New Mexico Energy, Minerals & Natural Resources Department OIL CONSERVATION DIVISION 1220 South St. Francis Dr. Santa Fe, New Mexico 87505

Form C-102 Revised August 1, 2011 Submit one copy to appropriate District Office

□AMENDED REPORT

WELL LOCATION AND ACREAGE DEDICATION PLAT

AI 30-025	PI Number -51031		9790	Pool Code	W	C-025 G-08 S	Pool Name 253235G;L		SPRING
Property C 332895	ode		Ν	MESA B		DERAL COM			ll Number 36H
OGRID N 260297				BTA C	Operator Na		levation 3230'		
					Surface Loca	ation			
UL or lot No N	Section 7	Township 26-S	Range 33-E	Lot Idn	Feet from the 240	North/South line SOUTH	Feet from the 2380	East/West line WEST	County LEA
				Bottom Hol	le Location If Dif	ferent From Surface			
UL or lot No	Section	Towπship	Range	Lot Idn	Feet from the	North/South line	Feet from the	East/West line	County
С	7	26-S	33-E		50	NORTH	1650	WEST	LEA
Dedicated Acres 317			Consolidation Co		PESTS HAVE DEEN	CONSOLIDATED OR A N			
1.	с В.	0		TIL ALL INTE	KESIS NAVE DEEN	CONSOLIDATED OK A N		TAS DEEN AFFROVE	D D1 THE D1 VISIC
	50" 50" L.T.I			NAD Y=388 X=722 LAT.=32 LONG.=10 LAST TA NAD Y=388 X=722 LAT.=32	DLE LOCATION 27 NME 125.4 N 2829.6 E 065031" N 3.614016" W AKE POINT 27 NME 3075.5 N 830.0 E 064893" N 3.614016" W	BOTTOM HOLE LOCATIC NAD 83 NME Y=388182.8 N X=764016.5 E LAT.=32.065156* N LONG.=103.614486* LAST TAKE POINT NAD 83 NME Y=388132.8 N X=764016.8 E LAT.=32.065018* N LONG.=103.614486*	I hereby co complete t that this or unleased n proposed well at thus of such mi pooling au heretofore	ATOR CERTIFIC entry that the information is on the best of my knowledg ganzation either owns a v inneral interest in the land youtom hole location or has location pursuant to a cor- neral or working interest, i reenient or a compulsory j entered by the division	herein is true and te and belief, and working interest or including the s a right to drill this htract with an owner or to a voluntary
<u>GRID AZ =355</u> HORIZ. DIST.= LOT 2			ł	В	CORNER COORD NAD 27 - Y=382894.4 M - Y=382904.7 M - Y=388173.2 M - Y=388181.8 M	NME N, X=722524.0 E N, X=723833.8 E N, X=722487.8 E	Printed N	amy Hajar ^{Jame} AJAR@BTAC	Date
/				B C	CORNER COORD NAD 83 - Y=382951.7 M - Y=382961.9 M - Y=388230.6 M - Y=388239.2 M	NME N, X=763711.1 E N, X=765021.0 E N, X=763674.7 E	l hereby ce was plotted	VEYOR CERTIF rtify that the well location I from tight hold of a full rt my supervision, and thus to be used of the first IADECRY 2	shown on this plat surveys made by
LOT 3 LOT 4	-	 		NAD Y=382 X=722 LAT.=32.	AKE POINT 27 NME 2997.0 N 2863.3 E 050933* N 3.614018* W	FIRST TAKE POINT NAD 83 NME - Y=383054 3 N X=764050.4 E LAT.=32.051058' N LONG.=103.614487'		Professiona Professiona	I Sun All
	—-2380'- — 1659' _А	F <u>TP</u>	540.02	NAD SURFACE Y=383 L. X=723 LAT.=32 LONG.=10	COORDINATES 27 NME 1 LOCATION 3142.6 N 3592.1 E 051320° N 3.611662° W	GEODETIC COORDINATE NAD 83 NME SURFACE LOCATION Y=383199.9 N X=764779.2 E LAT.=32.051445' N LONG.=103.612131'	<u>Lavu</u> Centificati	e Number Gary G Ronald	0 02/15/202 Eldson 1264 J Eldson 3239 SC W 0 2111 000
	~ ~ ~	.00	GRID .	AZ.=258'42'10 Z. DIST.=743			ALK	J.M.	30 0 2111 000

Re	ceived	by	OCD:	1/25/2023	2:12:02 PM	ſ
----	--------	----	------	-----------	------------	---

	E	Sta nergy, Minerals a	te of New Mex and Natural Res		ent		Subr Via l	nit Electronically E-permitting
		1220 \$	onservation Di South St. Franc nta Fe, NM 873	cis Dr.				
	Ν	ATURAL G	AS MANA(GEMENT PI	LAN			
This Natural Gas Manag	ement Plan m	ust be submitted w	ith each Applicat	ion for Permit to I	Drill (A	PD) for a	new of	recompleted well
			1 – Plan De ffective May 25,					-
. Operator:BTA C	il Producer	s, LLC	OGRID:	260297		Date:	12 /	22/2023
I. Type: 🗵 Original 🗆] Amendment	due to □ 19.15.27	.9.D(6)(a) NMAG	C 🗆 19.15.27.9.D(6)(b) N	JMAC □ (Other.	
f Other, please describe								
II. Well(s): Provide the recompleted from a s					wells p	roposed to	be dri	lled or proposed t
Well Name	API	ULSTR	Footages	Anticipated Oil BBL/D		icipated MCF/D	Р	Anticipated roduced Water BBL/D
MESA B 8115 7		N-7-26S-33E	240 FSL, 2380 FWI	+/- 800	+/- 2	2000	+/- 1200	
FEDERAL COM 36H	30-02	5-51031						
V. Central Delivery Po V. Anticipated Schedul proposed to be recomple	e: Provide the				vell or s	L		7.9(D)(1) NMAC used to be drilled o
Well Name	API	Spud Date	TD Reached Date	Completion Commencement		Initial F Back D		First Production Date
MESA B 8115 7		7/24/2023	8/13/2023	8/27/2023		9/17/2023	3	10/17/2023
FEDERAL COM 36H	30-02	5-51031						
VI. Separation Equipm VII. Operational Pract Subsection A through F	t ices: 🗵 Attac	h a complete desc		-			-	• •
VIII. Best Managemen during active and planne			ete description of	Operator's best n	nanager	ment pract	ices to	minimize ventin

Section 2 – Enhanced Plan EFFECTIVE APRIL 1, 2022

Beginning April 1, 2022, an operator that is not in compliance with its statewide natural gas capture requirement for the applicable reporting area must complete this section.

I Operator certifies that it is not required to complete this section because Operator is in compliance with its statewide natural gas capture requirement for the applicable reporting area.

IX. Anticipated Natural Gas Production:

Well	API	Anticipated Average Natural Gas Rate MCF/D	Anticipated Volume of Natural Gas for the First Year MCF

X. Natural Gas Gathering System (NGGS):

Operator	System	ULSTR of Tie-in	Anticipated Gathering Start Date	Available Maximum Daily Capacity of System Segment Tie-in

XI. Map. \Box Attach an accurate and legible map depicting the location of the well(s), the anticipated pipeline route(s) connecting the production operations to the existing or planned interconnect of the natural gas gathering system(s), and the maximum daily capacity of the segment or portion of the natural gas gathering system(s) to which the well(s) will be connected.

XII. Line Capacity. The natural gas gathering system \Box will \Box will not have capacity to gather 100% of the anticipated natural gas production volume from the well prior to the date of first production.

XIII. Line Pressure. Operator \Box does \Box does not anticipate that its existing well(s) connected to the same segment, or portion, of the natural gas gathering system(s) described above will continue to meet anticipated increases in line pressure caused by the new well(s).

□ Attach Operator's plan to manage production in response to the increased line pressure.

XIV. Confidentiality: \Box Operator asserts confidentiality pursuant to Section 71-2-8 NMSA 1978 for the information provided in Section 2 as provided in Paragraph (2) of Subsection D of 19.15.27.9 NMAC, and attaches a full description of the specific information for which confidentiality is asserted and the basis for such assertion.

<u>Section 3 - Certifications</u> <u>Effective May 25, 2021</u>

Operator certifies that, after reasonable inquiry and based on the available information at the time of submittal:

 \boxtimes Operator will be able to connect the well(s) to a natural gas gathering system in the general area with sufficient capacity to transport one hundred percent of the anticipated volume of natural gas produced from the well(s) commencing on the date of first production, taking into account the current and anticipated volumes of produced natural gas from other wells connected to the pipeline gathering system; or

 \Box Operator will not be able to connect to a natural gas gathering system in the general area with sufficient capacity to transport one hundred percent of the anticipated volume of natural gas produced from the well(s) commencing on the date of first production, taking into account the current and anticipated volumes of produced natural gas from other wells connected to the pipeline gathering system. *If Operator checks this box, Operator will select one of the following:*

Well Shut-In. \Box Operator will shut-in and not produce the well until it submits the certification required by Paragraph (4) of Subsection D of 19.15.27.9 NMAC; or

Venting and Flaring Plan. \Box Operator has attached a venting and flaring plan that evaluates and selects one or more of the potential alternative beneficial uses for the natural gas until a natural gas gathering system is available, including:

- (a) power generation on lease;
- (b) power generation for grid;
- (c) compression on lease;
- (d) liquids removal on lease;
- (e) reinjection for underground storage;
- (f) reinjection for temporary storage;
- (g) reinjection for enhanced oil recovery;
- (h) fuel cell production; and
- (i) other alternative beneficial uses approved by the division.

Section 4 - Notices

1. If, at any time after Operator submits this Natural Gas Management Plan and before the well is spud:

(a) Operator becomes aware that the natural gas gathering system it planned to connect the well(s) to has become unavailable or will not have capacity to transport one hundred percent of the production from the well(s), no later than 20 days after becoming aware of such information, Operator shall submit for OCD's approval a new or revised venting and flaring plan containing the information specified in Paragraph (5) of Subsection D of 19.15.27.9 NMAC; or

(b) Operator becomes aware that it has, cumulatively for the year, become out of compliance with its baseline natural gas capture rate or natural gas capture requirement, no later than 20 days after becoming aware of such information, Operator shall submit for OCD's approval a new or revised Natural Gas Management Plan for each well it plans to spud during the next 90 days containing the information specified in Paragraph (2) of Subsection D of 19.15.27.9 NMAC, and shall file an update for each Natural Gas Management Plan until Operator is back in compliance with its baseline natural gas capture rate or natural gas capture requirement.

2. OCD may deny or conditionally approve an APD if Operator does not make a certification, fails to submit an adequate venting and flaring plan which includes alternative beneficial uses for the anticipated volume of natural gas produced, or if OCD determines that Operator will not have adequate natural gas takeaway capacity at the time a well will be spud.

I certify that, after reasonable inquiry, the statements in and attached to this Natural Gas Management Plan are true and correct to the best of my knowledge and acknowledge that a false statement may be subject to civil and criminal penalties under the Oil and Gas Act.

Signature Jung 2 for jung
Printed Name: Sammy Hajar
Title: Regulatory Analyst
E-mail Address: SHAJAR@BTAOIL.COM
Date: 12/22/2023
Phone: 432-682-3753
OIL CONSERVATION DIVISION (Only applicable when submitted as a standalone form)
Approved By:
Title:
Approval Date:
Approval Date:
Approval Date:
Approval Date:

VI. Separation Equipment: Attach a complete description of how Operator will size separation equipment to optimize gas capture.

- Separation equipment will be sized to provide adequate separation for anticipated rates.
- Separation equipment will allow for adequate retention time to allow gas and liquids to separate.
- Separation equipment will separate all three phases (Oil, Water, and Gas).
- Collection systems are appropriately sized to handle facility production rates on all (3) phases.
- Ancillary equipment and metering is selected to be serviced without flow interruptions or the need to release gas from the well.

VII. Operational Practices: Attach a complete description of the actions Operator will take to comply with the requirements of Subsection A through F 19.15.27.8 NMAC.

Drilling Operations

- All flare stacks will be properly sized. The flare stacks will be located at a minimum 100' from the nearest surface hole location on the pad.
- All natural gas produced during drilling operations will be flared, unless there is an equipment malfunction and/or to avoid risk of an immediate and substantial adverse impact on safety and the environment, at which point the gas will be vented.

Completions/Recompletions Operations

- New wells will not be flowed back until they are connected to a properly sized gathering system.
- The facility will be built/sized for maximum anticipated flowrates and pressures to minimize waste.
- For flowback operations, multiple stages of separation will be used as well as VRU and blowers to make sure waste is minimized off the storage tanks and facility.
- During initial flowback, the well stream will be routed to separation equipment.
- At an existing facility, when necessary, post separation natural gas will be flared until it meets pipeline specifications, at which point it will be turned into a collection system.
- At a new facility, post separation natural gas will be vented until storage tanks can safely function, at which point it will be flared until it meets pipeline spec.

Production Operations

- Weekly AVOs will be performed on all facilities that produce more than 60 MCFD.
- Leaking thief hatches and pressure safety valves found during AVOs will be cleaned and properly re-sealed.
- All flares will be equipped with auto-ignition systems and continuous pilot operations.
- After a well is stabilized from liquid unloading, the well will be turned back into the collection system.
- All gas lift systems will be optimized to limit the amount of waste.
- All tanks will have automatic gauging equipment installed.

Performance Standards

- Production equipment will be designed to handle maximum anticipated rates and pressure.
- All flared gas will be combusted in a flare stack that is properly sized and designed to ensure proper combustion.
- All gas will have multiple points of separation to ensure no liquids enter flares, combustors, or gas sales line.
- Weekly AVOs will be performed on all wells and facilities that produce more than 60 MCFD.
- All OOOOa facilities will be filmed with an Optical Gas Imaging Thermographer camera once per month to check for fugitive emissions.

Measurement & Estimation

- All volume that is flared and vented that is not measured will be estimated.
- All measurement equipment for flared volumes will conform to API 14.10.
- All meters will be calibrated at regular intervals according to meter manufacturer recommendations.
- When metering is not practical due to low pressure/low rate, the vented or flared volume will be estimated.

VIII. Best Management Practices: Attach a complete description of Operator's best management practices to minimize venting during active and planned maintenance.

- During downhole well maintenance, BTA will use best management practices to vent as minimally as possible.
- Prior to the commencement of any maintenance, the tank or vessel will be isolated from the rest of the facilities.
- All valves upstream of the equipment will be closed and isolated.
- After equipment has been isolated, the equipment will be blown down to as low a pressure as possible into the collection system.
- If the equipment being maintained cannot be relieved into the collection system, it shall be released to a tank where the vapor can either be captured or combusted if possible.
- After downhole well maintenance, natural gas will be flared until it reaches pipeline specification.

Received by OCD: 1/25/2023 2:12:02 PM



U.S. Department of the Interior BUREAU OF LAND MANAGEMENT

APD ID: 10400074196

Operator Name: BTA OIL PRODUCERS LLC

Well Name: MESA B 8115 7 FEDERAL COM

Well Type: OIL WELL

Well Number: 36H Well Work Type: Drill

Submission Date: 05/04/2021

Highlighted data reflects the most recent changes

12/15/2022

Drilling Plan Data Report

Show Final Text

Section 1 - Geologic Formations

Formation			True Vertical	Measured		Mineral Resources	Producing
ID	Formation Name	Elevation		Depth	Lithologies		Formatio
3820285	QUATERNARY	3230	0	Ó	ALLUVIUM	NONE	N
3820286	RUSTLER	2475	755	755	ANHYDRITE	NONE	N
3820287	TOP SALT	1965	1265	1265	SALT	NONE	N
3820288	BASE OF SALT	-1265	4495	4495	SALT	NONE	N
3820289	DELAWARE	-1495	4725	4725	LIMESTONE	NATURAL GAS, OIL	N
3820298	BELL CANYON	-1685	4915	4915	SANDSTONE	NATURAL GAS, OIL	N
3820291	CHERRY CANYON	-2955	6185	6185	SANDSTONE	NATURAL GAS, OIL	N
3820292	BRUSHY CANYON	-4115	7345	7345	SANDSTONE	NATURAL GAS, OIL	N
3820293	BONE SPRING LIME	-5750	8980	8980	LIMESTONE	NATURAL GAS, OIL	N
3820307	UPPER AVALON SHALE	-6500	9730	9730	SHALE	NATURAL GAS, OIL	Y
3823546	BONE SPRING 1ST	-6680	9910	9910	SANDSTONE	NATURAL GAS, OIL	N
3823547	BONE SPRING 2ND	-7260	10490	10490	SANDSTONE	NATURAL GAS, OIL	Y

Section 2 - Blowout Prevention

Pressure Rating (PSI): 5M

Rating Depth: 12000

Equipment: The blowout preventer equipment (BOP) shown in Exhibit A will consist of a (5M system) double ram type (5,000 psi WP) preventer and a bag-type (Hydril) preventer (5000 psi WP). Both units will be hydraulically operated and the ram type preventer will be equipped with blind rams on top and 5" drill pipe rams on bottom. The BOPs will be installed on the 13-3/8" surface casing and utilized continuously until total depth is reached. A 2" kill line and 3" choke line will be incorporated in the drilling spool below the ram-type BOP. A remote kill line will be used for the 5M system as per onshore order #2. Other accessory BOP equipment will include a Kelly cock, floor safety valve, choke lines, and choke manifold having a 5,000 psi WP

Well Name: MESA B 8115 7 FEDERAL COM

rating. The 5M annular will be tested as per BLM drilling Operations Order No. 2, and will be test to 100% of working pressure.

Requesting Variance? NO

Variance request:

Testing Procedure: Pipe rams will be operated and checked each 24-hour period and each time the drill pipe is out of the hole. These functional tests will be documented on the daily drillers log. All BOPs and associated equipment will be tested as per BLM drilling Operations Order No. 2.

Choke Diagram Attachment:

5M_choke_mannifold_20200917143047.pdf

Choke_Hose___Test_Chart_and_Specs_20190723082742.pdf

BOP Diagram Attachment:

5M_BOP_diagram_20200917143053.pdf

Section 3 - Casing

Casing ID	String Type	Hole Size	Csg Size	Condition	Standard	Tapered String	Top Set MD	Bottom Set MD	Top Set TVD	Bottom Set TVD	Top Set MSL	Bottom Set MSL	Calculated casing length MD	Grade	Weight	Joint Type	Collapse SF	Burst SF	Joint SF Type	Joint SF	Body SF Type	Body SF
1	SURFACE	17.5	13.375	NEW	API	N	0	805	0	805	3230	2425	805	J-55	54.5	ST&C	3.3	7.9	DRY	11.7	DRY	19.4
2	INTERMED IATE	12.2 5	9.625	NEW	API	N	0	4738	0	4705	3419	-1475	4738	J-55	40	LT&C	1.8	1.6	DRY	2.7	DRY	3.3
3	PRODUCTI ON	8.75	5.5	NEW	API	N	0	15925	0	10865	3419	-7635	15925	P- 110	17	BUTT	1.4	2	DRY	2.1	DRY	2

Casing Attachments

Received by OCD: 1/25/2023 2:12:02 PM

Operator Name: BTA OIL PRODUCERS LLC

Well Name: MESA B 8115 7 FEDERAL COM

Well Number: 36H

Casing Attachments

Casing ID: 1 String SURFACE Inspection Document:
Spec Document:
Tapered String Spec:
Casing Design Assumptions and Worksheet(s):
Casing ID: 2 String INTERMEDIATE Inspection Document:
Spec Document:
Tapered String Spec:
Casing Design Assumptions and Worksheet(s):
Casing ID: 3 String PRODUCTION
Inspection Document:
Spec Document:
Tapered String Spec:
Casing Design Assumptions and Worksheet(s):
Mesa_B_36H_casing_assumption_20210504115919.JPG

Section 4 - Cement

Operator Name: BTA OIL PRODUCERS LLC

Well Name: MESA B 8115 7 FEDERAL COM

Well Number: 36H

String Type	Lead/Tail	Stage Tool Depth	Top MD	Bottom MD	Quantity(sx)	Yield	Density	Cu Ft	Excess%	Cement type	Additives
SURFACE	Lead		0	610	490	1.73	13.5	847.7	100	Class C	2% CaCl2
SURFACE	Tail		610	805	200	1.35	14.8	270	100	Class C	2% CaCl2
INTERMEDIATE	Lead		0	4180	1235	2.46	12.8	3038. 1	100	Class C	0.5% CaCl2
INTERMEDIATE	Tail		4180	4738	200	1.34	14.8	268	25	Class C	1% CaCl2
PRODUCTION	Lead		3738	9910	605	3.9	10.5	2359. 5	60	25% Poz 75% Class C	0.4% Fluid Loss
PRODUCTION	Tail		9910	1592 5	1520	1.25	14.4	1900	25	Class H	0.2% LT Retarder

Section 5 - Circulating Medium

Mud System Type: Closed

Will an air or gas system be Used? NO

Description of the equipment for the circulating system in accordance with Onshore Order #2:

Diagram of the equipment for the circulating system in accordance with Onshore Order #2:

Describe what will be on location to control well or mitigate other conditions: Sufficient mud materials to maintain mud properties and meet minimum lost circulation and weight increase requirements will be kept on location at all times.

Describe the mud monitoring system utilized: PVT/Pason/Visual Monitoring

Circulating Medium Table

Top Depth	Bottom Depth	Mud Type	Min Weight (lbs/gal)	Max Weight (Ibs/gal)	Density (Ibs/cu ft)	Gel Strength (lbs/100 sqft)	H	Viscosity (CP)	Salinity (ppm)	Filtration (cc)	Additional Characteristics
0	805	OTHER : FW SPUD	8.3	8.4							
805	4705	OTHER : BRINE	10	10							
4705	1086 5	OTHER : CUT BRINE	8.7	9.3							

Received by OCD: 1/25/2023 2:12:02 PM

Operator Name: BTA OIL PRODUCERS LLC

Well Name: MESA B 8115 7 FEDERAL COM

Well Number: 36H

Section 6 - Test, Logging, Coring

List of production tests including testing procedures, equipment and safety measures:

Drill Stem Tests will be based on geological sample shows.

List of open and cased hole logs run in the well:

MUD LOG/GEOLOGICAL LITHOLOGY LOG, GAMMA RAY LOG, CEMENT BOND LOG,

Coring operation description for the well:

None planned

Section 7 - Pressure

Anticipated Bottom Hole Pressure: 5311

Anticipated Surface Pressure: 2920

Anticipated Bottom Hole Temperature(F): 167

Anticipated abnormal pressures, temperatures, or potential geologic hazards? NO

Describe:

Contingency Plans geoharzards description:

Contingency Plans geohazards

Hydrogen Sulfide drilling operations plan required? YES

Hydrogen sulfide drilling operations

BTA_Oil_Producers_LLC___EMERGENCY_CALL_LIST_20190723161502.pdf H2S_Equipment_Schematic_20190723161502.pdf H2S_Plan_20190723161502.pdf

Section 8 - Other Information

Proposed horizontal/directional/multi-lateral plan submission:

MESA_B_8115_7_Fed_Com_36H_Gas_Capture_Plan_20210504121212.pdf

Mesa_B_36H_directional_plan_20210504121224.pdf

Mesa_B_36H_Wall_plot_20210504121224.pdf

Other proposed operations facets description:

A variance is requested for a Multi Bowl Wellhead. See the attached schematic. *All strings will be kept 1/3 full while running.

Other proposed operations facets attachment:

Other Variance attachment:

BOP_Break_Testing_Variance_20200917143242.pdf

Multi_Bowl_Diagram_13_38_x_9_58_x_5_12_20200917143315.pdf

BTA Oil Producers, LLC

Lea County, NM (NAD 83) Mesa B Mesa B #36H

Wellbore #1

Plan: Design #1

Standard Planning Report - Geographic

29 April, 2021

Microsoft Planning Report - Geographic

Page 15	0j	f 32
---------	----	------

Company: Project: Site: Well:	EDM16 BTA Oil Produ Lea County, N Mesa B Mesa B #36H	· ·		Local Co-ordina TVD Reference MD Reference: North Referenc Survey Calcula	e:	Well Mesa B #36H WELL @ 3230.0usft (Original Well Elev) WELL @ 3230.0usft (Original Well Elev) Grid Minimum Curvature			
Wellbore: Design:	Wellbore #1 Design #1								
Project	Lea County, N	vi (NAD 83), Le	ea County, NM						
Geo Batann	US State Plane North American I New Mexico Eas	Datum 1983		System Datum:		Ground Level Using geodetic sca	le factor		
Site	Mesa B								
Site Position: From: Position Uncertainty:	Map :	0.0 usft	Northing: Easting: Slot Radius:	383,154.3 765,479.20 13-3/10) usft Longitu		32° 3' 4.704 103° 36' 35.543 V		
Well	Mesa B #36H								
Well Position	+N/-S +E/-W	0.0 usft 0.0 usft	Northing: Easting:		3,199.90 usft 4,779.20 usft	Latitude: Longitude:	32° 3' 5.201 103° 36' 43.673		
Position Uncertainty Grid Convergence:		0.0 usft 0.38 °	Wellhead Eleva	ation:	usft	Ground Level:	3,230.0 us		
Wellbore	Wellbore #1								
Magnetics	Model Nan	ne	Sample Date	Declination (°)		Dip Angle (°)	Field Strength (nT)		
	IGRF2	00510	12/31/2009		7.76	60.07	48,686.17051741		
	Design #1								
Design	J								
Design Audit Notes: Version:			Phase:	PROTOTYPE	Tie On Dep	th:	0.0		
Audit Notes:		(u	rom (TVD) usft)	+N/-S (usft)	+E/-W (usft)	Dire (ction °)		
Audit Notes: Version:		(u	rom (TVD)	+N/-S	+E/-W	Dire (ction		
Audit Notes: Version:	ogram Depth To	(u	rom (TVD) (sft) 0.0 2021	+N/-S (usft)	+E/-W (usft)	Dire (35	ction °)		

Microsoft

Planning Report - Geographic

Database:	EDM16	Local Co-ordinate Reference:	Well Mesa B #36H
Company:	BTA Oil Producers, LLC	TVD Reference:	WELL @ 3230.0usft (Original Well Elev)
Project:	Lea County, NM (NAD 83)	MD Reference:	WELL @ 3230.0usft (Original Well Elev)
Site:	Mesa B	North Reference:	Grid
Well:	Mesa B #36H	Survey Calculation Method:	Minimum Curvature
Wellbore:	Wellbore #1		
Design:	Design #1		

Measured Depth (usft)	Inclination (°)	Azimuth (°)	Vertical Depth (usft)	+N/-S (usft)	+E/-W (usft)	Dogleg Rate (°/100usft)	Build Rate (°/100usft)	Turn Rate (°/100usft)	TFO (°)	Target
0.0	0.00	0.00	0.0	0.0	0.0	0.00	0.00	0.00	0.00	
1,100.0	0.00	0.00	1,100.0	0.0	0.0	0.00	0.00	0.00	0.00	
1,500.0	8.00	253.23	1,498.7	-8.0	-26.7	2.00	2.00	0.00	253.23	
6,577.6	8.00	253.23	6,526.9	-212.0	-703.3	0.00	0.00	0.00	0.00	
6,977.6	0.00	0.00	6,925.6	-220.0	-730.0	2.00	-2.00	0.00	180.00	
10,389.5	0.00	0.00	10,337.5	-220.0	-730.0	0.00	0.00	0.00	0.00	
10,439.5	0.00	0.00	10,387.5	-220.0	-730.0	0.00	0.00	0.00	0.00	
11,189.5	90.00	359.64	10,865.0	257.5	-733.0	12.00	12.00	0.00	359.64	
15,925.3	90.00	359.64	10,865.0	4,993.1	-762.7	0.00	0.00	0.00	0.00	Mesa B #36H BH

Database:	EDM16	Local Co-ordinate Reference:	Well Mesa B #36H
Company:	BTA Oil Producers, LLC	TVD Reference:	WELL @ 3230.0usft (Original Well Elev)
Project:	Lea County, NM (NAD 83)	MD Reference:	WELL @ 3230.0usft (Original Well Elev)
Site:	Mesa B	North Reference:	Grid
Well:	Mesa B #36H	Survey Calculation Method:	Minimum Curvature
Wellbore:	Wellbore #1		
Design:	Design #1		

Planned Survey

Measured Depth (usft)	Inclination (°)	Azimuth (°)	Vertical Depth (usft)	+N/-S (usft)	+E/-W (usft)	Map Northing (usft)	Map Easting (usft)	L otituda	Longitude
				. ,	. ,	· · /	• •	Latitude	Longitude
0.0	0.00	0.00	0.0	0.0	0.0	383,199.90	764,779.20	32° 3' 5.201 N	103° 36' 43.673 W
100.0	0.00	0.00	100.0	0.0	0.0	383,199.90	764,779.20	32° 3' 5.201 N	103° 36' 43.673 W
200.0	0.00	0.00	200.0	0.0	0.0	383,199.90	764,779.20	32° 3' 5.201 N	103° 36' 43.673 W
300.0	0.00	0.00	300.0	0.0	0.0	383,199.90	764,779.20	32° 3' 5.201 N	103° 36' 43.673 W
400.0	0.00	0.00	400.0	0.0	0.0	383,199.90	764,779.20	32° 3' 5.201 N	103° 36' 43.673 W
500.0	0.00	0.00	500.0	0.0	0.0	383,199.90 383,199.90	764,779.20 764,779.20	32° 3' 5.201 N	103° 36' 43.673 W
600.0 700.0	0.00 0.00	0.00 0.00	600.0 700.0	0.0 0.0	0.0 0.0	383,199.90	764,779.20	32° 3' 5.201 N 32° 3' 5.201 N	103° 36' 43.673 W 103° 36' 43.673 W
800.0	0.00	0.00	800.0	0.0	0.0	383,199.90	764,779.20	32° 3' 5.201 N	103° 36' 43.673 W
900.0	0.00	0.00	900.0	0.0	0.0	383,199.90	764,779.20	32° 3' 5.201 N	103° 36' 43.673 W
1,000.0	0.00	0.00	1,000.0	0.0	0.0	383,199.90	764,779.20	32° 3' 5.201 N	103° 36' 43.673 W
1,100.0	0.00	0.00	1,100.0	0.0	0.0	383,199.90	764,779.20	32° 3' 5.201 N	103° 36' 43.673 W
1,200.0	2.00	253.23	1,200.0	-0.5	-1.7	383,199.40	764,777.53	32° 3' 5.197 N	103° 36' 43.692 W
1,300.0	4.00	253.23	1,299.8	-2.0	-6.7	383,197.88	764,772.52	32° 3' 5.182 N	103° 36' 43.751 W
1,400.0	6.00	253.23	1,399.5	-4.5	-15.0	383,195.37	764,764.17	32° 3' 5.158 N	103° 36' 43.848 W
1,500.0	8.00	253.23	1,498.7	-8.0	-26.7	383,191.85	764,752.50	32° 3' 5.124 N	103° 36' 43.983 W
1,600.0	8.00	253.23	1,597.7	-12.1	-40.0	383,187.84	764,739.18	32° 3' 5.085 N	103° 36' 44.139 W
1,700.0	8.00	253.23	1,696.8	-16.1	-53.3	383,183.82	764,725.85	32° 3' 5.046 N	103° 36' 44.294 W
1,800.0	8.00	253.23	1,795.8	-20.1	-66.7	383,179.81	764,712.53	32° 3' 5.007 N	103° 36' 44.449 W
1,900.0	8.00	253.23	1,894.8	-24.1	-80.0	383,175.79	764,699.20	32° 3' 4.968 N	103° 36' 44.604 W
2,000.0	8.00	253.23	1,993.8	-28.1	-93.3	383,171.78	764,685.88	32° 3' 4.929 N	103° 36' 44.759 W
2,100.0	8.00	253.23	2,092.9	-32.1	-106.6	383,167.76	764,672.55	32° 3' 4.890 N	103° 36' 44.914 W
2,200.0	8.00	253.23	2,191.9	-36.2	-120.0	383,163.74	764,659.23	32° 3' 4.852 N	103° 36' 45.069 W
2,300.0	8.00	253.23	2,290.9	-40.2	-133.3	383,159.73	764,645.90	32° 3' 4.813 N	103° 36' 45.225 W
2,400.0	8.00	253.23	2,389.9	-44.2	-146.6	383,155.71	764,632.58	32° 3' 4.774 N	103° 36' 45.380 W
2,500.0	8.00	253.23	2,489.0	-48.2	-159.9	383,151.70	764,619.26	32° 3' 4.735 N	103° 36' 45.535 W
2,600.0	8.00	253.23	2,588.0	-52.2	-173.3	383,147.68	764,605.93	32° 3' 4.696 N	103° 36' 45.690 W
2,700.0	8.00	253.23	2,687.0	-56.2	-186.6	383,143.67	764,592.61	32° 3' 4.657 N	103° 36' 45.845 W
2,800.0	8.00	253.23	2,786.1	-60.3	-199.9	383,139.65	764,579.28	32° 3' 4.618 N	103° 36' 46.000 W
2,900.0	8.00	253.23	2,885.1	-64.3	-213.2	383,135.63	764,565.96	32° 3' 4.580 N	103° 36' 46.155 W
3,000.0	8.00	253.23	2,984.1	-68.3	-226.6	383,131.62	764,552.63	32° 3' 4.541 N	103° 36' 46.310 W
3,100.0	8.00	253.23	3,083.1	-72.3	-239.9	383,127.60	764,539.31	32° 3' 4.502 N	103° 36' 46.466 W
3,200.0	8.00	253.23	3,182.2	-76.3	-253.2	383,123.59	764,525.98	32° 3' 4.463 N	103° 36' 46.621 W
3,300.0	8.00	253.23	3,281.2	-80.3	-266.5	383,119.57	764,512.66	32° 3' 4.424 N	103° 36' 46.776 W
3,400.0	8.00	253.23	3,380.2	-84.3	-279.9	383,115.56	764,499.33	32° 3' 4.385 N	103° 36' 46.931 W
3,500.0	8.00	253.23	3,479.2	-88.4	-293.2	383,111.54	764,486.01	32° 3' 4.346 N	103° 36' 47.086 W
3,600.0	8.00	253.23	3,578.3	-92.4	-306.5	383,107.52	764,472.68	32° 3' 4.308 N	103° 36' 47.241 W
3,700.0	8.00	253.23	3,677.3	-96.4	-319.9	383,103.51	764,459.36	32° 3' 4.269 N	103° 36' 47.396 W
3,800.0 3,900.0	8.00 8.00	253.23 253.23	3,776.3 3,875.3	-100.4 -104.4	-333.2 -346.5	383,099.49 383,095.48	764,446.03 764,432.71	32° 3' 4.230 N 32° 3' 4.191 N	103° 36' 47.552 W 103° 36' 47.707 W
4,000.0	8.00	253.23	3,974.4	-104.4	-340.5	383,091.46	764,419.38	32° 3' 4.152 N	103° 36' 47.862 W
4,000.0	8.00	253.23	4,073.4	-112.5	-373.2	383,087.45	764,406.06	32° 3' 4.113 N	103° 36' 48.017 W
4,200.0	8.00	253.23	4,172.4	-116.5	-386.5	383,083.43	764,392.73	32° 3' 4.074 N	103° 36' 48.172 W
4,300.0	8.00	253.23	4,271.5	-120.5	-399.8	383,079.41	764,379.41	32° 3' 4.036 N	103° 36' 48.327 W
4,400.0	8.00	253.23	4,370.5	-124.5	-413.1	383,075.40	764,366.08	32° 3' 3.997 N	103° 36' 48.482 W
4,500.0	8.00	253.23	4,469.5	-128.5	-426.5	383,071.38	764,352.76	32° 3' 3.958 N	103° 36' 48.637 W
4,600.0	8.00	253.23	4,568.5	-132.5	-439.8	383,067.37	764,339.43	32° 3' 3.919 N	103° 36' 48.793 W
4,700.0	8.00	253.23	4,667.6	-136.6	-453.1	383,063.35	764,326.11	32° 3' 3.880 N	103° 36' 48.948 W
4,800.0	8.00	253.23	4,766.6	-140.6	-466.4	383,059.34	764,312.78	32° 3' 3.841 N	103° 36' 49.103 W
4,900.0	8.00	253.23	4,865.6	-144.6	-479.8	383,055.32	764,299.46	32° 3' 3.802 N	103° 36' 49.258 W
5,000.0	8.00	253.23	4,964.6	-148.6	-493.1	383,051.30	764,286.13	32° 3' 3.764 N	103° 36' 49.413 W
5,100.0	8.00	253.23	5,063.7	-152.6	-506.4	383,047.29	764,272.81	32° 3' 3.725 N	103° 36' 49.568 W
5,200.0	8.00	253.23	5,162.7	-156.6	-519.7	383,043.27	764,259.48	32° 3' 3.686 N	103° 36' 49.723 W
5,300.0	8.00	253.23	5,261.7	-160.6	-533.1	383,039.26	764,246.16	32° 3' 3.647 N	103° 36' 49.878 W
5,400.0	8.00	253.23	5,360.7	-164.7	-546.4	383,035.24	764,232.83	32° 3' 3.608 N	103° 36' 50.034 W

4/29/2021 2:09:34PM

COMPASS 5000.16 Build 97

Database:	EDM16	Local Co-ordinate Reference:	Well Mesa B #36H
Company:	BTA Oil Producers, LLC	TVD Reference:	WELL @ 3230.0usft (Original Well Elev)
Project:	Lea County, NM (NAD 83)	MD Reference:	WELL @ 3230.0usft (Original Well Elev)
Site:	Mesa B	North Reference:	Grid
Well:	Mesa B #36H	Survey Calculation Method:	Minimum Curvature
Wellbore:	Wellbore #1		
Design:	Design #1		

Planned Survey

Measured Depth	Inclination	Azimuth	Vertical Depth	+N/-S	+E/-W	Map Northing	Map Easting		
(usft)	(°)	(°)	(usft)	(usft)	(usft)	(usft)	(usft)	Latitude	Longitude
5,500.0		253.23	5,459.8	-168.7	-559.7	383,031.23	764,219.51	32° 3' 3.569 N	103° 36' 50.189 W
5,600.0		253.23	5,558.8	-172.7	-573.0	383,027.21	764,206.18	32° 3' 3.530 N	103° 36' 50.344 W
5,700.0	8.00	253.23	5,657.8	-176.7	-586.4	383,023.19	764,192.86	32° 3' 3.492 N	103° 36' 50.499 W
5,800.0	8.00	253.23	5,756.9	-180.7	-599.7	383,019.18	764,179.53	32° 3' 3.453 N	103° 36' 50.654 W
5,900.0		253.23	5,855.9	-184.7	-613.0	383,015.16	764,166.21	32° 3' 3.414 N	103° 36' 50.809 W
6,000.0		253.23	5,954.9	-188.8	-626.3	383,011.15	764,152.88	32° 3' 3.375 N	103° 36' 50.964 W
6,100.0		253.23	6,053.9	-192.8	-639.7	383,007.13	764,139.56	32° 3' 3.336 N	103° 36' 51.120 W
6,200.0		253.23	6,153.0	-196.8	-653.0	383,003.12	764,126.23	32° 3' 3.297 N	103° 36' 51.275 W
6,300.0		253.23	6,252.0	-200.8	-666.3	382,999.10	764,112.91	32° 3' 3.258 N	103° 36' 51.430 W
6,400.0		253.23	6,351.0	-204.8	-679.6	382,995.08	764,099.58	32° 3' 3.220 N	103° 36' 51.585 W
6,500.0		253.23	6,450.0	-208.8	-693.0	382,991.07	764,086.26	32° 3' 3.181 N	103° 36' 51.740 W
6,577.6		253.23	6,526.9	-212.0	-703.3	382,987.95	764,075.91	32° 3' 3.150 N	103° 36' 51.860 W
6,600.0		253.23	6,549.1	-212.8	-706.2	382,987.08	764,073.02	32° 3' 3.142 N	103° 36' 51.894 W
6,700.0		253.23	6,648.4	-216.1	-717.1	382,983.78	764,062.09	32° 3' 3.110 N	103° 36' 52.021 W
6,800.0		253.23	6,748.1	-218.4	-724.7	382,981.49	764,054.49	32° 3' 3.088 N	103° 36' 52.110 W
6,900.0		253.23	6,848.0	-219.7	-729.0	382,980.21	764,050.23	32° 3' 3.076 N	103° 36' 52.160 W
6,977.6		0.00 0.00	6,925.6	-220.0 -220.0	-730.0 -730.0	382,979.91	764,049.22 764,049.22	32° 3' 3.073 N	103° 36' 52.171 W
7,000.0			6,948.0		-730.0	382,979.91 382,979.91	,	32° 3' 3.073 N	103° 36' 52.171 W
7,100.0 7,200.0		0.00 0.00	7,048.0 7,148.0	-220.0 -220.0	-730.0	382,979.91	764,049.22 764,049.22	32° 3' 3.073 N 32° 3' 3.073 N	103° 36' 52.171 W 103° 36' 52.171 W
7,200.0		0.00	7,148.0	-220.0	-730.0	382,979.91	764,049.22	32° 3' 3.073 N 32° 3' 3.073 N	103° 36' 52.171 W
7,300.0		0.00	7,248.0	-220.0	-730.0	382,979.91	764,049.22	32° 3' 3.073 N	103° 36' 52.171 W
7,500.0		0.00	7,348.0	-220.0	-730.0	382,979.91	764,049.22	32° 3' 3.073 N	103° 36' 52.171 W
7,600.0		0.00	7,548.0	-220.0	-730.0	382,979.91	764,049.22	32° 3' 3.073 N	103° 36' 52.171 W
7,700.0		0.00	7,648.0	-220.0	-730.0	382,979.91	764,049.22	32° 3' 3.073 N	103° 36' 52.171 W
7,800.0		0.00	7,748.0	-220.0	-730.0	382,979.91	764,049.22	32° 3' 3.073 N	103° 36' 52.171 W
7,900.0		0.00	7,848.0	-220.0	-730.0	382,979.91	764,049.22	32° 3' 3.073 N	103° 36' 52.171 W
8,000.0		0.00	7,948.0	-220.0	-730.0	382,979.91	764,049.22	32° 3' 3.073 N	103° 36' 52.171 W
8,100.0		0.00	8,048.0	-220.0	-730.0	382,979.91	764,049.22	32° 3' 3.073 N	103° 36' 52.171 W
8,200.0		0.00	8,148.0	-220.0	-730.0	382,979.91	764,049.22	32° 3' 3.073 N	103° 36' 52.171 W
8,300.0		0.00	8,248.0	-220.0	-730.0	382,979.91	764,049.22	32° 3' 3.073 N	103° 36' 52.171 W
8,400.0	0.00	0.00	8,348.0	-220.0	-730.0	382,979.91	764,049.22	32° 3' 3.073 N	103° 36' 52.171 W
8,500.0	0.00	0.00	8,448.0	-220.0	-730.0	382,979.91	764,049.22	32° 3' 3.073 N	103° 36' 52.171 W
8,600.0	0.00	0.00	8,548.0	-220.0	-730.0	382,979.91	764,049.22	32° 3' 3.073 N	103° 36' 52.171 W
8,700.0	0.00	0.00	8,648.0	-220.0	-730.0	382,979.91	764,049.22	32° 3' 3.073 N	103° 36' 52.171 W
8,800.0	0.00	0.00	8,748.0	-220.0	-730.0	382,979.91	764,049.22	32° 3' 3.073 N	103° 36' 52.171 W
8,900.0		0.00	8,848.0	-220.0	-730.0	382,979.91	764,049.22	32° 3' 3.073 N	103° 36' 52.171 W
9,000.0	0.00	0.00	8,948.0	-220.0	-730.0	382,979.91	764,049.22	32° 3' 3.073 N	103° 36' 52.171 W
9,100.0		0.00	9,048.0	-220.0	-730.0	382,979.91	764,049.22	32° 3' 3.073 N	103° 36' 52.171 W
9,200.0		0.00	9,148.0	-220.0	-730.0	382,979.91	764,049.22	32° 3' 3.073 N	103° 36' 52.171 W
9,300.0		0.00	9,248.0	-220.0	-730.0	382,979.91	764,049.22	32° 3' 3.073 N	103° 36' 52.171 W
9,400.0	0.00	0.00	9,348.0	-220.0	-730.0	382,979.91	764,049.22	32° 3' 3.073 N	103° 36' 52.171 W
9,500.0		0.00	9,448.0	-220.0	-730.0	382,979.91	764,049.22	32° 3' 3.073 N	103° 36' 52.171 W
9,600.0		0.00	9,548.0	-220.0	-730.0	382,979.91	764,049.22	32° 3' 3.073 N	103° 36' 52.171 W
9,700.0		0.00	9,648.0	-220.0	-730.0	382,979.91	764,049.22	32° 3' 3.073 N	103° 36' 52.171 W
9,800.0		0.00	9,748.0	-220.0	-730.0	382,979.91	764,049.22	32° 3' 3.073 N	103° 36' 52.171 W
9,900.0		0.00	9,848.0	-220.0	-730.0	382,979.91	764,049.22	32° 3' 3.073 N	103° 36' 52.171 W
10,000.0		0.00	9,948.0	-220.0	-730.0	382,979.91	764,049.22	32° 3' 3.073 N	103° 36' 52.171 W
10,100.0		0.00	10,048.0	-220.0	-730.0	382,979.91	764,049.22	32° 3' 3.073 N	103° 36' 52.171 W
10,200.0		0.00	10,148.0	-220.0	-730.0	382,979.91	764,049.22	32° 3' 3.073 N	103° 36' 52.171 W
10,300.0		0.00	10,248.0	-220.0	-730.0	382,979.91	764,049.22	32° 3' 3.073 N	103° 36' 52.171 W 103° 36' 52.171 W
10,389.5		0.00	10,337.5	-220.0	-730.0	382,979.91 382,979.91	764,049.22	32° 3' 3.073 N	103° 36' 52.171 W
10,400.0 10,439.5		0.00 0.00	10,348.0 10,387.5	-220.0 -220.0	-730.0 -730.0	382,979.91 382,979.91	764,049.22 764,049.22	32° 3' 3.073 N 32° 3' 3.073 N	103 36 52.171 W 103° 36' 52.171 W
10,439.5		359.64	10,367.5	-220.0	-730.0	382,983.73	764,049.22	32° 3' 3.110 N	103° 36' 52.171 W
10,500.0	1.20	559.04	10,447.0	-210.2	-130.0	302,903.13	104,049.20	52 5 5.110 N	103 30 32.171 W

4/29/2021 2:09:34PM

Page 5

COMPASS 5000.16 Build 97

Microsoft Planning Report - Geographic

Datab	ase:	EDM16	Local Co-ordinate Reference:	Well Mesa B #36H
Comp	oany:	BTA Oil Producers, LLC	TVD Reference:	WELL @ 3230.0usft (Original Well Elev)
Projec	ct:	Lea County, NM (NAD 83)	MD Reference:	WELL @ 3230.0usft (Original Well Elev)
Site:		Mesa B	North Reference:	Grid
Well:		Mesa B #36H	Survey Calculation Method:	Minimum Curvature
Wellb	ore:	Wellbore #1		
Desig	ın:	Design #1		

Planned Survey

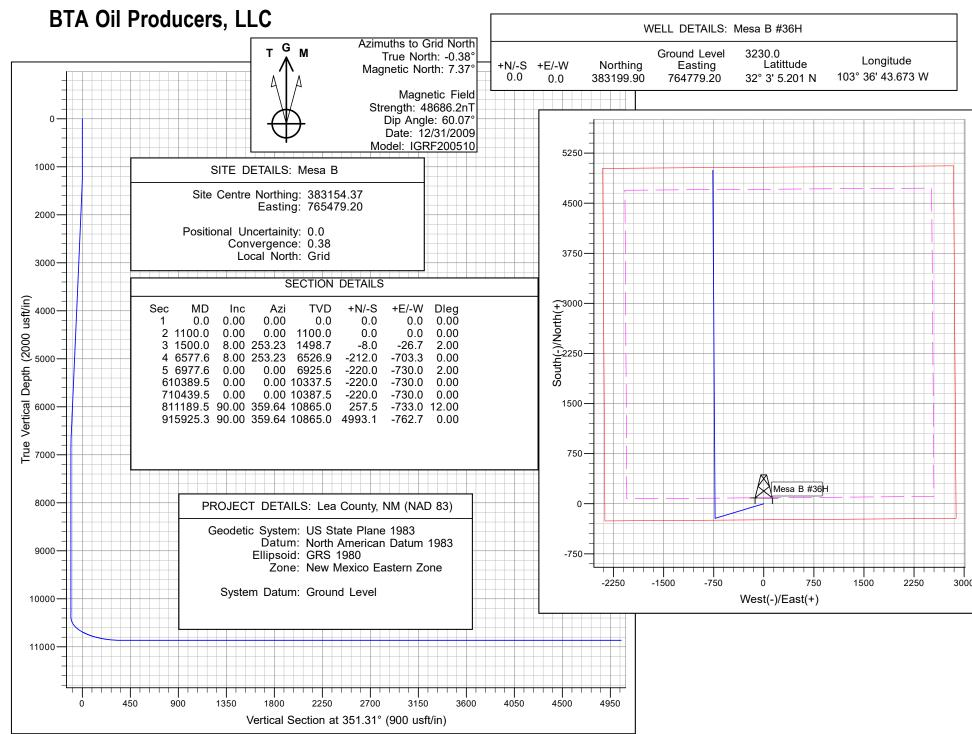
(inf) (inf) (unf) (unf) <th< th=""><th>Measured Depth</th><th>Inclination</th><th>Azimuth</th><th>Vertical Depth</th><th>+N/-S</th><th>+E/-W</th><th>Map Northing</th><th>Map Easting</th><th></th><th></th></th<>	Measured Depth	Inclination	Azimuth	Vertical Depth	+N/-S	+E/-W	Map Northing	Map Easting		
10,700.0 31.25 358.64 10,745.7 -730.8 383,046.20 764.048.74 32" 3 3.765 N 100" 36" 52.171 W 10,800.0 55.25 359.64 10,779 14.17 -731.8 383,165.24 764.047.38 32" 3 5.165 N 100" 36" 52.170 W 11,000.0 72.25 359.64 10,865.6 168.4 -732.4 383,365.33 764.047.38 32" 3 5.71N 101 30" 55" 2.179 W 11,800.0 90.00 359.64 10,865.0 267.7 -733.1 383,467.35 764.046.22 32" 3".791N 101 30" 55" 2.176 W 11,800.0 90.00 359.64 10,865.0 367.7 -733.3 383,467.35 776.044.80 32" 3".9880 N 101 30" 52".158 W 11,800.0 90.00 359.64 10,865.0 677.9 -734.9 383,867.77 764.043.80 22" 3".11458 N 101 30" 52".158 W 11,800.0 90.00 359.64 10,865.0 677.9 -736.2 383,867.77 764.043.80 22" 3".11458 N 101 30" 52".158 W 11,800.0 90.00	(usft)	(°)	(°)	(usft)	(usft)	(usft)	(usft)	(usft)	Latitude	Longitude
1 1 0.000 32: 3: 3: 3: 3: 3: 3: 3: 3: 3: 3: 3: 3: 3:				10,545.0			383,006.61		32° 3' 3.337 N	
10,000 65.25 339.64 10,279.9 -14.7 -731.3 383,182.24 764,047.38 327 25 5.071.N 10.37 36 52.170.W 11,100.0 762.25 339.64 10,856.6 188.4 -732.4 383,867.37 764,0467.23 327 35 5.071.N 10.37 36 52.170.W 11,100.0 70.25 359.64 10,856.0 257.7 -733.1 383,457.35 764,046.22 327 37 7.97 N 10.37 36 52.170.W 11,300.0 90.00 359.64 10,865.0 257.9 -733.1 383,457.07 764,046.23 327 37 8.89.N 10.37 36 52.169.W 11,300.0 90.00 359.64 10,865.0 657.9 -733.6 383,467.77 764,044.23 327 37 1.89.N 10.37 36 52.167.W 11,300.0 90.00 359.64 10,865.0 867.9 -736.2 383,467.77 764,043.02 327 37 1.89.N 10.37 36 52.169.W 11,300.0 90.00 359.64 10,865.0 867.9 -736.2 383,467.77 764,041.61 327 37 1.89.N 10.37 36 52.169.W 11,200.0 <td></td>										
11,000, 67,25 359,64 10,827,9 72,9 731,8 383,286,33 724,447,87 322,35,95,17 10,03,36,52,170 11,189,5 90,00 359,64 10,865,0 257,5 -733,0 383,467,30 764,046,16 322,37,70 10,03,36,52,169 W 11,300,0 90,00 359,64 10,865,0 257,5 -733,1 383,467,80 764,046,16 322,37,70 10,03,36,52,169 W 11,400,0 90,00 359,64 10,865,0 457,9 -734,43 383,677,7 764,044,56 32,37,189,90 10,37,36,52,169 W 11,600,0 90,00 359,64 10,865,0 677,9 -736,2 383,867,7 764,042,65 32,37,189,90 10,37,36,52,167 W 11,800,0 90,00 359,64 10,865,0 10,77,9 -736,2 383,867,76 764,041,14 32,37,18,380 10,37,36,52,169 W 11,300,0 90,00 359,64 10,865,0 10,67,9 -738,1 384,467,77 764,041,14 32,37,18,380 10,37,36,52,169 W										
11,100.0 79.25 359.64 10.856.6 128.4 -732.4 383.867.35 74.046.22 32" 3" 6.916 10.3" 36" 52.170 11.200.0 90.00 359.64 10.865.0 257.5 -733.1 383.457.35 74.046.32 3" 7.797 10.3" 36" 52.169 11.300.0 90.00 359.64 10.865.0 467.9 -733.3 383.457.75 744.045.53 32" 3" 6.890 10.3" 36" 52.169 11.400.0 90.00 359.64 10.865.0 567.9 -734.8 383.477.7 744.045.23 32" 3" 1.889 10.3" 36" 52.169 11.200.0 90.00 359.64 10.865.0 677.9 -736.8 383.467.77 746.043.62 32" 3" 1.889 10.3" 36" 52.169 11.200.0 90.00 359.64 10.865.0 867.9 -737.61 384.467.75 746.041.62 32" 3" 1.482.8 10.3" 36" 52.169 11.200.0 90.00 359.64 10.865.0 167.9 -737.8 384.467.77 746.041.4 32" 3" 1.687.1 10.3" 36" 52.169 11.200.0 90.00 3										
11.180.5 90.00 339.64 10.865.0 257.5 -733.0 333.47.80 764.404.16 32.2*37.80 10.3*365.2169.W 11.300.0 90.00 339.64 10.865.0 367.9 -733.1 333.467.80 764.404.16 32.2*37.89.N 10.3*365.2169.W 11.400.0 90.00 339.64 10.865.0 467.9 -734.3 333.867.79 764.404.50 32.2*37.98.N 10.3*365.2169.W 11.600.0 90.00 339.64 10.865.0 667.9 -734.3 333.877.8 764.404.85 32.2*37.18.99.N 10.3*365.2169.W 11.800.0 90.00 339.64 10.865.0 667.9 -735.6 333.877.7 764.404.65 32.2*37.18.89.N 10.3*365.2169.W 11.800.0 90.00 339.64 10.865.0 10.67.9 -738.7 384.407.77 764.404.14 32.2*37.18.89.N 10.3*365.21.66 W 12.200.0 90.00 339.64 10.865.0 1.67.9 -738.7 384.407.77 764.404.14 32.2*37.17.80 N 10.3*365.21.66 W 12.200.0 90.00										
11 1200.0 90.00 356.94 10.066.0 367.9 -733.1 333.467.80 764.045.63 32*3*5.801.N 103*3*552.169.W 11.400.0 90.00 356.94 10.086.0 667.9 -733.3 333.667.79 764.044.80 32*3*5.808.N 103*3*552.168.W 11.500.0 90.00 356.94 10.086.0 667.9 -735.6 333.867.78 764.044.26 52*3*11.889.N 103*3*552.167.W 11.700.0 90.00 356.94 10.086.0 667.9 -735.6 333.967.77 764.043.85 22*3*11.889.N 103*3*52.167.W 11.800.0 90.00 356.94 10.086.0 967.9 -737.61 344.677.7 764.043.85 22*3*14.828.N 103*3*52.165.W 12.000.0 90.00 356.94 10.086.0 11.677.9 -738.1 344.677.7 764.043.16 32*3*14.828.N 113*3*3*52.165.W 12.000.0 90.00 356.94 10.085.0 1.267.9 -738.3 344.677.7 764.040.51 32*3*11.768.N 113*3*3*52.165.W 12.000.0<										
11.300.0 90.00 356.94 10.866.0 367.9 753.7 333.867.79 764.044.30 32° 5 8.800 N 103° 36° 52.168 W 11.500.0 90.00 356.94 10.866.0 567.9 -734.9 333.867.79 764.044.80 32° 3° 18.800 N 103° 36° 52.168 W 11.600.0 90.00 356.94 10.866.0 677.9 -736.2 333.867.77 764.042.80 32° 3° 18.89 N 103° 36° 52.167 W 11.800.0 90.00 356.94 10.865.0 877.9 -736.2 383.867.76 764.042.90 32° 3° 18.89 N 103° 36° 52.166 W 11.900.0 90.00 356.94 10.865.0 11.07.9 -738.1 384.267.75 764.041.14 32° 3° 16.807 N 103° 36° 52.165 W 12.200.0 90.00 359.44 10.865.0 1.307.9 -740.6 384.677.7 764.040.51 32° 3° 16.807 N 103° 36° 52.165 W 12.200.0 90.00 359.44 10.865.0 1.467.9 -740.6 384.677.73 764.038.0 32° 3° 17.76 N 103° 36° 52.165 W 12							,			
11.400.0 90.00 356.44 10.866.0 56779 774.3 383.7677.78 774.40.00 32" 3" 10.889 N 103" 35" 52.168 W 11.600.0 90.00 359.64 10.866.0 667.9 -736.6 383.7677.77 776.04.36 52" 3" 10.889 N 103" 35" 52.168 W 11.700.0 90.00 359.64 10.865.0 787.9 -736.8 383.7677.77 764.043.29 32" 3" 13.889 N 103" 35" 52.165 W 11.800.0 90.00 359.64 10.865.0 1607.9 -738.7 384.4677.7 7764.041.76 32" 3" 13.890 N 103" 35" 52.165 W 12.000.0 90.00 359.64 10.865.0 1.607.9 -738.7 384.3677.5 7744.00.11 32" 3" 15.876 N 103" 35" 52.165 W 12.000.0 90.00 359.64 10.865.0 1.467.9 -748.7 384.4677.4 7764.032.8 32" 3" 10.786 N 103" 35" 52.164 W 12.000.0 90.00 359.64 10.865.0 1.467.9 -744.0 384.4677.4 764.038.00 32" 3" 2" 17.786 N 103" 35" 52.163 W										
11,500.0 90.00 356.64 10,865.0 667.9 -734.9 383,767.78 764.043.62 32' 3' 10,860 N 103' 36' 52,167 W 11,700.0 90.00 356.64 10,865.0 767.9 -736.2 333,967.77 764.043.62 32' 3' 13,83 N 103' 36' 52,167 W 11,900.0 90.00 356.64 10,865.0 967.9 -737.5 344.167.76 764.041 76 32' 3' 13,83 N 103' 36' 52,166 W 12,000.0 90.00 356.64 10,865.0 1.167.9 -737.5 344.467.75 764.041 76 32' 3' 14,828 N 103' 36' 52,166 W 12,200.0 90.00 356.64 10,865.0 1.167.9 -738.7 344.467.73 764.038.83 32' 3' 17.76 N 103' 36' 52,165 W 12,200.0 90.00 356.64 10,865.0 1.367.9 -740.0 344.567.74 764.038.83 32' 3' 17.76 N 103' 36' 52,165 W 12,500.0 90.00 356.64 10,865.0 1.667.9 -741.2 344.667.73 764.038.63 32' 3' 2.757 N 103' 36' 52,165 W 103' 36' 52,162								,		
11,600.0 90,00 356,64 10,865.0 667.9 -735.6 333,887.78 776,4043.65 322*3'14,856.N 103*36'52,167 W 11,800.0 90,00 356.64 10,865.0 667.9 -736.8 384,067.77 776,4042.39 32*3'12,848.N 103*36'52,165 W 11,800.0 90,00 356.64 10,865.0 967.9 -737.5 384,167.77 764,041.14 32*3'16,807.N 103*36'52,165 W 12,200.0 90.00 356.64 10,865.0 1,67.9 -738.7 384,457.75 764,041.14 32*3'17.79 106*007.N 103*36'52,165 W 12,200.0 90.00 356.64 10,865.0 1,267.9 -741.0 384,457.7 764,043.60 32*3'17.79 103*36'52,165 W 12,200.0 90.00 356.64 10,865.0 1,67.9 -741.2 384,677.7 764,038.00 32*3'17.977.8 103*36'52,165 W 12,600.0 90.00 356.64 10,865.0 1,67.9 -741.2 384,677.7 764,038.00 32*3'3'1,775.7 1074,038.60 32*3'3'1,757.8										
11,700.0 90.00 356.64 10,865.0 767.9 -736.2 333,967.77 776.404.30.2 32"3"12,846.N 103"36"52,165 W 11,900.0 90.00 356.64 10,865.0 967.9 -737.5 384,167.76 7764,041 76 32"3"13,838.N 103"36"52.165 W 12,000.0 90.00 356.64 10,865.0 1.067.9 -738.1 384,267.75 7764,041 14 32"3"16,807 N 103"36"52.165 W 12,000.0 90.00 356.64 10,865.0 1.267.9 -738.3 384,467.74 764.039.88 32"3"17.76 N 103"36"52.165 W 12,000.0 90.00 356.64 10,865.0 1.667.9 -741.6 384,667.73 764.038.63 32"3"17.76 N 103"36"52.163 W 12,600.0 90.00 356.64 10,865.0 1.667.9 -741.9 384,667.73 764.038.63 32"3"17.76 N 103"36"52.163 W 12,600.0 90.00 356.64 10,865.0 1.667.9 -744.1 385.067.71 764.038.61 32"3"2"2"37.87 N 103"36"52.163 W 12,800.0										
11.800.0 90.00 359.64 10.865.0 967.9 -736.8 384.067.77 764.041.76 23° 14.382.8 10.3° 36° 52.166 W 12,000.0 90.00 359.64 10.865.0 1.067.9 -738.1 384.267.75 764.041.14 23° 2° 16.807 N 103° 36° 52.165 W 12,200.0 90.00 359.64 10.865.0 1.267.9 -738.3 384.467.74 764.041.14 23° 2° 16.807 N 103° 36° 52.165 W 12,200.0 90.00 359.64 10.865.0 1.267.9 -740.0 384.667.73 764.038.0 22° 3° 17.76 N 103° 36° 52.165 W 12,400.0 90.00 359.64 10.865.0 1.467.9 -741.0 384.867.72 764.038.0 22° 3° 2.745 N 103° 36° 52.162 W 12,600.0 90.00 359.64 10.865.0 1.767.9 -741.2 384.867.72 764.038.74 23° 2.274.81 103° 36° 52.162 W 12,000.0 90.00 359.64 10.865.0 1.867.9 -743.7 385.967.71 764.038.6 23° 2.274.81 103° 36° 52.162 W 1										
1)9000 9000 359.64 10,865.0 967.9 -737.5 384,167.76 764,041.76 32° 3° 14.228 N 103° 36° 52.166 W 12,0000 90.00 359.64 10,865.0 1.167.9 -739.7 384,367.75 764,040.51 32° 3° 16.807 N 103° 36° 52.166 W 12,2000 90.00 359.64 10,865.0 1.167.9 -739.3 384,467.74 764,040.51 32° 3° 17.796 N 103° 36° 52.164 W 12,4000 90.00 359.64 10,865.0 1.467.9 -741.0 384,467.73 764,038.83 32° 3° 17.796 N 103° 36° 52.164 W 12,600.0 90.00 359.64 10,865.0 1.667.9 -741.2 384,867.72 764,035.13 22° 3° 27.754 N 103° 36° 52.164 W 12,600.0 90.00 359.64 10,865.0 1.867.9 -741.9 384,867.72 764,035.12 22° 32.748 N 103° 36° 52.164 W 12,600.0 90.00 359.64 10,865.0 1.867.9 -744.3 385,867.70 764,033.46 22° 32.748 N 103° 36° 52.164 W 13,000.0										
12,000.0 90.00 356.64 10,665.0 1,067.9 -738.1 384,267.75 764,041.14 32° 3° 16.807 N 103° 36° 52.165 W 12,200.0 90.00 359.64 10,865.0 1,267.9 -739.3 384,467.74 764,039.88 32° 3° 16.76 N 103° 36° 52.165 W 12,200.0 90.00 359.64 10,865.0 1,467.9 -740.0 384,667.73 764,038.03 32° 3° 16.76 N 103° 36° 52.164 W 12,600.0 90.00 359.64 10,865.0 1,667.9 -741.2 384,767.73 764,038.03 32° 3° 12.756 N 103° 36° 52.163 W 12,700.0 90.00 359.64 10,865.0 1,667.9 -741.2 384,667.77 764,036.74 32° 3° 2.757 N 103° 36° 52.163 W 12,000.0 90.00 359.64 10,865.0 2,667.9 -743.1 385,167.71 764,035.49 32° 3° 2.731 N 103° 36° 52.163 W 13,000.0 90.00 359.64 10,865.0 2,667.9 -743.4 385,167.70 764,035.49 32° 3° 2.6702 N 103° 36° 52.161 W 103° 36°										
12,100.0 90.00 356.64 10,865.0 1,167.9 -738.7 384,467.74 764,003.88 32° 3° 16.807 N 103° 36° 52.165 W 12,200.0 90.00 356.64 10,865.0 1,467.9 -740.0 384,667.74 764,038.63 32° 3° 17.756 N 103° 36° 52.164 W 12,400.0 90.00 356.64 10,865.0 1,467.9 -740.6 384,667.73 764,038.63 32° 3° 17.75 N 103° 36° 52.164 W 12,600.0 90.00 356.64 10,865.0 1,667.9 -741.2 384,867.72 764,036.74 32° 3° 22.764 N 103° 36° 52.163 W 12,000.0 90.00 356.64 10,865.0 1,667.9 -743.1 385.067.71 764,036.74 32° 3° 22.764 N 103° 36° 52.162 W 12,900.0 90.00 356.64 10,865.0 1,667.9 -743.7 385.067.71 764,036.12 32° 3° 2.770 N 103° 36° 52.161 W 13,000.0 90.00 356.64 10,865.0 2,667.9 -744.4 385.267.70 764,034.63 32° 3° 2.670 N 103° 36° 52.161 W										
12,200.0 90.00 356.64 10,865.0 1,267.9 -739.3 384.467.74 764.039.26 32° 3° 17.76 N 103° 36° 52.164 W 12,400.0 90.00 359.64 10,865.0 1,467.9 -740.6 384.667.73 764.038.63 32° 3° 18.776 N 103° 36° 52.164 W 12,500.0 90.00 359.64 10,865.0 1,667.9 -741.2 384.667.73 764.038.63 32° 3° 17.76 N 103° 36° 52.163 W 12,600.0 90.00 359.64 10,865.0 1,667.9 -742.5 384.967.72 764.036.74 32° 3° 27.764 N 103° 36° 52.162 W 12,800.0 90.00 359.64 10,865.0 1,667.9 -743.1 385.067.71 764.035.48 32° 3° 2.773 N 103° 36° 52.162 W 13,000.0 90.00 359.64 10,865.0 2,667.9 -744.2 385.667.70 764.034.86 32° 3° 2.769 N 103° 36° 52.161 W 13,000.0 90.00 359.64 10,865.0 2,667.9 -744.4 385.667.69 764.032.89 32° 3° 2.769 N 103° 36° 52.169 W 103° 36° 5										
12,300.0 90.00 359.64 10,865.0 1,367.9 -740.0 384,667.73 764,038.63 32" 3' 18,765 N 103" 36" 52.164 W 12,500.0 90.00 359.64 10,865.0 1,667.9 -741.2 384,667.73 764,038.63 32" 3' 19.756 N 103" 36" 52.163 W 12,600.0 90.00 359.64 10,865.0 1,667.9 -741.2 384,667.72 764,037.0 72" 3' 22.724 N 103" 36" 52.162 W 12,800.0 90.00 359.64 10,865.0 1,867.9 -743.1 385.167.71 764,035.49 32" 3' 22.743 N 103" 36" 52.162 W 13,000.0 90.00 359.64 10,865.0 2,067.9 -744.4 385.667.70 764,034.86 32" 3' 26.713 N 103" 36" 52.161 W 13,000.0 90.00 359.64 10,865.0 2,267.9 -744.6 385.667.70 764,034.23 32" 3' 26.713 N 103" 36" 52.160 W 13,000.0 90.00 359.64 10,865.0 2,367.9 -746.2 385.667.68 764,032.48 32" 3' 26.702 N 103" 36" 52.150 W							,			
12.500.0 90.00 359.64 10.865.0 1.567.9 -741.2 384,867.72 764,037.37 32" 3' 20.765 N 103" 36" 52.163 W 12.600.0 90.00 359.64 10.865.0 1.767.9 -742.5 384,867.72 764,037.37 32" 3' 21.754 N 103" 36" 52.163 W 12.700.0 90.00 359.64 10.865.0 1.867.9 -743.1 385.067.71 764,036.12 32" 3' 22.724 N 103" 36" 52.162 W 12.800.0 90.00 359.64 10.865.0 2.067.9 -744.4 385.267.70 764,034.86 32" 3' 25.702 N 103" 36" 52.161 W 13.000.0 90.00 359.64 10.865.0 2.267.9 -745.6 385.467.69 764,032.86 32" 3' 26.702 N 103" 36" 52.160 W 13.300.0 90.00 359.64 10.865.0 2.467.9 -745.2 385.667.68 764,032.86 32" 3' 26.702 N 103" 36" 52.159 W 13.400.0 90.00 359.64 10.865.0 2.467.9 -745.2 385.676.76 764,032.86 32" 3' 26.80 N 103" 36" 52.159 W 13.360.0 90.00 359.64 10.865.0 2.667.9 -744.2 38	12,300.0	90.00	359.64	10,865.0	1,367.9	-740.0	384,567.74	764,039.25	32° 3' 18.786 N	
12.600.0 90.00 359.64 10.865.0 1.667.9 -741.9 384.867.72 764.037.37 32*3*21.754 N 103*36*52.163 W 12.700.0 90.00 359.64 10.865.0 1.867.9 -742.5 384.967.72 764.036.74 32*3*22.744 N 103*36*52.162 W 12.800.0 90.00 359.64 10.865.0 1.967.9 -743.7 385.167.71 764.035.49 32*3*2.73 N 103*36*52.162 W 13.000.0 90.00 359.64 10.865.0 2.167.9 -744.6 385.367.70 764.034.83 32*3*2.73 N 103*36*52.161 W 13.00.0 90.00 359.64 10.865.0 2.267.9 -744.5 385.667.69 764.032.83 32*3*2.6681 N 103*36*52.169 W 13.400.0 90.00 359.64 10.865.0 2.667.9 -744.5 385.677.68 764.032.85 32*3*2.6681 N 103*36*52.169 W 13.600.0 90.00 359.64 10.865.0 2.667.9 -744.5 385.677.67 764.031.09 32*3*3.660 N 103*36*52.159 W 133.600.9 90.00	12,400.0	90.00	359.64	10,865.0	1,467.9	-740.6	384,667.73	764,038.63	32° 3' 19.775 N	103° 36' 52.164 W
12,700.0 90.00 359.64 10,865.0 1,767.9 -742.5 384,667.72 764,036.74 32° 3° 22.741 N 103° 36° 52.162 W 12,800.0 90.00 359.64 10,865.0 1,967.9 -743.1 385,067.71 764,035.49 32° 3° 24.73 N 103° 36° 52.162 W 13,000.0 90.00 359.64 10,865.0 2,067.9 -744.4 385,267.70 764,034.86 32° 3° 27.670.2 N 103° 36° 52.162 W 13,000.0 90.00 359.64 10,865.0 2,267.9 -745.6 385,367.70 764,034.20 32° 3° 27.670.2 N 103° 36° 52.160 W 13,200.0 90.00 359.64 10,865.0 2,267.9 -745.6 385,667.69 764,032.98 32° 3° 28.60 N 103° 36° 52.160 W 13,300.0 90.00 359.64 10,865.0 2,667.9 -744.5 385,667.67 764,031.72 32° 3° 30.660 N 103° 36° 52.158 W 13,600.0 90.00 359.64 10,865.0 2,667.9 -748.1 385,667.67 764,031.72 32° 3° 36.69 N 103° 36° 52.158 W <t< td=""><td>12,500.0</td><td>90.00</td><td>359.64</td><td>10,865.0</td><td>1,567.9</td><td>-741.2</td><td>384,767.73</td><td>764,038.00</td><td>32° 3' 20.765 N</td><td>103° 36' 52.163 W</td></t<>	12,500.0	90.00	359.64	10,865.0	1,567.9	-741.2	384,767.73	764,038.00	32° 3' 20.765 N	103° 36' 52.163 W
12,800.0 90.00 359.64 10,865.0 1,867.9 -743.1 385,067.71 764,036.12 32° 3° 23.733 N 103° 36° 52.162 W 13,000.0 90.00 359.64 10,865.0 2,167.9 -743.7 385,167.71 764,034.86 32° 3° 25.713 N 103° 36° 52.161 W 13,100.0 90.00 359.64 10,865.0 2,267.9 -745.6 385,367.70 764,034.23 32° 3° 27.692 N 103° 36° 52.161 W 13,200.0 90.00 359.64 10,865.0 2,267.9 -745.6 385,567.69 764,033.60 32° 3° 27.692 N 103° 36° 52.160 W 13,400.0 90.00 359.64 10,865.0 2,467.9 -745.1 385,677.67 764,031.09 32° 3° 32.69N N 103° 36° 52.150 W 13,500.0 90.00 359.64 10,865.0 2,667.9 -744.1 385,867.67 764,031.09 32° 3° 32.69N N 103° 36° 52.158 W 13,600.0 90.00 359.64 10,865.0 2,667.9 -744.8 385,867.67 764,031.09 32° 3° 36.29N N 103° 3	12,600.0	90.00	359.64	10,865.0	1,667.9	-741.9	384,867.72	764,037.37	32° 3' 21.754 N	103° 36' 52.163 W
12,900.0 90.00 359.64 10,865.0 1,967.9 -743.7 385,167.71 764,034.86 32" 3' 24.723 N 103" 36' 52.161 W 13,000.0 90.00 359.64 10,865.0 2,667.9 -744.4 385,367.70 764,034.86 32" 3' 25.713 N 103" 36' 52.161 W 13,200.0 90.00 359.64 10,865.0 2,267.9 -745.6 385,676.9 764,033.60 32" 3' 25.702 N 103" 36' 52.161 W 13,300.0 90.00 359.64 10,865.0 2,267.9 -745.6 385,676.8 764,032.95 32" 3' 25.709 N 103" 36' 52.169 W 13,400.0 90.00 359.64 10,865.0 2,667.9 -744.9 385,677.67 764,031.9 32" 3' 31.650 N 103" 36' 52.158 W 13,600.0 90.00 359.64 10,865.0 2,667.9 -744.1 385,867.66 764,031.9 32" 3' 34.618 N 103" 36' 52.158 W 13,000.0 90.00 359.64 10,865.0 2,667.9 -750.6 386,167.65 764,032.48 32" 3' 34.618 N 103" 36' 52.157 W	12,700.0	90.00	359.64	10,865.0	1,767.9		384,967.72	764,036.74	32° 3' 22.744 N	103° 36' 52.162 W
13,0000 90.00 359.64 10,865.0 2,067.9 -744.4 385,267.70 764,034.86 32" 3" 25.713 N 103" 36" 52.161 W 13,100.0 90.00 359.64 10,865.0 2,267.9 -745.0 385,367.70 764,034.23 32" 3" 27.692 N 103" 36" 52.161 W 13,200.0 90.00 359.64 10.865.0 2,267.9 -745.2 385,667.69 764,033.60 32" 3" 27.692 N 103" 36" 52.160 W 13,400.0 90.00 359.64 10.865.0 2,267.9 -744.5 385,667.67 764,031.22 32" 30.660 N 103" 36" 52.159 W 13,600.0 90.00 359.64 10.865.0 2,667.9 -744.1 385,667.66 764,031.09 32" 3" 3.650 N 103" 36" 52.158 W 13,700.0 90.00 359.64 10.865.0 2,667.9 -748.4 386,067.66 764,031.09 32" 3" 3.628 N 103" 36" 52.158 W 13,800.0 90.00 359.64 10.865.0 2,667.9 -750.0 386,167.65 764,028.41 32" 3" 3.628 N 103" 36" 52.157 W 103" 36" 52.										
13,100.0 90.00 359.64 10,865.0 2,167.9 -745.0 385,367.70 764,034.23 32° 3′ 26.702 N 103° 36′ 52.161 W 13,200.0 90.00 359.64 10,865.0 2,267.9 -745.6 385,567.69 764,033.60 32° 3′ 27.62 N 103° 36′ 52.160 W 13,300.0 90.00 359.64 10,865.0 2,367.9 -746.2 385,567.67 764,032.98 32° 3′ 27.62 N 103° 36′ 52.169 W 13,600.0 90.00 359.64 10,865.0 2,667.9 -744.1 385,667.66 764,031.07 32° 3′ 31.650 N 103° 36′ 52.158 W 13,700.0 90.00 359.64 10,865.0 2,867.9 -744.8 385,67.66 764,031.07 32° 3′ 33.62 N 103° 36′ 52.158 W 13,800.0 90.00 359.64 10,865.0 2,867.9 -744.4 386,67.66 764,029.24 32° 3′ 3.62 N 103° 36′ 52.158 W 13,800.0 90.00 359.64 10,865.0 3,67.8 -751.3 386,367.64 764,028.58 32° 3′ 3.65 N N 103° 36′ 52.156 W 14,400.0										
13,200.0 90.00 359.64 10,865.0 2,267.9 -745.6 385,67.69 764,033.60 32° 3' 27.692 N 103° 36' 52.160 W 13,300.0 90.00 359.64 10,865.0 2,367.9 -746.9 385,67.69 764,032.98 32° 3' 27.692 N 103° 36' 52.160 W 13,600.0 90.00 359.64 10,865.0 2,67.9 -746.9 385,67.67 764,031.72 32° 3' 30.660 N 103° 36' 52.169 W 13,600.0 90.00 359.64 10,865.0 2,667.9 -744.8 385,67.67 764,031.72 32° 3' 30.660 N 103° 36' 52.158 W 13,700.0 90.00 359.64 10,865.0 2,867.9 -744.8 386,067.66 764,029.84 32° 3' 36.69 N 103° 36' 52.158 W 13,900.0 90.00 359.64 10,865.0 3,067.9 -750.6 386,267.65 764,029.84 32° 3' 35.69 N 103° 36' 52.156 W 14,000.0 90.00 359.64 10,865.0 3,267.8 -751.3 386,367.64 764,022.79 32° 3' 35.69 N 103° 36' 52.156 W 14,300.0										
13,300.0 90.00 359.64 10,865.0 2,367.9 -746.2 385,567.69 764,032.98 32° 3' 28.681 N 103° 36' 52.160 W 13,400.0 90.00 359.64 10,865.0 2,467.9 -746.9 385,677.67 764,032.98 32° 3' 28.661 N 103° 36' 52.159 W 13,500.0 90.00 359.64 10,865.0 2,667.9 -748.1 385,677.67 764,031.09 32° 3' 30.660 N 103° 36' 52.158 W 13,700.0 90.00 359.64 10,865.0 2,867.9 -748.1 385,677.66 764,031.09 32° 3' 36.508 N 103° 36' 52.158 W 13,800.0 90.00 359.64 10,865.0 2,867.9 -749.4 366.67.66 764,029.41 32° 3' 36.508 N 103° 36' 52.157 W 14,000.0 90.00 359.64 10,865.0 3,067.9 -750.0 386,167.65 764,028.58 32° 3' 3.5608 N 103° 36' 52.156 W 14,200.0 90.00 359.64 10,865.0 3,267.8 -751.9 386,367.63 764,027.33 32° 3' 3.567 N 103° 36' 52.156 W										
13,400.0 90.00 359.64 10,865.0 2,467.9 -746.9 385,667.68 764,032.35 32° 3' 29.671 N 103° 36' 52.159 W 13,500.0 90.00 359.64 10,865.0 2,667.9 -747.5 385,767.67 764,031.72 32° 3' 30,660 N 103° 36' 52.158 W 13,700.0 90.00 359.64 10,865.0 2,767.9 -748.8 385,967.66 764,030.47 32° 3' 31,650 N 103° 36' 52.158 W 13,900.0 90.00 359.64 10,865.0 2,867.9 -748.8 385,967.66 764,030.47 32° 3' 33,620 N 103° 36' 52.158 W 13,900.0 90.00 359.64 10,865.0 2,867.9 -740.4 386,267.65 764,028.8 32° 3' 36.608 N 103° 36' 52.157 W 14,000.0 90.00 359.64 10,865.0 3,067.9 -750.6 386,267.65 764,027.33 32° 3' 35.608 N 103° 36' 52.157 W 14,000.0 90.00 359.64 10,865.0 3,67.8 -751.3 386,67.63 764,027.33 32° 3' 35.678 N 103° 36' 52.155 W										
13,500.0 90.00 359.64 10,865.0 2,567.9 -747.5 385,767.67 764,031.72 32° 3' 30.660 N 103° 36' 52.159 W 13,600.0 90.00 359.64 10,865.0 2,667.9 -748.8 385,867.67 764,031.09 32° 3' 30.660 N 103° 36' 52.158 W 13,700.0 90.00 359.64 10,865.0 2,667.9 -748.8 385,967.66 764,030.47 32° 3' 33.629 N 103° 36' 52.158 W 13,900.0 90.00 359.64 10,865.0 2,967.9 -750.0 386,167.65 764,029.84 32° 3' 35.608 N 103° 36' 52.157 W 14,000.0 90.00 359.64 10,865.0 3,167.9 -751.3 386,367.64 764,027.53 32° 3' 35.608 N 103° 36' 52.156 W 14,200.0 90.00 359.64 10,865.0 3,267.8 -751.9 386,67.63 764,027.33 32° 3' 35.677 N 103° 36' 52.156 W 14,400.0 90.00 359.64 10,865.0 3,67.8 -751.2 386,67.62 764,027.33 32° 3' 35.66N N 103° 36' 52.155 W										
13,600.0 90.00 359.64 10,865.0 2,667.9 -748.1 385,867.67 764,031.09 32° 3' 31.650 N 103° 36' 52.158 W 13,700.0 90.00 359.64 10,865.0 2,767.9 -748.8 385,967.66 764,030.47 32° 3' 32.639 N 103° 36' 52.158 W 13,800.0 90.00 359.64 10,865.0 2,867.9 -749.4 386,067.66 764,029.84 32° 3' 33.629 N 103° 36' 52.158 W 13,900.0 90.00 359.64 10,865.0 2,967.9 -750.6 386,167.65 764,029.84 32° 3' 36.598 N 103° 36' 52.157 W 14,000.0 90.00 359.64 10,865.0 3,167.9 -751.3 386,367.64 764,027.93 32° 3' 36.598 N 103° 36' 52.156 W 14,200.0 90.00 359.64 10,865.0 3,267.8 -751.9 386,467.63 764,027.93 32° 3' 36.598 N 103° 36' 52.155 W 14,400.0 90.00 359.64 10,865.0 3,667.8 -753.2 386,676.62 764,026.70 32° 3' 36.56N N 103° 36' 52.155 W <tr< td=""><td></td><td></td><td></td><td></td><td></td><td></td><td></td><td></td><td></td><td></td></tr<>										
13,700.0 90.00 359.64 10,865.0 2,767.9 -748.8 385,967.66 764,030.47 32° 3' 32.639 N 103° 36' 52.158 W 13,800.0 90.00 359.64 10,865.0 2,867.9 -749.4 386,067.66 764,029.84 32° 3' 32.639 N 103° 36' 52.158 W 13,900.0 90.00 359.64 10,865.0 2,967.9 -750.0 386,167.65 764,029.84 32° 3' 36.598 N 103° 36' 52.157 W 14,000.0 90.00 359.64 10,865.0 3,067.9 -751.3 386,367.64 764,027.95 32° 3' 36.598 N 103° 36' 52.156 W 14,200.0 90.00 359.64 10,865.0 3,267.8 -751.9 386,667.63 764,027.03 32° 3' 36.598 N 103° 36' 52.156 W 14,400.0 90.00 359.64 10,865.0 3,267.8 -752.5 386,667.63 764,026.07 32° 3' 30.566 N 103° 36' 52.155 W 14,400.0 90.00 359.64 10,865.0 3,667.8 -753.8 386,67.62 764,025.44 32° 3' 40.566 N 103° 36' 52.155 W 14,500.0 90.00 359.64 10,865.0 3,667.8 -755.										
13,800.0 90.00 359.64 10,865.0 2,867.9 -749.4 386,067.66 764,029.84 32° 3' 33.629 N 103° 36' 52.158 W 13,900.0 90.00 359.64 10,865.0 2,967.9 -750.0 386,167.65 764,029.21 32° 3' 33.629 N 103° 36' 52.157 W 14,000.0 90.00 359.64 10,865.0 3,067.9 -750.6 386,267.64 764,027.95 32° 3' 36.598 N 103° 36' 52.156 W 14,200.0 90.00 359.64 10,865.0 3,267.8 -751.9 386,467.64 764,027.03 32° 3' 36.598 N 103° 36' 52.156 W 14,200.0 90.00 359.64 10,865.0 3,267.8 -752.2 386,567.63 764,026.70 32° 3' 39.566 N 103° 36' 52.155 W 14,400.0 90.00 359.64 10,865.0 3,667.8 -753.2 386,67.62 764,025.44 32° 3' 40.556 N 103° 36' 52.154 W 14,500.0 90.00 359.64 10,865.0 3,677.8 -755.0 386,67.61 764,024.42 32° 3' 41.545 N 103° 36' 52.154 W										
13,900.0 90.00 359.64 10,865.0 2,967.9 -750.0 386,167.65 764,029.21 32° 3' 34.618 N 103° 36' 52.157 W 14,000.0 90.00 359.64 10,865.0 3,067.9 -750.6 386,267.65 764,028.58 32° 3' 35.608 N 103° 36' 52.157 W 14,100.0 90.00 359.64 10,865.0 3,167.9 -751.3 386,367.64 764,027.33 32° 3' 35.608 N 103° 36' 52.156 W 14,200.0 90.00 359.64 10,865.0 3,267.8 -751.9 386,667.63 764,027.03 32° 3' 35.608 N 103° 36' 52.156 W 14,400.0 90.00 359.64 10,865.0 3,367.8 -753.2 386,667.63 764,026.70 32° 3' 39.566 N 103° 36' 52.155 W 14,500.0 90.00 359.64 10,865.0 3,667.8 -753.2 386,667.62 764,025.44 32° 3' 40.556 N 103° 36' 52.155 W 14,600.0 90.00 359.64 10,865.0 3,667.8 -755.0 386,667.61 764,024.82 32° 3' 41.545 N 103° 36' 52.154 W 14,600.0 90.00 359.64 10,865.0 3,667.8 -755										
14,000.0 90.00 359.64 10,865.0 3,067.9 -750.6 386,267.65 764,028.58 32° 3' 35.608 N 103° 36' 52.157 W 14,100.0 90.00 359.64 10,865.0 3,167.9 -751.3 386,367.64 764,027.95 32° 3' 36.598 N 103° 36' 52.156 W 14,200.0 90.00 359.64 10,865.0 3,267.8 -751.9 386,467.64 764,027.03 32° 3' 38.577 N 103° 36' 52.156 W 14,300.0 90.00 359.64 10,865.0 3,467.8 -753.2 386,677.63 764,026.70 32° 3' 39.566 N 103° 36' 52.155 W 14,600.0 90.00 359.64 10,865.0 3,667.8 -753.8 386,767.62 764,025.44 32° 3' 41.545 N 103° 36' 52.154 W 14,600.0 90.00 359.64 10,865.0 3,667.8 -753.8 386,67.61 764,024.82 32° 3' 43.524 N 103° 36' 52.154 W 14,600.0 90.00 359.64 10,865.0 3,667.8 -755.0 386,967.61 764,024.82 32° 3' 43.524 N 103° 36' 52.154 W										
14,200.0 90.00 359.64 10,865.0 3,267.8 -751.9 386,467.64 764,027.33 32° 3' 37.587 N 103° 36' 52.156 W 14,300.0 90.00 359.64 10,865.0 3,367.8 -752.5 386,667.63 764,026.70 32° 3' 37.587 N 103° 36' 52.155 W 14,400.0 90.00 359.64 10,865.0 3,467.8 -753.2 386,677.62 764,026.07 32° 3' 30.566 N 103° 36' 52.155 W 14,500.0 90.00 359.64 10,865.0 3,667.8 -753.8 386,767.62 764,024.82 32° 3' 41.545 N 103° 36' 52.154 W 14,600.0 90.00 359.64 10,865.0 3,667.8 -755.0 386,967.61 764,024.82 32° 3' 41.545 N 103° 36' 52.154 W 14,700.0 90.00 359.64 10,865.0 3,667.8 -755.0 386,967.61 764,024.19 32° 3' 41.545 N 103° 36' 52.153 W 14,900.0 90.00 359.64 10,865.0 3,967.8 -756.3 387,167.60 764,022.93 32° 3' 44.514 N 103° 36' 52.153 W 103° 36' 52.152 W 15,000.0 90.00 359.64 10,865.0			359.64							
14,300.0 90.00 359.64 10,865.0 3,367.8 -752.5 386,567.63 764,026.70 32° 3' 38.577 N 103° 36' 52.155 W 14,400.0 90.00 359.64 10,865.0 3,467.8 -753.2 386,667.63 764,026.07 32° 3' 39.566 N 103° 36' 52.155 W 14,500.0 90.00 359.64 10,865.0 3,667.8 -753.8 386,767.62 764,025.44 32° 3' 40.556 N 103° 36' 52.154 W 14,600.0 90.00 359.64 10,865.0 3,667.8 -755.0 386,967.61 764,024.82 32° 3' 42.535 N 103° 36' 52.154 W 14,700.0 90.00 359.64 10,865.0 3,767.8 -755.0 386,967.61 764,024.19 32° 3' 42.535 N 103° 36' 52.153 W 14,900.0 90.00 359.64 10,865.0 3,867.8 -755.7 387,067.61 764,022.93 32° 3' 45.514 N 103° 36' 52.153 W 14,900.0 90.00 359.64 10,865.0 4,067.8 -756.9 387,167.60 764,022.93 32° 3' 45.503 N 103° 36' 52.152 W <tr< td=""><td>14,100.0</td><td>90.00</td><td>359.64</td><td>10,865.0</td><td>3,167.9</td><td>-751.3</td><td>386,367.64</td><td>764,027.95</td><td>32° 3' 36.598 N</td><td>103° 36' 52.156 W</td></tr<>	14,100.0	90.00	359.64	10,865.0	3,167.9	-751.3	386,367.64	764,027.95	32° 3' 36.598 N	103° 36' 52.156 W
14,400.0 90.00 359.64 10,865.0 3,467.8 -753.2 386,667.63 764,026.07 32° 3' 39.566 N 103° 36' 52.155 W 14,500.0 90.00 359.64 10,865.0 3,567.8 -753.8 386,767.62 764,025.44 32° 3' 40.556 N 103° 36' 52.154 W 14,600.0 90.00 359.64 10,865.0 3,667.8 -754.4 386,867.62 764,024.82 32° 3' 41.545 N 103° 36' 52.154 W 14,700.0 90.00 359.64 10,865.0 3,767.8 -755.0 386,967.61 764,024.19 32° 3' 42.535 N 103° 36' 52.153 W 14,800.0 90.00 359.64 10,865.0 3,867.8 -756.3 387,167.60 764,022.93 32° 3' 44.514 N 103° 36' 52.153 W 14,900.0 90.00 359.64 10,865.0 4,067.8 -756.9 387,267.59 764,022.93 32° 3' 44.514 N 103° 36' 52.152 W 15,000.0 90.00 359.64 10,865.0 4,167.8 -756.2 387,467.58 764,021.05 32° 3' 46.493 N 103° 36' 52.151 W <tr< td=""><td>14,200.0</td><td>90.00</td><td>359.64</td><td>10,865.0</td><td>3,267.8</td><td>-751.9</td><td>386,467.64</td><td>764,027.33</td><td>32° 3' 37.587 N</td><td>103° 36' 52.156 W</td></tr<>	14,200.0	90.00	359.64	10,865.0	3,267.8	-751.9	386,467.64	764,027.33	32° 3' 37.587 N	103° 36' 52.156 W
14,500.0 90.00 359.64 10,865.0 3,567.8 -753.8 386,767.62 764,025.44 32° 3' 40.556 N 103° 36' 52.154 W 14,600.0 90.00 359.64 10,865.0 3,667.8 -754.4 386,867.62 764,024.82 32° 3' 41.545 N 103° 36' 52.154 W 14,700.0 90.00 359.64 10,865.0 3,767.8 -755.0 386,967.61 764,024.82 32° 3' 42.535 N 103° 36' 52.154 W 14,800.0 90.00 359.64 10,865.0 3,867.8 -755.7 387,067.61 764,022.93 32° 3' 42.535 N 103° 36' 52.153 W 14,900.0 90.00 359.64 10,865.0 3,967.8 -756.3 387,167.60 764,022.93 32° 3' 44.514 N 103° 36' 52.153 W 15,000.0 90.00 359.64 10,865.0 4,067.8 -757.5 387,367.59 764,022.31 32° 3' 45.503 N 103° 36' 52.152 W 15,000.0 90.00 359.64 10,865.0 4,167.8 -758.2 387,467.58 764,021.05 32° 3' 40.493 N 103° 36' 52.151 W <tr< td=""><td>14,300.0</td><td>90.00</td><td>359.64</td><td>10,865.0</td><td>3,367.8</td><td>-752.5</td><td>386,567.63</td><td>764,026.70</td><td>32° 3' 38.577 N</td><td>103° 36' 52.155 W</td></tr<>	14,300.0	90.00	359.64	10,865.0	3,367.8	-752.5	386,567.63	764,026.70	32° 3' 38.577 N	103° 36' 52.155 W
14,600.0 90.00 359.64 10,865.0 3,667.8 -754.4 386,867.62 764,024.82 32° 3' 41.545 N 103° 36' 52.154 W 14,700.0 90.00 359.64 10,865.0 3,767.8 -755.0 386,967.61 764,024.19 32° 3' 42.535 N 103° 36' 52.154 W 14,800.0 90.00 359.64 10,865.0 3,867.8 -755.7 387,067.61 764,024.19 32° 3' 43.524 N 103° 36' 52.153 W 14,900.0 90.00 359.64 10,865.0 3,967.8 -756.3 387,167.60 764,022.93 32° 3' 45.503 N 103° 36' 52.153 W 15,000.0 90.00 359.64 10,865.0 4,067.8 -756.9 387,267.59 764,022.31 32° 3' 45.503 N 103° 36' 52.152 W 15,000.0 90.00 359.64 10,865.0 4,167.8 -757.5 387,367.59 764,021.05 32° 3' 46.493 N 103° 36' 52.152 W 15,200.0 90.00 359.64 10,865.0 4,267.8 -758.2 387,467.58 764,021.05 32° 3' 47.483 N 103° 36' 52.151 W <tr< td=""><td>14,400.0</td><td>90.00</td><td>359.64</td><td>10,865.0</td><td>3,467.8</td><td></td><td>386,667.63</td><td>764,026.07</td><td>32° 3' 39.566 N</td><td>103° 36' 52.155 W</td></tr<>	14,400.0	90.00	359.64	10,865.0	3,467.8		386,667.63	764,026.07	32° 3' 39.566 N	103° 36' 52.155 W
14,700.0 90.00 359.64 10,865.0 3,767.8 -755.0 386,967.61 764,024.19 32° 3' 42.535 N 103° 36' 52.154 W 14,800.0 90.00 359.64 10,865.0 3,867.8 -755.7 387,067.61 764,023.56 32° 3' 43.524 N 103° 36' 52.153 W 14,900.0 90.00 359.64 10,865.0 3,967.8 -756.3 387,167.60 764,022.93 32° 3' 44.514 N 103° 36' 52.153 W 15,000.0 90.00 359.64 10,865.0 4,067.8 -756.9 387,267.59 764,022.31 32° 3' 45.503 N 103° 36' 52.152 W 15,100.0 90.00 359.64 10,865.0 4,167.8 -757.5 387,367.59 764,021.05 32° 3' 46.493 N 103° 36' 52.152 W 15,200.0 90.00 359.64 10,865.0 4,267.8 -758.2 387,467.58 764,021.05 32° 3' 47.483 N 103° 36' 52.151 W 15,300.0 90.00 359.64 10,865.0 4,367.8 -758.8 387,567.58 764,021.05 32° 3' 49.462 N 103° 36' 52.150 W <tr< td=""><td></td><td></td><td></td><td></td><td></td><td></td><td>386,767.62</td><td></td><td></td><td></td></tr<>							386,767.62			
14,800.0 90.00 359.64 10,865.0 3,867.8 -755.7 387,067.61 764,023.56 32° 3' 43.524 N 103° 36' 52.153 W 14,900.0 90.00 359.64 10,865.0 3,967.8 -756.3 387,167.60 764,022.93 32° 3' 44.514 N 103° 36' 52.153 W 15,000.0 90.00 359.64 10,865.0 4,067.8 -756.9 387,267.59 764,022.31 32° 3' 45.503 N 103° 36' 52.152 W 15,100.0 90.00 359.64 10,865.0 4,167.8 -757.5 387,367.59 764,021.68 32° 3' 46.493 N 103° 36' 52.152 W 15,200.0 90.00 359.64 10,865.0 4,267.8 -758.2 387,467.58 764,021.05 32° 3' 46.493 N 103° 36' 52.151 W 15,200.0 90.00 359.64 10,865.0 4,367.8 -758.8 387,567.58 764,021.05 32° 3' 48.472 N 103° 36' 52.151 W 15,400.0 90.00 359.64 10,865.0 4,467.8 -759.4 387,667.57 764,019.79 32° 3' 49.462 N 103° 36' 52.150 W <tr< td=""><td></td><td></td><td></td><td></td><td></td><td></td><td></td><td></td><td></td><td></td></tr<>										
14,900.0 90.00 359.64 10,865.0 3,967.8 -756.3 387,167.60 764,022.93 32° 3' 44.514 N 103° 36' 52.153 W 15,000.0 90.00 359.64 10,865.0 4,067.8 -756.9 387,267.59 764,022.31 32° 3' 45.503 N 103° 36' 52.152 W 15,100.0 90.00 359.64 10,865.0 4,167.8 -757.5 387,367.59 764,021.68 32° 3' 45.503 N 103° 36' 52.152 W 15,200.0 90.00 359.64 10,865.0 4,267.8 -757.5 387,367.59 764,021.05 32° 3' 46.493 N 103° 36' 52.152 W 15,200.0 90.00 359.64 10,865.0 4,267.8 -758.2 387,467.58 764,021.05 32° 3' 47.483 N 103° 36' 52.151 W 15,300.0 90.00 359.64 10,865.0 4,367.8 -758.8 387,667.57 764,019.79 32° 3' 48.472 N 103° 36' 52.150 W 15,400.0 90.00 359.64 10,865.0 4,667.8 -760.1 387,767.57 764,019.17 32° 3' 50.451 N 103° 36' 52.150 W <tr< td=""><td></td><td></td><td></td><td></td><td></td><td></td><td></td><td></td><td></td><td></td></tr<>										
15,000.0 90.00 359.64 10,865.0 4,067.8 -756.9 387,267.59 764,022.31 32° 3' 45.503 N 103° 36' 52.152 W 15,100.0 90.00 359.64 10,865.0 4,167.8 -757.5 387,367.59 764,021.68 32° 3' 45.503 N 103° 36' 52.152 W 15,200.0 90.00 359.64 10,865.0 4,267.8 -758.2 387,467.58 764,021.05 32° 3' 46.493 N 103° 36' 52.151 W 15,200.0 90.00 359.64 10,865.0 4,267.8 -758.2 387,467.58 764,021.05 32° 3' 48.472 N 103° 36' 52.151 W 15,300.0 90.00 359.64 10,865.0 4,367.8 -758.8 387,567.58 764,020.42 32° 3' 48.472 N 103° 36' 52.151 W 15,400.0 90.00 359.64 10,865.0 4,467.8 -759.4 387,667.57 764,019.79 32° 3' 49.462 N 103° 36' 52.150 W 15,500.0 90.00 359.64 10,865.0 4,667.8 -760.7 387,867.56 764,019.17 32° 3' 51.441 N 103° 36' 52.150 W <tr< td=""><td></td><td></td><td></td><td></td><td></td><td></td><td></td><td></td><td></td><td></td></tr<>										
15,100.0 90.00 359.64 10,865.0 4,167.8 -757.5 387,367.59 764,021.68 32° 3' 46.493 N 103° 36' 52.152 W 15,200.0 90.00 359.64 10,865.0 4,267.8 -758.2 387,467.58 764,021.05 32° 3' 47.483 N 103° 36' 52.151 W 15,300.0 90.00 359.64 10,865.0 4,367.8 -758.8 387,567.58 764,021.05 32° 3' 47.483 N 103° 36' 52.151 W 15,300.0 90.00 359.64 10,865.0 4,367.8 -758.8 387,567.58 764,020.42 32° 3' 48.472 N 103° 36' 52.151 W 15,400.0 90.00 359.64 10,865.0 4,467.8 -759.4 387,667.57 764,019.79 32° 3' 49.462 N 103° 36' 52.150 W 15,500.0 90.00 359.64 10,865.0 4,667.8 -760.1 387,767.57 764,019.17 32° 3' 50.451 N 103° 36' 52.150 W 15,600.0 90.00 359.64 10,865.0 4,667.8 -760.7 387,867.56 764,018.54 32° 3' 51.441 N 103° 36' 52.150 W <tr< td=""><td></td><td></td><td></td><td></td><td></td><td></td><td></td><td></td><td></td><td></td></tr<>										
15,200.0 90.00 359.64 10,865.0 4,267.8 -758.2 387,467.58 764,021.05 32° 3' 47.483 N 103° 36' 52.151 W 15,300.0 90.00 359.64 10,865.0 4,367.8 -758.8 387,567.58 764,021.05 32° 3' 47.483 N 103° 36' 52.151 W 15,300.0 90.00 359.64 10,865.0 4,367.8 -758.8 387,567.58 764,020.42 32° 3' 48.472 N 103° 36' 52.151 W 15,400.0 90.00 359.64 10,865.0 4,467.8 -759.4 387,667.57 764,019.79 32° 3' 49.462 N 103° 36' 52.150 W 15,500.0 90.00 359.64 10,865.0 4,567.8 -760.1 387,767.57 764,019.17 32° 3' 50.451 N 103° 36' 52.150 W 15,600.0 90.00 359.64 10,865.0 4,667.8 -760.7 387,867.56 764,018.54 32° 3' 51.441 N 103° 36' 52.150 W 15,700.0 90.00 359.64 10,865.0 4,767.8 -761.3 387,967.56 764,017.91 32° 3' 52.430 N 103° 36' 52.149 W <tr< td=""><td></td><td></td><td></td><td></td><td></td><td></td><td></td><td></td><td></td><td></td></tr<>										
15,300.0 90.00 359.64 10,865.0 4,367.8 -758.8 387,567.58 764,020.42 32° 3' 48.472 N 103° 36' 52.151 W 15,400.0 90.00 359.64 10,865.0 4,467.8 -759.4 387,667.57 764,019.79 32° 3' 48.472 N 103° 36' 52.150 W 15,500.0 90.00 359.64 10,865.0 4,667.8 -760.1 387,767.57 764,019.17 32° 3' 50.451 N 103° 36' 52.150 W 15,500.0 90.00 359.64 10,865.0 4,667.8 -760.1 387,767.57 764,019.17 32° 3' 50.451 N 103° 36' 52.150 W 15,600.0 90.00 359.64 10,865.0 4,667.8 -760.7 387,867.56 764,018.54 32° 3' 51.441 N 103° 36' 52.150 W 15,700.0 90.00 359.64 10,865.0 4,767.8 -761.3 387,967.56 764,017.91 32° 3' 52.430 N 103° 36' 52.149 W 15,800.0 90.00 359.64 10,865.0 4,867.8 -761.9 388,067.55 764,017.28 32° 3' 53.420 N 103° 36' 52.149 W <tr< td=""><td></td><td></td><td></td><td></td><td></td><td></td><td></td><td></td><td></td><td></td></tr<>										
15,400.0 90.00 359.64 10,865.0 4,467.8 -759.4 387,667.57 764,019.79 32° 3' 49.462 N 103° 36' 52.150 W 15,500.0 90.00 359.64 10,865.0 4,567.8 -760.1 387,767.57 764,019.17 32° 3' 50.451 N 103° 36' 52.150 W 15,500.0 90.00 359.64 10,865.0 4,667.8 -760.7 387,867.56 764,019.17 32° 3' 50.451 N 103° 36' 52.150 W 15,600.0 90.00 359.64 10,865.0 4,667.8 -760.7 387,867.56 764,018.54 32° 3' 51.441 N 103° 36' 52.150 W 15,700.0 90.00 359.64 10,865.0 4,767.8 -761.3 387,967.56 764,017.91 32° 3' 52.430 N 103° 36' 52.149 W 15,800.0 90.00 359.64 10,865.0 4,867.8 -761.9 388,067.55 764,017.28 32° 3' 53.420 N 103° 36' 52.149 W										
15,500.0 90.00 359.64 10,865.0 4,567.8 -760.1 387,767.57 764,019.17 32° 3' 50.451 N 103° 36' 52.150 W 15,600.0 90.00 359.64 10,865.0 4,667.8 -760.7 387,867.56 764,019.17 32° 3' 50.451 N 103° 36' 52.150 W 15,600.0 90.00 359.64 10,865.0 4,667.8 -760.7 387,867.56 764,018.54 32° 3' 51.441 N 103° 36' 52.150 W 15,700.0 90.00 359.64 10,865.0 4,767.8 -761.3 387,967.56 764,017.91 32° 3' 52.430 N 103° 36' 52.149 W 15,800.0 90.00 359.64 10,865.0 4,867.8 -761.9 388,067.55 764,017.28 32° 3' 53.420 N 103° 36' 52.149 W										
15,600.0 90.00 359.64 10,865.0 4,667.8 -760.7 387,867.56 764,018.54 32° 3' 51.441 N 103° 36' 52.150 W 15,700.0 90.00 359.64 10,865.0 4,767.8 -761.3 387,967.56 764,017.91 32° 3' 52.430 N 103° 36' 52.149 W 15,800.0 90.00 359.64 10,865.0 4,867.8 -761.9 388,067.55 764,017.28 32° 3' 53.420 N 103° 36' 52.149 W										
15,700.0 90.00 359.64 10,865.0 4,767.8 -761.3 387,967.56 764,017.91 32° 3' 52.430 N 103° 36' 52.149 W 15,800.0 90.00 359.64 10,865.0 4,867.8 -761.9 388,067.55 764,017.28 32° 3' 53.420 N 103° 36' 52.149 W										
15,800.0 90.00 359.64 10,865.0 4,867.8 -761.9 388,067.55 764,017.28 32° 3' 53.420 N 103° 36' 52.149 W										
15,900.0 90.00 359.64 10,865.0 4,967.8 -762.6 388,167.55 764.016.66 32° 3' 54.409 N 103° 36' 52.148 W										
	15,900.0	90.00	359.64	10,865.0	4,967.8	-762.6	388,167.55	764,016.66	32° 3' 54.409 N	103° 36' 52.148 W

4/29/2021 2:09:34PM

COMPASS 5000.16 Build 97

Microsoft Planning Report - Geographic

Database: EDM16 Company: BTA Oil Producers, LLC Project: Lea County, NM (NAD 83) Site: Mesa B Well: Mesa B #36H Wellbore: Wellbore #1 Design: Design #1					Local Co-ordinate Reference:Well Mesa B #36HTVD Reference:WELL @ 3230.0usft (Original Well Elev)MD Reference:WELL @ 3230.0usft (Original Well Elev)North Reference:GridSurvey Calculation Method:Minimum Curvature				,
Planned Survey Measured Depth (usft)	Inclination (°)	Azimuth (°)	Vertical Depth (usft)		+E/-W (usft)	Map Northing (usft)	Map Easting (usft)	Latitude	Longitude
15,925.3	90.00	0 359.64	10,865.0	4,993.1	-762.7	388,192.80	764,016.50	32° 3' 54.659 N	103° 36' 52.148 V
Design Targets Target Name - hit/miss targ - Shape	jet Di	p Angle D (°)	lip Dir. TVD (°) (usft)	+N/-S) (usft)	+E/-W (usft)	Northing (usft)	Easting (usft)	Latitude	Longitude
Mesa B #36H BH - plan hits tai - Point		0.00	0.00 10,86	5.0 4,993.1	-762.7	388,192.80	764,016.50) 32° 3' 54.659 N	103° 36' 52.148 V



PECOS DISTRICT DRILLING CONDITIONS OF APPROVAL

OPERATOR'S NAME:	BTA Oil Producers
LEASE NO.:	NMNM160973
WELL NAME & NO.:	MESA B 8115 7 Fed Com 36H
SURFACE HOLE FOOTAGE:	240'/S & 2380'/W
BOTTOM HOLE FOOTAGE	50'/N & 1650'/W
LOCATION:	Section 7, T.26 S., R.33 E., NMP
COUNTY:	Lea County, New Mexico

COA

H2S	O Yes	• No	
Potash	None	Secretary	© R-111-P
Cave/Karst Potential	O Low	Medium	O High
Cave/Karst Potential	Critical		
Variance	O None	Flex Hose	O Other
Wellhead	Conventional	Multibowl	O Both
Other	□4 String Area	Capitan Reef	□ WIPP
Other	Fluid Filled	Cement Squeeze	Pilot Hole
Special Requirements	🗌 Water Disposal	COM	🗆 Unit

A. HYDROGEN SULFIDE

Hydrogen Sulfide (H2S) monitors shall be installed prior to drilling out the surface shoe. If H2S is detected in concentrations greater than 100 ppm, the Hydrogen Sulfide area shall meet Onshore Order 6 requirements, which includes equipment and personnel/public protection items. If Hydrogen Sulfide is encountered, provide measured values and formations to the BLM.

B. CASING

Casing Design:

- 1. The **13-3/8** inch surface casing shall be set at approximately **835** feet (a minimum of **25 feet (Lea County)** into the Rustler Anhydrite and above the salt) and cemented to the surface.
 - a. If cement does not circulate to the surface, the appropriate BLM office shall be notified and a temperature survey utilizing an electronic type temperature survey with surface log readout will be used or a cement bond log shall be run to verify the top of the cement. Temperature survey will be run a minimum of six hours after pumping cement and ideally between 8-10 hours after

Page 1 of 8

completing the cement job.

- b. Wait on cement (WOC) time for a primary cement job will be a minimum of <u>8</u>
 <u>hours</u> or 500 pounds compressive strength, whichever is greater. (This is to include the lead cement)
- c. Wait on cement (WOC) time for a remedial job will be a minimum of 4 hours after bringing cement to surface or 500 pounds compressive strength, whichever is greater.
- d. If cement falls back, remedial cementing will be done prior to drilling out that string.

Intermediate casing must be kept fluid filled to meet BLM minimum collapse requirement.

- 2. The **9-5/8** inch intermediate casing shall be set at approximately **4,705** feet. The minimum required fill of cement behind the **9-5/8** inch intermediate casing is:
 - Cement to surface. If cement does not circulate see B.1.a, c-d above. Wait on cement (WOC) time for a primary cement job is to include the lead cement slurry due to cave/karst or potash.
 - In <u>Medium Cave/Karst Areas</u> if cement does not circulate to surface on the first two casing strings, the cement on the 3rd casing string must come to surface.
- 3. The minimum required fill of cement behind the 5-1/2 inch production casing is:
 - Cement should tie-back at least **200 feet** into previous casing string. Operator shall provide method of verification.

C. PRESSURE CONTROL

- 1. Variance approved to use flex line from BOP to choke manifold. Manufacturer's specification to be readily available. No external damage to flex line. Flex line to be installed as straight as possible (no hard bends).'
- 2. Operator has proposed a multi-bowl wellhead assembly. This assembly will only be tested when installed on the surface casing. Minimum working pressure of the blowout preventer (BOP) and related equipment (BOPE) required for drilling below the surface casing shoe shall be **5000** (**5M**) psi.
 - a. Wellhead shall be installed by manufacturer's representatives, submit documentation with subsequent sundry.
 - b. If the welding is performed by a third party, the manufacturer's representative shall monitor the temperature to verify that it does not exceed the maximum temperature of the seal.

8 PM Approval Date: 12/14/2022

•

- c. Manufacturer representative shall install the test plug for the initial BOP test.
- d. If the cement does not circulate and one inch operations would have been possible with a standard wellhead, the well head shall be cut off, cementing operations performed and another wellhead installed.
- e. Whenever any seal subject to test pressure is broken, all the tests in OOGO2.III.A.2.i must be followed.

D. SPECIAL REQUIREMENT (S)

Communitization Agreement

- The operator will submit a Communitization Agreement to the Carlsbad Field Office, 620 E Greene St. Carlsbad, New Mexico 88220, at least 90 days before the anticipated date of first production from a well subject to a spacing order issued by the New Mexico Oil Conservation Division. The Communitization Agreement will include the signatures of all working interest owners in all Federal and Indian leases subject to the Communitization Agreement (i.e., operating rights owners and lessees of record), or certification that the operator has obtained the written signatures of all such owners and will make those signatures available to the BLM immediately upon request.
- If the operator does not comply with this condition of approval, the BLM may take enforcement actions that include, but are not limited to, those specified in 43 CFR 3163.1.
- In addition, the well sign shall include the surface and bottom hole lease numbers. <u>When the Communitization Agreement number is known, it shall also be on the sign.</u>

BOP Break Testing Variance (Note: For 5M BOP or less)

- BOPE Break Testing is ONLY permitted for 5M BOPE or less.
- BOPE Break Testing is NOT permitted to drilling the production hole section.
- While in transfer between wells, the BOPE shall be secured by the hydraulic carrier or cradle.
- Any well control event while drilling require notification to the BLM Petroleum Engineer prior to the commencement of any BOPE Break Testing operations.
- A full BOPE test is required prior to drilling the first deep intermediate hole section. If any subsequent hole interval is deeper than the first, a full BOPE test will be required.
- The BLM is to be contacted (575-361-2822 Eddy County) (575-393-3612 Lea County) 4 hours prior to BOPE tests.
- As a minimum, a full BOPE test shall be performed at 21-day intervals.
- In the event any repairs or replacement of the BOPE is required, the BOPE shall test as per Onshore Oil and Gas Order No. 2.

Approval Date: 12/14/2022

•

GENERAL REQUIREMENTS

The BLM is to be notified in advance for a representative to witness:

- a. Spudding well (minimum of 24 hours)
- b. Setting and/or Cementing of all casing strings (minimum of 4 hours)
- c. BOPE tests (minimum of 4 hours)
 - Chaves and Roosevelt Counties
 Call the Roswell Field Office, 2909 West Second St., Roswell NM 88201.
 During office hours call (575) 627-0272.
 After office hours call (575)
 - Eddy County

Call the Carlsbad Field Office, 620 East Greene St., Carlsbad, NM 88220, (575) 361-2822

- Lea CountyCall the Hobbs Field Station, 414 West Taylor, Hobbs NM 88240, (575) 393-3612
- 1. Unless the production casing has been run and cemented or the well has been properly plugged, the drilling rig shall not be removed from over the hole without prior approval.
 - a. In the event the operator has proposed to drill multiple wells utilizing a skid/walking rig. Operator shall secure the wellbore on the current well, after installing and testing the wellhead, by installing a blind flange of like pressure rating to the wellhead and a pressure gauge that can be monitored while drilling is performed on the other well(s).
 - b. When the operator proposes to set surface casing with Spudder Rig
 - Notify the BLM when moving in and removing the Spudder Rig.
 - Notify the BLM when moving in the 2nd Rig. Rig to be moved in within 90 days of notification that Spudder Rig has left the location.
 - BOP/BOPE test to be conducted per Onshore Oil and Gas Order No. 2 as soon as 2nd Rig is rigged up on well.
- 2. Floor controls are required for 3M or Greater systems. These controls will be on the rig floor, unobstructed, readily accessible to the driller and will be operational at all times during drilling and/or completion activities. Rig floor is defined as the area immediately around the rotary table; the area immediately above the substructure on which the draw works are located, this does not include the dog house or stairway area.

3. The record of the drilling rate along with the GR/N well log run from TD to surface (horizontal well – vertical portion of hole) shall be submitted to the BLM office as well as all other logs run on the borehole 30 days from completion. If available, a digital copy of the logs is to be submitted in addition to the paper copies. The Rustler top and top and bottom of Salt are to be recorded on the Completion Report.

A. CASING

- 1. Changes to the approved APD casing program need prior approval if the items substituted are of lesser grade or different casing size or are Non-API. The Operator can exchange the components of the proposal with that of superior strength (i.e. changing from J-55 to N-80, or from 36# to 40#). Changes to the approved cement program need prior approval if the altered cement plan has less volume or strength or if the changes are substantial (i.e. Multistage tool, ECP, etc.). The initial wellhead installed on the well will remain on the well with spools used as needed.
- <u>Wait on cement (WOC) for Potash Areas:</u> After cementing but before commencing any tests, the casing string shall stand cemented under pressure until both of the following conditions have been met: 1) cement reaches a minimum compressive strength of 500 psi for all cement blends, 2) until cement has been in place at least <u>24</u> hours. WOC time will be recorded in the driller's log.
- <u>Wait on cement (WOC) for Water Basin:</u> After cementing but before commencing any tests, the casing string shall stand cemented under pressure until both of the following conditions have been met: 1) cement reaches a minimum compressive strength of 500 psi at the shoe, 2) until cement has been in place at least <u>8 hours</u>. WOC time will be recorded in the driller's log. See individual casing strings for details regarding lead cement slurry requirements.
- 4. Provide compressive strengths including hours to reach required 500 pounds compressive strength prior to cementing each casing string. Have well specific cement details onsite prior to pumping the cement for each casing string.
- 5. No pea gravel permitted for remedial or fall back remedial without prior authorization from the BLM engineer.
- 6. On that portion of any well approved for a 5M BOPE system or greater, a pressure integrity test of each casing shoe shall be performed. Formation at the shoe shall be tested to a minimum of the mud weight equivalent anticipated to control the formation pressure to the next casing depth or at total depth of the well. This test shall be performed before drilling more than 20 feet of new hole.
- 7. If hardband drill pipe is rotated inside casing, returns will be monitored for metal. If metal is found in samples, drill pipe will be pulled and rubber protectors which have a larger diameter than the tool joints of the drill pipe will be installed prior to continuing drilling operations.

Page 5 of 8

- 8. Whenever a casing string is cemented in the R-111-P potash area, the NMOCD requirements shall be followed.
- B. PRESSURE CONTROL
- 1. All blowout preventer (BOP) and related equipment (BOPE) shall comply with well control requirements as described in Onshore Oil and Gas Order No. 2 and API RP 53 Sec. 17.
- 2. If a variance is approved for a flexible hose to be installed from the BOP to the choke manifold, the following requirements apply: Check condition of flexible line from BOP to choke manifold, replace if exterior is damaged or if line fails test. Line to be as straight as possible with no hard bends and is to be anchored according to Manufacturer's requirements. The flexible hose can be exchanged with a hose of equal size and equal or greater pressure rating. Anchor requirements, specification sheet and hydrostatic pressure test certification matching the hose in service, to be onsite for review. These documents shall be posted in the company man's trailer and on the rig floor.
- 3. 5M or higher system requires an HCR valve, remote kill line and annular to match. The remote kill line is to be installed prior to testing the system and tested to stack pressure.
- 4. If the operator has proposed a multi-bowl wellhead assembly in the APD. The following requirements must be met:
 - a. Wellhead shall be installed by manufacturer's representatives, submit documentation with subsequent sundry.
 - b. If the welding is performed by a third party, the manufacturer's representative shall monitor the temperature to verify that it does not exceed the maximum temperature of the seal.
 - c. Manufacturer representative shall install the test plug for the initial BOP test.
 - d. Whenever any seal subject to test pressure is broken, all the tests in OOGO2.III.A.2.i must be followed.
 - e. If the cement does not circulate and one inch operations would have been possible with a standard wellhead, the well head shall be cut off, cementing operations performed and another wellhead installed.
- 5. The appropriate BLM office shall be notified a minimum of 4 hours in advance for a representative to witness the tests.
 - a. In a water basin, for all casing strings utilizing slips, these are to be set as soon as the crew and rig are ready and any fallback cement remediation has been done. The casing cut-off and BOP installation can be initiated four hours after installing the slips, which will be approximately six hours after bumping the

Page 6 of 8

plug. For those casing strings not using slips, the minimum wait time before cut-off is eight hours after bumping the plug. BOP/BOPE testing can begin after cut-off or once cement reaches 500 psi compressive strength (including lead when specified), whichever is greater. However, if the float does not hold, cut-off cannot be initiated until cement reaches 500 psi compressive strength (including lead when specified).

- b. In potash areas, for all casing strings utilizing slips, these are to be set as soon as the crew and rig are ready and any fallback cement remediation has been done. For all casing strings, casing cut-off and BOP installation can be initiated at twelve hours after bumping the plug. However, **no tests** shall commence until the cement has had a minimum of 24 hours setup time.
- c. The tests shall be done by an independent service company utilizing a test plug not a cup or J-packer. The operator also has the option of utilizing an independent tester to test without a plug (i.e. against the casing) pursuant to Onshore Order 2 with the pressure not to exceed 70% of the burst rating for the casing. Any test against the casing must meet the WOC time for water basin (8 hours) or potash (24 hours) or 500 pounds compressive strength, whichever is greater, prior to initiating the test (see casing segment as lead cement may be critical item).
- d. The test shall be run on a 5000 psi chart for a 2-3M BOP/BOP, on a 10000 psi chart for a 5M BOP/BOPE and on a 15000 psi chart for a 10M BOP/BOPE. If a linear chart is used, it shall be a one hour chart. A circular chart shall have a maximum 2 hour clock. If a twelve hour or twenty-four hour chart is used, tester shall make a notation that it is run with a two hour clock.
- e. The results of the test shall be reported to the appropriate BLM office.
- f. All tests are required to be recorded on a calibrated test chart. A copy of the BOP/BOPE test chart and a copy of independent service company test will be submitted to the appropriate BLM office.
- g. The BOP/BOPE test shall include a low pressure test from 250 to 300 psi. The test will be held for a minimum of 10 minutes if test is done with a test plug and 30 minutes without a test plug. This test shall be performed prior to the test at full stack pressure.
- h. BOP/BOPE must be tested by an independent service company within 500 feet of the top of the Wolfcamp formation if the time between the setting of the intermediate casing and reaching this depth exceeds 20 days. This test does not exclude the test prior to drilling out the casing shoe as per Onshore Order No. 2.

C. DRILLING MUD

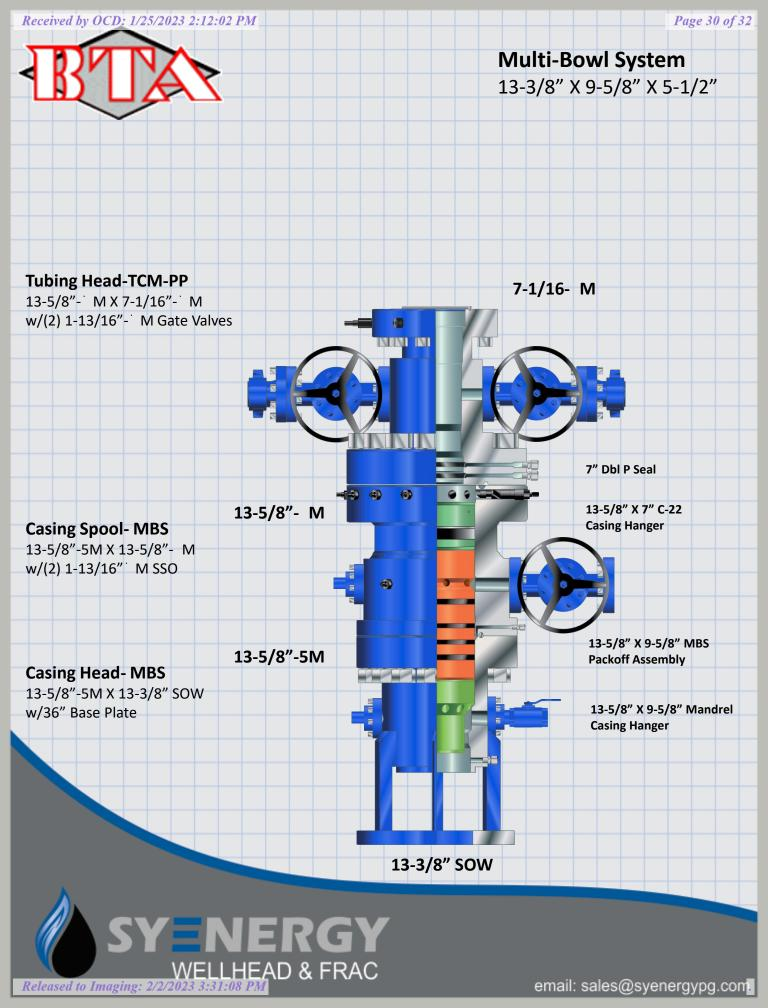
Mud system monitoring equipment, with derrick floor indicators and visual and audio alarms, shall be operating before drilling into the Wolfcamp formation, and shall be used until production casing is run and cemented.

D. WASTE MATERIAL AND FLUIDS

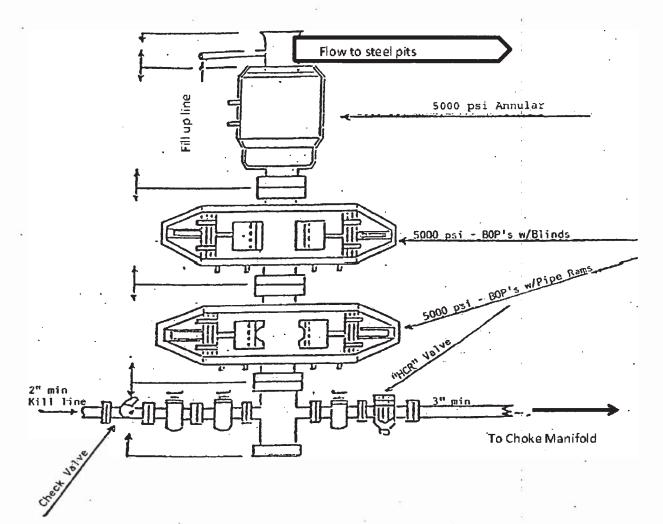
All waste (i.e. drilling fluids, trash, salts, chemicals, sewage, gray water, etc.) created as a result of drilling operations and completion operations shall be safely contained and disposed of properly at a waste disposal facility. No waste material or fluid shall be disposed of on the well location or surrounding area.

Porto-johns and trash containers will be on-location during fracturing operations or any other crew-intensive operations.

OTA08232021



13-5/8" 5,000 PSI BOP



District I 1625 N. French Dr., Hobbs, NM 88240 Phone:(575) 393-6161 Fax:(575) 393-0720 District II

811 S. First St., Artesia, NM 88210 Phone:(575) 748-1283 Fax:(575) 748-9720

District III

1000 Rio Brazos Rd., Aztec, NM 87410 Phone:(505) 334-6178 Fax:(505) 334-6170

District IV

1220 S. St Francis Dr., Santa Fe, NM 87505 Phone: (505) 476-3470 Fax: (505) 476-3462

State of New Mexico Energy, Minerals and Natural Resources Oil Conservation Division 1220 S. St Francis Dr. Santa Fe, NM 87505

CONDITIONS

Operator:	OGRID:
BTA OIL PRODUCERS, LLC	260297
104 S Pecos	Action Number:
Midland, TX 79701	179637
	Action Type:
	[C-101] BLM - Federal/Indian Land Lease (Form 3160-3)

CONDITIONS

Created By	Condition	Condition Date
pkautz	Will require a File As Drilled C-102 and a Directional Survey with the C-104	2/2/2023
pkautz	Once the well is spud, to prevent ground water contamination through whole or partial conduits from the surface, the operator shall drill without interruption through the fresh water zone or zones and shall immediately set in cement the water protection string	2/2/2023
pkautz	Oil base muds are not to be used until fresh water zones are cased and cemented providing isolation from the oil or diesel. This includes synthetic oils. Oil based mud, drilling fluids and solids must be contained in a steel closed loop system	2/2/2023
pkautz	Cement is required to circulate on both surface and intermediate1 strings of casing	2/2/2023

Page 32 of 32

Action 179637