Office	Appropriate District 30	S	State of New	Mexico	0			F	Form C-1831 of
<u>District I</u> – (575) 39		Energy, M	Inerals and I	Natural I	Resources	XXIEL A I	NNO	Revise	d July 18, 2013
1625 N. French Dr. District II – (575) 7-	, Hobbs, NM 88240 748-1283					WELL A	21 NO. 30-0	15-494	41
811 S. First St., Art	tesia, NM 88210		NSERVATI			5. Indicat	e Type of Le	ease	
District III – (505) 3	334-6178 d., Aztec, NM 87410		O South St.				ATE	FEE	
<u>District IV</u> – (505)	476-3460	\$	Santa Fe, NN	A 87505	5	6. State C	il & Gas Lea	ase No.	
1220 S. St. Francis 87505	Dr., Santa Fe, NM								
0,000	SUNDRY NOT	ICES AND REPO	ORTS ON WE	LLS		7. Lease l	Name or Uni	t Agree	ment Name
`	IS FORM FOR PROPO					D		חסבוו	F I O
PROPOSALS.)	ERVOIR. USE "APPLI	CATION FOR PERM	AII" (FORM C-10	II) FOR SC	СН		usher 19/20		Fed Com
1. Type of Wel		Gas Well 🔲 0	Other			8. Well N		1H	
2. Name of Ope						9. OGRII) Number	1474	4
Mewbourne Oi						10 Pool s	nama an Wila		
3. Address of C	operator 'O Hobbs, NM 88	22/1					name or Wild t; Bone Spring/Ta		one Spring
4. Well Location		<u> </u>				North Onagan	t, Done Oping/1	amano, D	one opining
	4	660 feet f	from the Nort	th	line and	70	feet from the	Wes	t _{line}
Unit Le	cttc1								
Section	n 19	11. Elevation		Range		NMPM	<u> </u>	unty	Eddy
		11. Elevation		30' GL	b, K1, OK, eic	•)			
	12. Check A	Appropriate Bo	ox to Indicat	e Natur	re of Notice.	Report or	Other Data	a	
						1			
	NOTICE OF <u>I</u> N					BSEQUEN			
	MEDIAL WORK	PLUG AND A			MEDIAL WOR				CASING
TEMPORARILY		CHANGE PLA			DMMENCE DR		IS.∐ PAI	ND A	
PULL OR ALTE		MULTIPLE CO	OMPL	CA	ASING/CEMEN	IT JOB			
DOWNHOLE C	=								
CLOSED-LOOF OTHER:	2 SYSTEM		П	ТО	THER:				П
	e proposed or comp	leted operations.	(Clearly state			nd give pertin	ent dates, in	cluding	estimated date
	ng any proposed wo								
propose	d completion or rec	completion.							
Mowbourno Oil (Company reguests:	to make the follow	wing obongo to	the origi	inal ADD:				
Mewbourne Oil (Company requests	to make the follow	wing change to	tne origi	inai APD:				
1.) Change well	l name from "Barrel	Crusher 19/20 B	2EH Fed Com	#1H" to "	'Barrel Crushe	r 19/20 Fed (Com #514H.'	' Please	see attached C10
Spud Date:	5/10/202	23	Rig Releas	e Date:		6/4/2023			
·			C						
I hereby certify the	hat the information	above is true and	d complete to t	he best o	f my knowleds	ge and belief.			
<i>y</i> . <i>y</i>			1		J				
	0			С	Engineer			04/2	1/2022
SIGNATURE	Gage O	wen	TITLE				DATE_	U4/Z	1/2023
Trmo ca asi	~ ~ ~		D 11 - 1	deser O	owen@mewl	bourne.com	DIIONE	. 575	-552-6224
Type or print nan For State Use O		, , , O 1	E-mail ad	aress: 9			PHONE	o: <u>070</u>	
ror state use U	<u>тиу</u>								
APPROVED BY	7.		TITLE				DATE		
	pproval (if any):								

District I 1625 N. French Dr., Hobbs, NM 88240 Phone: (575) 393-6161 Fax: (575) 393-0720 District II 811 S. First St., Artesia, NM 88210 Phone: (575) 748-1283 Fax: (575) 748-9720 District III 1000 Rio Brazos Road, Aztec, NM 87410 Phone: (505) 334-6178 Fax: (505) 334-6170 District IV 1220 S. St. Francis Dr., Santa Fe. NM 87505

Phone: (505) 476-3460 Fax: (505) 476-3462

State of New Mexico
Energy, Minerals & Natural Resources Department
OIL CONSERVATION DIVISION
1220 South St. Francis Dr.
Santa Fe, NM 87505

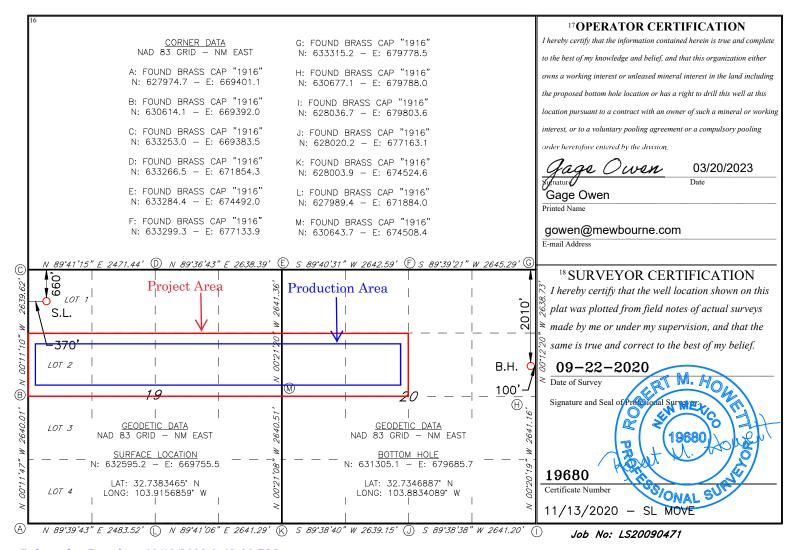
Form C-102 Revised August 1, 2011 Submit one copy to appropriate District Office

■ AMENDED REPORT

WELL LOCATION AND ACREAGE DEDICATION PLAT

¹ API Number 30-015-49441				² Pool Code 56405		North Shugart; Bone Spring				
⁴ Property Code 334792				Barre	ol Crusher	19/20 Fed (Com		⁶ Well Number 514H	
70GRID 1 14744			MEWE	8 Operator Name MEWBOURNE OIL COMPANY					⁹ Elevation 3630'	
	¹⁰ Surface Location									
UL or lot no.	Section	Township	Range	Lot Idn	Feet from the	North/South line	Feet From the	East/We	st line	County
1	19	18S	31E		660	NORTH	370	WES	ST	EDDY
	11 Bottom Hole Location If Different From Surface									
UL or lot no.	Section	Township Range Lot Idn			Feet from the	North/South line	Feet from the	East/We	st line	County
H	20	18S	31E		2010	NORTH	100	EAS	ST	EDDY
12 Dedicated Acres 240	s 13 Joint	or Infill 14 (Consolidation	Code 15 C	Order No.					

No allowable will be assigned to this completion until all interest have been consolidated or a non-standard unit has been approved by the division.



District I 1625 N. French Dr., Hobbs, NM 88240 Phone: (575) 393-6161 Fax: (575) 393-0720 District II 811 S. First St., Artesia, NM 88210 Phone: (575) 748-1283 Fax: (575) 748-9720 District III 1000 Rio Brazos Road, Aztec, NM 87410 Phone: (505) 334-6178 Fax: (505) 334-6170 District IV 1220 S. St. Francis Dr., Santa Fe. NM 87505

Phone: (505) 476-3460 Fax: (505) 476-3462

State of New Mexico
Energy, Minerals & Natural Resources Department
OIL CONSERVATION DIVISION
1220 South St. Francis Dr.
Santa Fe, NM 87505

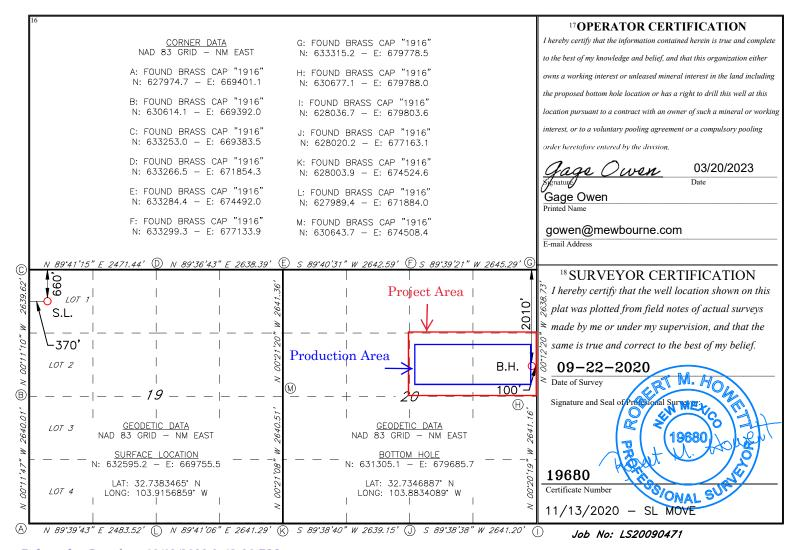
Form C-102 Revised August 1, 2011 Submit one copy to appropriate District Office

☐ AMENDED REPORT

WELL LOCATION AND ACREAGE DEDICATION PLAT

¹ API Number 30-015-49441				² Pool Code 58040		Tamano; Bone Spring					
⁴ Property Co			Barrel	S Property 1 Crusher	Name 19/20 Fed Co	om		⁶ Well Number 514H			
7 OGRID NO. 14744				MEWE	8 Operator Name MEWBOURNE OIL COMPANY					⁹ Elevation 3630'	
	¹⁰ Surface Location										
UL or lot no.	Section	Township	Range	Lot Idn	Feet from the	North/South line	Feet From the	East/We	est line	County	
1	19	18S	31E		660	NORTH	370	WES	ST	EDDY	
	11 Bottom Hole Location If Different From Surface										
UL or lot no.	Section	Township Range Lot Idn			Feet from the	North/South line	Feet from the	East/We	est line	County	
H	20	18S	8S 31E 2010			NORTH	100	EAS	ST	EDDY	
12 Dedicated Acre 80	s 13 Joint	or Infill 14 (Consolidation	Code 15 (Order No.						

No allowable will be assigned to this completion until all interest have been consolidated or a non-standard unit has been approved by the division.



Form 3160-5 (June 2019)

UNITED STATES DEPARTMENT OF THE INTERIOR

|--|

5.	Lease	Serial	No

BURI	EAU OF LAND MANAGEMENT	5. Lease Schai No.			
Do not use this f	OTICES AND REPORTS ON Worm for proposals to drill or to Use Form 3160-3 (APD) for suc	6. If Indian, Allottee or Tribe Name			
abandoned wen.	ose romi oroc-o (Ar b) for suc	лі ріорозаіз.	7 IFIL:: + -F.C.A /A		
	TRIPLICATE - Other instructions on page	/. If Unit of CA/Agree	ement, Name and/or No.		
1. Type of Well			8. Well Name and No.		
Oil Well Gas W	Vell Other				
2. Name of Operator			9. API Well No.		
3a. Address	3b. Phone No.	(include area code)	10. Field and Pool or I	Exploratory Area	
4. Location of Well (Footage, Sec., T.,R	.,M., or Survey Description)		11. Country or Parish,	State	
12. CHE	CK THE APPROPRIATE BOX(ES) TO INI	DICATE NATURE OF NOT	 ΓΙCE, REPORT OR OTH	IER DATA	
TYPE OF SUBMISSION		TYPE OF A	CTION		
Notice of Intent	Acidize Deep	=	oduction (Start/Resume)	Water Shut-Off	
		~ <u>=</u>	clamation	Well Integrity	
Subsequent Report			complete	Other	
Final Abandonment Notice	Change Plans Plug Convert to Injection Plug		nporarily Abandon ter Disposal		
_	peration: Clearly state all pertinent details, in		1	rk and approximate duration thereof. If	
completed. Final Abandonment Not is ready for final inspection.)	ns. If the operation results in a multiple comices must be filed only after all requirements				
14. I hereby certify that the foregoing is	true and correct. Name (Printed/Typed)				
		Title			
Signature	Date				
	THE SPACE FOR FEDI	ERAL OR STATE O	FICE USE		
Approved by					
		Title		Date	
Conditions of approval, if any, are attack certify that the applicant holds legal or e which would entitle the applicant to con-	ned. Approval of this notice does not warrant quitable title to those rights in the subject leaduct operations thereon.	tor			
	3 U.S.C Section 1212, make it a crime for an		illfully to make to any de	partment or agency of the United States	

(Instructions on page 2)

GENERAL INSTRUCTIONS

This form is designed for submitting proposals to perform certain well operations and reports of such operations when completed as indicated on Federal and Indian lands pursuant to applicable Federal law and regulations. Any necessary special instructions concerning the use of this form and the number of copies to be submitted, particularly with regard to local area or regional procedures and practices, are either shown below, will be issued by or may be obtained from the local Federal office.

SPECIFIC INSTRUCTIONS

Item 4 - Locations on Federal or Indian land should be described in accordance with Federal requirements. Consult the local Federal office for specific instructions.

Item 13: Proposals to abandon a well and subsequent reports of abandonment should include such special information as is required by the local Federal office. In addition, such proposals and reports should include reasons for the abandonment; data on any former or present productive zones or other zones with present significant fluid contents not sealed off by cement or otherwise; depths (top and bottom) and method of placement of cement plugs; mud or other material placed below, between and above plugs; amount, size, method of parting of any casing, liner or tubing pulled and the depth to the top of any tubing left in the hole; method of closing top of well and date well site conditioned for final inspection looking for approval of the abandonment. If the proposal will involve **hydraulic fracturing operations**, you must comply with 43 CFR 3162.3-3, including providing information about the protection of usable water. Operators should provide the best available information about all formations containing water and their depths. This information could include data and interpretation of resistivity logs run on nearby wells. Information may also be obtained from state or tribal regulatory agencies and from local BLM offices.

NOTICES

The privacy Act of 1974 and the regulation in 43 CFR 2.48(d) provide that you be furnished the following information in connection with information required by this application.

AUTHORITY: 30 U.S.C. 181 et seq., 351 et seq., 25 U.S.C. 396; 43 CFR 3160.

PRINCIPAL PURPOSE: The information is used to: (1) Evaluate, when appropriate, approve applications, and report completion of subsequent well operations, on a Federal or Indian lease; and (2) document for administrative use, information for the management, disposal and use of National Resource lands and resources, such as: (a) evaluating the equipment and procedures to be used during a proposed subsequent well operation and reviewing the completed well operations for compliance with the approved plan; (b) requesting and granting approval to perform those actions covered by 43 CFR 3162.3-2, 3162.3-3, and 3162.3-4; (c) reporting the beginning or resumption of production, as required by 43 CFR 3162.4-1(c)and (d) analyzing future applications to drill or modify operations in light of data obtained and methods used.

ROUTINE USES: Information from the record and/or the record will be transferred to appropriate Federal, State, local or foreign agencies, when relevant to civil, criminal or regulatory investigations or prosecutions in connection with congressional inquiries or to consumer reporting agencies to facilitate collection of debts owed the Government.

EFFECT OF NOT PROVIDING THE INFORMATION: Filing of this notice and report and disclosure of the information is mandatory for those subsequent well operations specified in 43 CFR 3162.3-2, 3162.3-3, 3162.3-4.

The Paperwork Reduction Act of 1995 requires us to inform you that:

The BLM collects this information to evaluate proposed and/or completed subsequent well operations on Federal or Indian oil and gas leases.

Response to this request is mandatory.

The BLM would like you to know that you do not have to respond to this or any other Federal agency-sponsored information collection unless it displays a currently valid OMB control number.

BURDEN HOURS STATEMENT: Public reporting burden for this form is estimated to average 8 hours per response, including the time for reviewing instructions, gathering and maintaining data, and completing and reviewing the form. Direct comments regarding the burden estimate or any other aspect of this form to U.S. Department of the Interior, Bureau of Land Management (1004-0137), Bureau Information Collection Clearance Officer (WO-630), 1849 C St., N.W., Mail Stop 401 LS, Washington, D.C. 20240

(Form 3160-5, page 2)

Additional Information

Location of Well

0. SHL: LOT 1 / 660 FNL / 370 FWL / TWSP: 18S / RANGE: 31E / SECTION: 19 / LAT: 32.7383465 / LONG: -103.9156859 (TVD: 0 feet, MD: 0 feet)

PPP: SENE / 2010 FNL / 1322 FEL / TWSP: 18S / RANGE: 31E / SECTION: 20 / LAT: 32.7346823 / LONG: -103.8873808 (TVD: 8590 feet, MD: 17601 feet)

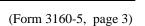
PPP: SWNE / 2010 FNL / 2645 FEL / TWSP: 18S / RANGE: 31E / SECTION: 20 / LAT: 32.7346757 / LONG: -103.8916833 (TVD: 8599 feet, MD: 16278 feet)

PPP: SWNW / 2010 FNL / 0 FWL / TWSP: 18S / RANGE: 31E / SECTION: 20 / LAT: 32.7346619 / LONG: -103.9002582 (TVD: 8616 feet, MD: 13641 feet)

PPP: SWNE / 2010 FNL / 2638 FEL / TWSP: 18S / RANGE: 31E / SECTION: 19 / LAT: 32.7346475 / LONG: -103.9088373 (TVD: 8634 feet, MD: 11003 feet)

PPP: LOT 2 / 2010 FNL / 100 FWL / TWSP: 18S / RANGE: 31E / SECTION: 19 / LAT: 32.7346341 / LONG: -103.9165536 (TVD: 8388 feet, MD: 8542 feet)

BHL: SENE / 2010 FNL / 100 FEL / TWSP: 18S / RANGE: 31E / SECTION: 20 / LAT: 32.7346887 / LONG: -103.8834089 (TVD: 8582 feet, MD: 18823 feet)



District I
1625 N. French Dr., Hobbs, NM 88240
Phone: (575) 393-6161 Fax: (575) 393-0720 District II

811 S. First St., Artesia, NM 88210 Phone:(575) 748-1283 Fax:(575) 748-9720 District III

1000 Rio Brazos Rd., Aztec, NM 87410 Phone:(505) 334-6178 Fax:(505) 334-6170

1220 S. St Francis Dr., Santa Fe, NM 87505 Phone:(505) 476-3470 Fax:(505) 476-3462

State of New Mexico Energy, Minerals and Natural Resources Oil Conservation Division 1220 S. St Francis Dr. **Santa Fe, NM 87505**

CONDITIONS

Action 210292

CONDITIONS

Operator:	OGRID:
MEWBOURNE OIL CO	14744
P.O. Box 5270	Action Number:
Hobbs, NM 88241	210292
	Action Type:
	[C-103] NOI Change of Plans (C-103A)

CONDITIONS

Created By	Condition	Condition Date
ward.rikala	None	10/12/2023