Form 3160-5 (June 2019)

UNITED STATES DEPARTMENT OF THE INTERIOR BUREAU OF LAND MANAGEMENT

FORM APPROVED
OMB No. 1004-0137
Expires: October 31, 202

5.	Lease	Serial	No

BORDITO OF EFFICE WITH VIOLENCE VI			
SUNDRY NOTICES AND REPORTS ON V Do not use this form for proposals to drill or to abandoned well. Use Form 3160-3 (APD) for su	o re-enter an	6. If Indian, Allottee or	Tribe Name
SUBMIT IN TRIPLICATE - Other instructions on page	ge 2	7. If Unit of CA/Agreen	nent, Name and/or No.
1. Type of Well	•	-	
Oil Well Gas Well Other		8. Well Name and No.	
2. Name of Operator		9. API Well No.	
3a. Address 3b. Phone No.	(include area code)	10. Field and Pool or Ex	ploratory Area
4. Location of Well (Footage, Sec., T.,R.,M., or Survey Description)		11. Country or Parish, S	tate
12. CHECK THE APPROPRIATE BOX(ES) TO IN	DICATE NATURE OF NOT	TICE, REPORT OR OTHE	ER DATA
TYPE OF SUBMISSION	TYPE OF AC	CTION	
	raulic Fracturing Rec	duction (Start/Resume)	Water Shut-Off Well Integrity
Subsequent Report		complete nporarily Abandon	Other
		ter Disposal	
completed. Final Abandonment Notices must be filed only after all requiremen is ready for final inspection.)	ts, including reclamation, have	ve been completed and the	e operator has detennined that the site
4. I hereby certify that the foregoing is true and correct. Name (Printed/Typed)	Title		
Signature	Date		
THE SPACE FOR FED	ERAL OR STATE OF	FICE USE	
Approved by			
	Title	Da	ite
Conditions of approval, if any, are attached. Approval of this notice does not warrar certify that the applicant holds legal or equitable title to those rights in the subject leads to which would entitle the applicant to conduct operations thereon.		'	
Title 18 U.S.C Section 1001 and Title 43 U.S.C Section 1212, make it a crime for a uny false, fictitious or fraudulent statements or representations as to any matter with		llfully to make to any depart	artment or agency of the United States

(Instructions on page 2)

GENERAL INSTRUCTIONS

This form is designed for submitting proposals to perform certain well operations and reports of such operations when completed as indicated on Federal and Indian lands pursuant to applicable Federal law and regulations. Any necessary special instructions concerning the use of this form and the number of copies to be submitted, particularly with regard to local area or regional procedures and practices, are either shown below, will be issued by or may be obtained from the local Federal office.

SPECIFIC INSTRUCTIONS

Item 4 - Locations on Federal or Indian land should be described in accordance with Federal requirements. Consult the local Federal office for specific instructions.

Item 13: Proposals to abandon a well and subsequent reports of abandonment should include such special information as is required by the local Federal office. In addition, such proposals and reports should include reasons for the abandonment; data on any former or present productive zones or other zones with present significant fluid contents not sealed off by cement or otherwise; depths (top and bottom) and method of placement of cement plugs; mud or other material placed below, between and above plugs; amount, size, method of parting of any casing, liner or tubing pulled and the depth to the top of any tubing left in the hole; method of closing top of well and date well site conditioned for final inspection looking for approval of the abandonment. If the proposal will involve **hydraulic fracturing operations**, you must comply with 43 CFR 3162.3-3, including providing information about the protection of usable water. Operators should provide the best available information about all formations containing water and their depths. This information could include data and interpretation of resistivity logs run on nearby wells. Information may also be obtained from state or tribal regulatory agencies and from local BLM offices.

NOTICES

The privacy Act of 1974 and the regulation in 43 CFR 2.48(d) provide that you be furnished the following information in connection with information required by this application.

AUTHORITY: 30 U.S.C. 181 et seq., 351 et seq., 25 U.S.C. 396; 43 CFR 3160.

PRINCIPAL PURPOSE: The information is used to: (1) Evaluate, when appropriate, approve applications, and report completion of subsequent well operations, on a Federal or Indian lease; and (2) document for administrative use, information for the management, disposal and use of National Resource lands and resources, such as: (a) evaluating the equipment and procedures to be used during a proposed subsequent well operation and reviewing the completed well operations for compliance with the approved plan; (b) requesting and granting approval to perform those actions covered by 43 CFR 3162.3-2, 3162.3-3, and 3162.3-4; (c) reporting the beginning or resumption of production, as required by 43 CFR 3162.4-1(c)and (d) analyzing future applications to drill or modify operations in light of data obtained and methods used.

ROUTINE USES: Information from the record and/or the record will be transferred to appropriate Federal, State, local or foreign agencies, when relevant to civil, criminal or regulatory investigations or prosecutions in connection with congressional inquiries or to consumer reporting agencies to facilitate collection of debts owed the Government.

EFFECT OF NOT PROVIDING THE INFORMATION: Filing of this notice and report and disclosure of the information is mandatory for those subsequent well operations specified in 43 CFR 3162.3-2, 3162.3-3, 3162.3-4.

The Paperwork Reduction Act of 1995 requires us to inform you that:

The BLM collects this information to evaluate proposed and/or completed subsequent well operations on Federal or Indian oil and gas leases.

Response to this request is mandatory.

The BLM would like you to know that you do not have to respond to this or any other Federal agency-sponsored information collection unless it displays a currently valid OMB control number.

BURDEN HOURS STATEMENT: Public reporting burden for this form is estimated to average 8 hours per response, including the time for reviewing instructions, gathering and maintaining data, and completing and reviewing the form. Direct comments regarding the burden estimate or any other aspect of this form to U.S. Department of the Interior, Bureau of Land Management (1004-0137), Bureau Information Collection Clearance Officer (WO-630), 1849 C St., N.W., Mail Stop 401 LS, Washington, D.C. 20240

Additional Information

Additional Remarks

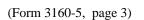
MD: From: 18791 To: 18944 TVD: From: 8903 To: 8985

Dedicated Acreage: From: 638.16 To: 1275.84

Please see attached updated C-102, approved & proposed well pad diagram, drill plan and directional plan. No new disturbance.

Location of Well

0. SHL: NENE / 1266 FNL / 377 FEL / TWSP: 23S / RANGE: 27E / SECTION: 8 / LAT: 32.3232477 / LONG: -104.2049856 (TVD: 0 feet, MD: 0 feet)
PPP: LOT 2 / 2321 FNL / 1282 FWL / TWSP: 23S / RANGE: 27E / SECTION: 7 / LAT: 32.3202172 / LONG: -104.2335462 (TVD: 8997 feet, MD: 13894 feet)
PPP: SENE / 2210 FNL / 330 FEL / TWSP: 23S / RANGE: 27E / SECTION: 8 / LAT: 32.3206521 / LONG: -104.2049149 (TVD: 8804 feet, MD: 8898 feet)
BHL: LOT 2 / 2328 FNL / 330 FWL / TWSP: 23S / RANGE: 27E / SECTION: 7 / LAT: 32.3201763 / LONG: -104.2366287 (TVD: 8904 feet, MD: 18791 feet)



District I

1625 N. French Dr., Hobbs, NM 88240 Phone: (575) 393-6161 Fax: (575) 393-0720 District II

811 S. First St., Artesia, NM 88210 Phone: (575) 748-1283 Fax: (575) 748-9720 District III

12 Dedicated Acres

1275.84

³ Joint or Infill

14 Consolidation Code

1000 Rio Brazos Road, Aztec, NM 87410 Phone: (505) 334-6178 Fax: (505) 334-6170 District IV

1220 S. St. Francis Dr., Santa Fe, NM 87505 Phone: (505) 476-3460 Fax: (505) 476-3462

State of New Mexico

Energy, Minerals & Natural Resources Department OIL CONSERVATION DIVISION 1220 South St. Francis Dr.

Form C-102 Revised August 1, 2011 Submit one copy to appropriate District Office

☐ AMENDED REPORT

WELL LOCATION AND ACREAGE DEDICATION PLAT

Santa Fe, NM 87505


Ī	¹ API Numbe	ber ² Pool Code		³ Pool Name		
	30-015-487	714	98220	PURPLE SAGE; WOLFCAMP GAS		
	⁴ Property Code 334795	⁵ Property Name CROSSBOW WC FED COM			⁶ Well Number 703H	
Ī	⁷ OGRID No.	⁸ Operator Name			⁹ Elevation	
	372098		3171'			

¹⁰ Surface Location

UL or lot no.	Section	Township	Range	Lot Idn	Feet from the	North/South line	Feet from the	East/West line	County
A	8	23S	27E		1266	NORTH	486	EAST	EDDY
¹¹ Bottom Hole Location If Different From Surface									
UL or lot no.	Section	Township	Range	Lot Idn	Feet from the	North/South line	Feet from the	East/West line	County

No allowable will be assigned to this completion until all interests have been consolidated or a non-standard unit has been approved by the division.

⁵ Order No.



Distances/areas relative to NAD 83 Combined Scale Factor: 0.99976256 Convergence Angle: 00°03'50.20794"

Horizontal Spacing Unit

PUBLIC ACCESS ROAD MAP

22	23	24	19	20	21	22	23
27	26	725 R26E	T22S R27E	29	28	27	26
34	35	³⁶ T 22S R26E	31	32	33 T22S R27E	34	35
3	2	723S R26E	6 COLEMAN	5 HARKNESS	SHL	3 WC FED COM OIL PERMIAN I	
10	11	HASTON 12	7	8	9	10	11
15		/C FED COM 70 LAST TAKE/ E OIL PERMIAN L 13	BHL	17	KOP/FIRST	V WC FED COM TAKE OIL PERMIAN 15	
22	23	723S R26E	T23S R27E	20	21	22	23
27	26	25	30	29	28	27	26

SEC. 8 TWP. 23-S RGE. 27-E SURVEY: N.M.P.M. COUNTY: EDDY OPERATOR: MARATHON OIL PERMIAN LLC DESCRIPTION: 1266' FNL & 486' FEL ELEVATION: 3171' LEASE: CROSSBOW FED COM U.S.G.S. TOPOGRAPHIC MAP: OTIS, NM.

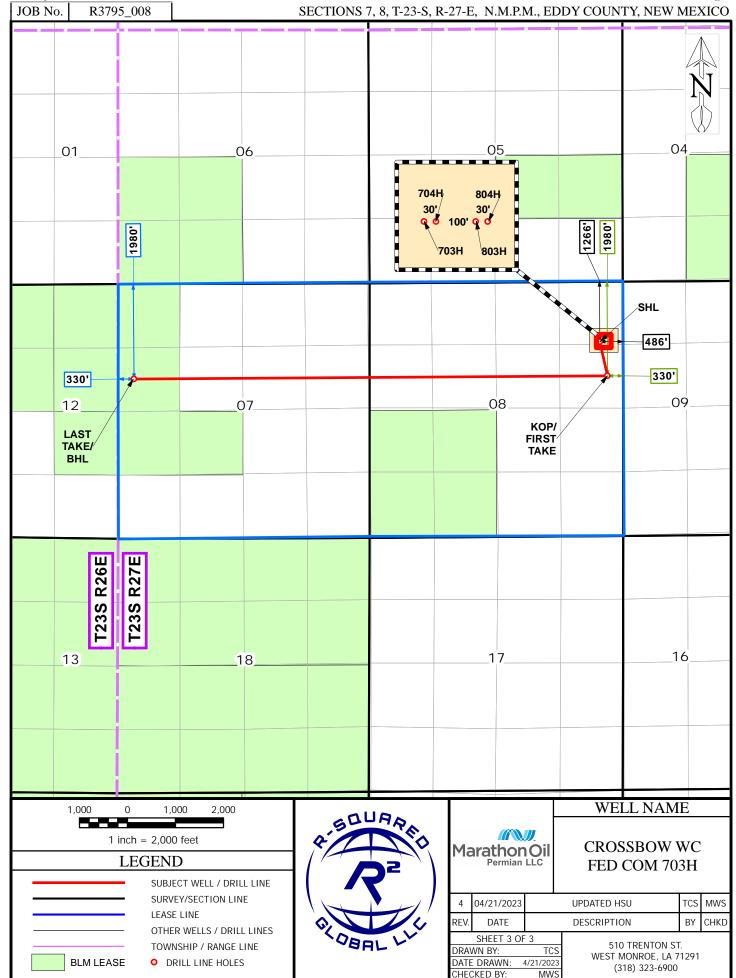




SHEET 2 OF 3

PREPARED BY: R-SQUARED GLOBAL, LLC 510 TRENTON ST. WEST MONROE, LA 71291 318-323-6900 OFFICE

JOB No. R3795_008



District I
1625 N. French Dr., Hobbs, NM 88240
Phone: (575) 393-6161 Fax: (575) 393-0720

District II 811 S. First St., Artesia, NM 88210 Phone:(575) 748-1283 Fax:(575) 748-9720

District III 1000 Rio Brazos Rd., Aztec, NM 87410 Phone:(505) 334-6178 Fax:(505) 334-6170

1220 S. St Francis Dr., Santa Fe, NM 87505 Phone:(505) 476-3470 Fax:(505) 476-3462

State of New Mexico Energy, Minerals and Natural Resources Oil Conservation Division 1220 S. St Francis Dr. **Santa Fe, NM 87505**

CONDITIONS

Action 214367

CONDITIONS

Operator:	OGRID:
MARATHON OIL PERMIAN LLC	372098
990 Town & Country Blvd.	Action Number:
Houston, TX 77024	214367
	Action Type:
	[C-103] NOI Change of Plans (C-103A)

CONDITIONS

Created By	Condition	Condition Date
ward.rikala	Original COA's still apply	10/13/2023