Sundry Print Report

U.S. Department of the Interior BUREAU OF LAND MANAGEMENT

Well Name: DAY A LS Well Location: T29N / R8W / SEC 18 / County or Parish/State: SAN

NENE / 36.728775 / -107.709061 JUAN / NM

Well Number: 12 Type of Well: CONVENTIONAL GAS Allottee or Tribe Name:

WELL

Lease Number: NMSF078414 Unit or CA Name: Unit or CA Number:

US Well Number: 3004520812 Well Status: Producing Gas Well Operator: SIMCOE LLC

Notice of Intent

Sundry ID: 2754576

Type of Submission: Notice of Intent

Type of Action: Temporary Abandonment

Date Sundry Submitted: 10/03/2023 Time Sundry Submitted: 12:23

Date proposed operation will begin: 11/13/2023

Procedure Description: Simcoe requests permission to temporarily abandon this well. SIMCOE has identified this well has Fruitland Coal recomplete potential. This well is held by production via the other wells in lease NMSF 078414.

Surface Disturbance

Is any additional surface disturbance proposed?: No

NOI Attachments

Procedure Description

Day_A_LS_12_current_WBD_20231003122300.pdf

 $Day_A_LS_12_proposed_TA_20231003122204.pdf$

Day_A_LS_012_TA_Procedure_20231003122151.pdf

Page 1 of 2

Well Location: T29N / R8W / SEC 18 /

NENE / 36.728775 / -107.709061

County or Parish/State: SAN 2 of

JUAN / NM

Well Number: 12

Type of Well: CONVENTIONAL GAS

Lease Number: NMSF078414

Unit or CA Name:

Unit or CA Number:

Allottee or Tribe Name:

US Well Number: 3004520812

Well Status: Producing Gas Well

Operator: SIMCOE LLC

Conditions of Approval

Specialist Review

Days_A_LS_12_ID_2754576_TA_COAs_MHK_10.03.2023_20231003135058.pdf

Operator

I certify that the foregoing is true and correct. Title 18 U.S.C. Section 1001 and Title 43 U.S.C. Section 1212, make it a crime for any person knowingly and willfully to make to any department or agency of the United States any false, fictitious or fraudulent statements or representations as to any matter within its jurisdiction. Electronic submission of Sundry Notices through this system satisfies regulations requiring a

Operator Electronic Signature: CHRISTY KOST Signed on: OCT 03, 2023 12:23 PM

Name: SIMCOE LLC Title: Permitting Agent

Street Address: 1199 MAIN AVE STE 101

City: DURANGO State: CO

Phone: (719) 251-7733

Email address: CHRISTY.KOST@IKAVENERGY.COM

Field

Representative Name:

Street Address:

City: State: Zip:

Phone:

Email address:

BLM Point of Contact

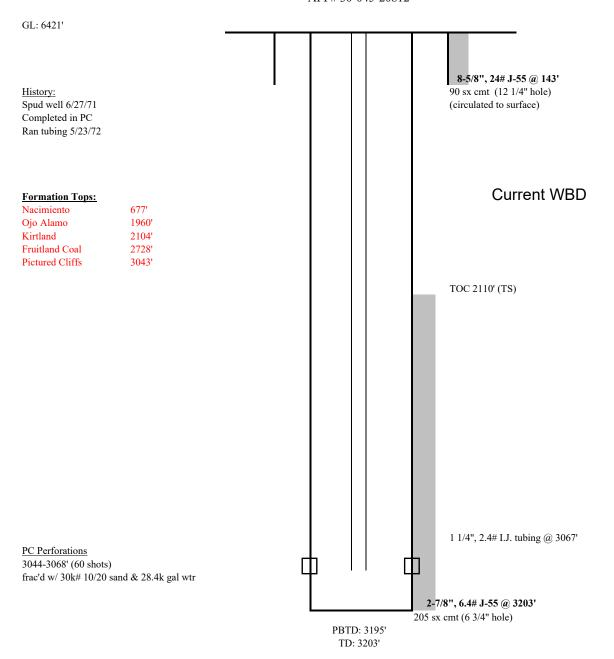
Signature: Matthew Kade

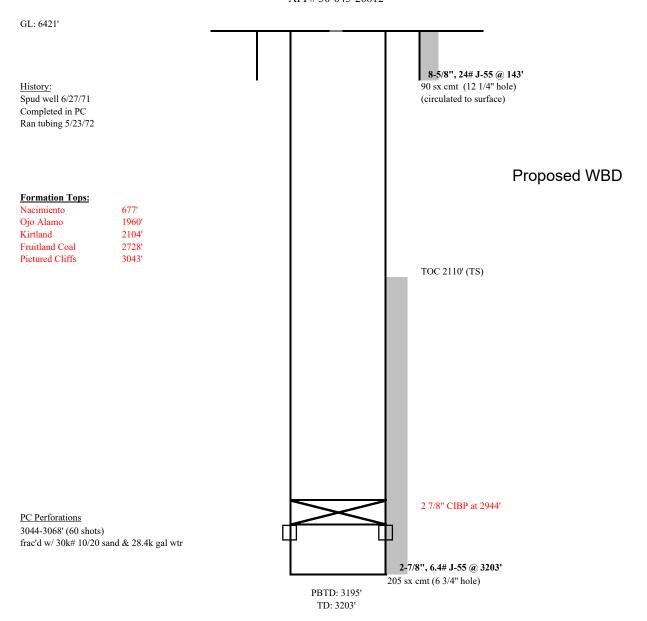
BLM POC Name: MATTHEW H KADE BLM POC Title: Petroleum Engineer

BLM POC Phone: 5055647736 BLM POC Email Address: MKADE@BLM.GOV

Disposition: Approved Disposition Date: 10/03/2023

Page 2 of 2





TEMPORARY ABANDON

DAY A LS #012

1190' FNL & 800' FEL, A SEC 18. T29N R08W

SAN JUAN COUNTY, NM / 3004520812

- 1. Conduct safety meeting. Comply w/ all safety and environmental regulations.
- 2. Check casing, tubing, and bradenhead pressures.
- 3. MIRU service rig.
- 4. ND WH, NU BOP.
- 5. POOH 1 1/4" tubing.
- 6. RU WL. Run 2 7/8" gauge ring as deep as possible.
- 7. RIH 2 7/8" CIBP and set at 2944'. RD WL
- 8. Load hole w/ treated 2% KCL.
- 9. Pressure test casing to 560 psi for 30 minutes w/ regulatory witness onsite. Chart test
- 10. ND BOP, NU WH.
- 11. RDMO service rig.



United States Department of the Interior

BUREAU OF LAND MANAGEMENT Farmington District Office 6251 College Boulevard, Suite A Farmington, New Mexico 87402 http://www.blm.gov/nm



October 3, 2023

CONDITIONS OF APPROVAL

Sundry Notice of Intent ID # 2754576 Proposed Work to Temporary Abandonment

Operator: Simcoe LLC **Lease:** NMSF 078414

Agreement:

Well(s): DAY A LS 12, API # 30-045-20812

Location: NENE Sec 18 T29N R8W (San Juan County, NM)

The request to temporarily abandon the above well is accepted with the following conditions of approval:

- 1. After work is completed, send in Sundry Notice Subsequent Report detailing actual work completed with exact dates (month, day, year). And the updated wellbore schematic. The report must be submitted within 30 days after work is completed.
- 2. Also, after work is completed, send in a Sundry Notice Notice of Intent requesting temporary abandonment status. Note approval is based on the discretion of this agency. This request must be submitted within 30 days after work is completed.

Include in the Notice of Intent the following:

- a. Proposed exact expiration date (month, day, year). Cannot be later than 12-months from date of submission. The date can also be when the current TA approval will expire.
- b. Confirmation of other production on lease, or agreement.
- c. Plans for the well.
- 3. This agency reserves the right to modify or rescind approval. A plug or produce order may still be issued at the discretion of the authorized officer.
- 4. The lease is currently held by production from other wells. Should production from the lease cease, the BLM may require this well be returned to production or P&A, regardless of the amount of time the TA status is still approved for.

For questions concerning this matter, please contact Matthew Kade, Petroleum Engineer at the BLM Farmington Field Office, at (505) 564-7736 or mkade@blm.gov.

Office	Didic of fiew Mickles	Form C-103 of 1
<u>District I</u> – (575) 393-6161 1625 N. French Dr., Hobbs, NM 88240	Energy, Minerals and Natural Resources	Revised July 18, 2013 WELL API NO. 30-045-20812
<u>District II</u> – (575) 748-1283 811 S. First St., Artesia, NM 88210	OIL CONSERVATION DIVISION	
<u>District III</u> – (505) 334-6178	1220 South St. Francis Dr.	5. Indicate Type of Lease STATE FEE
1000 Rio Brazos Rd., Aztec, NM 87410 District IV – (505) 476-3460	Santa Fe, NM 87505	6. State Oil & Gas Lease No.
1220 S. St. Francis Dr., Santa Fe, NM	,	NMSF078414
87505 SUNDRY NOTICES	AND REPORTS ON WELLS	7. Lease Name or Unit Agreement Name
	TO DRILL OR TO DEEPEN OR PLUG BACK TO A	DAY A LS
1. Type of Well: Oil Well ☐ Gas Well ☑ Other		8. Well Number 12
2. Name of Operator SIMCOE LLC		9. OGRID Number
3. Address of Operator 1199 Main Ave	10. Pool name or Wildcat Blanco Pictured Cliffs	
4. Well Location		
	feet from theNorth line and	
	wnship 29N Range 8W	NMPM County San Juan
	Elevation (Show whether DR, RKB, RT, GR, 6421'	etc.)
12. Check Appro	opriate Box to Indicate Nature of Notic	ce, Report or Other Data
NOTICE OF INTEN	ITION TO: SI	JBSEQUENT REPORT OF:
<u>.</u>	UG AND ABANDON 🔲 REMEDIAL W	_
	<u> </u>	DRILLING OPNS. P AND A
	ILTIPLE COMPL	ENT JOB
DOWNHOLE COMMINGLE		
CLOSED-LOOP SYSTEM OTHER:	☐ OTHER:	П
	SEE RULE 19.15.7.14 NMAC. For Multiple	and give pertinent dates, including estimated date Completions: Attach wellbore diagram of
Simcoe requests permission to temporari well is held by production via the other v	-	his well has Fruitland Coal recomplete potential. This
went to note by production the one built		
Spud Date:	Rig Release Date:	
I hereby certify that the information above	e is true and complete to the best of my knowl	edge and belief.
signature Christy K	TITLE Regulatory Analyst	_DATE 10/31/2023
	E-mail address: _christy.kost@	Pikavenergy.com PHONE: 970-822-8931
	TITLE	DATE
Conditions of Approval (if any):		

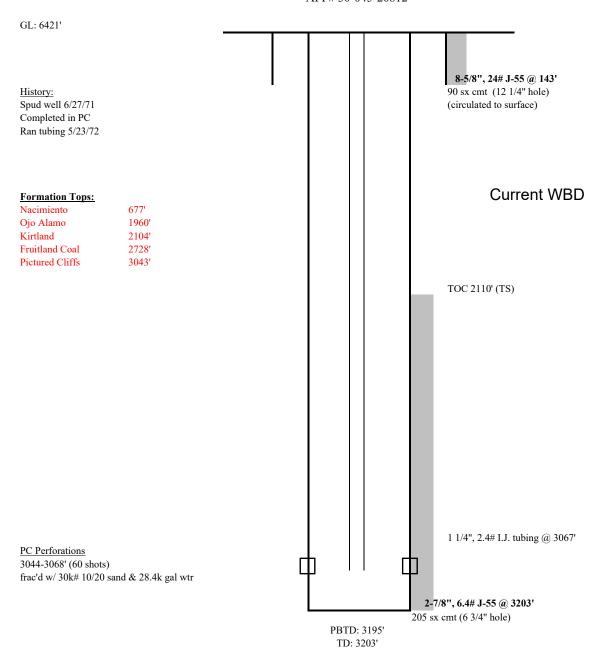
TEMPORARY ABANDON

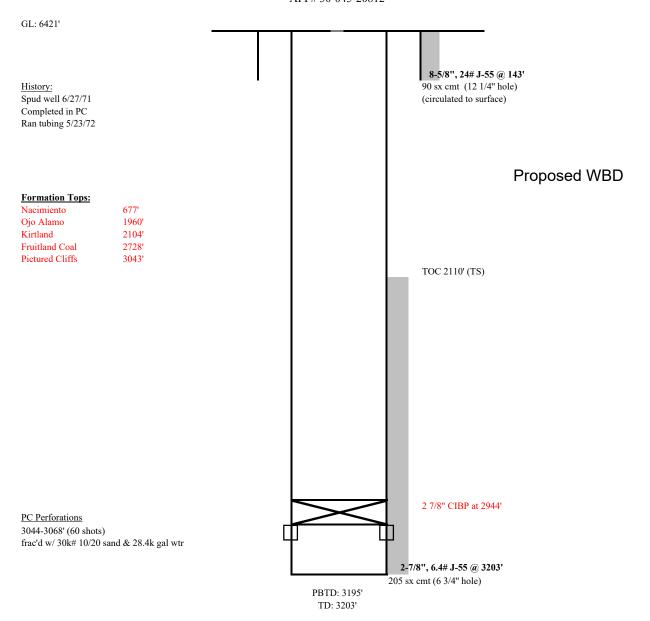
DAY A LS #012

1190' FNL & 800' FEL, A SEC 18. T29N R08W

SAN JUAN COUNTY, NM / 3004520812

- 1. Conduct safety meeting. Comply w/ all safety and environmental regulations.
- 2. Check casing, tubing, and bradenhead pressures.
- 3. MIRU service rig.
- 4. ND WH, NU BOP.
- 5. POOH 1 1/4" tubing.
- 6. RU WL. Run 2 7/8" gauge ring as deep as possible.
- 7. RIH 2 7/8" CIBP and set at 2944'. RD WL
- 8. Load hole w/ treated 2% KCL.
- 9. Pressure test casing to 560 psi for 30 minutes w/ regulatory witness onsite. Chart test
- 10. ND BOP, NU WH.
- 11. RDMO service rig.





District I
1625 N. French Dr., Hobbs, NM 88240
Phone: (575) 393-6161 Fax: (575) 393-0720

District II 811 S. First St., Artesia, NM 88210 Phone:(575) 748-1283 Fax:(575) 748-9720

District III 1000 Rio Brazos Rd., Aztec, NM 87410 Phone:(505) 334-6178 Fax:(505) 334-6170

1220 S. St Francis Dr., Santa Fe, NM 87505 Phone:(505) 476-3470 Fax:(505) 476-3462

State of New Mexico Energy, Minerals and Natural Resources Oil Conservation Division 1220 S. St Francis Dr. **Santa Fe, NM 87505**

CONDITIONS

Action 281389

CONDITIONS

Operator:	OGRID:
SIMCOE LLC	329736
1199 Main Ave., Suite 101	Action Number:
Durango, CO 81301	281389
	Action Type:
	[C-103] NOI Temporary Abandonment (C-103I)

CONDITIONS

Created By	Condition	Condition Date
mkuehlin	Notify NMOCD 24 hours prior to testing. Bradenhead test required prior to MIT day of MIT	11/3/2023