Form 3160-5 (June 2019)

## **UNITED STATES** DEPARTMENT OF THE INTERIOR BUREAU OF LAND MANAGEMENT

FORM APPROVED OM
No. 1004-0137 Expires:
December 31, 2024

5. Lease Serial No.	Jicarilla Contract 1	2
	ficalilla Colluact I	2

					31Cui	ina Contract 120	
SUNDRY NOTICES AND REPORTS ON WELLS  Do not use this form for proposals to drill or to re-enter an abandoned well. Use Form 3160-3 (APD) for such proposals.					6. If Indian, Allottee or Tribe Name		
					Jicarilla Apache		
SUBMIT IN TR	IPLICATE - Other instruc	ctions on page 2		7. If Unit o	of CA/Agreeme	ent, Name and/or No.	
1. Type of Well							
Oil Well X Gas Well	Other			8. Well Na	8. Well Name and No.  JICARILLA 120 C 13  9. API Well No. 30-039-06220  10. Field and Pool or Exploratory Area BLANCO P.C. SOUTH		
2. Name of Operator LOGOS OPERATIN	IG, LLC			9. API We			
3a. Address 2010 AFTON PLACE FARMINGTON, NM 87401		3b. Phone No. <i>(inclu</i> ) (505) 278-8720	de area code)				
4. Location of Well (Footage, Sec., T.,R.,M.	1., or Survey Description)			11. Countr	y or Parish, Sta	nte	
SEC 32 T26N R04W NESE (I) 1690	FSL 790' FEL			RIC	ARRIBA CO	UNTY, NM	
12. CHECK	THE APPROPRIATE BO	X(ES) TO INDICAT	ΓE NATURE (	OF NOTICE, REPO	RT OR OTHER	R DATA	
TYPE OF SUBMISSION			TYPI	E OF ACTION			
Notice of Intent	Acidize	Deepen		Production (Start/Resume)		Water Shut-Off	
Notice of intent	Alter Casing	Hydraulic 1	Fracturing [	Reclamation		Well Integrity	
X Subsequent Report	Casing Repair	New Const	truction	Recomplete		Other	
in a secondaria contact	Change Plans	X Plug and A	bandon	Temporarily Ab	andon		
Final Abandonment Notice	Convert to Injection	Plug Back	j	Water Disposal			
The subject well has been plu	gged and abandoned o	on 12/5/2023. So	ee the attach	ned report and w	ellbore sche	matic.	
14. I hereby certify that the foregoing is tru	e and correct. Name (Prin	ted/Typed)					
F4 T '11		Title	Regulators	y Specialist			
		Title	Regulatory	Specialist			
Signature Cta Trujillo D			Date 12/20/2023				
<i>U</i>	THE SPACE	FOR FEDERA	L OR STA	TE OFICE US	E		
Approved by							
			Title		Date	e	
Conditions of approval, if any, are attached certify that the applicant holds legal or equ which would entitle the applicant to conductive the	itable title to those rights in		Office		- ***		

Title 18 U.S.C Section 1001 and Title 43 U.S.C Section 1212, make it a crime for any person knowingly and willfully to make to any department or agency of the United States

any false, fictitious or fraudulent statements or representations as to any matter within its jurisdiction.

(Instructions on page 2)

Released to Imaging: 12/26/2023 1:06:11 PM

Well Name: Jicarilla 120 C 013

API: 30-039-06220

11/27 – 11/28/2023 – MIRU. Tbg=0psi, Csg=0psi, BH=0psi. NU BOP. Function test good. TOOH & LD tubing hanger.

11/29/2023 – TOOH with 1-1/4" production tubing. TIH w/bit, casing scraper to 3302'. TOOH w/csg scraper. TIH with CR, set @ 3285' (witnessed by Jicarilla BLM rep). Sting out of CR. Pumped 17bbls of FW to load & circulate. Good returns. Attempt to PT, injection rate @ 1.5bpm 450psi, no test. TOOH w/tbg to 1340'. SIW. SDFN.

11/30/2023 – RU WL. Run CBL f/3285' to surface. Plug #1 (Pictured Cliffs/Fruitland Coal) Pump 23sx (4.7bbls, 15.8#, 1.15yield) Class G cement from 3285' to 3099'. Displaced w/11.8bbls. Reverse circulated. TOOH. SD. WOC. SDFN.

12/1/2023 – TIH tagged TOC @ 3099'. TOOH. RU WL. RIH & perforate @ 3055'. POOH. TIH w/CR, set @ 3042'. Load casing. No injection rate established. *Received approval from Kenny Rennick (BLM) to spot cement on top of CR only*. Plug #2 Inside plug - (Ojo Alamo/Kirtland) Pump 36sx (7.4bbls, 15.8#, 1.15yield) Class G cement from 3042' to 2656'. Displaced w/10.4bbls. WOC. SDFN.

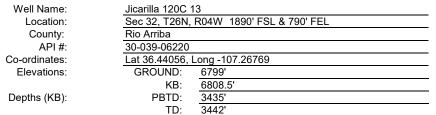
12/4/2023 – TIH tagged TOC @ 2656'. RU WL. RIH perforate @ 1909'. POOH. TIH w/CR, set @ 1895'. Load casing. Plug #3 Inside/Outside - (Nacimiento) Pump 36sx (7.4bbls, 15.8#, 1.15yield) Class G cement from 1909' to 1523' (20sxs outside, 1sx blw ret, 15sxs on top). Displaced w/4.2bbls. WOC. Tagged TOC @ 1523'. TOOH. SDFN.


12/5/2023 – RIH perforate @ 179'. Established injection rate. Circulate through bradenhead. ND BOP. Plug #4 Inside/Outside – (Surface) Pump 100sxs (20.5bbls, 15.8#, 1.15yield) Class G cement from 179' to surface. Circulate 2bbls good cement out of BH. Cut off WH, install dry hole marker. Top off with 40sxs cement (8.2bbls, 15.8#, 1.15yield). RDMO.

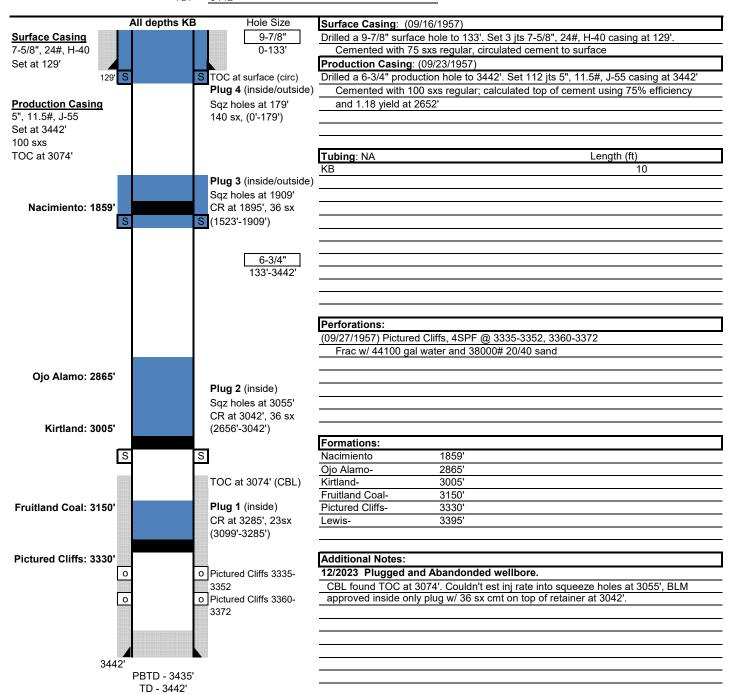
Well plugged & abandoned.



## **P&A Wellbore Schematic**









District I
1625 N. French Dr., Hobbs, NM 88240
Phone: (575) 393-6161 Fax: (575) 393-0720 District II

811 S. First St., Artesia, NM 88210 Phone: (575) 748-1283 Fax: (575) 748-9720 District III

1000 Rio Brazos Rd., Aztec, NM 87410 Phone:(505) 334-6178 Fax:(505) 334-6170

1220 S. St Francis Dr., Santa Fe, NM 87505 Phone:(505) 476-3470 Fax:(505) 476-3462

**State of New Mexico Energy, Minerals and Natural Resources Oil Conservation Division** 1220 S. St Francis Dr. **Santa Fe, NM 87505** 

CONDITIONS

Action 296814

## **CONDITIONS**

Operator:	OGRID:
LOGOS OPERATING, LLC	289408
2010 Afton Place	Action Number:
Farmington, NM 87401	296814
	Action Type:
	[C-103] Sub. Plugging (C-103P)

## CONDITIONS

Created By	Condition	Condition Date
mkuehling	does not include letter from Kurt Sandoval for below grade marker - well plugged 12/5/2023	12/26/2023