# Sundry Print Report

U.S. Department of the Interior BUREAU OF LAND MANAGEMENT

Well Number: 1

Well Name: FELMONT FED Well Location: T20S / R32E / SEC 25 / County or Parish/State: LEA /

SESE /

Type of Well: CONVENTIONAL GAS Allottee or Tribe Name:

WELL

Lease Number: NMNM15907 **Unit or CA Name: Unit or CA Number:** 

**US Well Number: 3002525780** Well Status: Producing Gas Well Operator: COG OPERATING

LLC

Accepted for record –NMOCD gc1/16/2024

# LONG VC

Digitally signed by LONG VO Date: 2023.04.22 15:07:24 -05'00'

**Notice of Intent** 

Sundry ID: 2719349

Type of Submission: Notice of Intent

Date Sundry Submitted: 03/07/2023

Date proposed operation will begin: 03/15/2023

**Procedure Description:** 

Type of Action: Plug and Abandonment

**Time Sundry Submitted: 09:08** 

- 1. Set 5 1/2 CIBP @ 13,489'. Circ hole w/ MLF. Pressur test csg. Spot 51 sx class H cmt @ 13,489-13062'. (Morrow at
- 2. Spot 25 sx cmt @ 11340' to 11127'. (Wolfcamp) Class H
- 3. Perf & Sqz 50 sx cmt @8203-8103'. WOC and Tag. (Bone Spring)
- 4. Perf & Sqz 50 sx cmt @ 5260'-5094'. WOC & Tag (9 5/8 Shoe & Del Sand) (In 16 sxs/Out 30 sxs) Class C.
- 5. Perf & Sqz 939 sx cmt @ 3469' to surface. Verify at surface (9 5/8 DVT & Yates) . (Capitan Reef, Base of Salt, Shoe, Fresh water, Shoe, Surface Plug) (R111P) Class C
- 8. Cut off wellhead, verify cmt @ surface, Weld on Dry Hole Marker.

# **Surface Disturbance**

Is any additional surface disturbance proposed?: No

Approval Subject to

General Requirements and

**Special Stipulations** 

Attached

## **NOI Attachments**

## **Procedure Description**

Felmont\_Federal\_1\_Current\_WBD\_20230307090842.pdf

Felmont\_Federal\_1\_Proposed\_WBD\_20230307090829.pdf

eceived by OCD: 1/4/2024 2:44:47 AM
Well Name: FELMONT FED

Well Location: T20S / R32E / SEC 25 /

SESE /

County or Parish/State: LEA/ 2 of

NM

Well Number: 1

Type of Well: CONVENTIONAL GAS

Well Status: Producing Gas Well

WELL

Unit or CA Number:

**Allottee or Tribe Name:** 

Lease Number: NMNM15907

**US Well Number:** 3002525780

**Unit or CA Name:** 

Operator: COG OPERATING

LLC

Zip:

# **Operator**

I certify that the foregoing is true and correct. Title 18 U.S.C. Section 1001 and Title 43 U.S.C. Section 1212, make it a crime for any person knowingly and willfully to make to any department or agency of the United States any false, fictitious or fraudulent statements or representations as to any matter within its jurisdiction. Electronic submission of Sundry Notices through this system satisfies regulations requiring a

Operator Electronic Signature: RUTH SHOCKENCY Signed on: MAR 07, 2023 09:08 AM

Name: COG OPERATING LLC

Title: Regulatory Analyst

Street Address: 600 W. ILLINOIS AVE.

City: MIDLAND State: TX

Phone: (575) 703-8321

Email address: RUTH.SHOCKENCY@CONOCOPHILLIPS.COM

#### **Field**

**Representative Name:** 

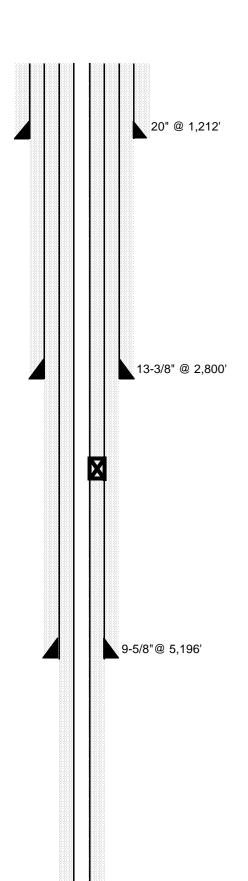
**Street Address:** 

City: State:

Phone:

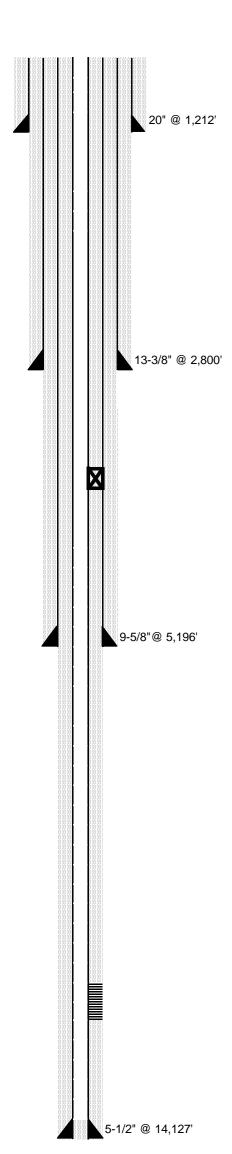
**Email address:** 

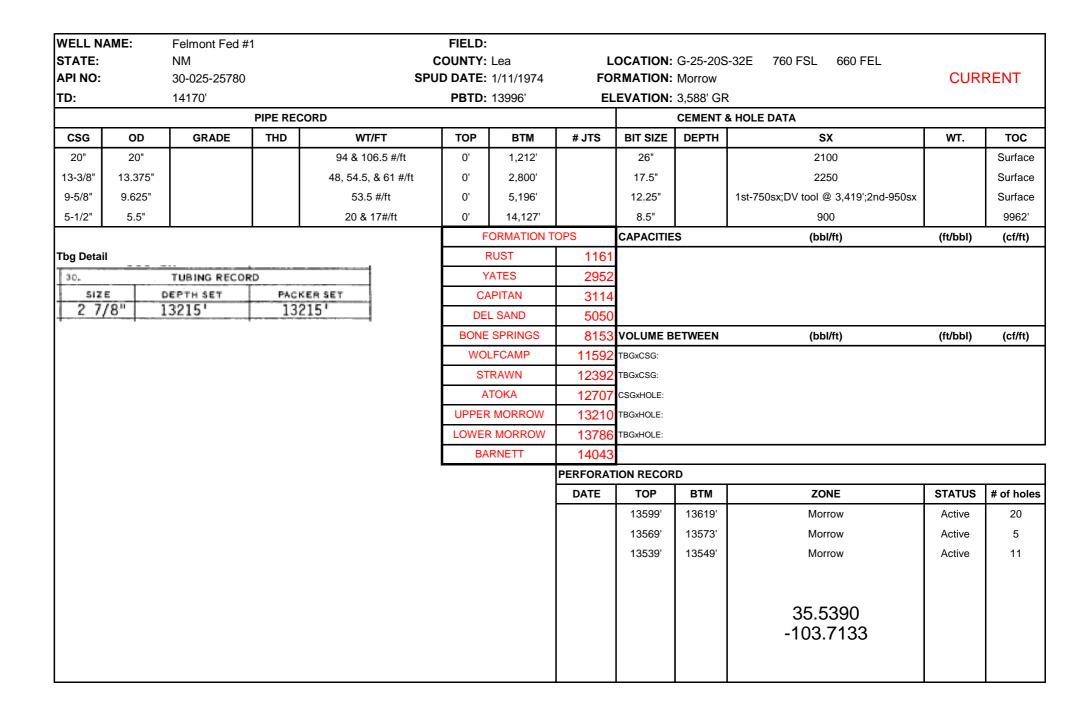
Page 3 of 14



WELL NA STATE: API NO:		Felmont Fed # NM 30-025-25780			FIELD: COUNTY:			OCATION:		FEL	PROF	POSED
TD: 14170' PBTD: 13996'				ELEVATION: 3,588' GR								
PIPE RECORD						1	CEMENT & HOLE DATA					
CSG	OD	GRADE	THD	WT/FT	ТОР	втм	# JTS	BIT SIZE	DEPTH	sx	WT.	тос
20"	20"			94 & 106.5 #/ft	0'	1,212'		26"		2100		Surface
13-3/8"	13.375"			48, 54.5, & 61 #/ft	0'	2,800'		17.5"		2250		Surface
9-5/8"	9.625"			53.5 #/ft	0'	5,196'		12.25"		1st-750sx;DV tool @ 3,419';2nd-950sx		Surface
5-1/2"	5.5"			20 & 17#/ft	0'	14,127'		8.5"		900		9962 +/-
				F	Proposed N	OI				FORMATION TO	PS	
1. Set	5 1/2 CIE	3P @ 13,489	9'. Circ	hole w/ MLF. Pres	sur test	csg. Sp	ot 25 sx	class C	cmt @ 13,489-13,390'.	RUST		1161
2. Spo	t 25 sx c	mt @ 11,64	5-11,54	l5'. (Wolfcamp)						YATES		2952
3. Perf	f & Sqz 5	0 sx cmt @	8203-8	103'. (Bone Spring	1)					CAPITAN		3114
	•			5046'. WOC & Tag	•		•	)		DEL SAND		5050
5. Perf	f & Sqz 1	05 sx cmt (	@ 3470-	-3270'. WOC & Tag	<b>j (9 5/8</b> l	DVT & Ya	ates)			BONE SPRINGS		8153
	•			062'. WOC & Tag	( 13 3/8	" Shoe &	Rust)			WOLFCAMP		11592
7. Perf	f & Sqz 5	60 sx cmt @	200' to	surface.						STRAWN		12392
										ATOKA		12707
										UPPER MORROW		13210
										LOWER MORROW		13786
										BARNETT		14043
								ION RECOR				,
							DATE	TOP	BTM	ZONE	STATUS	# of holes
		Approval Su	hiost to					13599'	13619'	Morrow	Active	20
								13569'	13573'	Morrow	Active	5
		General Req	uirements	s and				13539'	13549'	Morrow	Active	11
		Special Stipu	ulations									
		Attached										
										35.5390 -103.7133		

Received by OCD: 1/4/2024 2:44:47 AM





# BUREAU OF LAND MANAGEMENT Carlsbad Field Office 620 East Greene Street Carlsbad, New Mexico 88220 575-234-5972

## Permanent Abandonment of Federal Wells Conditions of Approval (LPC Habitat)

Failure to comply with the following Conditions of Approval may result in a Notice of Incidents of Noncompliance (INC) in accordance with 43 CFR 3163.1.

1. Plugging operations shall commence within <u>ninety (90)</u> days from the approval date of this Notice of Intent to Abandon.

If you are unable to plug the well by the 90<sup>th</sup> day provide this office, prior to the 90<sup>th</sup> day, with the reason for not meeting the deadline and a date when we can expect the well to be plugged. Failure to do so will result in enforcement action.

The rig used for the plugging procedure cannot be released and moved off without the prior approval of the authorized officer. Failure to do so may result in enforcement action.

- 2. <u>Notification:</u> Contact the appropriate BLM office at least 24 hours prior to the commencing of any plugging operations. For wells in Chaves and Roosevelt County, call 575-627-0272; Eddy County, call 575-361-2822; Lea County, call 575-689-5981.
- 3. <u>Blowout Preventers</u>: A blowout preventer (BOP), as appropriate, shall be installed before commencing any plugging operation. The BOP must be installed and maintained as per API and manufacturer recommendations. The minimum BOP requirement is a 2M system for a well not deeper than 9,090 feet; a 3M system for a well not deeper than 13,636 feet; and a 5M system for a well not deeper than 22,727 feet.
- 4. <u>Mud Requirement:</u> Mud shall be placed between all plugs. Minimum consistency of plugging mud shall be obtained by mixing at the rate of 25 sacks (50 pounds each) of gel per 100 barrels of **brine** water. Minimum nine (9) pounds per gallon.
- 5. <u>Cement Requirement</u>: Sufficient cement shall be used to bring any required plug to the specified depth and length. Any given cement volumes on the proposed plugging procedure are merely estimates and are not final. Unless specific approval is received, no plug except the surface plug shall be less than 25 sacks of cement. Any plug that requires a tag will have a minimum WOC time of 4 hours.

In lieu of a cement plug across perforations in a cased hole (not for any other plugs), a bridge plug set within 50 feet to 100 feet above the perforations shall be capped with 25 sacks of cement. If a bailer is used to cap this plug, 35 feet of cement shall be sufficient. **Before pumping or bailing cement on top of CIBP, tag will be required to verify depth. Based on depth, a tag of the cement may be deemed necessary.** 

Unless otherwise specified in the approved procedure, the cement plug shall consist of either Neat Class "C", for up to 7,500 feet of depth or Neat Class "H", for deeper than 7,500 feet plugs.

6. Below Ground Level Cap (Lesser Prairie-Chicken Habitat): All casing shall be cut-off at the base of the cellar or 3 feet below final restored ground level (whichever is deeper). The BLM is to be notified a minimum of 4 hours prior to the wellhead being cut off to verify that cement is to surface in the casing and all annuluses. Wellhead cut off shall commence within ten (10) calendar days of the well being plugged. If the cut off cannot be done by the 10<sup>th</sup> day, the BLM is to be contacted with justification to receive an extension for completing the cut off. Upon the plugging and subsequent abandonment of wells that are located in lesser prairie-chicken habitat, the casings shall be cut-off at the base of the cellar or 3 feet below final restored ground level (whichever is deeper). The well bore shall then be covered with a metal plate at least ¼ inch thick and welded in place. A weep hole shall be left in the plate and/or casing.

NMOCD also requires the operator to notify NMOCD when this type of dry hole marker is used. This can be done on the subsequent report of abandonment which is submitted to the BLM after the well is plugged. State that a below ground cap was installed as required in the COA's from the BLM.

- 7. <u>Subsequent Plugging Reporting:</u> Within 30 days after plugging work is completed, file one original and three copies of the Subsequent Report of Abandonment, Form 3160-5 to BLM. The report should give in detail the manner in which the plugging work was carried out, the extent (by depths) of cement plugs placed, and the size and location (by depths) of casing left in the well. **Show date well was plugged.**
- 8. <u>Trash:</u> All trash, junk and other waste material shall be contained in trash cages or bins to prevent scattering and will be removed and deposited in an approved sanitary landfill. Burial on site is not permitted.

Following the submission and approval of the Subsequent Report of Abandonment, surface restoration will be required. See attached reclamation objectives.

## **Timing Limitation Stipulation/ Condition of Approval for Lesser Prairie-Chicken:**

From March 1<sup>st</sup> through June 15<sup>th</sup> annually, abandonment activities will be allowed except between the hours from 3:00 am and 9:00 am. Normal vehicle use on existing roads will not be restricted



# **United States Department of the Interior**

#### BUREAU OF LAND MANAGEMENT

Carlsbad Field Office 620 E. Greene St. Carlsbad, New Mexico 88220-6292 www.blm.gov/nm



In Reply Refer To: 1310

#### **Reclamation Objectives and Procedures**

**Reclamation Objective:** Oil and gas development is one of many uses of the public lands and resources. While development may have a short- or long-term effect on the land, successful reclamation can ensure the effect is not permanent. During the life of the development, all disturbed areas not needed for active support of production operations should undergo "interim" reclamation in order to minimize the environmental impacts of development on other resources and uses. At final abandonment, well locations, production facilities, and access roads must undergo "final" reclamation so that the character and productivity of the land and water are restored.

The long-term objective of final reclamation is to set the course for eventual ecosystem restoration, including the restoration of the natural vegetation community, hydrology, and wildlife habitats. In most cases this means returning the land to a condition approximating or equal to that which existed prior to the disturbance. The final goal of reclamation is to restore the character of the land and water to its predisturbance condition. The operator is generally not responsible for achieving full ecological restoration of the site. Instead, the operator must achieve the short-term stability, visual, hydrological, and productivity objectives of the surface management agency and take steps necessary to ensure that long-term objectives will be reached through natural processes.

To achieve these objectives, remove any/all contaminants, scrap/trash, equipment, pipelines and powerlines (Contact service companies, allowing plenty of time to have the risers and power lines and poles removed prior to reclamation, don't wait till the last day and try to get them to remove infrastructure). Strip and remove caliche, contour the location to blend with the surrounding landscape, re-distribute the native soils, provide erosion control as needed, rip (across the slope and seed as specified in the original APD COA. This will apply to well pads, facilities, and access roads. Barricade access road at the starting point. If reserve pits have not reclaimed due to salts or other contaminants, submit a plan for approval, as to how you propose to provide adequate restoration of the pit area.

- 1. The Application for Permit to Drill or Reenter (APD, Form 3160-3), Surface Use Plan of Operations must include adequate measures for stabilization and reclamation of disturbed lands. Oil and Gas operators must plan for reclamation, both interim and final, up front in the APD process as per Onshore Oil and Gas Order No. 1.
- 2. For wells and/or access roads not having an approved plan, or an inadequate plan for surface reclamation (either interim or final reclamation), the operator must submit a proposal describing the procedures for reclamation. For interim reclamation, the appropriate time for submittal would be when filing the Well Completion or Recompletion Report and Log (Form 3160-4). For final reclamation, the appropriate time for submittal would be when filing the Notice of Intent, or the Subsequent Report of Abandonment, Sundry Notices and Reports on Wells (Form 3160-5). Interim reclamation is to be completed within 6 months of well completion, and final reclamation is to be completed within 6 months of well abandonment.
- 3. The operator must file a Subsequent Report Plug and Abandonment (Form 3160-5) following the plugging of a well.
- 4. Previous instruction had you waiting for a BLM specialist to inspect the location and provide you with reclamation requirements. If you have an approved Surface Use Plan of Operation and/or an approved Sundry Notice, you are free to proceed with reclamation as per approved APD. If you

have issues or concerns, contact a BLM specialist to assist you. It would be in your interest to have a BLM specialist look at the location and access road prior to the removal of reclamation equipment to ensure that it meets BLM objectives. Upon conclusion submit a Form 3160-5, Subsequent Report of Reclamation. This will prompt a specialist to inspect the location to verify work was completed as per approved plans.

- 5. The approved Subsequent Report of Reclamation will be your notice that the native soils, contour and seedbed have been reestablished. If the BLM objectives have not been met the operator will be notified and corrective actions may be required.
- 6. It is the responsibility of the operator to monitor these locations and/or access roads until such time as the operator feels that the BLM objective has been met. If after two growing seasons the location and/or access roads are not showing the potential for successful revegetation, additional actions may be needed. When you feel the BLM objectives have been met submit a Final Abandonment Notice (FAN), Form 3160-5, stating that all reclamation requirements have been achieved and the location and/or access road is ready for a final abandonment inspection.
- 7. At this time the BLM specialist will inspect the location and/or access road. If the native soils and contour have been restored, and the revegetation is successful, the FAN will be approved, releasing the operator of any further liability of the location and/or access road. If the location and/or access road have not achieved the objective, you will be notified as to additional work needed or additional time being needed to achieve the objective.

If there are any questions, please feel free to contact any of the following specialists:

Jim Amos Supervisory Petroleum Engineering Tech/Environmental Protection Specialist 575-234-5909 (Office), 575-361-2648 (Cell)

Arthur Arias Environmental Protection Specialist 575-234-6230

Crisha Morgan Environmental Protection Specialist 575-234-5987

Jose Martinez-Colon Environmental Protection Specialist 575-234-5951

Mark Mattozzi Environmental Protection Specialist 575-234-5713

Robert Duenas Environmental Protection Specialist 575-234-2229

Trishia Bad Bear, Hobbs Field Station Natural Resource Specialist 575-393-3612 Sundry ID 2719349

Sundry ID	2719349						
•						Cement	
Diver Trees	T	D-44	l amouth	T	Caalra		Natas
Plug Type	Тор	Bottom		Tag	Sacks	Class	Notes
Surface Plug	0.00	100.00		Tag/Verify			
Shoe Plug	1149.88			Tag/Verify			
Fresh Water @ 1300	1237.00						
Shoe Plug	2722.00	2850.00		Tag/Verify			
Yates @ 2952	2872.48	3002.00	129.52	If solid			
Base of Salt @ 2952	2872.48	3002.00	129.52	Tag/Verify			
Capitan Reef @ 3310	3226.90						
							Perf and squeeze
DV tool plug	3334.81	3469.00	134 19	Tag/Verify	939.00	С	from 3469' to surface. Circulate to surface. (In 939 sxs/Out 611 sxs) Verify at surface.
Shoe Plug	5094.04			Tag/Verify			,
Delaware @ 5210	5107.90	5260.00		If solid base no need to Tag (CIBP present and/or Mechanic al Integrity Test), If Perf & Sqz then Tag, Leak Test all CIBP if no Open Perforatio	46.00	C	Perf and Squeeze from 5260' to 5094'. WOC and Tag. (In 16 sxs/Out 30 sxs)
Bonesprings @ 8150	8018.50			If solid base no need to Tag (CIBP present and/or Mechanic al Integrity Test), If Perf & Sqz then Tag, Leak Test all CIBP if no Open Perforatio	25.00		Spot cement from 8200' to 8018'.

Wolfcamp @ 11290 Morrow @ 13245	11127.10 13062.55	11340.00 13295.00	212.90 232.45	If solid base no need to Tag (CIBP present and/or Mechanic al Integrity Test), If Perf & Sqz then Tag, Leak Test all CIBP if no Open Perforations If solid	25.00	Н	Spot cement from 11340' to 11127'.
Perforations Plug (If No CIBP)	13062.55	13295.00		Tag/Verify			
				If solid base no need to Tag (CIBP present and/or Mechanic al Integrity Test), If Perf & Sqz then Tag, Leak Test all CIBP if no Open			Set CIBP at 13489'. Spot cement from
CIBP Plug	13454.00	13489.00	35.00	Perforatio	51.00	Н	13489' to 13062'. Leak Test CIBP.
Shoe Plug	13935.73	14177.00	241.27	Tag/Verify			

No more than 2000' is to be allowed between plugs in open hole, and no more than 3000' between plugs in cased hole.

Class H >7500'

Class C<7500'

Fluid used to mix the cement in R111P shall be saturated with the salts common to the section penetrated, and in suitable proportions, but not more than 3% calcium chloride by weight of cement will be considered the desired mixture whenever possible.

Medium, Secretary: Top of salt to surface If no salt take the deepest fresh water or Karst Depth

High, Critical: Bottom of Karst to surface or Deepest fresh water, whichever is greater R111P: 50 Feet from Base of Salt to surface.

Class C: 1.32 ft^3/sx Class H: 1.06 ft^3/sx

Onshore Order 2.III.G Drilling Abandonment Requirements: "All formations bearing usable-quality water, oil, gas, or geothermal resources, and/or a prospectively valuable deposit of minerals shall be protected.

Cave Karst/Potash Cement	R111-P	50 Feet from Base of Salf to surf	ace
Shoe @ Shoe @ Shoe @	1212.00 2800.00 5196.00		
Shoe @	14127.00	TOC @ 9960.00	
Perforatons Top @	13539.00	Perforations 13619.00	
DV Tool @	3419.00	CIBP @ 13489.00	

District I
1625 N. French Dr., Hobbs, NM 88240
Phone: (575) 393-6161 Fax: (575) 393-0720

District II 811 S. First St., Artesia, NM 88210 Phone:(575) 748-1283 Fax:(575) 748-9720

District III 1000 Rio Brazos Rd., Aztec, NM 87410 Phone:(505) 334-6178 Fax:(505) 334-6170

1220 S. St Francis Dr., Santa Fe, NM 87505 Phone:(505) 476-3470 Fax:(505) 476-3462

**State of New Mexico Energy, Minerals and Natural Resources Oil Conservation Division** 1220 S. St Francis Dr. **Santa Fe, NM 87505** 

COMMENTS

Action 299744

#### **COMMENTS**

Operator:	OGRID:
COG OPERATING LLC	229137
600 W Illinois Ave	Action Number:
Midland, TX 79701	299744
	Action Type:
	[C-103] NOI Plug & Abandon (C-103F)

#### COMMENTS

C	reated By	Comment	Comment Date
	plmartinez	DATA ENTRY PM.	1/16/2024

District I
1625 N. French Dr., Hobbs, NM 88240
Phone: (575) 393-6161 Fax: (575) 393-0720

District II 811 S. First St., Artesia, NM 88210 Phone:(575) 748-1283 Fax:(575) 748-9720

District III 1000 Rio Brazos Rd., Aztec, NM 87410 Phone:(505) 334-6178 Fax:(505) 334-6170

1220 S. St Francis Dr., Santa Fe, NM 87505 Phone:(505) 476-3470 Fax:(505) 476-3462

**State of New Mexico Energy, Minerals and Natural Resources Oil Conservation Division** 1220 S. St Francis Dr. **Santa Fe, NM 87505** 

CONDITIONS

Action 299744

#### **CONDITIONS**

Operator:	OGRID:
COG OPERATING LLC	229137
600 W Illinois Ave	Action Number:
Midland, TX 79701	299744
	Action Type:
	[C-103] NOI Plug & Abandon (C-103F)

#### CONDITIONS

Created By		Condition Date
gcordero	None	1/16/2024