Sundry Print Report

Page 1 of 12

U.S. Department of the Interior

BUREAU OF LAND MANAGEMENT

Well Name: NAVAJO 28 Well Location: T29N / R14W / SEC 28 / County or Parish/State: SAN

SWNE / 36.7011024 / -108.3101844 JUAN / NM

Well Number: 1 Type of Well: CONVENTIONAL GAS Allottee or Tribe Name:

WELL SHIPROCK

Lease Number: 14206032168A **Unit or CA Name: Unit or CA Number:**

US Well Number: 3004530221 Well Status: Temporarily Abandoned **Operator: HILCORP ENERGY**

COMPANY

Notice of Intent

Sundry ID: 2774308

Type of Action: Plug and Abandonment Type of Submission: Notice of Intent

Date Sundry Submitted: 02/08/2024 Time Sundry Submitted: 03:01

Date proposed operation will begin: 02/26/2024

Procedure Description: Hilcorp Energy request permission to plug and abandon the subject well per the attached procedure, current and proposed wellbore schematics. A Pre-Disturbance Site Visit was conducted on 2/6/2024 with Roger Herrera, BLM, Bertha Spencer, BIA, Belinda Chee, Navajo Nation, and Dale Crawford, Hilcorp Energy Construction Foreman. The Re-Vegetation Plan is attached. A closed loop system will be used.

Surface Disturbance

Is any additional surface disturbance proposed?: No

NOI Attachments

Procedure Description

2024_02_08___NAVAJO_28_1___PA_NOI_BLM_Submitted_20240208150012.pdf

Page 2 of 12

ecgived by OCD: 2/9/2024 11:36:44 AM

Well Location: T29N / R14W / SEC 28 /

SWNE / 36.7011024 / -108.3101844

County or Parish/State: SAN JUAN / NM

Type of Well: CONVENTIONAL GAS WELL

Allottee or Tribe Name:

SHIPROCK

Lease Number: 14206032168A

Well Number: 1

Unit or CA Name:

Unit or CA Number:

US Well Number: 3004530221

Well Status: Temporarily Abandoned

Operator: HILCORP ENERGY

COMPANY

Conditions of Approval

Specialist Review

2774308_NOI_PnA_Navajo_28_1_3004530221_MHK_2.9.2024_20240209105700.pdf

General_Requirement_PxA_20240209100329.pdf

Operator

I certify that the foregoing is true and correct. Title 18 U.S.C. Section 1001 and Title 43 U.S.C. Section 1212, make it a crime for any person knowingly and willfully to make to any department or agency of the United States any false, fictitious or fraudulent statements or representations as to any matter within its jurisdiction. Electronic submission of Sundry Notices through this system satisfies regulations requiring a

Operator Electronic Signature: PRISCILLA SHORTY Signed on: FEB 08, 2024 03:00 PM

Name: HILCORP ENERGY COMPANY

Title: Regulatory Technician

Street Address: 382 ROAD 3100

State: NM City: AZTEC

Phone: (505) 324-5188

Email address: PSHORTY@HILCORP.COM

Field

Representative Name:

Street Address:

City: State: Zip:

Phone:

Email address:

BLM Point of Contact

Signature: Matthew Kade

BLM POC Name: MATTHEW H KADE BLM POC Title: Petroleum Engineer

BLM POC Phone: 5055647736 BLM POC Email Address: MKADE@BLM.GOV

Disposition: Approved Disposition Date: 02/09/2024



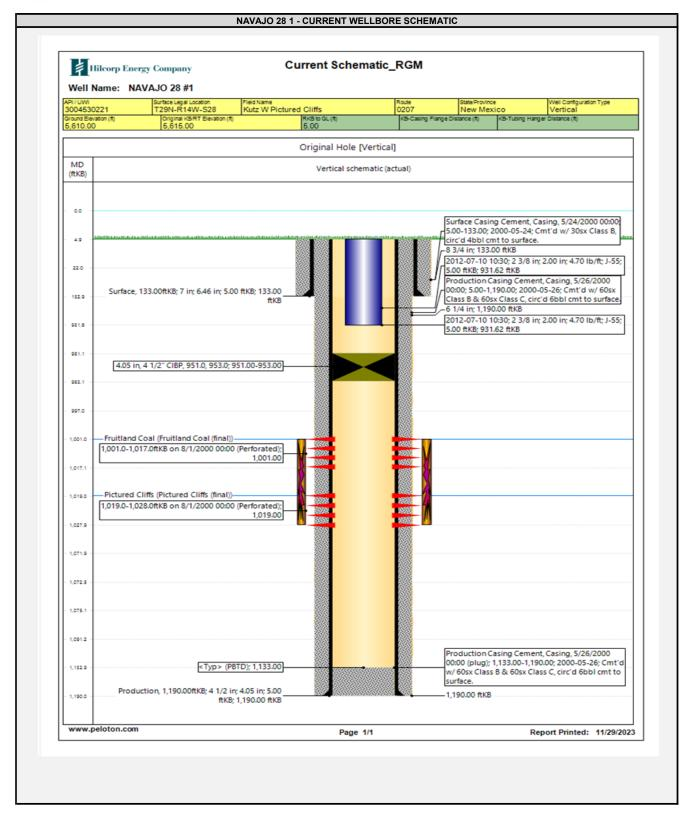
HILCORP ENERGY COMPANY NAVAJO 28 1 NOTICE OF INTENT TO PERMANENTLY ABANDON

API #: 3004530221

	JOB PROCEDURES					
✓ ✓	NMOCD BLM/Navajo	Contact OCD and BLM/Navajo 24 hrs prior to MIRU. Comply with all NMOCD, BLM & Navajo, and HEC safety and environmental regulations.				
1.	MIRU service rig	and associated equipment. Record all casing pressures on well.				
2.	Load well, ND tre	ee, NU BOPs and test.				
3.	POOH w/ 2-3/8"	production tbg, visually inspecting for holes, rack back (tbg was run as kill string after 2012 TA). RIH w/ tbg, tag CIBP @ 951'.				
4.	Plug #1 5' - 95	1' (FRD/PC Pool Top Perf 1,001') Mix and pump 62sx (15.1 bbl) Class III Select cmt above CIBP - will fill csg to surface.				
5.	LD tubing. ND B	OP and cut off wellhead below surface casing flange as per NMOCD. Top off cement at surface as needed. Weld new P&A maker.				
	Note Class III "S	elect" cement: Neat, 1.37yld, 14.6ppg, 6.64gpsx mix wtr.				

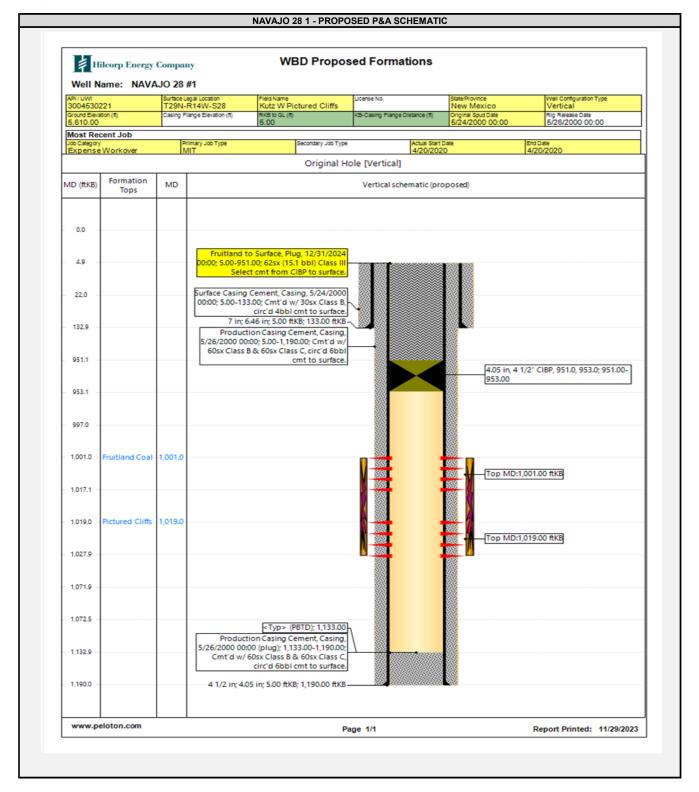


HILCORP ENERGY COMPANY NAVAJO 28 1 NOTICE OF INTENT TO PERMANENTLY ABANDON





HILCORP ENERGY COMPANY NAVAJO 28 1 NOTICE OF INTENT TO PERMANENTLY ABANDON



Hilcorp Energy P&A Final Reclamation Plan

Navajo 28 1

API: 30-045-30221

T29N-R14W-Sec. 28-Unit G

LAT: 36.700565 LONG: -108.310324 NAD 27 Footage: 1570' FNL & 1465' FEL San Juan County, NM

1. PRE- RECLAMATION SITE INSPECTION

A pre-reclamation site inspection was completed with Roger Herrera, from the BLM, Bertha Spencer Supv. Realty Specialist Navajo Region, Real Estate Services, Belinda Chee from Navajo Nation and Dale Crawford, Hilcorp Energy SJ South Construction Foreman on February 6, 2024.

2. LOCATION RECLAMATION PROCEDURE

- 1. Reclamation work will begin in summer.
- 2. Removal of all equipment, anchors, flowlines, cathodic, Electrical power and pipelines.
- 3. All trash and debris will be removed within a 50' buffer outside of the location disturbance during reclamation.
- 4. Test soil for contamination at stained sites.
- 5. Pull existing berms and edges to the center.
- 6. Rip compacted soil and walk down disturbed portion of well pad.
- 7. Add silt traps if needed.
- 8. Remove all gravel from berms, pads, and meter run.
- 9. Meter run will be removed. Strip pipeline back off location to the carsonite marker. Remove valve can.

3. ACCESS ROAD RECLAMATION PROCEDURE


- 1. The well access road will be ripped and contoured in.
- 2. Block at the main lease road with a berm and ditch.
- 3. Seed road.

4. **SEEDING PROCEDURE**

- 1. A crested wheat and rice grass seed mix will be used for all reclaimed and disturbed areas of the well pad and lease road.
- 2. Drill seed will be done where applicable, and all other disturbed areas will be broadcast seeded and harrowed. Broadcast seeding will be applied at a double the rate of seed.
- 3. Timing of the seeding will be when the ground is not frozen or saturated.

5. WEED MANAGEMENT

1. No noxious weeds were identified during this onsite.





UNITED STATES DEPARTMENT OF THE INTERIOR BUREAU OF LAND MANAGEMENT FARMINGTON DISTRICT OFFICE

6251 COLLEGE BLVD. FARMINGTON, NEW MEXICO 87402

AFMSS 2 Sundry ID 2774308

Attachment to Notice of Intent for Plug and Abandonment

Operator: Hilcorp Energy Company Well: Navajo 28 1 (API#30-045-30221)

NOTE: No BLM Geology Report was conducted for this plugging. Plugging is a wellbore fill-up and CBL run in 2002 shows TOC at 50'.

CONDITIONS OF APPROVAL

- 1. Plugging operations authorized are subject to the attached "General Requirements for Permanent Abandonment of Wells on Federal and Indian Lease."
- 2. **NOTIFICATION:** Farmington Office is to be notified at least 24 hours before the plugging operations commence at (505) 564-7750.
- 3. **Deadline of Completion of Operations:** Complete the plugging operation before February 9, 2025. If unable to meet deadline, notify the Bureau of Land Management's Farmington Field Office prior to the deadline via Sundry Notice (Form 3160-5) Notice of Intent detailing the reason for the delay and the date the well is to be plugged.

You are also required to place cement excesses per 4.2 and 4.4 of the attached General Requirements. Estimated minimum sacks provided here include the necessary excesses.

Office Hours: 7:45 a.m. to 4:30 p.m. / M. Kade (<u>mkade@blm.gov</u> / 505-564-7736)

GENERAL REQUIREMENTS FOR PERMANENT ABANDONMENT OF WELLS ON FEDERAL AND INDIAN LEASES FARMINGTON FIELD OFFICE

- 1.0 The approved plugging plans may contain variances from the following <u>minimum general</u> requirements.
 - 1.1 Modification of the approved plugging procedure is allowed only with the prior approval of the Authorized Officer, Farmington Field Office.
 - 1.2 Requirements may be added to address specific well conditions.
- 2.0 Materials used must be accurately measured. (densometer/scales)
- 3.0 A tank or lined pit must be used for containment of any fluids from the wellbore during plugging operations and all pits are to be fenced with woven wire. These pits will be fenced on three sides and once the rig leaves location, the fourth side will be fenced.
 - 3.1 Pits are not to be used for disposal of any hydrocarbons. If hydrocarbons are present in the pit, the fluids must be removed prior to filling in.
- 4.0 All cement plugs are to be placed through a work string. Cement may be bull-headed down the casing with prior approval. Cement caps on top of bridge plugs or cement retainers may be placed by dump bailer.
 - 4.1 The cement shall be as specified in the approved plugging plan.
 - 4.2 All cement plugs placed inside casing shall have sufficient volume to fill a minimum of 100' of the casing, or annular void(s) between casings, plus an excess volume sufficient to provide for 50 linear feet of fill above the plug.
 - 4.3 Surface plugs may be no less than 50' in length.
 - 4.4 All cement plugs placed to fill annular void(s) between casing and the formation shall be of sufficient volume to fill a minimum of 100' of the annular space plus 100% excess, calculated using the bit size, or 100' of annular capacity, determined from a caliper log, plus an excess volume sufficient to provide for 50 linear feet of fill above the plug.
 - 4.5 All cement plugs placed to fill an open hole shall be of sufficient volume to fill a minimum of 100' of hole, as calculated from a caliper log, plus an excess volume sufficient to provide for 50 linear feet of fill above the plug. In the absence of a caliper log, an excess of 100% shall be required.
 - 4.6 A cement bond log or other accepted cement evaluation tool is required to be run if one had not been previously ran or cement did not circulate to surface during the original casing cementing job or subsequent cementing jobs.

Page 1

- 5.0 All cement plugs spotted across, or above, any exposed zone(s), when; the wellbore is not full of fluid or the fluid level will not remain static, and in the case of lost circulation or partial returns during cement placement, shall be tested by tagging with the work string.
 - 5.1 The top of any cement plug verified by tagging must be at or above the depth specified in the approved plan, without regard to any excess.
 - 5.2 Testing will not be required for any cement plug that is mechanically contained by use of a bridge plug and/or cement retainer, if casing integrity has been established.
 - 5.3 Any cement plug which is the only isolating medium, for a fresh water interval or a zone containing a prospectively valuable deposit of minerals, shall be tested by tagging.
 - 5.4 If perforations are required below the surface casing shoe, a 30 minute minimum wait time will be required to determine if gas and/or water flows are present. If flow is present, the well will be shut-in for a minimum of one hour and the pressure recorded. Short or long term venting may be necessary to evacuate trapped gas. If only a water flow occurs with no associated gas, shut well in and record the pressures. Contact the Engineer as it may be necessary to change the cement weight and additives.
- 6.0 Before setting any cement plugs the hole needs to be rolled. All wells are to be controlled by means of a fluid that is to be of a weight and consistency necessary to stabilize the wellbore. This fluid shall be left in place as filler between all plugs.
 - 6.1 Drilling mud may be used as the wellbore fluid in open hole plugging operations.
 - 6.2 The wellbore fluid used in cased holes shall be of sufficient weight to balance known pore pressures in all exposed formations.
- 7.0 A blowout preventer and related equipment (BOPE) shall be installed and tested prior to working in a wellbore with any exposed zone(s); (1) that are over pressured, (2) where the pressures are unknown, or (3) known to contain H₂S.
- 8.0 Within 30 days after plugging work is completed, file a Sundry Notice, Subsequent Report of Abandonment (Form 3160-5), through the Automated Fluid Minerals Support System (AFMSS) with the Field Manager, Bureau of Land Management, 6251 College Blvd., Suite A, Farmington, NM 87402. The report should show the manner in which the plugging work was carried out, the extent, by depth(s), of cement plugs placed, and the size and location, by depth(s), of casing left in the well. Show date well was plugged.
- 9.0 All permanently abandoned wells are to be marked with a permanent monument as specified in 43 CFR 3162.6(d) and 43 CFR 3172.12(a)(10). Unless otherwise approved.
- 10.0 If this well is located in a Specially Designated Area (SDA), compliance with the appropriate seasonal closure requirements will be necessary.

All of the above are minimum requirements. Failure to comply with the above conditions of approval may result in an assessment for noncompliance and/or a Shut-in Order being issued pursuant to 43 CFR 3163.1. You are further advised that any instructions, orders or decisions issued by the Bureau of Land Management are subject to administrative review pursuant to 43 CFR 3165.3 and appeal pursuant to 43 CFR 3165.4 and 43 CFR 4.700.

(March 2023 Revision)

District I
1625 N. French Dr., Hobbs, NM 88240
Phone: (575) 393-6161 Fax: (575) 393-0720

District II 811 S. First St., Artesia, NM 88210 Phone:(575) 748-1283 Fax:(575) 748-9720

District III 1000 Rio Brazos Rd., Aztec, NM 87410 Phone:(505) 334-6178 Fax:(505) 334-6170

1220 S. St Francis Dr., Santa Fe, NM 87505 Phone:(505) 476-3470 Fax:(505) 476-3462

State of New Mexico Energy, Minerals and Natural Resources Oil Conservation Division 1220 S. St Francis Dr. **Santa Fe, NM 87505**

CONDITIONS

Action 313104

CONDITIONS

Operator:	OGRID:
HILCORP ENERGY COMPANY	372171
1111 Travis Street	Action Number:
Houston, TX 77002	313104
	Action Type:
	[C-103] NOI Plug & Abandon (C-103F)

CONDITIONS

Created By	Condition	Condition Date
mkuehling	Approved for record only	2/12/2024