Form 3160-5 (June 2019)

UNITED STATES DEPARTMENT OF THE INTERIOR

FORM APPROVED
OMB No. 1004-0137
Expires: October 31, 202

BUREAU OF LAND MANAGEMENT			5. Lease Serial No. NMNM14903				
Do not use this	NOTICES AND REP form for proposals Use Form 3160-3 (A	6. If Indian, Allottee or Tribe Name					
SUBMIT IN	TRIPLICATE - Other instr	7. If Unit of CA/Agreen	ment, Name and/or No.				
1. Type of Well							
Oil Well Gas V	<u>—</u>	8. Well Name and No.	8. Well Name and No. CORBIN/01				
2. Name of Operator COG OPERATI	NG LLC				9. API Well No. 30025	25453	
3a. Address 600 West Illinois Ave, M			(include area cod	e)	10. Field and Pool or E		
		(432) 683-744	13		CORBIN/CORBIN	~	
4. Location of Well (Footage, Sec., T., I SEC 20/T18S/R33E/NMP	R.,M., or Survey Description)			11. Country or Parish, S	State	
12. CHE	CK THE APPROPRIATE E	OX(ES) TO INI	DICATE NATUR	E OF NOT	TICE, REPORT OR OTH	ER DATA	
TYPE OF SUBMISSION			TY	PE OF AC	CTION		
✓ Notice of Intent	Acidize	Deep			oduction (Start/Resume) Water Shut-Off		
_	Alter Casing		aulic Fracturing	=	elamation	Well Integrity	
Subsequent Report	Casing Repair	=	Construction	_	complete	Other	
Final Abandanment Nation	Change Plans		and Abandon		nporarily Abandon		
Final Abandonment Notice 13. Describe Proposed or Completed C	Convert to Injection				ter Disposal	1 1	
the proposal is to deepen directions the Bond under which the work wi completion of the involved operation	ally or recomplete horizontal Il be perfonned or provide thons. If the operation results i	lly, give subsurfa e Bond No. on f n a multiple com	ce locations and rale with BLM/BIA upletion or recomp	neasured a A. Required oletion in a	and true vertical depths of d subsequent reports must a new interval, a Form 31	all pertinent markers and zones. Attach	
1. Tag existing 5 1/2" CIBP @	8547' w/ 35' cmt cap on t	op.					
2. Spot 25 sx cmt @ 5166-496	66'. WOC & Tag (8 5/8" S	hoe)					
3. Spot 55 sx cmt @ 3075-260	00'. WOC & Tag (8 5/8" D	VT & B/Salt)					
4. Spot 25 sx cmt @ 1700-150	00'. WOC & Tag (T/Salt)						
5. Spot 45 sx cmt @ 401' to s							
Cut off wellhead, verify cmt	at surface, weld on Dry H	lole Marker.					
14. I hereby certify that the foregoing is	s true and correct. Name (Pr	rinted/Typed)					

RUTH SHOCKENCY / Ph: (575) 703-8321	Regulatory Analyst Title					
Signature (Electronic Submission)	ate 06/	11/2024				
THE SPACE FOR FEDER	AL OR STATE OFICE USE					
Approved by						
LONG VO / Ph: (575) 988-5402 / Approved	Petroleum Engineer Title	07/22/2024 Date				
Conditions of approval, if any, are attached. Approval of this notice does not warrant or certify that the applicant holds legal or equitable title to those rights in the subject lease which would entitle the applicant to conduct operations thereon.						

Title 18 U.S.C Section 1001 and Title 43 U.S.C Section 1212, make it a crime for any person knowingly and willfully to make to any department or agency of the United States any false, fictitious or fraudulent statements or representations as to any matter within its jurisdiction.

(Instructions on page 2)

GENERAL INSTRUCTIONS

This form is designed for submitting proposals to perform certain well operations and reports of such operations when completed as indicated on Federal and Indian lands pursuant to applicable Federal law and regulations. Any necessary special instructions concerning the use of this form and the number of copies to be submitted, particularly with regard to local area or regional procedures and practices, are either shown below, will be issued by or may be obtained from the local Federal office.

SPECIFIC INSTRUCTIONS

Item 4 - Locations on Federal or Indian land should be described in accordance with Federal requirements. Consult the local Federal office for specific instructions.

Item 13: Proposals to abandon a well and subsequent reports of abandonment should include such special information as is required by the local Federal office. In addition, such proposals and reports should include reasons for the abandonment; data on any former or present productive zones or other zones with present significant fluid contents not sealed off by cement or otherwise; depths (top and bottom) and method of placement of cement plugs; mud or other material placed below, between and above plugs; amount, size, method of parting of any casing, liner or tubing pulled and the depth to the top of any tubing left in the hole; method of closing top of well and date well site conditioned for final inspection looking for approval of the abandonment. If the proposal will involve **hydraulic fracturing operations**, you must comply with 43 CFR 3162.3-3, including providing information about the protection of usable water. Operators should provide the best available information about all formations containing water and their depths. This information could include data and interpretation of resistivity logs run on nearby wells. Information may also be obtained from state or tribal regulatory agencies and from local BLM offices.

NOTICES

The privacy Act of 1974 and the regulation in 43 CFR 2.48(d) provide that you be furnished the following information in connection with information required by this application.

AUTHORITY: 30 U.S.C. 181 et seq., 351 et seq., 25 U.S.C. 396; 43 CFR 3160.

PRINCIPAL PURPOSE: The information is used to: (1) Evaluate, when appropriate, approve applications, and report completion of subsequent well operations, on a Federal or Indian lease; and (2) document for administrative use, information for the management, disposal and use of National Resource lands and resources, such as: (a) evaluating the equipment and procedures to be used during a proposed subsequent well operation and reviewing the completed well operations for compliance with the approved plan; (b) requesting and granting approval to perform those actions covered by 43 CFR 3162.3-2, 3162.3-3, and 3162.3-4; (c) reporting the beginning or resumption of production, as required by 43 CFR 3162.4-1(c)and (d) analyzing future applications to drill or modify operations in light of data obtained and methods used.

ROUTINE USES: Information from the record and/or the record will be transferred to appropriate Federal, State, local or foreign agencies, when relevant to civil, criminal or regulatory investigations or prosecutions in connection with congressional inquiries or to consumer reporting agencies to facilitate collection of debts owed the Government.

EFFECT OF NOT PROVIDING THE INFORMATION: Filing of this notice and report and disclosure of the information is mandatory for those subsequent well operations specified in 43 CFR 3162.3-2, 3162.3-4.

The Paperwork Reduction Act of 1995 requires us to inform you that:

The BLM collects this information to evaluate proposed and/or completed subsequent well operations on Federal or Indian oil and gas leases.

Response to this request is mandatory.

The BLM would like you to know that you do not have to respond to this or any other Federal agency-sponsored information collection unless it displays a currently valid OMB control number.

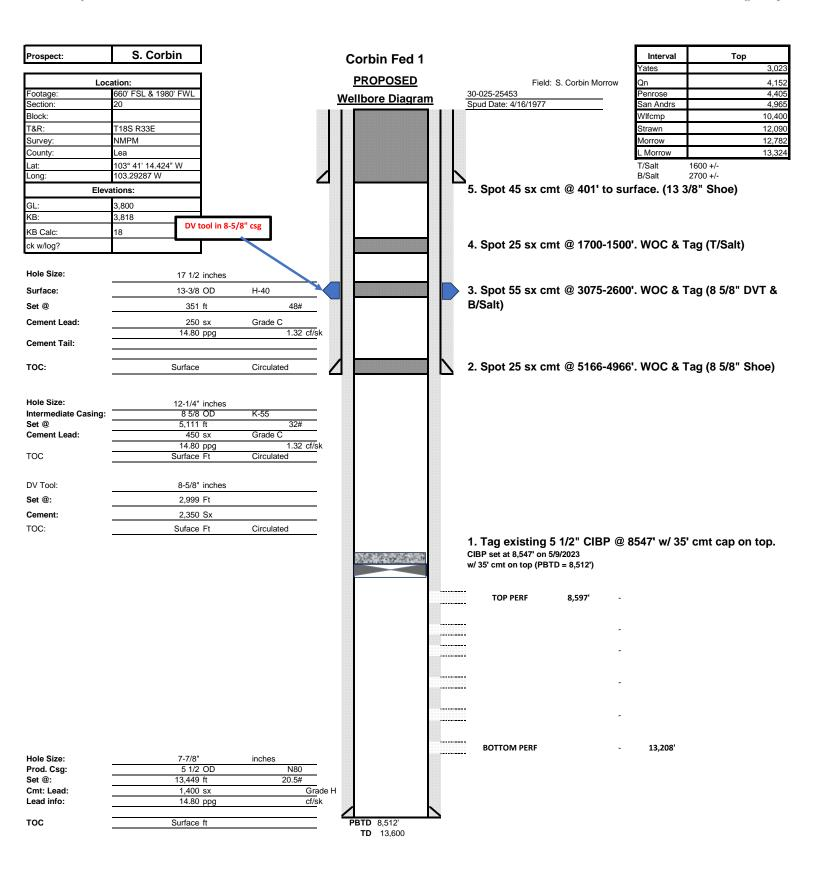
BURDEN HOURS STATEMENT: Public reporting burden for this form is estimated to average 8 hours per response, including the time for reviewing instructions, gathering and maintaining data, and completing and reviewing the form. Direct comments regarding the burden estimate or any other aspect of this form to U.S. Department of the Interior, Bureau of Land Management (1004-0137), Bureau Information Collection Clearance Officer (WO-630), 1849 C St., N.W., Mail Stop 401 LS, Washington, D.C. 20240


(Form 3160-5, page 2)

Additional Information

Location of Well

 $0. \ SHL: \ SESW \ / \ 660 \ FSL \ / \ 1980 \ FWL \ / \ TWSP: \ 18S \ / \ RANGE: \ 33E \ / \ SECTION: \ 20 \ / \ LAT: \ 32.7275009 \ / \ LONG: \ -103.6873975 \ (\ TVD: \ 0 \ feet, \ MD: \ 0 \ feet \)$ $BHL: \ SESW \ / \ 660 \ FSL \ / \ 1980 \ FWL \ / \ TWSP: \ 18S \ / \ SECTION: \ / \ LAT: \ 0.0 \ / \ LONG: \ 0.0 \ (\ TVD: \ 0 \ feet, \ MD: \ 0 \ feet \)$





Plug Abandonment NOI Proposed

OPERATOR NAME: COG Operating, LLC

LEASE NO.: NMNM14903

WELL NAME & NO.: Corbin Federal #1

US WELL NUMBER: 30-025-25453

LOCATION: Sec 20/T18S/R33E

COUNTY: Lea, NM

- 1. Tag existing 5 1/2" CIBP @ 8547' w/ 35' cmt cap on top.
- 2. Spot 25 sx cmt @ 5166-4966'. WOC & Tag (8 5/8" Shoe)
- 3. Spot 55 sx cmt @ 3075-2600'. WOC & Tag (8 5/8" DVT & B/Salt)
- 4. Spot 25 sx cmt @ 1700-1500'. WOC & Tag (T/Salt)
- 5. Spot 45 sx cmt @ 401' to surface. (13 3/8" Shoe)
- 6. Cut off wellhead, verify cmt at surface, weld on Dry Hole Marker.

U.S. Department of the Interior BUREAU OF LAND MANAGEMENT Sundry Print Report

Page 7 of 23

Well Name: CORBIN

Well Location: T18S / R33E / SEC 20 /

SESW / 32.7275009 / -103.6873975

County or Parish/State: LEA /

NM

Well Number: 01

Type of Well: OIL WELL

Allottee or Tribe Name:

Lease Number: NMNM14903

Unit or CA Name:

Unit or CA Number:

US Well Number: 3002525453

Operator: COG OPERATING LLC

LONG VO

Digitally signed by LONG VO Date: 2024.07.22 14:26:54 -05'00'

Notice of Intent

Sundry ID: 2794604

Type of Submission: Notice of Intent

Type of Action: Plug and Abandonment

Date Sundry Submitted: 06/11/2024

Time Sundry Submitted: 08:21

Date proposed operation will begin: 08/20/2024

Procedure Description: 1. Tag existing 5 1/2" CIBP @ 8547' w/ 35' cmt cap on top. 2. Spot 25 sx cmt @ 5166-4966'. WOC & Tag (8 5/8" Shoe) 3. Spot 55 sx cmt @ 3075-2600' WOC & Tag (8 5/8" DVT & B/Salt) 4. Spot 25 sx cmt @ 1700-1500'. WOC & Tag (T/Salt) 5. Spot 45 sx cmt @ 401' to surface. (13 3/8" Shoe) 6. Cut off wellhead, verify cmt at surface, weld on Dry Hole Marker.

See attached.

Surface Disturbance

Is any additional surface disturbance proposed?: No

NOI Attachments

Procedure Description

Corbin_Federal_1_Proposed_WBD_20240611082045.pdf

Corbin_Federal_1_Current_WBD_20240611082027.pdf

Corbin_Federal_1_Proposed_NOI_20240611082008.pdf

APPROVAL SUBJECT TO GENERAL REQUIREMENTS AND SPECIAL STIPULATIONS ATTACHED Well Name: CORBIN

Well Location: T18S / R33E / SEC 20 / SESW / 32.7275009 / -103.6873975

County or Parish/State: LEA /

NM

Well Number: 01

Type of Well: OIL WELL

Allottee or Tribe Name:

Lease Number: NMNM14903

Unit or CA Name:

Unit or CA Number:

US Well Number: 3002525453

Operator: COG OPERATING LLC

Operator

I certify that the foregoing is true and correct. Title 18 U.S.C. Section 1001 and Title 43 U.S.C. Section 1212, make it a crime for any person knowingly and willfully to make to any department or agency of the United States any false, fictitious or fraudulent statements or representations as to any matter within its jurisdiction. Electronic submission of Sundry Notices through this system satisfies regulations requiring a

Operator Electronic Signature: RUTH SHOCKENCY

Signed on: JUN 11, 2024 08:21 AM

Name: COG OPERATING LLC

Title: Regulatory Analyst

Street Address: 600 W. ILLINOIS AVE.

City: MIDLAND

State: TX

Phone: (575) 703-8321

Email address: RUTH.SHOCKENCY@CONOCOPHILLIPS.COM

Field

Representative Name:

Street Address:

City:

State:

Zip:

Phone:

Email address:

Low Karst, Chicken

Form 3160-5 (June 2019)

UNITED STATES DEPARTMENT OF THE INTERIOR **BUREAU OF LAND MANAGEMENT**

FORM APPROVED OMB No. 1004-0137 Expires: October 31, 2021

}	-			_
5.	Lease	Serial	No.	NMNM14903

SUNDRY NOTICES AND REPORTS ON WELLS

Do not use this t abandoned well.	form for proposals t Use Form 3160-3 (A	o. If moian, Anottee or	Tribe Name			
SUBMIT IN	TRIPLICATE - Other instru	uctions on page 2		7. If Unit of CA/Agreen	ment, Name and/or No.	
1. Type of Well						
✓ Oil Well Gas W	I			8. Well Name and No.	CORBIN/01	
2. Name of Operator COG OPERATION				9. API Well No. 30025	25453	
3a. Address 600 West Illinois Ave, N	lidland, TX 79701	3b. Phone No. (include area code	2)	10. Field and Pool or E	xploratory Area	
		(432) 683-7443		CORBIN/CORBIN		
4. Location of Well (Footage, Sec., T.,R	.,M., or Survey Description)			11. Country or Parish, S	State	
SEC 20/T18S/R33E/NMP				LEA/NM		
12. CHE	CK THE APPROPRIATE BO	OX(ES) TO INDICATE NATURE	E OF NOTI	CE, REPORT OR OTH	ER DATA	
TYPE OF SUBMISSION		TY	PE OF ACT	LION		
✓ Notice of Intent	Acidize	Deepen	Prod	uction (Start/Resume)	Water Shut-Off	
	Alter Casing	Hydraulic Fracturing	Recla	amation	Well Integrity	
Subsequent Report	Casing Repair	New Construction	Reco	mplete	Other	
,	Change Plans	✓ Plug and Abandon	Tem	oorarily Abandon		
Final Abandonment Notice	Convert to Injection	formand C =	Wate	r Disposal		
13. Describe Proposed or Completed O	peration: Clearly state all per	rtinent details, including estimated	1 starting da	ate of any proposed work	k and approximate duration thereof. If	

- the proposal is to deepen directionally or recomplete horizontally, give subsurface locations and measured and true vertical depths of all pertinent markers and zones. Attach the Bond under which the work will be perfonned or provide the Bond No. on file with BLM/BIA. Required subsequent reports must be filed within 30 days following completion of the involved operations. If the operation results in a multiple completion or recompletion in a new interval, a Form 3160-4 must be filed once testing has been completed. Final Abandonment Notices must be filed only after all requirements, including reclamation, have been completed and the operator has detennined that the site is ready for final inspection.)
 - 1. Tag existing 5 1/2" CIBP @ 8547' w/ 35' cmt cap on top.
 - 2. Spot 25 sx cmt @ 5166-4966'. WOC & Tag (8 5/8" Shoe)
 - 3. Spot 55 sx cmt @ 3075-2600'. WOC & Tag (8 5/8" DVT & B/Salt)
 - 4. Spot 25 sx cmt @ 1700-1500'. WOC & Tag (T/Salt)
 - 5. Spot 45 sx cmt @ 401' to surface. (13 3/8" Shoe)
 - 6. Cut off wellhead, verify cmt at surface, weld on Dry Hole Marker.

14. I hereby certify that the foregoing is true and correct. Name (Printed Typed) RUTH SHOCKENCY / Ph: (575) 703-8321	Regulatory Analyst
Signature (Electronic Submission)	Date 06/11/2024
THE SPACE FOR FED	ERAL OR STATE OFICE USE
Approved by Long Vo	Title Petroleum Engineer Date 7/22/2024
Conditions of approval, if any, are attached. Approval of this notice does not warran certify that the applicant holds legal or equitable title to those rights in the subject le which would entitle the applicant to conduct operations thereon.	or office CFO
Title 18 U.S.C Section 1001 and Title 43 U.S.C Section 1212, make it a crime for ar any false, fictitious or fraudulent statements or representations as to any matter with	y person knowingly and willfully to make to any department or agency of the United State its jurisdiction.

(Instructions on page 2)

GENERAL INSTRUCTIONS

This form is designed for submitting proposals to perform certain well operations and reports of such operations when completed as indicated on Federal and Indian lands pursuant to applicable Federal law and regulations. Any necessary special instructions concerning the use of this form and the number of copies to be submitted, particularly with regard to local area or regional procedures and practices, are either shown below, will be issued by or may be obtained from the local Federal office.

SPECIFIC INSTRUCTIONS

Item 4 - Locations on Federal or Indian land should be described in accordance with Federal requirements. Consult the local Federal office for specific instructions.

Item 13: Proposals to abandon a well and subsequent reports of abandonment should include such special information as is required by the local Federal office. In addition, such proposals and reports should include reasons for the abandonment; data on any former or present productive zones or other zones with present significant fluid contents not sealed off by cement or otherwise; depths (top and bottom) and method of placement of cement plugs; mud or other material placed below, between and above plugs; amount, size, method of parting of any casing, liner or tubing pulled and the depth to the top of any tubing left in the hole; method of closing top of well and date well site conditioned for final inspection looking for approval of the abandonment. If the proposal will involve **hydraulic fracturing operations**, you must comply with 43 CFR 3162.3-3, including providing information about the protection of usable water. Operators should provide the best available information about all formations containing water and their depths. This information could include data and interpretation of resistivity logs run on nearby wells. Information may also be obtained from state or tribal regulatory agencies and from local BLM offices.

NOTICES

The privacy Act of 1974 and the regulation in 43 CFR 2.48(d) provide that you be furnished the following information in connection with information required by this application.

AUTHORITY: 30 U.S.C. 181 et seq., 351 et seq., 25 U.S.C. 396; 43 CFR 3160.

PRINCIPAL PURPOSE: The information is used to: (1) Evaluate, when appropriate, approve applications, and report completion of subsequent well operations, on a Federal or Indian lease; and (2) document for administrative use, information for the management, disposal and use of National Resource lands and resources, such as: (a) evaluating the equipment and procedures to be used during a proposed subsequent well operation and reviewing the completed well operations for compliance with the approved plan; (b) requesting and granting approval to perform those actions covered by 43 CFR 3162.3-2, 3162.3-3, and 3162.3-4; (c) reporting the beginning or resumption of production, as required by 43 CFR 3162.4-1(c)and (d) analyzing future applications to drill or modify operations in light of data obtained and methods used.

ROUTINE USES: Information from the record and/or the record will be transferred to appropriate Federal, State, local or foreign agencies, when relevant to civil, criminal or regulatory investigations or prosecutions in connection with congressional inquiries or to consumer reporting agencies to facilitate collection of debts owed the Government.

EFFECT OF NOT PROVIDING THE INFORMATION: Filing of this notice and report and disclosure of the information is mandatory for those subsequent well operations specified in 43 CFR 3162.3-2, 3162.3-3, 3162.3-4.

The Paperwork Reduction Act of 1995 requires us to inform you that:

The BLM collects this information to evaluate proposed and/or completed subsequent well operations on Federal or Indian oil and gas leases.

Response to this request is mandatory.

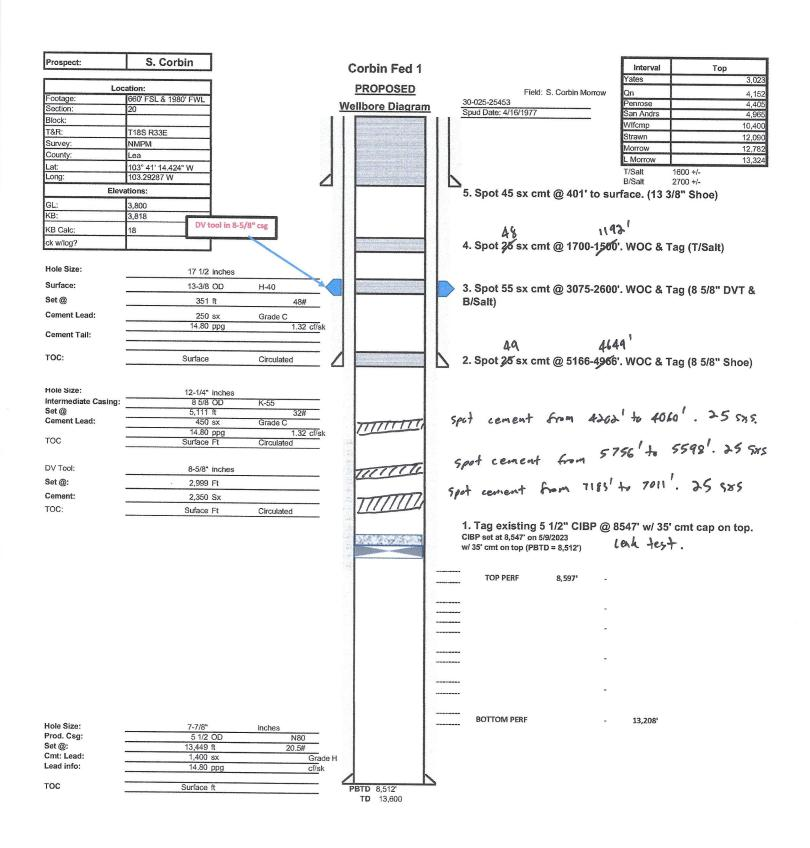
The BLM would like you to know that you do not have to respond to this or any other Federal agency-sponsored information collection unless it displays a currently valid OMB control number.

BURDEN HOURS STATEMENT: Public reporting burden for this form is estimated to average 8 hours per response, including the time for reviewing instructions, gathering and maintaining data, and completing and reviewing the form. Direct comments regarding the burden estimate or any other aspect of this form to U.S. Department of the Interior, Bureau of Land Management (1004-0137), Bureau Information Collection Clearance Officer (WO-630), 1849 C St., N.W., Mail Stop 401 LS, Washington, D.C. 20240

Additional Information

Location of Well

 $0. \ SHL: \ SESW \ / \ 660 \ FSL \ / \ 1980 \ FWL \ / \ TWSP: \ 18S \ / \ RANGE: \ 33E \ / \ SECTION: \ 20 \ / \ LAT: \ 32.7275009 \ / \ LONG: \ -103.6873975 \ (\ TVD: \ 0 \ feet, \ MD: \ 0 \ feet, \ MD: \ 0 \ feet \)$ BHL: \ SESW \ / \ 660 \ FSL \ / \ 1980 \ FWL \ / \ TWSP: \ 18S \ / \ SECTION: \ / \ LAT: \ 0.0 \ / \ LONG: \ 0.0 \ (\ TVD: \ 0 \ feet, \ MD: \ 0 \ feet \)



* Run CBL from CIBI to Surface.

Plug Abandonment NOI Proposed

OPERATOR NAME: COG Operating, LLC

LEASE NO.: NMNM14903

WELL NAME & NO.: Corbin Federal #1

US WELL NUMBER: 30-025-25453

LOCATION: Sec 20/T18S/R33E

COUNTY: Lea, NM


- 1. Tag existing 5 1/2" CIBP @ 8547' w/ 35' cmt cap on top. Leak test casing.
- 2. Spot 25 sx cmt @ 5166-4966. WOC & Tag (8 5/8" Shoe)
- 3. Spot 55 sx cmt @ 3075-2600'. WOC & Tag (8 5/8" DVT & B/Salt)
- 4. Spot 25 sx cmt @ 1700-1500. WOC & Tag (T/Salt)
- 5. Spot 45 sx cmt @ 401' to surface. (13 3/8" Shoe)
- 6. Cut off wellhead, verify cmt at surface, weld on Dry Hole Marker.

Spot cement from 7183' to 7611'. (Bone Springs@7133') 25 sacks class C.

Spot cement from 5756' to 5598'. (Deleware @5706') 25 sacks class C.

9 Spot cement from 4202' to 4060'. (Queen @ 4152') 25 sacks class C.

* Run CBL from CIBP to surface.



BUREAU OF LAND MANAGEMENT Carlsbad Field Office 620 East Greene Street Carlsbad, New Mexico 88220 575-234-5972

Permanent Abandonment of Federal Wells Conditions of Approval (LPC Habitat)

Failure to comply with the following Conditions of Approval may result in a Notice of Incidents of Noncompliance (INC) in accordance with 43 CFR 3163.1.

1. Plugging operations shall commence within <u>ninety (90)</u> days from the approval date of this Notice of Intent to Abandon.

If you are unable to plug the well by the 90th day provide this office, prior to the 90th day, with the reason for not meeting the deadline and a date when we can expect the well to be plugged. Failure to do so will result in enforcement action.

The rig used for the plugging procedure cannot be released and moved off without the prior approval of the authorized officer. Failure to do so may result in enforcement action.

- 2. <u>Notification:</u> Contact the appropriate BLM office at least 24 hours prior to the commencing of any plugging operations. For wells in Chaves and Roosevelt County, call 575-627-0272; Eddy County, call 575-361-2822; Lea County, call 575-689-5981.
- 3. <u>Blowout Preventers</u>: A blowout preventer (BOP), as appropriate, shall be installed before commencing any plugging operation. The BOP must be installed and maintained as per API and manufacturer recommendations. The minimum BOP requirement is a 2M system for a well not deeper than 9,090 feet; a 3M system for a well not deeper than 13,636 feet; and a 5M system for a well not deeper than 22,727 feet.
- 4. <u>Mud Requirement:</u> Mud shall be placed between all plugs. Minimum consistency of plugging mud shall be obtained by mixing at the rate of 25 sacks (50 pounds each) of gel per 100 barrels of **fresh** water. Minimum nine (9) pounds per gallon.
- 5. <u>Cement Requirement</u>: Sufficient cement shall be used to bring any required plug to the specified depth and length. Any given cement volumes on the proposed plugging procedure are merely estimates and are not final. Unless specific approval is received, no plug except the surface plug shall be less than 25 sacks of cement. Any plug that requires a tag will have a minimum WOC time of 4 hours for Class C or accelerated cement (calcium chloride) and 6 hours for Class H. Tagging the plug means running in the hole with a string of tubing or drill pipe and placing sufficient weight on the plug to ensure its integrity. Other methods of tagging the plug may be approved by the BLM authorized officer or BLM field representative.

In lieu of a cement plug across perforations in a cased hole (not for any other plugs), a bridge plug set within 50 feet to 100 feet above the perforations shall be capped with 25 sacks of cement. If a

bailer is used to cap this plug, 35 feet of cement shall be sufficient. **Before pumping or bailing** cement on top of CIBP, tag will be required to verify depth. Based on depth, a tag of the cement may be deemed necessary.

Unless otherwise specified in the approved procedure, the cement plug shall consist of either Neat Class "C", for up to 7,500 feet of depth or Neat Class "H", for deeper than 7,500 feet plugs.

Fluid used to mix the cement in R111Q shall be saturated with the salts common to the section penetrated, and in suitable proportions but not less than 1% and not more than 3% calcium chloride by weight of cement will be considered the desired mixture whenever possible.

6. Below Ground Level Cap (Lesser Prairie-Chicken Habitat): All casing shall be cut-off at the base of the cellar or 3 feet below final restored ground level (whichever is deeper). The BLM is to be notified BY PHONE (numbers listed in 2. Notifications) a minimum of 4 hours prior to the wellhead being cut off to verify that cement is to surface in the casing and all annuluses. Wellhead cut off shall commence within ten (10) calendar days of the well being plugged. If the cut off cannot be done by the 10th day, the BLM is to be contacted with justification to receive an extension for completing the cut off.

Upon the plugging and subsequent abandonment of wells that are located in lesser prairie-chicken habitat, the casings shall be cut-off at the base of the cellar or 3 feet below final restored ground level (whichever is deeper). The well bore shall then be covered with a metal plate at least ¼ inch thick and welded in place. A weep hole shall be left in the plate and/or casing. The following information shall be permanently inscribed on the plate: well name and number, name of operator, lease serial number, surveyed location (quarter-quarter section, section, township and range or other authorized survey designation acceptable to the authorized officer such as metes and bounds).

NMOCD also requires the operator to notify NMOCD when this type of dry hole marker is used. This can be done on the subsequent report of abandonment which is submitted to the BLM after the well is plugged. State that a below ground cap was installed as required in the COA's from the BLM.

- 7. <u>Subsequent Plugging Reporting:</u> Within 30 days after plugging work is completed, file one original and three copies of the Subsequent Report of Abandonment, Form 3160-5 to BLM. The report should give in detail the manner in which the plugging work was carried out, the extent (by depths) of cement plugs placed, and the size and location (by depths) of casing left in the well. **Show date well was plugged.**
- 8. <u>Trash:</u> All trash, junk and other waste material shall be contained in trash cages or bins to prevent scattering and will be removed and deposited in an approved sanitary landfill. Burial on site is not permitted.

Following the submission and approval of the Subsequent Report of Abandonment, surface restoration will be required. See attached reclamation objectives.

Timing Limitation Stipulation/ Condition of Approval for Lesser Prairie-Chicken:

From March 1st through June 15th annually, abandonment activities will be allowed except between the hours from 3:00 am and 9:00 am. Normal vehicle use on existing roads will not be restricted



United States Department of the Interior

BUREAU OF LAND MANAGEMENT

Carlsbad Field Office 620 E. Greene St. Carlsbad, New Mexico 88220-6292 www.blm.gov/nm



In Reply Refer To: 1310

Reclamation Objectives and Procedures

Reclamation Objective: Oil and gas development is one of many uses of the public lands and resources. While development may have a short- or long-term effect on the land, successful reclamation can ensure the effect is not permanent. During the life of the development, all disturbed areas not needed for active support of production operations should undergo "interim" reclamation in order to minimize the environmental impacts of development on other resources and uses. At final abandonment, well locations, production facilities, and access roads must undergo "final" reclamation so that the character and productivity of the land and water are restored.

The long-term objective of final reclamation is to set the course for eventual ecosystem restoration, including the restoration of the natural vegetation community, hydrology, and wildlife habitats. In most cases this means returning the land to a condition approximating or equal to that which existed prior to the disturbance. The final goal of reclamation is to restore the character of the land and water to its pre-disturbance condition. The operator is generally not responsible for achieving full ecological restoration of the site. Instead, the operator must achieve the short-term stability, visual, hydrological, and productivity objectives of the surface management agency and take steps necessary to ensure that long-term objectives will be reached through natural processes.

To achieve these objectives, remove any/all contaminants, scrap/trash, equipment, pipelines and powerlines (Contact service companies, allowing plenty of time to have the risers and power lines and poles removed prior to reclamation, don't wait till the last day and try to get them to remove infrastructure). Strip and remove caliche, contour the location to blend with the surrounding landscape, re-distribute the native soils, provide erosion control as needed, rip (across the slope and seed as specified in the original APD COA. This will apply to well pads, facilities, and access roads. Barricade access road at the starting point. If reserve pits have not reclaimed due to salts or other contaminants, submit a plan for approval, as to how you propose to provide adequate restoration of the pit area.

- 1. The Application for Permit to Drill or Reenter (APD, Form 3160-3), Surface Use Plan of Operations must include adequate measures for stabilization and reclamation of disturbed lands. Oil and Gas operators must plan for reclamation, both interim and final, up front in the APD process as per Onshore Oil and Gas Order No. 1.
- 2. For wells and/or access roads not having an approved plan, or an inadequate plan for surface reclamation (either interim or final reclamation), the operator must submit a proposal describing the procedures for reclamation. For interim reclamation, the appropriate time for submittal would be when filing the Well Completion or Recompletion Report and Log (Form 3160-4). For final reclamation, the appropriate time for submittal would be when filing the Notice of Intent, or the Subsequent Report of Abandonment, Sundry Notices and Reports on Wells (Form 3160-5). Interim reclamation is to be completed within 6 months of well abandonment.
- The operator must file a Subsequent Report Plug and Abandonment (Form 3160-5) following the plugging of a well
- 4. Previous instruction had you waiting for a BLM specialist to inspect the location and provide you with reclamation requirements. If you have an approved Surface Use Plan of Operation and/or an approved Sundry

Notice, you are free to proceed with reclamation as per approved APD. If you have issues or concerns, contact a BLM specialist to assist you. It would be in your interest to have a BLM specialist look at the location and access road prior to the removal of reclamation equipment to ensure that it meets BLM objectives. Upon conclusion submit a Form 3160-5, Subsequent Report of Reclamation. This will prompt a specialist to inspect the location to verify work was completed as per approved plans.

- 5. The approved Subsequent Report of Reclamation will be your notice that the native soils, contour and seedbed have been reestablished. If the BLM objectives have not been met the operator will be notified and corrective actions may be required.
- 6. It is the responsibility of the operator to monitor these locations and/or access roads until such time as the operator feels that the BLM objective has been met. If after two growing seasons the location and/or access roads are not showing the potential for successful revegetation, additional actions may be needed. When you feel the BLM objectives have been met submit a Final Abandonment Notice (FAN), Form 3160-5, stating that all reclamation requirements have been achieved and the location and/or access road is ready for a final abandonment inspection.
- 7. At this time the BLM specialist will inspect the location and/or access road. If the native soils and contour have been restored, and the revegetation is successful, the FAN will be approved, releasing the operator of any further liability of the location and/or access road. If the location and/or access road have not achieved the objective, you will be notified as to additional work needed or additional time being needed to achieve the objective.

If there are any questions, please feel free to contact any of the following specialists:

Jim Amos

Supervisory Petroleum Engineering Tech/Environmental Protection Specialist 575-234-5909 (Office), 575-361-2648 (Cell)

Arthur Arias Environmental Protection Specialist 575-234-6230

Crisha Morgan Environmental Protection Specialist 575-234-5987

Jose Martinez-Colon Environmental Protection Specialist 575-234-5951

Mark Mattozzi Environmental Protection Specialist 575-234-5713

Robert Duenas Environmental Protection Specialist 575-234-2229

Doris Lauger Martinez Environmental Protection Specialist 575-234-5926

Jaden Johnston Environmental Protection Asst. (Intern) 575-234-6252

Sundry ID	2794604						
Plug Type	Тор	Bottom	Length	Tag	Sacks	Cement Class	Notes
Surface Plug	0.00	100.00	100.00	Tag/Verify	25.00	С	Spot cement from 100' to surface. Verify at surface.
							Spot cement from
13.375 inch- Shoe Plug	297.49	401.00	103.51	Tag/Verify	25.00	С	401' to 297'. WOC and Tag.
							Spot cement from 1305' to 1192. WOC
Base of Salt @ 1255 DV tool plug	1192.45 2919.01	1305.00 3049.00	112.55 129.99	Tag/Verify Tag/Verify	25.00	C	and Tag.
				If solid base no need to Tag (CIBP present and/or Mechanic al Integrity Test), If Perf & Sqz then Tag, Leak Test all CIBP if no Open Perforatio			Spot cement from 3073' to 2919'.
Yates @ 3023	2942.77	3073.00	130.23	ns	25.00	С	WOC and Tag.
				If solid base no need to Tag (CIBP present and/or Mechanic al Integrity Test), If Perf & Sqz then Tag, Leak Test all CIBP if no Open Perforatio			Spot cement from
Queen @ 4152	4060.48	4202.00	141.52	ns If solid	25.00	С	4202' to 4060'.
Capitan Reef @ 4747	4649.53	4797.00	147.47	base no			

	1						1
				If solid base no need to Tag (CIBP present and/or Mechanic al Integrity Test), If Perf & Sqz then Tag, Leak Test all CIBP if no Open Perforatio			
San Andres @ 4965	4865.35	5015.00	149.65	ns			Spot cement from
8.625 inch- Shoe Plug	5009.89	5161.00		Tag/Verify	49.00		5161' to 4649'. WOC and Tag.
Delaware @ 5706	5598.94	5756.00		If solid base no need to Tag (CIBP present and/or Mechanic al Integrity Test), If Perf & Sqz then Tag, Leak Test all CIBP if no Open Perforatio ns	25.00	С	Spot cement from 5756' to 5598'.
				base no			
Bonesprings @ 7133	7011.67	7183.00	171.33	need to Tag	25.00	С	Spot cement from 7183' to 7011'.
				If solid base no need to Tag (CIBP present and/or Mechanic al Integrity Test), If Perf & Sqz then Tag, Leak Test all CIBP if no Open Perforatio			Tag CIBP at 8547' at 8512'. Leak test CIBP. Run CBL from CIBP to
CIBP Plug	8512.00	8547.00	35.00	ns			surface.
Perforations Plug (If No CIBP)	8547.00	13258.00	4711.00	Tag/Verify			

	1				1
				If solid base no need to Tag (CIBP present and/or Mechanic al Integrity Test), If Perf & Sqz then Tag, Leak Test all CIBP if no Open Perforatio	
Wolfcamp @ 10400	10246.00	10450.00			
Strawn @ 12090	11919.10	12140.00		If solid base no need to Tag (CIBP present and/or Mechanic al Integrity Test), If Perf & Sqz then Tag, Leak Test all CIBP if no Open Perforatio ns	
Statility 12000	11515.10	12 140.00		If solid base no need to Tag (CIBP present and/or Mechanic al Integrity Test), If Perf & Sqz then Tag, Leak Test all CIBP if no Open Perforatio	
Morrow @ 12782	12604.18	12832.00	227.82	ns	
5.5 inch- Shoe Plug	13263.52	13498.00	234.48	Tag/Verify	

No more than 2000' is to be allowed between plugs in open hole, and no more than 3000' between plugs in cased hole. Class H >7500' Class C<7500'

Fluid used to mix the cement in R111P shall be saturated with the salts common to the section penetrated, and in suitable proportions, but not more than 3% calcium chloride by weight of cement will be considered the desired mixture whenever possible.

Medium, Secretary: Top of salt to surface If no salt take the deepest fresh water or Karst Depth

High, Critical: Bottom of Karst to surface or Deepest fresh water, whichever is greater R111P: 50 Feet from Base of Salt to surface.

Class C: 1.32 ft^3/sx Class H: 1.06 ft^3/sx

Onshore Order 2.III.G Drilling Abandonment Requirements: "All formations bearing usable-quality water, oil, gas, or geothermal resources, and/or a prospectively valuable deposit of minerals shall be protected.

Cave Karst/Potash Cement Requirement:	<u>Low</u>		
13.375 inch- Shoe Plug @ 8.625 inch- Shoe Plug @ 5.5 inch- Shoe Plug @	351.00 5111.00 13448.00		
Perforatons Top @	8597.00	Perforations Bottom @	13208.00
DV Tool @	2999.00	CIBP @	8547.00

District I 1625 N. French Dr., Hobbs, NM 88240 Phone: (575) 393-6161 Fax: (575) 393-0720

District II

811 S. First St., Artesia, NM 88210 Phone: (575) 748-1283 Fax: (575) 748-9720 District III

1000 Rio Brazos Rd., Aztec, NM 87410 Phone:(505) 334-6178 Fax:(505) 334-6170

1220 S. St Francis Dr., Santa Fe, NM 87505 Phone:(505) 476-3470 Fax:(505) 476-3462

State of New Mexico Energy, Minerals and Natural Resources Oil Conservation Division 1220 S. St Francis Dr. **Santa Fe, NM 87505**

CONDITIONS

Action 367873

CONDITIONS

Operator:	OGRID:
COG OPERATING LLC	229137
600 W Illinois Ave	Action Number:
Midland, TX 79701	367873
	Action Type:
	[C-103] NOI Plug & Abandon (C-103F)

CONDITIONS

Created By	Condition	Condition Date
gcordero	CBL must be submitted to OCD via OCD Permitting prior to submitting C-103P. must run CBL from 8547 to surface is one is not available approved to plug per BLM approved plugging plan	8/2/2024