

U.S. Department of the Interior BUREAU OF LAND MANAGEMENT

Sundry Print Reports

Well Name: PURE GOLD B Well Location: T23S / R31E / SEC 20 / County or Parish/State: EDDY /

NESW / 32.2870812 / -103.8008455

Well Number: 11 Type of Well: OIL WELL Allottee or Tribe Name:

Lease Number: NMNM38463 Unit or CA Name: Unit or CA Number:

**US Well Number:** 3001535302 **Operator:** OXY USA INCORPORATED

## **Notice of Intent**

**Sundry ID: 2798940** 

Type of Submission: Notice of Intent

Type of Action: Plug and Abandonment

Date Sundry Submitted: 07/03/2024 Time Sundry Submitted: 11:18

Date proposed operation will begin: 08/04/2024

Procedure Description: THE CURRENT WELLBORE, PROPOSED WELLBORE, AND PA PROCEDURE ARE

ATTACHED.

## **Surface Disturbance**

Is any additional surface disturbance proposed?: No

## **NOI Attachments**

## **Procedure Description**

 $PURE\_GOLD\_B\_FEDERAL\_011\_Proposed\_Plugging\_Procedure\_20240703111827.pdf$ 

Page 1 of 2

eceived by OCD: 8/6/2024 11:32:49 AM Well Name: PURE GOLD B

Well Location: T23S / R31E / SEC 20 /

NESW / 32.2870812 / -103.8008455

Well Number: 11 Type of Well: OIL WELL County or Parish/State: EDDY? of

**Allottee or Tribe Name:** 

Lease Number: NMNM38463

**Unit or CA Name:** 

**Unit or CA Number:** 

**US Well Number:** 3001535302

**Operator: OXY USA INCORPORATED** 

## **Conditions of Approval**

### **Specialist Review**

Pure\_Gold\_B\_11\_Sundry\_ID\_2798940\_P\_A\_20240805143824.pdf

## **Operator**

I certify that the foregoing is true and correct. Title 18 U.S.C. Section 1001 and Title 43 U.S.C. Section 1212, make it a crime for any person knowingly and willfully to make to any department or agency of the United States any false, fictitious or fraudulent statements or representations as to any matter within its jurisdiction. Electronic submission of Sundry Notices through this system satisfies regulations requiring a

**Operator Electronic Signature: STEPHEN JANACEK** Signed on: JUL 03, 2024 11:18 AM

Name: OXY USA INCORPORATED

Title: Regulatory Engineer

Street Address: 5 Greenway Plaza, Suite 110

City: Houston State: TX

Phone: (713) 497-2417

Email address: stephen\_janacek@oxy.com

#### **Field**

**Representative Name:** 

**Street Address:** 

City: State: Zip:

Phone:

**Email address:** 

## **BLM Point of Contact**

Signature: Long Vo

**BLM POC Name: LONG VO BLM POC Title:** Petroleum Engineer

**BLM POC Phone:** 5759885402 BLM POC Email Address: LVO@BLM.GOV

**Disposition:** Approved Disposition Date: 08/05/2024

Form 3160-5 (June 2019)

# UNITED STATES DEPARTMENT OF THE INTERIOR

FORM APPROVED
OMB No. 1004-0137
Expires: October 31, 2021

(June 2019)	RTMENT OF THE INT	T OF THE INTERIOR			Expires: October 31, 2021				
BUREAU OF LAND MANAGEMENT					5. Lease Serial No.				
SUNDRY NOTICES AND REPORTS ON WELLS  Do not use this form for proposals to drill or to re-enter an abandoned well. Use Form 3160-3 (APD) for such proposals.						6. If Indian, Allottee or Tribe Name			
	SUBMIT IN TRI	PLICATE - Other instruction	ons on page 2			7. If Unit of CA/Agree	ement, Name and/or No.		
1. Type of Well					-	0 W II N 1 N			
Oil Well	Gas Well	Other				8. Well Name and No.			
2. Name of Operator						9. API Well No.			
3a. Address		3b.	. Phone No. (incli	ıde area cod	le)	10. Field and Pool or E	Exploratory Area		
4. Location of Well (Fo	otage, Sec., T.,R.,M	., or Survey Description)				11. Country or Parish,	State		
	12. CHECK	THE APPROPRIATE BOX	(ES) TO INDICA	TE NATURI	E OF NOTIO	CE, REPORT OR OTH	ER DATA		
TYPE OF SUBM	MISSION			TY	PE OF ACT	TION			
Notice of Intent		Acidize	Deepen		Produ	action (Start/Resume)	Water Shut-Off		
		Alter Casing	Hydraulic	Fracturing	Recla	mation	Well Integrity		
Subsequent Repo	ort	Casing Repair	New Cons	truction	Recor	mplete	Other		
Subsequent resp.		Change Plans	Plug and A	bandon	Temp	orarily Abandon			
Final Abandonm	ent Notice	Convert to Injection	Plug Back		Water	Disposal			
	oandonment Notice						160-4 must be filed once testing has been ne operator has detennined that the site		
14. I hereby certify that	the foregoing is tru	e and correct. Name (Printed	d/Typed)						
			Title	<b>)</b>					
Signature			Date	<del>)</del>					
		THE SPACE F	OR FEDERA	L OR ST	TATE OF	ICE USE			
Approved by									
				Title			Date		
	holds legal or equi	Approval of this notice does table title to those rights in the toperations thereon.		Office					

Title 18 U.S.C Section 1001 and Title 43 U.S.C Section 1212, make it a crime for any person knowingly and willfully to make to any department or agency of the United States any false, fictitious or fraudulent statements or representations as to any matter within its jurisdiction.

(Instructions on page 2)

#### **GENERAL INSTRUCTIONS**

This form is designed for submitting proposals to perform certain well operations and reports of such operations when completed as indicated on Federal and Indian lands pursuant to applicable Federal law and regulations. Any necessary special instructions concerning the use of this form and the number of copies to be submitted, particularly with regard to local area or regional procedures and practices, are either shown below, will be issued by or may be obtained from the local Federal office.

#### **SPECIFIC INSTRUCTIONS**

*Item 4* - Locations on Federal or Indian land should be described in accordance with Federal requirements. Consult the local Federal office for specific instructions.

Item 13: Proposals to abandon a well and subsequent reports of abandonment should include such special information as is required by the local Federal office. In addition, such proposals and reports should include reasons for the abandonment; data on any former or present productive zones or other zones with present significant fluid contents not sealed off by cement or otherwise; depths (top and bottom) and method of placement of cement plugs; mud or other material placed below, between and above plugs; amount, size, method of parting of any casing, liner or tubing pulled and the depth to the top of any tubing left in the hole; method of closing top of well and date well site conditioned for final inspection looking for approval of the abandonment. If the proposal will involve **hydraulic fracturing operations**, you must comply with 43 CFR 3162.3-3, including providing information about the protection of usable water. Operators should provide the best available information about all formations containing water and their depths. This information could include data and interpretation of resistivity logs run on nearby wells. Information may also be obtained from state or tribal regulatory agencies and from local BLM offices.

#### **NOTICES**

The privacy Act of 1974 and the regulation in 43 CFR 2.48(d) provide that you be furnished the following information in connection with information required by this application.

AUTHORITY: 30 U.S.C. 181 et seq., 351 et seq., 25 U.S.C. 396; 43 CFR 3160.

PRINCIPAL PURPOSE: The information is used to: (1) Evaluate, when appropriate, approve applications, and report completion of subsequent well operations, on a Federal or Indian lease; and (2) document for administrative use, information for the management, disposal and use of National Resource lands and resources, such as: (a) evaluating the equipment and procedures to be used during a proposed subsequent well operation and reviewing the completed well operations for compliance with the approved plan; (b) requesting and granting approval to perform those actions covered by 43 CFR 3162.3-2, 3162.3-3, and 3162.3-4; (c) reporting the beginning or resumption of production, as required by 43 CFR 3162.4-1(c)and (d) analyzing future applications to drill or modify operations in light of data obtained and methods used.

ROUTINE USES: Information from the record and/or the record will be transferred to appropriate Federal, State, local or foreign agencies, when relevant to civil, criminal or regulatory investigations or prosecutions in connection with congressional inquiries or to consumer reporting agencies to facilitate collection of debts owed the Government.

EFFECT OF NOT PROVIDING THE INFORMATION: Filing of this notice and report and disclosure of the information is mandatory for those subsequent well operations specified in 43 CFR 3162.3-2, 3162.3-3, 3162.3-4.

The Paperwork Reduction Act of 1995 requires us to inform you that:

The BLM collects this information to evaluate proposed and/or completed subsequent well operations on Federal or Indian oil and gas leases.

Response to this request is mandatory.

The BLM would like you to know that you do not have to respond to this or any other Federal agency-sponsored information collection unless it displays a currently valid OMB control number.

**BURDEN HOURS STATEMENT:** Public reporting burden for this form is estimated to average 8 hours per response, including the time for reviewing instructions, gathering and maintaining data, and completing and reviewing the form. Direct comments regarding the burden estimate or any other aspect of this form to U.S. Department of the Interior, Bureau of Land Management (1004-0137), Bureau Information Collection Clearance Officer (WO-630), 1849 C St., N.W., Mail Stop 401 LS, Washington, D.C. 20240

(Form 3160-5, page 2)

## **Additional Information**

## **Location of Well**

 $0. \ SHL: \ NESW \ / \ 1600 \ FSL \ / \ 2310 \ FWL \ / \ TWSP: \ 23S \ / \ RANGE: \ 31E \ / \ SECTION: \ 20 \ / \ LAT: \ 32.2870812 \ / \ LONG: \ -103.8008455 \ ( \ TVD: \ 0 \ feet, \ MD: \ 0 \ feet \ )$   $BHL: \ NESW \ / \ 1600 \ FSL \ / \ 2310 \ FWL \ / \ TWSP: \ 23S \ / \ SECTION: \ / \ LAT: \ 0.0 \ / \ LONG: \ 0.0 \ ( \ TVD: \ 0 \ feet, \ MD: \ 0 \ feet \ )$ 

OXY USA INC.

PURE GOLD B FEDERAL 011

30-015-35302

NOI TO PERMANENTLY ABANDON THIS WELL VIA CEMENT PLUGGING.

## PROPOSED PLUGGING PROCEDURE

- 1. ROOH WITH CURRENT 2 7/8" TUBING AND BHA
- 2. SET CIBP AT 6500' WITH WORK STRING. PRESSURE TEST CIBP.
- 3. SPOT AND CIRCULATE 165 SX CL C CMT FROM 6400' TO 4949'. WOC AND TAG
- 4. SPOT AND CIRCULATE 461 SX CL C CMT FROM 4141' TO SURFACE.
- 5. VERIFY CMT AT SURFACE. WOC AND TAG

#### **FORMATION TOPS**

Basal Anhydrite	3835
Bell Canyon	4091
Cherry Canyon	4989
Brushy Canyon	6278
Bone Spring	7924
	1

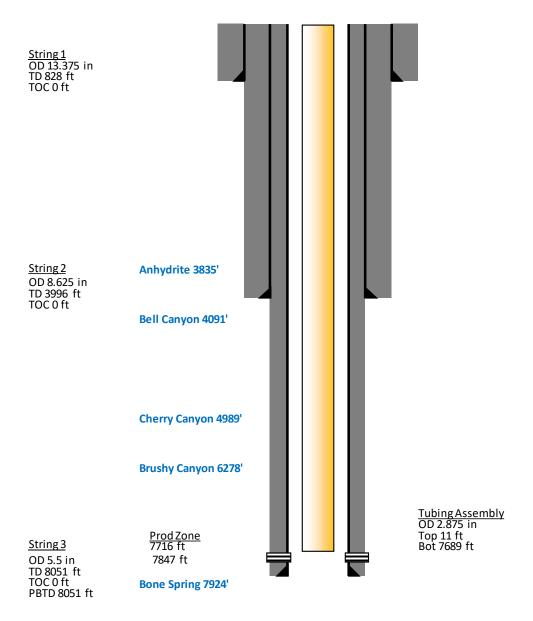
## **CURRENT WELLBORE**

Sean Lehle 6/5/2024 30-015-35302-0000

Eddy

**Current Wellbore** 

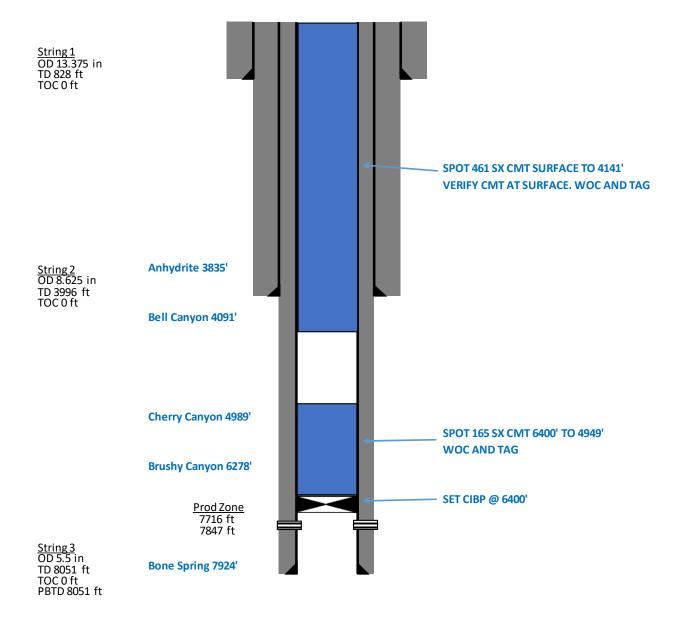
**PURE GOLD B FEDERAL 011** 



#### **PROPOSED WELLBORE**

Sean Lehle 6/5/2024 30-015-35302-0000 Eddy **Proposed Wellbore** 

**PURE GOLD B FEDERAL 011** 



**FAFMSS** 

U.S. Department of the Interior BUREAU OF LAND MANAGEMENT Sundry Print Report
08/05/2024

Well Name: PURE GOLD B Well Loc

Well Location: T23S / R31E / SEC 20 /

NESW / 32.2870812 / -103.8008455

County or Parish/State: EDDY /

NM

Well Number: 11

Type of Well: OIL WELL

Allottee or Tribe Name:

Lease Number: NMNM38463

Unit or CA Name:

Unit or CA Number:

US Well Number: 3001535302

Operator: OXY USA INCORPORATED

#### **Notice of Intent**

Sundry ID: 2798940

Type of Submission: Notice of Intent

Type of Action: Plug and Abandonment

Date Sundry Submitted: 07/03/2024

Time Sundry Submitted: 11:18

Date proposed operation will begin: 08/04/2024

Procedure Description: THE CURRENT WELLBORE, PROPOSED WELLBORE, AND PA PROCEDURE ARE

ATTACHED.

#### **Surface Disturbance**

Is any additional surface disturbance proposed?: No

#### **NOI Attachments**

**Procedure Description** 

PURE\_GOLD\_B\_FEDERAL\_011\_Proposed\_Plugging\_Procedure\_20240703111827.pdf

Well Name: PURE GOLD B

Well Location: T23S / R31E / SEC 20 /

NESW / 32.2870812 / -103.8008455

County or Parish/State: EDDY /

NM

Well Number: 11

Type of Well: OIL WELL

Allottee or Tribe Name:

Lease Number: NMNM38463

Unit or CA Name:

Unit or CA Number:

US Well Number: 3001535302

Operator: OXY USA INCORPORATED

#### Operator

I certify that the foregoing is true and correct. Title 18 U.S.C. Section 1001 and Title 43 U.S.C. Section 1212, make it a crime for any person knowingly and willfully to make to any department or agency of the United States any false, fictitious or fraudulent statements or representations as to any matter within its jurisdiction. Electronic submission of Sundry Notices through this system satisfies regulations requiring a

Operator Electronic Signature: STEPHEN JANACEK

Signed on: JUL 03, 2024 11:18 AM

Name: OXY USA INCORPORATED

Title: Regulatory Engineer

Street Address: 5 Greenway Plaza, Suite 110

City: Houston

State: TX

Phone: (713) 497-2417

Email address: stephen\_janacek@oxy.com

#### Field

Representative Name:

Street Address:

City:

State:

Zip:

Phone:

Email address:

## RIII, Chicken

Form 3160-5 FORM APPROVED UNITED STATES OMB No. 1004-0137 (June 2019) DEPARTMENT OF THE INTERIOR Expires: October 31, 2021 BUREAU OF LAND MANAGEMENT 5. Lease Serial No. NMNM38463 SUNDRY NOTICES AND REPORTS ON WELLS 6. If Indian, Allottee or Tribe Name Do not use this form for proposals to drill or to re-enter an abandoned well. Use Form 3160-3 (APD) for such proposals. 7. If Unit of CA/Agreement, Name and/or No. SUBMIT IN TRIPLICATE - Other instructions on page 2 1. Type of Well 8. Well Name and No. PURE GOLD B/11 ✓ Oil Well Gas Well Other 2. Name of Operator OXY USA INCORPORATED 9. API Well No. 3001535302 3a. Address P.O. BOX 1002, TUPMAN, CA 93276-1002 3b. Phone No. (include area code) 10. Field and Pool or Exploratory Area (661) 763-6046 COTTON DRAW/SAND DUNES 4. Location of Well (Footage, Sec., T.,R.,M., or Survey Description) 11. Country or Parish, State SEC 20/T23S/R31E/NMP EDDY/NM 12. CHECK THE APPROPRIATE BOX(ES) TO INDICATE NATURE OF NOTICE, REPORT OR OTHER DATA TYPE OF SUBMISSION TYPE OF ACTION Deepen Acidize Production (Start/Resume) Water Shut-Off ✓ Notice of Intent Alter Casing Hydraulic Fracturing Reclamation Well Integrity Casing Repair New Construction Recomplete Other Subsequent Report Change Plans ✓ Plug and Abandon Temporarily Abandon Final Abandonment Notice Convert to Injection Water Disposal Plug Back 13. Describe Proposed or Completed Operation: Clearly state all pertinent details, including estimated starting date of any proposed work and approximate duration thereof. If the proposal is to deepen directionally or recomplete horizontally, give subsurface locations and measured and true vertical depths of all pertinent markers and zones. Attach the Bond under which the work will be perfonned or provide the Bond No. on file with BLM/BIA. Required subsequent reports must be filed within 30 days following completion of the involved operations. If the operation results in a multiple completion or recompletion in a new interval, a Form 3160-4 must be filed once testing has been completed. Final Abandonment Notices must be filed only after all requirements, including reclamation, have been completed and the operator has determined that the site is ready for final inspection.) THE CURRENT WELLBORE, PROPOSED WELLBORE, AND PA PROCEDURE ARE ATTACHED. 14. I hereby certify that the foregoing is true and correct. Name (Printed Typed) Regulatory Engineer STEPHEN JANACEK / Ph: (713) 497-2417 Title (Electronic Submission) Signature 07/03/2024 Date THE SPACE FOR FEDERAL OR STATE OFICE USE Approved by Title Petroleum Engineer Conditions of approval, if any, are attached. Approval of this notice does not warrant or certify that the applicant holds legal or equitable title to those rights in the subject lease which would entitle the applicant to conduct operations thereon.

Title 18 U.S.C Section 1001 and Title 43 U.S.C Section 1212, make it a crime for any person knowingly and willfully to make to any department or agency of the United States

(Instructions on page 2)

any false, fictitious or fraudulent statements or representations as to any matter within its jurisdiction.

#### **GENERAL INSTRUCTIONS**

This form is designed for submitting proposals to perform certain well operations and reports of such operations when completed as indicated on Federal and Indian lands pursuant to applicable Federal law and regulations. Any necessary special instructions concerning the use of this form and the number of copies to be submitted, particularly with regard to local area or regional procedures and practices, are either shown below, will be issued by or may be obtained from the local Federal office.

#### SPECIFIC INSTRUCTIONS

Item 4 - Locations on Federal or Indian land should be described in accordance with Federal requirements. Consult the local Federal office for specific instructions.

Item 13: Proposals to abandon a well and subsequent reports of abandonment should include such special information as is required by the local Federal office. In addition, such proposals and reports should include reasons for the abandonment; data on any former or present productive zones or other zones with present significant fluid contents not sealed off by cement or otherwise; depths (top and bottom) and method of placement of cement plugs; mud or other material placed below, between and above plugs; amount, size, method of parting of any casing, liner or tubing pulled and the depth to the top of any tubing left in the hole; method of closing top of well and date well site conditioned for final inspection looking for approval of the abandonment. If the proposal will involve **hydraulic fracturing operations**, you must comply with 43 CFR 3162.3-3, including providing information about the protection of usable water. Operators should provide the best available information about all formations containing water and their depths. This information could include data and interpretation of resistivity logs run on nearby wells. Information may also be obtained from state or tribal regulatory agencies and from local BLM offices.

#### **NOTICES**

The privacy Act of 1974 and the regulation in 43 CFR 2.48(d) provide that you be furnished the following information in connection with information required by this application.

AUTHORITY: 30 U.S.C. 181 et seq., 351 et seq., 25 U.S.C. 396; 43 CFR 3160.

PRINCIPAL PURPOSE: The information is used to: (1) Evaluate, when appropriate, approve applications, and report completion of subsequent well operations, on a Federal or Indian lease; and (2) document for administrative use, information for the management, disposal and use of National Resource lands and resources, such as: (a) evaluating the equipment and procedures to be used during a proposed subsequent well operation and reviewing the completed well operations for compliance with the approved plan; (b) requesting and granting approval to perform those actions covered by 43 CFR 3162.3-2, 3162.3-3, and 3162.3-4; (c) reporting the beginning or resumption of production, as required by 43 CFR 3162.4-1(c)and (d) analyzing future applications to drill or modify operations in light of data obtained and methods used.

ROUTINE USES: Information from the record and/or the record will be transferred to appropriate Federal, State, local or foreign agencies, when relevant to civil, criminal or regulatory investigations or prosecutions in connection with congressional inquiries or to consumer reporting agencies to facilitate collection of debts owed the Government.

EFFECT OF NOT PROVIDING THE INFORMATION: Filing of this notice and report and disclosure of the information is mandatory for those subsequent well operations specified in 43 CFR 3162.3-2, 3162.3-3, 3162.3-4.

The Paperwork Reduction Act of 1995 requires us to inform you that:

The BLM collects this information to evaluate proposed and/or completed subsequent well operations on Federal or Indian oil and gas leases.

Response to this request is mandatory.

The BLM would like you to know that you do not have to respond to this or any other Federal agency-sponsored information collection unless it displays a currently valid OMB control number.

**BURDEN HOURS STATEMENT:** Public reporting burden for this form is estimated to average 8 hours per response, including the time for reviewing instructions, gathering and maintaining data, and completing and reviewing the form. Direct comments regarding the burden estimate or any other aspect of this form to U.S. Department of the Interior, Bureau of Land Management (1004-0137), Bureau Information Collection Clearance Officer (WO-630), 1849 C St., N.W., Mail Stop 401 LS, Washington, D.C. 20240

## **Additional Information**

## **Location of Well**

 $0. \ SHL: \ NESW \ / \ 1600 \ FSL \ / \ 2310 \ FWL \ / \ TWSP: \ 23S \ / \ RANGE: \ 31E \ / \ SECTION: \ 20 \ / \ LAT: \ 32.2870812 \ / \ LONG: \ -103.8008455 \ (\ TVD: \ 0 \ feet, \ MD: \ 0 \ feet \ )$  BHL: \ NESW \ / \ 1600 \ FSL \ / \ 2310 \ FWL \ / \ TWSP: \ 23S \ / \ SECTION: \ / \ LAT: \ 0.0 \ / \ LONG: \ 0.0 \ (\ TVD: \ 0 \ feet, \ MD: \ 0 \ feet \ )

OXY USA INC.

PURE GOLD B FEDERAL 011

30-015-35302

NOI TO PERMANENTLY ABANDON THIS WELL VIA CEMENT PLUGGING.

## PROPOSED PLUGGING PROCEDURE

- 1. ROOH WITH CURRENT 2 7/8" TUBING AND BHA
- 2. SET CIBP AT 6500' WITH WORK STRING. PRESSURE TEST CIBP. 7666
- 3. SPOT AND CIRCULATE 165 SX CL C CMT FROM 6400' TO 4949'. WOC AND TAG (766' to 6141')
- 4. SPOT AND CIRCULATE 461 SX CL C CMT FROM 4141' TO SURFACE.
- 5. VERIFY CMT AT SURFACE. WOC AND TAG

#### **FORMATION TOPS**

- Inches
Section of the second
Participation of the last of t
Manage of the last

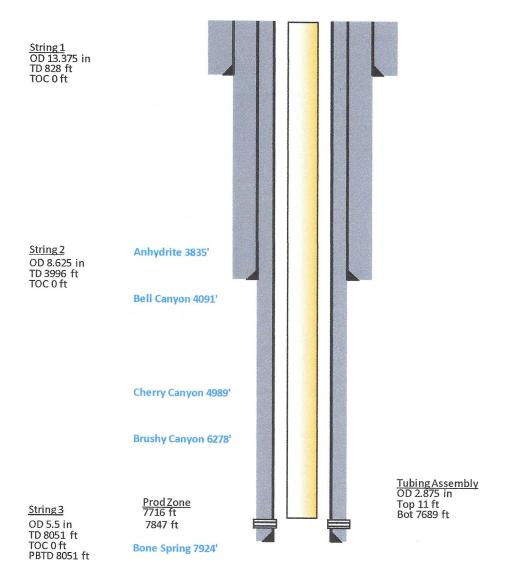
## **CURRENT WELLBORE**

Sean Lehle 6/5/2024 Current Wellbore

30-015-35302-0000

Eddy

PURE GOLD B FEDERAL 011



## **PROPOSED WELLBORE**

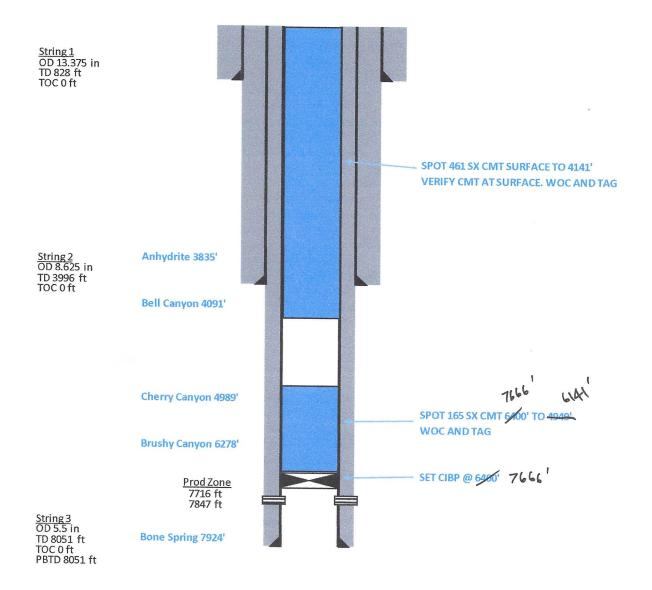
Sean Lehle 6/5/2024

**PURE GOLD B FEDERAL 011** 

Proposed Wellbore

30-015-35302-0000

Eddy



## BUREAU OF LAND MANAGEMENT Carlsbad Field Office 620 East Greene Street Carlsbad, New Mexico 88220 575-234-5972

## Permanent Abandonment of Federal Wells Conditions of Approval (LPC Habitat)

Failure to comply with the following Conditions of Approval may result in a Notice of Incidents of Noncompliance (INC) in accordance with 43 CFR 3163.1.

1. Plugging operations shall commence within <u>ninety (90)</u> days from the approval date of this Notice of Intent to Abandon.

If you are unable to plug the well by the 90<sup>th</sup> day provide this office, prior to the 90<sup>th</sup> day, with the reason for not meeting the deadline and a date when we can expect the well to be plugged. Failure to do so will result in enforcement action.

The rig used for the plugging procedure cannot be released and moved off without the prior approval of the authorized officer. Failure to do so may result in enforcement action.

- 2. <u>Notification:</u> Contact the appropriate BLM office at least 24 hours prior to the commencing of any plugging operations. For wells in Chaves and Roosevelt County, call 575-627-0272; Eddy County, call 575-361-2822; Lea County, call 575-689-5981.
- 3. <u>Blowout Preventers</u>: A blowout preventer (BOP), as appropriate, shall be installed before commencing any plugging operation. The BOP must be installed and maintained as per API and manufacturer recommendations. The minimum BOP requirement is a 2M system for a well not deeper than 9,090 feet; a 3M system for a well not deeper than 13,636 feet; and a 5M system for a well not deeper than 22,727 feet.
- 4. <u>Mud Requirement:</u> Mud shall be placed between all plugs. Minimum consistency of plugging mud shall be obtained by mixing at the rate of 25 sacks (50 pounds each) of gel per 100 barrels of **fresh** water. Minimum nine (9) pounds per gallon.
- 5. <u>Cement Requirement</u>: Sufficient cement shall be used to bring any required plug to the specified depth and length. Any given cement volumes on the proposed plugging procedure are merely estimates and are not final. Unless specific approval is received, no plug except the surface plug shall be less than 25 sacks of cement. Any plug that requires a tag will have a minimum WOC time of 4 hours for Class C or accelerated cement (calcium chloride) and 6 hours for Class H. Tagging the plug means running in the hole with a string of tubing or drill pipe and placing sufficient weight on the plug to ensure its integrity. Other methods of tagging the plug may be approved by the BLM authorized officer or BLM field representative.

In lieu of a cement plug across perforations in a cased hole (not for any other plugs), a bridge plug set within 50 feet to 100 feet above the perforations shall be capped with 25 sacks of cement. If a

bailer is used to cap this plug, 35 feet of cement shall be sufficient. **Before pumping or bailing** cement on top of CIBP, tag will be required to verify depth. Based on depth, a tag of the cement may be deemed necessary.

Unless otherwise specified in the approved procedure, the cement plug shall consist of either Neat Class "C", for up to 7,500 feet of depth or Neat Class "H", for deeper than 7,500 feet plugs.

Fluid used to mix the cement in R111Q shall be saturated with the salts common to the section penetrated, and in suitable proportions but not less than 1% and not more than 3% calcium chloride by weight of cement will be considered the desired mixture whenever possible.

6. Below Ground Level Cap (Lesser Prairie-Chicken Habitat): All casing shall be cut-off at the base of the cellar or 3 feet below final restored ground level (whichever is deeper). The BLM is to be notified BY PHONE (numbers listed in 2. Notifications) a minimum of 4 hours prior to the wellhead being cut off to verify that cement is to surface in the casing and all annuluses. Wellhead cut off shall commence within ten (10) calendar days of the well being plugged. If the cut off cannot be done by the 10<sup>th</sup> day, the BLM is to be contacted with justification to receive an extension for completing the cut off.

Upon the plugging and subsequent abandonment of wells that are located in lesser prairie-chicken habitat, the casings shall be cut-off at the base of the cellar or 3 feet below final restored ground level (whichever is deeper). The well bore shall then be covered with a metal plate at least ½ inch thick and welded in place. A weep hole shall be left in the plate and/or casing. The following information shall be permanently inscribed on the plate: well name and number, name of operator, lease serial number, surveyed location (quarter-quarter section, section, township and range or other authorized survey designation acceptable to the authorized officer such as metes and bounds).

NMOCD also requires the operator to notify NMOCD when this type of dry hole marker is used. This can be done on the subsequent report of abandonment which is submitted to the BLM after the well is plugged. State that a below ground cap was installed as required in the COA's from the BLM.

- 7. <u>Subsequent Plugging Reporting:</u> Within 30 days after plugging work is completed, file one original and three copies of the Subsequent Report of Abandonment, Form 3160-5 to BLM. The report should give in detail the manner in which the plugging work was carried out, the extent (by depths) of cement plugs placed, and the size and location (by depths) of casing left in the well. **Show date well was plugged.**
- 8. <u>Trash:</u> All trash, junk and other waste material shall be contained in trash cages or bins to prevent scattering and will be removed and deposited in an approved sanitary landfill. Burial on site is not permitted.

Following the submission and approval of the Subsequent Report of Abandonment, surface restoration will be required. See attached reclamation objectives.

## **Timing Limitation Stipulation/ Condition of Approval for Lesser Prairie-Chicken:**

From March 1<sup>st</sup> through June 15<sup>th</sup> annually, abandonment activities will be allowed except between the hours from 3:00 am and 9:00 am. Normal vehicle use on existing roads will not be restricted



## **United States Department of the Interior**

#### BUREAU OF LAND MANAGEMENT

Carlsbad Field Office 620 E. Greene St. Carlsbad, New Mexico 88220-6292 www.blm.gov/nm



In Reply Refer To: 1310

#### **Reclamation Objectives and Procedures**

**Reclamation Objective:** Oil and gas development is one of many uses of the public lands and resources. While development may have a short- or long-term effect on the land, successful reclamation can ensure the effect is not permanent. During the life of the development, all disturbed areas not needed for active support of production operations should undergo "interim" reclamation in order to minimize the environmental impacts of development on other resources and uses. At final abandonment, well locations, production facilities, and access roads must undergo "final" reclamation so that the character and productivity of the land and water are restored.

The long-term objective of final reclamation is to set the course for eventual ecosystem restoration, including the restoration of the natural vegetation community, hydrology, and wildlife habitats. In most cases this means returning the land to a condition approximating or equal to that which existed prior to the disturbance. The final goal of reclamation is to restore the character of the land and water to its pre-disturbance condition. The operator is generally not responsible for achieving full ecological restoration of the site. Instead, the operator must achieve the short-term stability, visual, hydrological, and productivity objectives of the surface management agency and take steps necessary to ensure that long-term objectives will be reached through natural processes.

To achieve these objectives, remove any/all contaminants, scrap/trash, equipment, pipelines and powerlines (Contact service companies, allowing plenty of time to have the risers and power lines and poles removed prior to reclamation, don't wait till the last day and try to get them to remove infrastructure). Strip and remove caliche, contour the location to blend with the surrounding landscape, re-distribute the native soils, provide erosion control as needed, rip (across the slope and seed as specified in the original APD COA. This will apply to well pads, facilities, and access roads. Barricade access road at the starting point. If reserve pits have not reclaimed due to salts or other contaminants, submit a plan for approval, as to how you propose to provide adequate restoration of the pit area.

- 1. The Application for Permit to Drill or Reenter (APD, Form 3160-3), Surface Use Plan of Operations must include adequate measures for stabilization and reclamation of disturbed lands. Oil and Gas operators must plan for reclamation, both interim and final, up front in the APD process as per Onshore Oil and Gas Order No. 1.
- 2. For wells and/or access roads not having an approved plan, or an inadequate plan for surface reclamation (either interim or final reclamation), the operator must submit a proposal describing the procedures for reclamation. For interim reclamation, the appropriate time for submittal would be when filing the Well Completion or Recompletion Report and Log (Form 3160-4). For final reclamation, the appropriate time for submittal would be when filing the Notice of Intent, or the Subsequent Report of Abandonment, Sundry Notices and Reports on Wells (Form 3160-5). Interim reclamation is to be completed within 6 months of well abandonment.
- The operator must file a Subsequent Report Plug and Abandonment (Form 3160-5) following the plugging of a well
- 4. Previous instruction had you waiting for a BLM specialist to inspect the location and provide you with reclamation requirements. If you have an approved Surface Use Plan of Operation and/or an approved Sundry

Notice, you are free to proceed with reclamation as per approved APD. If you have issues or concerns, contact a BLM specialist to assist you. It would be in your interest to have a BLM specialist look at the location and access road prior to the removal of reclamation equipment to ensure that it meets BLM objectives. Upon conclusion submit a Form 3160-5, Subsequent Report of Reclamation. This will prompt a specialist to inspect the location to verify work was completed as per approved plans.

- 5. The approved Subsequent Report of Reclamation will be your notice that the native soils, contour and seedbed have been reestablished. If the BLM objectives have not been met the operator will be notified and corrective actions may be required.
- 6. It is the responsibility of the operator to monitor these locations and/or access roads until such time as the operator feels that the BLM objective has been met. If after two growing seasons the location and/or access roads are not showing the potential for successful revegetation, additional actions may be needed. When you feel the BLM objectives have been met submit a Final Abandonment Notice (FAN), Form 3160-5, stating that all reclamation requirements have been achieved and the location and/or access road is ready for a final abandonment inspection.
- 7. At this time the BLM specialist will inspect the location and/or access road. If the native soils and contour have been restored, and the revegetation is successful, the FAN will be approved, releasing the operator of any further liability of the location and/or access road. If the location and/or access road have not achieved the objective, you will be notified as to additional work needed or additional time being needed to achieve the objective.

If there are any questions, please feel free to contact any of the following specialists:

Jim Amos

Supervisory Petroleum Engineering Tech/Environmental Protection Specialist 575-234-5909 (Office), 575-361-2648 (Cell)

Arthur Arias Environmental Protection Specialist 575-234-6230

Crisha Morgan Environmental Protection Specialist 575-234-5987

Jose Martinez-Colon Environmental Protection Specialist 575-234-5951

Mark Mattozzi Environmental Protection Specialist 575-234-5713

Robert Duenas Environmental Protection Specialist 575-234-2229

Doris Lauger Martinez Environmental Protection Specialist 575-234-5926

Jaden Johnston Environmental Protection Asst. (Intern) 575-234-6252

Sundry ID	2798940						
						Cement	
Plug Type	Тор	Bottom	Length	Tag	Sacks	Class	Notes
Surface Plug	0.00		100.00	Tag/Verify			
Fresh Water @ 460	405.40			If solid Tag/Verify		1	
Top of Salt @ 700 13.375 inch- Shoe Plug	643.00 769.72			Tag/Verify			
10.070 men- onde i lug	103.12	070.00	100.20	rag/verily			
Base of Salt @ 3835	3746.65	3885.00	138 35	Tag/Verify			
8.625 inch- Shoe Plug	3906.04			Tag/Verify			
				If solid			
				base no			
				need to			
				Tag			
				(CIBP			
				present			
				and/or			
				Mechanic			
				al Integrity			
				Test), If			
				Perf &			
				Sqz then Tag, Leak			
				Test all			
				CIBP if no			
				Open			Spot cement from
				Perforatio			4141' to surface.
Delaware @ 4091	4000.09	4141.00	140.91		410.00	С	Verify at surfac.
							,
				If solid			
				base no			
				need to			
				Tag			
				(CIBP			
				present and/or			
				and/or Mechanic			
				al Integrity			
				Test), If			
				Perf &			
				Sqz then			
				Tag, Leak			
				Test all			Set CIBP at 7666'.
				CIBP if no			Leak test CIBP.
				Open			Spot cement from
				Perforatio		<u>_</u>	7666' to 6141'.
CIBP Plug	6141.00		1525.00		151.00	С	WOC and Tag.
Perforations Plug (If No CIBP)	7666.00			Tag/Verify		-	
Bonesprings @ 7924 5.5 inch- Shoe Plug	7794.76 7920.49	7974.00 8101.00	1/9.24	If solid Tag/Verify		<u> </u>	
a.a mon- anoe Plug	7920.49	0101.00	180.51	rag/verify		l	

No more than 2000' is to be allowed between plugs in open hole, and no more than 3000' between plugs in cased hole. Class H >7500' Class C<7500'

Fluid used to mix the cement in R111P shall be saturated with the salts common to the section penetrated, and in suitable proportions, but not more than 3% calcium chloride by weight of cement will be considered the desired mixture whenever possible.

Medium, Secretary: Top of salt to surface If no salt take the deepest fresh water or Karst Depth

High, Critical: Bottom of Karst to surface or Deepest fresh water, whichever is greater R111P: 50 Feet from Base of Salt to surface.

Class C: 1.32 ft^3/sx Class H: 1.06 ft^3/sx

Onshore Order 2.III.G Drilling Abandonment Requirements: "All formations bearing usable-quality water, oil, gas, or geothermal resources, and/or a prospectively valuable deposit of minerals shall be protected.

CIBP@

7666.00

Cave Karst/Potash Cement Requirement:	50 Fe <u>R111</u>	eet from Base of Salt to surface
13.375 inch- Shoe Plug @ 8.625 inch- Shoe Plug @ 5.5 inch- Shoe Plug @	828.00 3996.00 8051.00	
Perforatons Top @	7716.00	Perforations 7847.00

District I
1625 N. French Dr., Hobbs, NM 88240
Phone: (575) 393-6161 Fax: (575) 393-0720

District II 811 S. First St., Artesia, NM 88210 Phone: (575) 748-1283 Fax: (575) 748-9720

District III 1000 Rio Brazos Rd., Aztec, NM 87410 Phone:(505) 334-6178 Fax:(505) 334-6170

1220 S. St Francis Dr., Santa Fe, NM 87505 Phone:(505) 476-3470 Fax:(505) 476-3462

**State of New Mexico Energy, Minerals and Natural Resources Oil Conservation Division** 1220 S. St Francis Dr. **Santa Fe, NM 87505** 

CONDITIONS

Action 370831

#### **CONDITIONS**

Operator:	OGRID:
OXY USA INC	16696
P.O. Box 4294	Action Number:
Houston, TX 772104294	370831
	Action Type:
	[C-103] NOI Plug & Abandon (C-103F)

#### CONDITIONS

Created By	Condition	Condition Date
gcordero	Run CBL from 4100' to surface. CBL must be submitted to OCD via OCD Permitting prior to submitting C-103P	8/16/2024