Sundry Print Report

U.S. Department of the Interior BUREAU OF LAND MANAGEMENT

Well Name: RED HILLS NORTH UNIT Well Location: T25S / R33E / SEC 12 / County or Parish/State: LEA /

NWSW / 32.142461 / -103.533513

Well Number: 205 Type of Well: OIL WELL Allottee or Tribe Name:

Lease Number: NMNM30400 Unit or CA Name: RED HILLS NORTH Unit or CA Number:

NMNM104037X

US Well Number: 3002533294 Operator: EOG RESOURCES

INCORPORATED

Accepted for record only BLM approval required NMOCD 9/23/24 KF

Notice of Intent

Sundry ID: 2812408

Type of Submission: Notice of Intent

Type of Action: Plug and Abandonment

Date Sundry Submitted: 09/18/2024 Time Sundry Submitted: 05:52

Date proposed operation will begin: 09/25/2024

Procedure Description: EOG proposes to P&A this wellbore using the attached procedure. Current and proposed wellbore schematics attached.

Surface Disturbance

Is any additional surface disturbance proposed?: No

NOI Attachments

Procedure Description

NOI_RHNU_205_PA_Procedure_20240918055221.pdf

Page 1 of 2

eived by OCD: 9/23/2024 8:40:57 AM Well Name: RED HILLS NORTH UNIT

Well Location: T25S / R33E / SEC 12 /

NWSW / 32.142461 / -103.533513

County or Parish/State: LEA/ 2 of

Well Number: 205

Type of Well: OIL WELL

Allottee or Tribe Name:

Lease Number: NMNM30400

Unit or CA Name: RED HILLS NORTH

Unit or CA Number: NMNM104037X

US Well Number: 3002533294

Operator: EOG RESOURCES

INCORPORATED

Conditions of Approval

Specialist Review

RED HILLS NORTH UNIT 205H 2812408 COA AND PROCEDURE 20240921155706.pdf

Operator

I certify that the foregoing is true and correct. Title 18 U.S.C. Section 1001 and Title 43 U.S.C. Section 1212, make it a crime for any person knowingly and willfully to make to any department or agency of the United States any false, fictitious or fraudulent statements or representations as to any matter within its jurisdiction. Electronic submission of Sundry Notices through this system satisfies regulations requiring a

Operator Electronic Signature: KRISTINA AGEE Signed on: SEP 18, 2024 05:52 AM

Name: EOG RESOURCES INCORPORATED

Title: Senior Regulatory Administrator Street Address: 5509 Champions Dr.

City: Midland State: TX

Phone: (432) 686-6996

Email address: kristina_agee@eogresources.com

Field

Representative Name:

Street Address:

City: State:

Phone:

Email address:

BLM Point of Contact

Signature: KEITH IMMATTY

BLM POC Name: KEITH P IMMATTY BLM POC Title: ENGINEER

BLM POC Phone: 5759884722 BLM POC Email Address: KIMMATTY@BLM.GOV

Zip:

Disposition: Approved Disposition Date: 09/21/2024

Page 2 of 2

Form 3160-5 (June 2019)

UNITED STATES DEPARTMENT OF THE INTERIOR BUREAU OF LAND MANAGEMENT

FORM APPROVE	D
OMB No. 1004-013	7
Expires: October 31, 2	.02

5.	Lease	Serial	No

SUNDRY NOTICES AND REPORTS ON WELLS Do not use this form for proposals to drill or to re-enter an abandoned well. Use Form 3160-3 (APD) for such proposals.		6. If Indian, Allottee	6. If Indian, Allottee or Tribe Name		
SUBMIT IN TRIPLICATE - Oth	er instructions on page 2)	7. If Unit of CA/Agre	ement,	Name and/or No.
1. Type of Well					
Oil Well Gas Well Other		8. Well Name and No	8. Well Name and No.		
2. Name of Operator			9. API Well No.		
3a. Address	3b. Phone No. (inc	clude area code)	10. Field and Pool or	Explora	atory Area
4. Location of Well (Footage, Sec., T.,R.,M., or Survey Desc	cription)		11. Country or Parish	, State	
12. CHECK THE APPROPR	IATE BOX(ES) TO INDIC	CATE NATURE OF	NOTICE, REPORT OR OT	HER D	ATA
TYPE OF SUBMISSION		TYPE O	F ACTION		
Notice of Intent Acidize Alter Casing	Deepen Hydraul	ic Fracturing	Production (Start/Resume) Reclamation		Water Shut-Off Well Integrity
Cacing Page	= 1	nstruction	Recomplete		Other
Subsequent Report Casing Report Change Plan		l Abandon	Temporarily Abandon	_	Culci
Final Abandonment Notice Convert to I			Water Disposal		
completion of the involved operations. If the operation is completed. Final Abandonment Notices must be filed or is ready for final inspection.)					
4. I hereby certify that the foregoing is true and correct. Na	ame (Printed/Typed)				
	Ti	tle			
Signature	D	ate			
THE S	SPACE FOR FEDER	RAL OR STATE	OFICE USE		
Approved by					
		Title		Date	
Conditions of approval, if any, are attached. Approval of this certify that the applicant holds legal or equitable title to thos which would entitle the applicant to conduct operations there	e rights in the subject lease				
Fitle 18 U.S.C Section 1001 and Title 43 U.S.C Section 121:			d willfully to make to any d	epartme	ent or agency of the United States

(Instructions on page 2)

GENERAL INSTRUCTIONS

This form is designed for submitting proposals to perform certain well operations and reports of such operations when completed as indicated on Federal and Indian lands pursuant to applicable Federal law and regulations. Any necessary special instructions concerning the use of this form and the number of copies to be submitted, particularly with regard to local area or regional procedures and practices, are either shown below, will be issued by or may be obtained from the local Federal office.

SPECIFIC INSTRUCTIONS

Item 4 - Locations on Federal or Indian land should be described in accordance with Federal requirements. Consult the local Federal office for specific instructions.

Item 13: Proposals to abandon a well and subsequent reports of abandonment should include such special information as is required by the local Federal office. In addition, such proposals and reports should include reasons for the abandonment; data on any former or present productive zones or other zones with present significant fluid contents not sealed off by cement or otherwise; depths (top and bottom) and method of placement of cement plugs; mud or other material placed below, between and above plugs; amount, size, method of parting of any casing, liner or tubing pulled and the depth to the top of any tubing left in the hole; method of closing top of well and date well site conditioned for final inspection looking for approval of the abandonment. If the proposal will involve **hydraulic fracturing operations**, you must comply with 43 CFR 3162.3-3, including providing information about the protection of usable water. Operators should provide the best available information about all formations containing water and their depths. This information could include data and interpretation of resistivity logs run on nearby wells. Information may also be obtained from state or tribal regulatory agencies and from local BLM offices.

NOTICES

The privacy Act of 1974 and the regulation in 43 CFR 2.48(d) provide that you be furnished the following information in connection with information required by this application.

AUTHORITY: 30 U.S.C. 181 et seq., 351 et seq., 25 U.S.C. 396; 43 CFR 3160.

PRINCIPAL PURPOSE: The information is used to: (1) Evaluate, when appropriate, approve applications, and report completion of subsequent well operations, on a Federal or Indian lease; and (2) document for administrative use, information for the management, disposal and use of National Resource lands and resources, such as: (a) evaluating the equipment and procedures to be used during a proposed subsequent well operation and reviewing the completed well operations for compliance with the approved plan; (b) requesting and granting approval to perform those actions covered by 43 CFR 3162.3-2, 3162.3-3, and 3162.3-4; (c) reporting the beginning or resumption of production, as required by 43 CFR 3162.4-1(c)and (d) analyzing future applications to drill or modify operations in light of data obtained and methods used.

ROUTINE USES: Information from the record and/or the record will be transferred to appropriate Federal, State, local or foreign agencies, when relevant to civil, criminal or regulatory investigations or prosecutions in connection with congressional inquiries or to consumer reporting agencies to facilitate collection of debts owed the Government.

EFFECT OF NOT PROVIDING THE INFORMATION: Filing of this notice and report and disclosure of the information is mandatory for those subsequent well operations specified in 43 CFR 3162.3-2, 3162.3-4.

The Paperwork Reduction Act of 1995 requires us to inform you that:

The BLM collects this information to evaluate proposed and/or completed subsequent well operations on Federal or Indian oil and gas leases.

Response to this request is mandatory.

The BLM would like you to know that you do not have to respond to this or any other Federal agency-sponsored information collection unless it displays a currently valid OMB control number.

BURDEN HOURS STATEMENT: Public reporting burden for this form is estimated to average 8 hours per response, including the time for reviewing instructions, gathering and maintaining data, and completing and reviewing the form. Direct comments regarding the burden estimate or any other aspect of this form to U.S. Department of the Interior, Bureau of Land Management (1004-0137), Bureau Information Collection Clearance Officer (WO-630), 1849 C St., N.W., Mail Stop 401 LS, Washington, D.C. 20240

(Form 3160-5, page 2)

Additional Information

Location of Well

 $0. \ SHL: \ NWSW\ /\ 1700\ FSL\ /\ 331\ FWL\ /\ TWSP: \ 25S\ /\ RANGE: \ 33E\ /\ SECTION: \ 12\ /\ LAT: \ 32.142461\ /\ LONG: \ -103.533513\ (\ TVD: \ 0\ feet,\ MD: \ 0\ feet)$ BHL: \ NWSW\ /\ 1700\ FSL\ /\ 331\ FWL\ /\ TWSP: \ 25S\ /\ SECTION: \ /\ LAT: \ 32.142461\ /\ LONG: \ 103.533513\ (\ TVD: \ 0\ feet,\ MD: \ 0\ feet)



Red Hills North Unit #205 API # 30-025-33294 1700' FSL & 331' FWL – Sec. 12-25S-33E Lea County, New Mexico

P&A Procedure AFE # 186419

Executive Summary:

During operations to TA the well it was discovered to have bad casing from 7,894'-8,896'. Plan is to P&A wellbore, cutoff wellhead and install dry hole marker.

TD: 12,550' **PBTD:** 12,364' **GL:** 3,372' **KB:**

Surface Casing: 11¾" 42# at 650'. Cemented with 350 sx. Cement circulated.

Intermediate: 8¾" 32# at 4,910'. Cemented with 1,250 sx. Cement circulated.

Production Casing: 5½" 17# at 12,452'. Cemented with 1,400 sx. TOC at 6,000' by TS.

Producing Interval: Bone Spring perfs at 12,225'-12,240'. **Other:** CIBP set at 12,150' (tag'd) 8/28/24

Dump bailed cmt on top of CIBP, TOC at 12,114' (tag'd) 8/29/24

P&A Procedure:

- 1. MIRU well service unit and all necessary safety equipment. ND WH and NU BOP.
- 2. 2\%" tbg currently set at 12,103'. Circulate plugging mud to surface.
- **3.** Pick up to 9,320' and spot 25 sx class "H" cement from 9,320'-9,130' (this will cover top of Bone Spring). Pick up and reverse clean, no tag required.
- **4.** Pick up to 8,946' and spot 130 sx class "H" cement from 8,946'-7,794' (this will cover bad csg interval). Pick up, reverse clean and POOH to WOC.
- 5. RU WL to RIH to tag TOC, then run CBL from ~7,500' to surface to verify TOC for 5½" csg.
- **6.** RIH WL and perf 5½" casing at 5,155'. POOH w/ WL. TIH with tubing to spot/sqz 80 sx class "C" cement inside and outside 5½" csg from 5,155'-4,820' (this will cover top of Delaware, 8½" csg shoe and Base of Salt). Pick up, reverse clean and POOH to WOC.
- 7. RU WL to RIH to tag TOC, then perf 5½" casing at 2,000'. POOH w/ WL. TIH with tubing to spot/sqz 30 sx class "C" cement inside and outside 5½" csg from 2,000'-1,880' (this is a spacer plug). Pick up, reverse clean and POOH to WOC.
- **8.** RU WL to RIH to tag TOC, then perf 5½" casing at 1,050'. POOH w/ WL. TIH with tubing to spot/sqz 30 sx class "C" cement inside and outside 5½" csg from 1,050'-940' (this will cover Top of Salt). Pick up, reverse clean and POOH to WOC.
- **9.** RU WL to RIH to tag TOC, then perf 5½" casing at 700'. POOH w/ WL. TIH with tubing to spot/sqz 25 sx class "C" cement inside and outside 5½" csg from 700'-600' (this will cover 11¾" csg shoe). Pick up, reverse clean and POOH to WOC.



- **10.** RU WL to RIH to tag TOC, then perf 5½" csg at 150'. POOH w/ WL. Circulate 40 sx class "C" cement inside and outside 5½" csg from 150'-surface (surface plug).
- **11.** Cutoff WH, verify cement to surface on all casing strings and top off as necessary.
- **12.** RDMO well service unit, install dry hole marker and clean location.

Production Engineer: 73. A Salar Date: 9/17/2024

Brice A. Letcher, P.E.

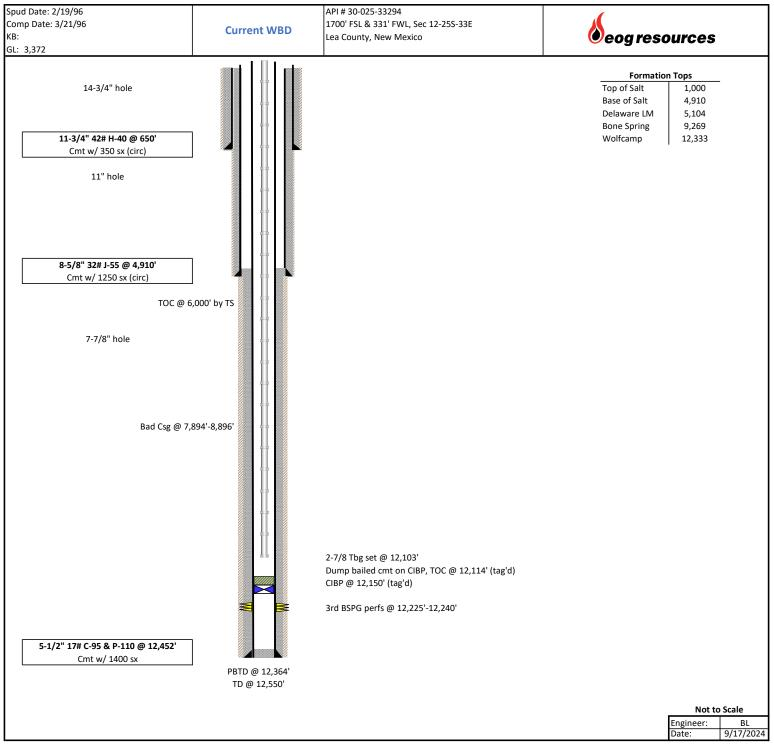


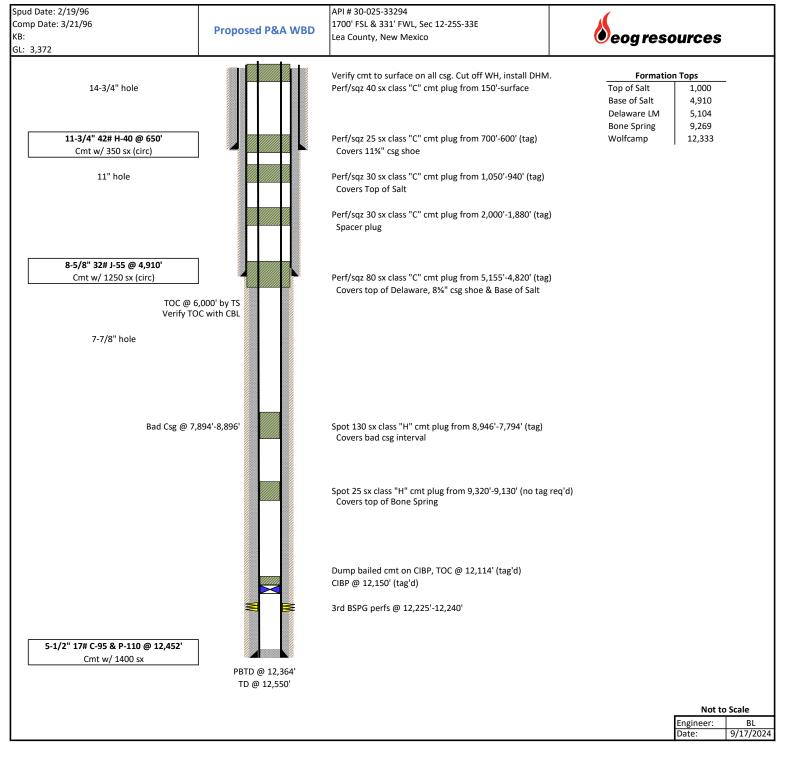
AFE Coding

Code	Description
231 406	COMP - Fuel
231 407	COMP - Water
231 408	COMP - Mud & Chemicals
231 409	COMP - Cementing & Service
231 415	COMP - Transportation
231 417	COMP - Equipment Rental
231 418	COMP - Rig
231 420	COMP - Fishing/Equip Lost in Hole
231 421	COMP - Safety
231 424	COMP - Supervision
231 436	COMP - Tbg Inspect/Handling
231 442	COMP - Wireline Services
231 444	COMP - Tbg Services (Hot Oil)
231 446	COMP - Contract Labor
231 447	COMP - Disposal Costs



Emergency Contact Information				
In the event of an accident/safety incident involving EOG employees or contract personnel contact:				
Name	Title	Cell	Office	
Sonny Cervantes	Sr. Safety Rep	432-488-8879		
Gerald Powell	Sr. Safety Rep	432-967-7583		
In the event of a spill	or environmental release contact:			
Name	Title	Cell	Office	
Doug Lowrie	Environmental Manager	432-425-6923		
In the event of well of	ontrol issues contact:			
Name		Cell	Office	
EOG Well Control		432-686-6970		
Production Departm	ent Contacts:			
Name	Title	Cell	Office	
Paul Corrales	NM Production Superintendent	432-425-9094		
Kyle Bangert	Production Foreman	575-390-3723		
Roberto Natividad	AL Tech/Lead Lease Op	432-310-4958		
Aaron Hinojosa	Lead Lease Operator	432-305-7636		
Brice Letcher	Production Engineer	575-748-5021		
Clinton Cox	Production Manager	432-894-4920		
James McMath	Production Superintendent, WO Rigs	432-269-1651		
Ron Willett	Production Advisor	432-230-2135		
Completions Departr	ment Contacts:			
Name	Title	Cell	Office	
JP Dillard	Completions Superintendent	210-585-1632		
Alex Richter	Completions Engineer Advisor	432-634-9148		
Malcolm Yates	Completions Manager	432-634-3380		
Police/Fire/Hospital	Contacts			
Fire			911	
Sheriff (Eddy County)		575-887-7551		
Sheriff (Lea County)			575-396-3611	
Hospital – Carlsbad Medical Center (Carlsbad, NM)			575-887-4100	
Hospital – Lea Regional Medical Center (Hobbs, NM)			575-492-5000	
Hospital – Nor-Lea General Hospital (Lovington, NM)			575-396-6611	
Hospital – Winkler County Memorial Hospital (Kermit, TX)			432-586-5864	







Red Hills North Unit #205 API # 30-025-33294 1700' FSL & 331' FWL – Sec. 12-25S-33E Lea County, New Mexico

P&A Procedure AFE # 186419

Executive Summary:

During operations to TA the well it was discovered to have bad casing from 7,894'-8,896'. Plan is to P&A wellbore, cutoff wellhead and install dry hole marker.

TD: 12,550' **PBTD:** 12,364' **GL:** 3,372' **KB:**

Surface Casing: 11¾" 42# at 650'. Cemented with 350 sx. Cement circulated.

Intermediate: 8¾" 32# at 4,910'. Cemented with 1,250 sx. Cement circulated.

Production Casing: 5½" 17# at 12,452'. Cemented with 1,400 sx. TOC at 6,000' by TS.

Producing Interval: Bone Spring perfs at 12,225'-12,240'. **Other:** CIBP set at 12,150' (tag'd) 8/28/24

Dump bailed cmt on top of CIBP, TOC at 12,114' (tag'd) 8/29/24

P&A Procedure:

- 1. MIRU well service unit and all necessary safety equipment. ND WH and NU BOP.
- 2. 2\%" tbg currently set at 12,103'. Circulate plugging mud to surface.
- 3. Test casing above and below identified leaks with packer to 500psi, 30mins
- **4.** Pick up to 9,320' and spot 25 sx class "H" cement from 9,320'-9,130' (this will cover top of Bone Spring). Pick up and reverse clean, no tag required.
- 5. Pick up to 8,946' and attempt to squeeze into leaks. If pressuring up above 500psi, spot 130 sx class "H" cement from 8,946'-7,794' (this will cover bad csg interval). Pick up, reverse clean and POOH to WOC. If able to establish injection, squeeze enough volume to cover both annulus and ID
- 6. RU WL to RIH to tag TOC, then run CBL from ~7,500' to surface to verify TOC for 5½" csg.
- 7. RIH WL and perf 5½" casing at 5,155'. POOH w/ WL. TIH with tubing to spot/sqz 80 sx class "C" cement inside and outside 5½" csg from 5,155'-4,820' (this will cover top of Delaware, 8½" csg shoe and Base of Salt). Pick up, reverse clean and POOH to WOC.
- **8.** RU WL to RIH to tag TOC, then perf 5½" casing at 2,000'. POOH w/ WL. TIH with tubing to spot/sqz 30 sx class "C" cement inside and outside 5½" csg from 2,000'-1,880' (this is a spacer plug). Pick up, reverse clean and POOH to WOC.
- **9.** RU WL to RIH to tag TOC, then perf 5½" casing at 1,050'. POOH w/ WL. TIH with tubing to spot/sqz 30 sx class "C" cement inside and outside 5½" csg from 1,050'-940' (this will cover Top of Salt). Pick up, reverse clean and POOH to WOC.
- 10. RU WL to RIH to tag TOC, then perf 5½" casing at 700'. POOH w/ WL. TIH with tubing to spot/sqz 25 sx class "C" cement inside and outside 5½" csg from 700'-600' (this will cover 11¾" csg shoe). Pick up, reverse clean and POOH to WOC.



- **10.** RU WL to RIH to tag TOC, then perf 5½" csg at 150'. POOH w/ WL. Circulate 40 sx class "C" cement inside and outside 5½" csg from 150'-surface (surface plug).
- **11.** Cutoff WH, verify cement to surface on all casing strings and top off as necessary.
- **12.** RDMO well service unit, install dry hole marker and clean location.

Production Engineer: 73. A Salar Date: 9/17/2024

Brice A. Letcher, P.E.

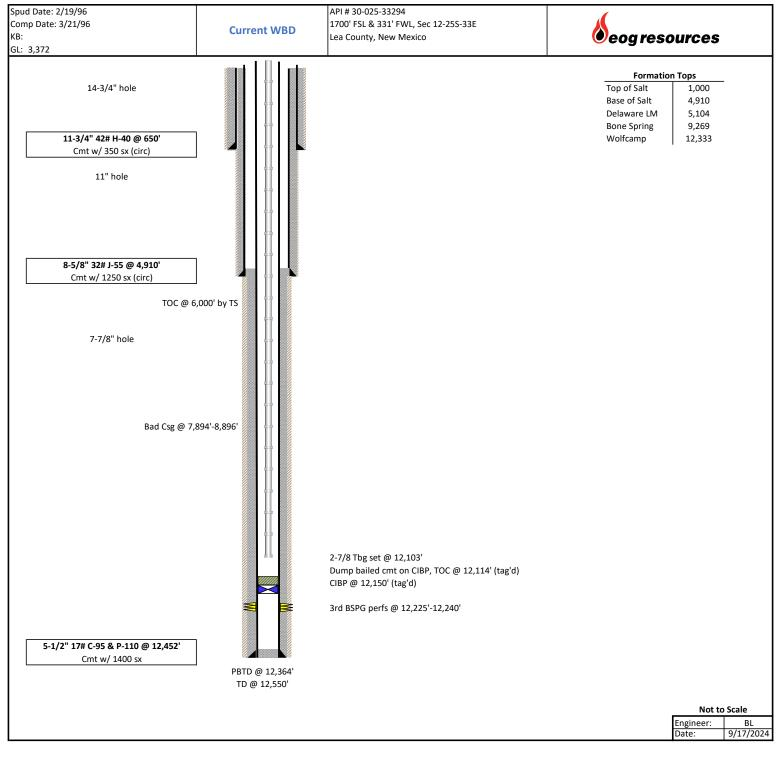


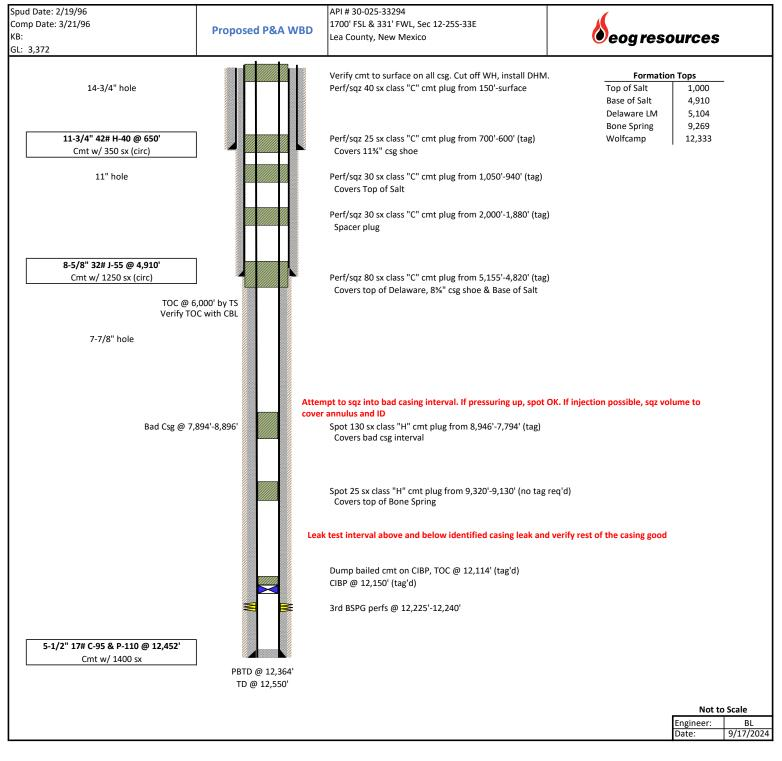
AFE Coding

Code	Description
231 406	COMP - Fuel
231 407	COMP - Water
231 408	COMP - Mud & Chemicals
231 409	COMP - Cementing & Service
231 415	COMP - Transportation
231 417	COMP - Equipment Rental
231 418	COMP - Rig
231 420	COMP - Fishing/Equip Lost in Hole
231 421	COMP - Safety
231 424	COMP - Supervision
231 436	COMP - Tbg Inspect/Handling
231 442	COMP - Wireline Services
231 444	COMP - Tbg Services (Hot Oil)
231 446	COMP - Contract Labor
231 447	COMP - Disposal Costs



Emergency Contact Information			
In the event of an ac	cident/safety incident involving EOG e	mployees or contr	act personnel
contact:			
Name	Title	Cell	Office
Sonny Cervantes	Sr. Safety Rep	432-488-8879	
Gerald Powell	Sr. Safety Rep	432-967-7583	
In the event of a spill	or environmental release contact:		
Name	Title	Cell	Office
Doug Lowrie	Environmental Manager	432-425-6923	
In the event of well of	ontrol issues contact:		
Name		Cell	Office
EOG Well Control		432-686-6970	
Production Departme	ent Contacts:		
Name	Title	Cell	Office
Paul Corrales	NM Production Superintendent	432-425-9094	
Kyle Bangert	Production Foreman	575-390-3723	
Roberto Natividad	AL Tech/Lead Lease Op	432-310-4958	
Aaron Hinojosa	Lead Lease Operator	432-305-7636	
Brice Letcher	Production Engineer	575-748-5021	
Clinton Cox	Production Manager	432-894-4920	
James McMath	Production Superintendent, WO Rigs	432-269-1651	
Ron Willett	Production Advisor	432-230-2135	
Completions Departr	nent Contacts:		
Name	Title	Cell	Office
JP Dillard	Completions Superintendent	210-585-1632	
Alex Richter	Completions Engineer Advisor	432-634-9148	
Malcolm Yates	Completions Manager	432-634-3380	
Police/Fire/Hospital	Contacts		
Fire			911
Sheriff (Eddy County)			575-887-7551
Sheriff (Lea County)			575-396-3611
Hospital – Carlsbad Medical Center (Carlsbad, NM)			575-887-4100
Hospital – Lea Regional Medical Center (Hobbs, NM)			575-492-5000
Hospital – Nor-Lea General Hospital (Lovington, NM)			575-396-6611
Hospital – Winkler Co	432-586-5864		





BUREAU OF LAND MANAGEMENT Carlsbad Field Office 620 East Greene Street Carlsbad, New Mexico 88220 575-234-5972

Permanent Abandonment of Federal Wells Conditions of Approval (LPC Habitat)

Failure to comply with the following Conditions of Approval may result in a Notice of Incidents of Noncompliance (INC) in accordance with 43 CFR 3163.1.

1. Plugging operations shall commence within <u>ninety (90)</u> days from the approval date of this Notice of Intent to Abandon.

If you are unable to plug the well by the 90th day provide this office, prior to the 90th day, with the reason for not meeting the deadline and a date when we can expect the well to be plugged. Failure to do so will result in enforcement action.

The rig used for the plugging procedure cannot be released and moved off without the prior approval of the authorized officer. Failure to do so may result in enforcement action.

- 2. <u>Notification:</u> Contact the appropriate BLM office at least 24 hours prior to the commencing of any plugging operations. For wells in Chaves and Roosevelt County, call 575-627-0272; Eddy County, call 575-361-2822; Lea County, call 575-689-5981.
- 3. <u>Blowout Preventers</u>: A blowout preventer (BOP), as appropriate, shall be installed before commencing any plugging operation. The BOP must be installed and maintained as per API and manufacturer recommendations. The minimum BOP requirement is a 2M system for a well not deeper than 9,090 feet; a 3M system for a well not deeper than 13,636 feet; and a 5M system for a well not deeper than 22,727 feet.
- 4. <u>Mud Requirement:</u> Mud shall be placed between all plugs. Minimum consistency of plugging mud shall be obtained by mixing at the rate of 25 sacks (50 pounds each) of gel per 100 barrels of **fresh** water. Minimum nine (9) pounds per gallon.
- 5. <u>Cement Requirement</u>: Sufficient cement shall be used to bring any required plug to the specified depth and length. Any given cement volumes on the proposed plugging procedure are merely estimates and are not final. Unless specific approval is received, no plug except the surface plug shall be less than 25 sacks of cement. Any plug that requires a tag will have a minimum WOC time of 4 hours for Class C or accelerated cement (calcium chloride) and 6 hours for Class H. Tagging the plug means running in the hole with a string of tubing or drill pipe and placing sufficient weight on the plug to ensure its integrity. Other methods of tagging the plug may be approved by the BLM authorized officer or BLM field representative.

In lieu of a cement plug across perforations in a cased hole (not for any other plugs), a bridge plug set within 50 feet to 100 feet above the perforations shall be capped with 25 sacks of cement. If a

bailer is used to cap this plug, 35 feet of cement shall be sufficient. **Before pumping or bailing** cement on top of CIBP, tag will be required to verify depth. Based on depth, a tag of the cement may be deemed necessary.

Unless otherwise specified in the approved procedure, the cement plug shall consist of either Neat Class "C", for up to 7,500 feet of depth or Neat Class "H", for deeper than 7,500 feet plugs.

Fluid used to mix the cement in R111Q shall be saturated with the salts common to the section penetrated, and in suitable proportions but not less than 1% and not more than 3% calcium chloride by weight of cement will be considered the desired mixture whenever possible.

6. Below Ground Level Cap (Lesser Prairie-Chicken Habitat): All casing shall be cut-off at the base of the cellar or 3 feet below final restored ground level (whichever is deeper). The BLM is to be notified BY PHONE (numbers listed in 2. Notifications) a minimum of 4 hours prior to the wellhead being cut off to verify that cement is to surface in the casing and all annuluses. Wellhead cut off shall commence within ten (10) calendar days of the well being plugged. If the cut off cannot be done by the 10th day, the BLM is to be contacted with justification to receive an extension for completing the cut off.

Upon the plugging and subsequent abandonment of wells that are located in lesser prairie-chicken habitat, the casings shall be cut-off at the base of the cellar or 3 feet below final restored ground level (whichever is deeper). The well bore shall then be covered with a metal plate at least ¼ inch thick and welded in place. A weep hole shall be left in the plate and/or casing. The following information shall be permanently inscribed on the plate: well name and number, name of operator, lease serial number, surveyed location (quarter-quarter section, section, township and range or other authorized survey designation acceptable to the authorized officer such as metes and bounds).

NMOCD also requires the operator to notify NMOCD when this type of dry hole marker is used. This can be done on the subsequent report of abandonment which is submitted to the BLM after the well is plugged. State that a below ground cap was installed as required in the COA's from the BLM.

- 7. <u>Subsequent Plugging Reporting:</u> Within 30 days after plugging work is completed, file one original and three copies of the Subsequent Report of Abandonment, Form 3160-5 to BLM. The report should give in detail the manner in which the plugging work was carried out, the extent (by depths) of cement plugs placed, and the size and location (by depths) of casing left in the well. **Show date well was plugged.**
- 8. <u>Trash:</u> All trash, junk and other waste material shall be contained in trash cages or bins to prevent scattering and will be removed and deposited in an approved sanitary landfill. Burial on site is not permitted.

Following the submission and approval of the Subsequent Report of Abandonment, surface restoration will be required. See attached reclamation objectives.

Timing Limitation Stipulation/ Condition of Approval for Lesser Prairie-Chicken:

From March 1st through June 15th annually, abandonment activities will be allowed except between the hours from 3:00 am and 9:00 am. Normal vehicle use on existing roads will not be restricted



United States Department of the Interior

BUREAU OF LAND MANAGEMENT

Carlsbad Field Office 620 E. Greene St. Carlsbad, New Mexico 88220-6292 www.blm.gov/nm



In Reply Refer To: 1310

Reclamation Objectives and Procedures

Reclamation Objective: Oil and gas development is one of many uses of the public lands and resources. While development may have a short- or long-term effect on the land, successful reclamation can ensure the effect is not permanent. During the life of the development, all disturbed areas not needed for active support of production operations should undergo "interim" reclamation in order to minimize the environmental impacts of development on other resources and uses. At final abandonment, well locations, production facilities, and access roads must undergo "final" reclamation so that the character and productivity of the land and water are restored.

The long-term objective of final reclamation is to set the course for eventual ecosystem restoration, including the restoration of the natural vegetation community, hydrology, and wildlife habitats. In most cases this means returning the land to a condition approximating or equal to that which existed prior to the disturbance. The final goal of reclamation is to restore the character of the land and water to its pre-disturbance condition. The operator is generally not responsible for achieving full ecological restoration of the site. Instead, the operator must achieve the short-term stability, visual, hydrological, and productivity objectives of the surface management agency and take steps necessary to ensure that long-term objectives will be reached through natural processes.

To achieve these objectives, remove any/all contaminants, scrap/trash, equipment, pipelines and powerlines (Contact service companies, allowing plenty of time to have the risers and power lines and poles removed prior to reclamation, don't wait till the last day and try to get them to remove infrastructure). Strip and remove caliche, contour the location to blend with the surrounding landscape, re-distribute the native soils, provide erosion control as needed, rip (across the slope and seed as specified in the original APD COA. This will apply to well pads, facilities, and access roads. Barricade access road at the starting point. If reserve pits have not reclaimed due to salts or other contaminants, submit a plan for approval, as to how you propose to provide adequate restoration of the pit area.

- 1. The Application for Permit to Drill or Reenter (APD, Form 3160-3), Surface Use Plan of Operations must include adequate measures for stabilization and reclamation of disturbed lands. Oil and Gas operators must plan for reclamation, both interim and final, up front in the APD process as per Onshore Oil and Gas Order No. 1.
- 2. For wells and/or access roads not having an approved plan, or an inadequate plan for surface reclamation (either interim or final reclamation), the operator must submit a proposal describing the procedures for reclamation. For interim reclamation, the appropriate time for submittal would be when filing the Well Completion or Recompletion Report and Log (Form 3160-4). For final reclamation, the appropriate time for submittal would be when filing the Notice of Intent, or the Subsequent Report of Abandonment, Sundry Notices and Reports on Wells (Form 3160-5). Interim reclamation is to be completed within 6 months of well abandonment.
- The operator must file a Subsequent Report Plug and Abandonment (Form 3160-5) following the plugging of a well
- 4. Previous instruction had you waiting for a BLM specialist to inspect the location and provide you with reclamation requirements. If you have an approved Surface Use Plan of Operation and/or an approved Sundry

Notice, you are free to proceed with reclamation as per approved APD. If you have issues or concerns, contact a BLM specialist to assist you. It would be in your interest to have a BLM specialist look at the location and access road prior to the removal of reclamation equipment to ensure that it meets BLM objectives. Upon conclusion submit a Form 3160-5, Subsequent Report of Reclamation. This will prompt a specialist to inspect the location to verify work was completed as per approved plans.

- 5. The approved Subsequent Report of Reclamation will be your notice that the native soils, contour and seedbed have been reestablished. If the BLM objectives have not been met the operator will be notified and corrective actions may be required.
- 6. It is the responsibility of the operator to monitor these locations and/or access roads until such time as the operator feels that the BLM objective has been met. If after two growing seasons the location and/or access roads are not showing the potential for successful revegetation, additional actions may be needed. When you feel the BLM objectives have been met submit a Final Abandonment Notice (FAN), Form 3160-5, stating that all reclamation requirements have been achieved and the location and/or access road is ready for a final abandonment inspection.
- 7. At this time the BLM specialist will inspect the location and/or access road. If the native soils and contour have been restored, and the revegetation is successful, the FAN will be approved, releasing the operator of any further liability of the location and/or access road. If the location and/or access road have not achieved the objective, you will be notified as to additional work needed or additional time being needed to achieve the objective.

If there are any questions, please feel free to contact any of the following specialists:

Jim Amos

Supervisory Petroleum Engineering Tech/Environmental Protection Specialist 575-234-5909 (Office), 575-361-2648 (Cell)

Arthur Arias Environmental Protection Specialist 575-234-6230

Crisha Morgan Environmental Protection Specialist 575-234-5987

Jose Martinez-Colon Environmental Protection Specialist 575-234-5951

Mark Mattozzi Environmental Protection Specialist 575-234-5713

Robert Duenas Environmental Protection Specialist 575-234-2229

Doris Lauger Martinez Environmental Protection Specialist 575-234-5926

Jaden Johnston Environmental Protection Asst. (Intern) 575-234-6252

District I
1625 N. French Dr., Hobbs, NM 88240
Phone: (575) 393-6161 Fax: (575) 393-0720

District II 811 S. First St., Artesia, NM 88210 Phone:(575) 748-1283 Fax:(575) 748-9720

District III 1000 Rio Brazos Rd., Aztec, NM 87410 Phone:(505) 334-6178 Fax:(505) 334-6170

1220 S. St Francis Dr., Santa Fe, NM 87505 Phone:(505) 476-3470 Fax:(505) 476-3462

State of New Mexico Energy, Minerals and Natural Resources Oil Conservation Division 1220 S. St Francis Dr. **Santa Fe, NM 87505**

CONDITIONS

Action 385626

CONDITIONS

Operator:	OGRID:
EOG RESOURCES INC	7377
5509 Champions Drive	Action Number:
Midland, TX 79706	385626
	Action Type:
	[C-103] NOI Plug & Abandon (C-103F)

CONDITIONS

Created By	Condition	Condition Date
kfortner	Accepted for record only BLM approval required NMOCD 9/23/24	9/23/2024