Received by OCD: 3/21/2024 8:29:48 AM U.S. Department of the Interior BUREAU OF LAND MANAGEMENT		Sundry Print Report 08/01/2024
Well Name: OUTRIDER 27 FED	Well Location: T24S / R32E / SEC 27 / SWSW / 32.182168 / -103.666909	County or Parish/State: LEA / NM
Well Number: 114H	Type of Well: OIL WELL	Allottee or Tribe Name:
Lease Number: NMNM16353	Unit or CA Name:	Unit or CA Number:
US Well Number: 300255023600X1	Operator: XTO ENERGY INCORPORATED	

Notice of Intent

Sundry ID: 2802785

Type of Submission: Notice of Intent

Date Sundry Submitted: 07/24/2024

Date proposed operation will begin: 09/01/2023

Type of Action: APD Change Time Sundry Submitted: 02:54

Procedure Description: XTO Energy Company respectfully requests permission to make changes to the approved APD/well effective September 1, 2023. These changes include the change of the well name FROM: Outrider 27 Federal 114H to Outrider 27 Federal Com 114H, correct the dedicated acreage for the well, the allocated area, correct the pool names (2) and request a new property code number from the OCD. Attachments: C-102's

NOI Attachments

Procedure Description

OUTRIDER_27_FED_114H_C_102_TRISTE_DRAW_signed_07_17_2024_20240724025355.pdf

OUTRIDER_27_FED_114H_C_102_WILDCAT_signed_07_17_2024_20240724025355.pdf

Received by OCD: 8/21/2024 8:29:48 AM Well Name: OUTRIDER 27 FED	Well Location: T24S / R32E / SEC 27 / SWSW / 32.182168 / -103.666909	County or Parish/State: LEA7
Well Number: 114H	Type of Well: OIL WELL	Allottee or Tribe Name:
Lease Number: NMNM16353	Unit or CA Name:	Unit or CA Number:
US Well Number: 300255023600X1	Operator: XTO ENERGY INCORPORATED	

Operator

I certify that the foregoing is true and correct. Title 18 U.S.C. Section 1001 and Title 43 U.S.C. Section 1212, make it a crime for any person knowingly and willfully to make to any department or agency of the United States any false, fictitious or fraudulent statements or representations as to any matter within its jurisdiction. Electronic submission of Sundry Notices through this system satisfies regulations requiring a

Operator Electronic Signature: RANELL (RUSTY) KLEIN

Signed on: JUL 24, 2024 02:54 AM

Name: XTO ENERGY INCORPORATED

Title: Regulatory Analyst

Street Address: 6401 HOLIDAY HILL ROAD BLDG 5

City: MIDLAND

State: TX

Phone: (432) 620-6700

Email address: RANELL.KLEIN@EXXONMOBIL.COM

Field

Representative Name: Street Address: City: State: Phone: Email address:

BLM Point of Contact

BLM POC Name: MARIAH HUGHES BLM POC Phone: 5752345972 Disposition: Approved Signature: Cody Layton Assistant Field Manager

BLM POC Title: Land Law Examiner

Zip:

BLM POC Email Address: mhughes@blm.gov

Disposition Date: 07/26/2024

Received by OCD: 8/21/2024 8:29:48 AM

<i>cccircu by CCD</i> . <i>0</i> /2		27.70 2111				1 450 5 01	
Form 3160-5 (June 2019)		UNITED STATE PARTMENT OF THE I EAU OF LAND MAN	NTERIOR		FORM APPROVED OMB No. 1004-0137 Expires: October 31, 2021 5. Lease Serial No.		
Do not u	se this i		DRTS ON WELLS to drill or to re-enter an PD) for such proposals		6. If Indian, Allottee or	Tribe Name	
	UBMIT IN	TRIPLICATE - Other instru	uctions on page 2		7. If Unit of CA/Agree	ment, Name and/or No.	
1. Type of Well	Gas V	Vell Other			8. Well Name and No.		
2. Name of Operator					9. API Well No.		
3a. Address			3b. Phone No. (include area code) 10. H		10. Field and Pool or Exploratory Area		
4. Location of Well (Footag	ge, Sec., T.,I	R.,M., or Survey Description))		11. Country or Parish,	State	
	12. CHE	CK THE APPROPRIATE B	OX(ES) TO INDICATE NATUR	E OF NOT	ICE, REPORT OR OTH	ER DATA	
TYPE OF SUBMISS	SION		ТҮ	PE OF AC	CTION		
Notice of Intent		Acidize	Deepen Hydraulic Fracturing		duction (Start/Resume) lamation	Water Shut-Off Well Integrity	
Subsequent Report		Casing Repair Change Plans	New Construction	_	omplete porarily Abandon	Other	
Final Abandonment	Notice	Convert to Injection			er Disposal		
the proposal is to deepe the Bond under which t completion of the invol	en directiona the work will ved operation donment No	Illy or recomplete horizontal be perfonned or provide the ons. If the operation results in	ly, give subsurface locations and the Bond No. on file with BLM/BL/ n a multiple completion or recommendation or recomme	measured a A. Required pletion in a	nd true vertical depths o d subsequent reports mus new interval, a Form 31	k and approximate duration thereof. If f all pertinent markers and zones. Attach t be filed within 30 days following 60-4 must be filed once testing has been he operator has detennined that the site	

14. I hereby certify that the foregoing is true and correct. Name (<i>Printed/Typed</i>)			
	Title		
Signature	Date		
THE SPACE FOR FEDE	RAL OR STATE O	FICE USE	
Approved by			
	Title	Date	
Conditions of approval, if any, are attached. Approval of this notice does not warrant of certify that the applicant holds legal or equitable title to those rights in the subject lease which would entitle the applicant to conduct operations thereon.			
Title 18 U.S.C Section 1001 and Title 43 U.S.C Section 1212, make it a crime for any any false, fictitious or fraudulent statements or representations as to any matter within		illfully to make to any department or agency	of the United States

(Instructions on page 2)

GENERAL INSTRUCTIONS

This form is designed for submitting proposals to perform certain well operations and reports of such operations when completed as indicated on Federal and Indian lands pursuant to applicable Federal law and regulations. Any necessary special instructions concerning the use of this form and the number of copies to be submitted, particularly with regard to local area or regional procedures and practices, are either shown below, will be issued by or may be obtained from the local Federal office.

SPECIFIC INSTRUCTIONS

Item 4 - Locations on Federal or Indian land should be described in accordance with Federal requirements. Consult the local Federal office for specific instructions.

Item 13: Proposals to abandon a well and subsequent reports of abandonment should include such special information as is required by the local Federal office. In addition, such proposals and reports should include reasons for the abandonment; data on any former or present productive zones or other zones with present significant fluid contents not sealed off by cement or otherwise; depths (top and bottom) and method of placement of cement plugs; mud or other material placed below, between and above plugs; amount, size, method of parting of any casing, liner or tubing pulled and the depth to the top of any tubing left in the hole; method of closing top of well and date well site conditioned for final inspection looking for approval of the abandonment. If the proposal will involve **hydraulic fracturing operations**, you must comply with 43 CFR 3162.3-3, including providing information about the protection of usable water. Operators should provide the best available information about all formations containing water and their depths. This information could include data and interpretation of resistivity logs run on nearby wells. Information may also be obtained from state or tribal regulatory agencies and from local BLM offices.

NOTICES

The privacy Act of 1974 and the regulation in 43 CFR 2.48(d) provide that you be furnished the following information in connection with information required by this application.

AUTHORITY: 30 U.S.C. 181 et seq., 351 et seq., 25 U.S.C. 396; 43 CFR 3160.

PRINCIPAL PURPOSE: The information is used to: (1) Evaluate, when appropriate, approve applications, and report completion of subsequent well operations, on a Federal or Indian lease; and (2) document for administrative use, information for the management, disposal and use of National Resource lands and resources, such as: (a) evaluating the equipment and procedures to be used during a proposed subsequent well operation and reviewing the completed well operations for compliance with the approved plan; (b) requesting and granting approval to perform those actions covered by 43 CFR 3162.3-2, 3162.3-3, and 3162.3-4; (c) reporting the beginning or resumption of production, as required by 43 CFR 3162.4-1(c)and (d) analyzing future applications to drill or modify operations in light of data obtained and methods used.

ROUTINE USES: Information from the record and/or the record will be transferred to appropriate Federal, State, local or foreign agencies, when relevant to civil, criminal or regulatory investigations or prosecutions in connection with congressional inquiries or to consumer reporting agencies to facilitate collection of debts owed the Government.

EFFECT OF NOT PROVIDING THE INFORMATION: Filing of this notice and report and disclosure of the information is mandatory for those subsequent well operations specified in 43 CFR 3162.3-2, 3162.3-3, 3162.3-4.

The Paperwork Reduction Act of 1995 requires us to inform you that:

The BLM collects this information to evaluate proposed and/or completed subsequent well operations on Federal or Indian oil and gas leases.

Response to this request is mandatory.

The BLM would like you to know that you do not have to respond to this or any other Federal agency-sponsored information collection unless it displays a currently valid OMB control number.

BURDEN HOURS STATEMENT: Public reporting burden for this form is estimated to average 8 hours per response, including the time for reviewing instructions, gathering and maintaining data, and completing and reviewing the form. Direct comments regarding the burden estimate or any other aspect of this form to U.S. Department of the Interior, Bureau of Land Management (1004-0137), Bureau Information Collection Clearance Officer (WO-630), 1849 C St., N.W., Mail Stop 401 LS, Washington, D.C. 20240

Additional Information

Location of Well

0. SHL: SWSW / 323 FSL / 1284 FWL / TWSP: 24S / RANGE: 32E / SECTION: 27 / LAT: 32.182168 / LONG: -103.666909 (TVD: 0 feet, MD: 0 feet) PPP: SESW / 100 FSL / 2310 FWL / TWSP: 24S / RANGE: 32E / SECTION: 27 / LAT: 32.181427 / LONG: -103.663592 (TVD: 12359 feet, MD: 12800 feet) BHL: NENW / 100 FNL / 2310 FWL / TWSP: 24S / RANGE: 32E / SECTION: 27 / LAT: 32.195661 / LONG: -103.663602 (TVD: 12359 feet, MD: 17952 feet) District I 1625 N. French Dr., Hobbs, NM 88240 Phone: (575) 393-6161 Fax: (575) 393-0720

District II 811 S. First St., Artesia, NM 88210 Phone: (575) 748-1283 Fax: (575) 748-9720

District III 1000 Rio B
 District III

 1000 Rio Brazos Road, Aztec, NM 87410

 Phone: (505) 334-6178 Fax: (505) 334-6170

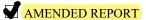
District IV 1220 S. St. Francis Dr., Santa Fe, NM 87505 Phone: (505) 476-3460 Fax: (505) 476-3462

State of New Mexico Energy, Minerals & Natural Resources Department

> OIL CONSERVATION DIVISION 1220 South St. Francis Dr. Santa Fe, NM 87505


WELL LOCATION AND ACREAGE DEDICATION PLAT

Form C-102 Revised August 1, 2011 Submit one copy to appropriate District Office



Pool Code ¹API Number Pool Name 96603 TRISTE DRAW; BONE SPRING 30-025-50236 ⁴ Property Code ⁵ Property Name Well Number **OUTRIDER 27 FEDERAL COM** 114H OGRID No. Elevation Onerator Nan 005380 **XTO ENERGY, INC.** 3,529 ¹⁰ Surface Location UL or lot no. Range North/South line Feet from the East/West line Section Township Lot Idr Feet from the County 24S SOUTH 1,284 WEST LEA М 27 32E 323 "Bottom Hole Location If Different From Surface UL or lot no. Section Feet from the East/West line County Township Range Lot Idn Feet from the North/South line М 15 24S 32E 1,270 SOUTH 990 WEST LEA ⁵Order No. ¹² Dedicated Acres ³ Joint or Infill ⁴Consolidation Code 200.00

No allowable will be assigned to this completion until all interests have been consolidated or a non-standard unit has been approved by the division.



District I 1625 N. French Dr., Hobbs, NM 88240 Phone: (575) 393-6161 Fax: (575) 393-0720

District II 811 S. First St., Artesia, NM 88210 Phone: (575) 748-1283 Fax: (575) 748-9720

District III 1000 Rio B
 District III

 1000 Rio Brazos Road, Aztec, NM 87410

 Phone: (505) 334-6178 Fax: (505) 334-6170

District IV 1220 S. St. Francis Dr., Santa Fe, NM 87505 Phone: (505) 476-3460 Fax: (505) 476-3462

State of New Mexico Energy, Minerals & Natural Resources Department

> OIL CONSERVATION DIVISION 1220 South St. Francis Dr. Santa Fe, NM 87505


WELL LOCATION AND ACREAGE DEDICATION PLAT

Form C-102 Revised August 1, 2011 Submit one copy to appropriate District Office

AMENDED REPORT

¹ A			² Pool Code		³ Pool Name							
30-	025-5023	36		97899		WC-025-G-06 S253206M; BONE SPRING						
⁴ Property C	ode			⁵ Property Name					⁶ Well Number			
				OL	JTRIDER 27 FE	EDERAL COM			114H			
⁷ OGRID N			⁸ Operator Name					⁹ Elevation				
005380	כ ו		XTO ENERGY, INC.				3,529'					
					¹⁰ Surface L	ocation		ŀ				
UL or lot no.	Section	Township	Range	Lot Idn	Feet from the	North/South line	Feet from the	East/West line	County			
м	27	24S	32E		323	SOUTH	1,284	WEST	LEA			
			" Botto	om Hole	Location If	Different From	Surface	1				
UL or lot no.	Section	Township	Range	Lot Idn	Feet from the	North/South line	Feet from the	East/West line	County			
м	15	24S	32E		1,270	SOUTH	990	WEST	LEA			
¹² Dedicated Acres	¹³ Joint or	Infill ¹⁴ Co	onsolidation C	ode ¹⁵ Ord	ler No.		I	I				
160.00												

No allowable will be assigned to this completion until all interests have been consolidated or a non-standard unit has been approved by the division.



District I 1625 N. French Dr., Hobbs, NM 88240 Phone:(575) 393-6161 Fax:(575) 393-0720 District II

811 S. First St., Artesia, NM 88210 Phone:(575) 748-1283 Fax:(575) 748-9720

District III

1000 Rio Brazos Rd., Aztec, NM 87410 Phone:(505) 334-6178 Fax:(505) 334-6170

District IV 1220 S. St Francis Dr., Santa Fe, NM 87505 Phone: (505) 476-3470 Fax: (505) 476-3462

State of New Mexico Energy, Minerals and Natural Resources Oil Conservation Division 1220 S. St Francis Dr. Santa Fe, NM 87505

CONDITIONS

Operator:	OGRID:
XTO ENERGY, INC	5380
6401 Holiday Hill Road	Action Number:
Midland, TX 79707	376020
	Action Type:
	[C-103] NOI Change of Plans (C-103A)

CONDITIONS

Created By		Condition Date
pkautz	ALL PREVIOUS COA'S APPLY	9/23/2024

Page 8 of 8

Action 376020