Received by QCD; 2/25/2025 2:07:37 PM State of New Mexico Phone: (505) 476-3441 Fax: (55) 476-3462 Revised July 18, 201 Energy, Minerals and Natural Resources General Information WELL API NO. Phone: (505) 629-6116 30-025-51693 OIL CONSERVATION DIVISION Online Phone Directory Visit: 5. Indicate Type of Lease https://www.emnrd.nm.gov/ocd/contact-us/ 1220 South St. Francis Dr. STATE FEE Santa Fe, NM 87505 6. State Oil & Gas Lease No. Multiple SUNDRY NOTICES AND REPORTS ON WELLS 7. Lease Name or Unit Agreement Name (DO NOT USE THIS FORM FOR PROPOSALS TO DRILL OR TO DEEPEN OR PLUG BACK TO A DIFFERENT RESERVOIR. USE "APPLICATION FOR PERMIT" (FORM C-101) FOR SUCH SD 18 19 FEDERAL COM 21H PROPOSALS.) 8. Well Number 1. Type of Well: Oil Well Gas Well Other SD 18 19 FEDERAL COM 21H 2. Name of Operator 9. OGRID Number 4323 Chevron USA, Inc. 3. Address of Operator 10. Pool name or Wildcat 6301 Deauville Blvd. Midland, TX 79706 WC-025 G-06 S263319P; Bone Spring (97955) 4. Well Location Unit Letter: C: 455 feet from the North line and 1486 feet from the West line Township 26 Lea County, NM Section: 18 Range 33 East, NMPM 11. Elevation (Show whether DR, RKB, RT, GR, etc.) 3222' 12. Check Appropriate Box to Indicate Nature of Notice, Report or Other Data NOTICE OF INTENTION TO: SUBSEQUENT REPORT OF: PERFORM REMEDIAL WORK □ PLUG AND ABANDON \Box REMEDIAL WORK ALTERING CASING □ П **CHANGE PLANS** COMMENCE DRILLING OPNS. TEMPORARILY ABANDON P AND A PULL OR ALTER CASING \Box MULTIPLE COMPL CASING/CEMENT JOB DOWNHOLE COMMINGLE **CLOSED-LOOP SYSTEM** OTHER: Add wells to existing Commingling Order PLC-551-A OTHER: \boxtimes 13. Describe proposed or completed operations. (Clearly state all pertinent details, and give pertinent dates, including estimated date of starting any proposed work). SEE RULE 19.15.7.14 NMAC. For Multiple Completions: Attach wellbore diagram of proposed completion or recompletion. Chevron USA, Inc. respectfully requests to add new wells to the existing Surface Commingling Order No. PLC-551-A to include the below named wells. The allocation methodology for the wells being amended into this Surface Commingling Order will follow the same well test allocation methodology originally noted in Order No. PLC-551-A. These wells fall into the same leases and pools as approved in the order. The new wells will be commingled at the Salado Draw Section 18 Satellite (located in the NENW corner of Section 18 T26S, R33E) and Section 19 Central Tank Battery (located in the NWNW corner of Section 19 T26S, R33E). Well Name ULSTR API Footages SD 18 19 FEDERAL COM 21H 30-025-51693 455' FNL, 1486' FWL UL: C, Sec 18, T26S-33E SD 18 19 FEDERAL COM 22H 30-025-51694 UL: C, Sec 18, T26S-33E 455' FNL, 1511' FWL **SD 18 19 FEDERAL 23H** 30-025-51685 UL: A, Sec 18, T26S-33E 455' FNL, 620' FEL 455' FNL, 570' FEL SD 18 19 FEDERAL 25H 30-025-51687 UL: A, Sec 18, T26S-33E Spud Date: 10/14/2024 Rig Release Date: I hereby certify that the information above is true and complete to the best of my knowledge and belief.

SIGNATURE Cindy Herrera-Murillo

TITLE Sr HSE Regulatory affairs Coordinator

Type or print name

Cindy Herrera-Murillo

E-mail address: eeof@chevron.com

PHONE: 575-263-0431

APPROVED BY:

TITLE

DATE

<u>District I</u> 1625 N. French Dr., Hobbs, NM 88240

District III

Phone: (575) 393-6161 Fax: (575) 393-0720 <u>District II</u>
811 S. First St., Artesia, NM 88210
Phone: (575) 748-1283 Fax: (575) 748-9720

1000 Rio Brazos Road, Aztec, NM 87410 Phone: (505) 334-6178 Fax: (505) 334-6170 District IV

1220 S. St. Francis Dr., Santa Fe, NM 87505 Phone: (505) 476-3460 Fax: (505) 476-3462

State of New Mexico Energy, Minerals & Natural Resources Department OIL CONSERVATION DIVISION 1220 South St. Francis Dr. Santa Fe. NM 87505

Form C-102 Revised August 1, 2011 Submit one copy to appropriate District Office

■ AMENDED REPORT

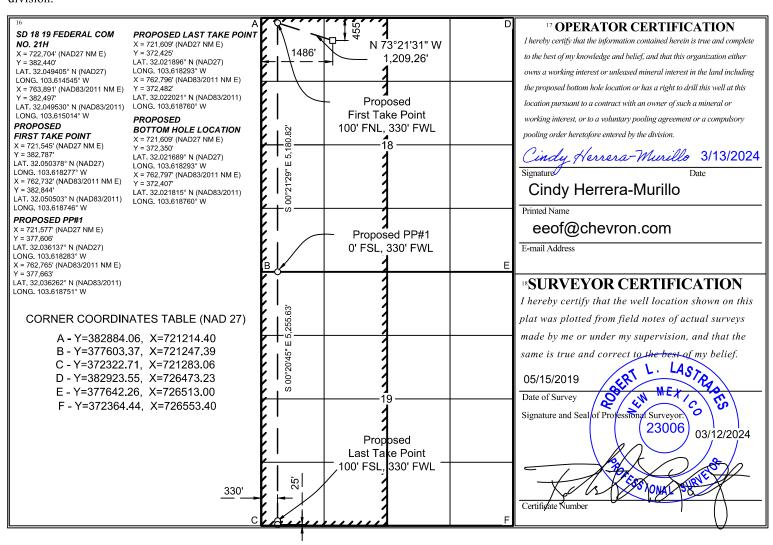
WELL LOCATION AND ACREAGE DEDICATION PLAT

| ¹ API Number | | ² Pool Code | ³ Pool Name | | |
|----------------------------|--|----------------------------------|------------------------|---------------|--|
| 30-025-51693 | | 97955 WC-025 G-06 S263319P; BONE | | SPRING | |
| ⁴ Property Code | | ⁵ Pr | operty Name | 6 Well Number | |
| 332808 | | SD 18 19 | FEDERAL COM | 21H | |
| ⁷ OGRID No. | | ⁸ Operator Name | | | |
| 4323 | | 3222' | | | |

¹⁰ Surface Location

| | " Surface Location | | | | | | | | | |
|---------------------------|--|--------------|----------------------------------|-------------------------|---------------|------------------|---------------|----------------|--------|--|
| UL or lot no. | Section | Township | Range | Lot Idn | Feet from the | North/South line | Feet from the | East/West line | County | |
| C | 18 | 26 SOUTH | 33 EAST, N.M.P.M. | | 455' | NORTH | 1486' | WEST | LEA | |
| | ¹¹ Bottom Hole Location If Different From Surface | | | | | | | | | |
| UL or lot no. | Section | Township | Range | Lot Idn | Feet from the | North/South line | Feet from the | East/West line | County | |
| M | 19 | 26 SOUTH | 33 EAST, N.M.P.M. | | 25' | SOUTH | 330' | WEST | LEA | |
| ¹² Dedicated A | cres 13 Join | nt or Infill | ¹⁴ Consolidation Code | ¹⁵ Order No. | | | | | | |
| 640 | 640 DEFINING WELL IS SD 18 19 FEDERAL COM 422H (30-025-50086 | | | | | | | 0086 | | |

No allowable will be assigned to this completion until all interests have been consolidated or a non-standard unit has been approved by the division.



District I 1625 N. French Dr., Hobbs, NM 88240 Phone: (575) 393-6161 Fax: (575) 393-0720 District II 811 S. First St., Artesia, NM 88210

Phone: (575) 748-1283 Fax: (575) 748-9720 District III 1000 Rio Brazos Road, Aztec, NM 87410 Phone: (505) 334-6178 Fax: (505) 334-6170

District IV 1220 S. St. Francis Dr., Santa Fe, NM 87505 Phone: (505) 476-3460 Fax: (505) 476-3462

State of New Mexico Energy, Minerals & Natural Resources Department OIL CONSERVATION DIVISION 1220 South St. Francis Dr. Santa Fe, NM 87505

Form C-102 Revised August 1, 2011 Submit one copy to appropriate District Office

☐ AMENDED REPORT

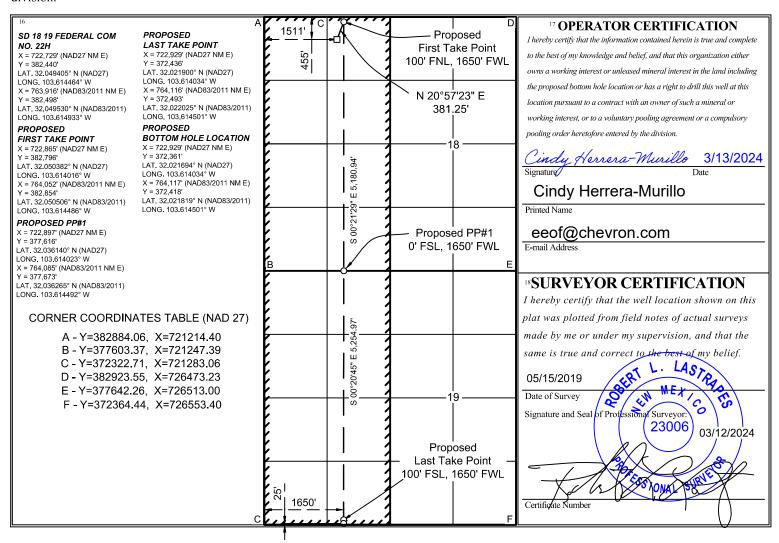
WELL LOCATION AND ACREAGE DEDICATION PLAT

| ¹ API Number | | ² Pool Code | ³ Pool Name | | | |
|----------------------------|---------------------------|----------------------------|-----------------------------------|---------------|--|--|
| 30-025-51694 | | 97955 | WC-025 G-06 S263319P; BONE SPRING | | | |
| ⁴ Property Code | | ⁵ Pr | roperty Name | 6 Well Number | | |
| 332808 | | SD 18 19 FEDERAL COM | | | | |
| ⁷ OGRID No. | | ⁸ Operator Name | | | | |
| 4323 | CHEVRON U.S.A. INC. 3222' | | | | | |
| 10 Surface Location | | | | | | |

Surface Location

| | "Surface Location | | | | | | | | |
|---------------------------|--|--------------|----------------------------------|-------------------------|---------------|------------------|---------------|----------------|--------|
| UL or lot no. | Section | Township | Range | Lot Idn | Feet from the | North/South line | Feet from the | East/West line | County |
| C | 18 | 26 SOUTH | 33 EAST, N.M.P.M | | 455' | NORTH | 1511' | WEST | LEA |
| | ¹¹ Bottom Hole Location If Different From Surface | | | | | | | | |
| UL or lot no. | Section | Township | Range | Lot Idn | Feet from the | North/South line | Feet from the | East/West line | County |
| N | 19 | 26 SOUTH | 33 EAST, N.M.P.M | | 25' | SOUTH | 1650' | WEST | LEA |
| ¹² Dedicated A | cres 13 Join | nt or Infill | ¹⁴ Consolidation Code | ¹⁵ Order No. | | | | | |
| 640 | | Γ | DEFINING WE | LL IS SD 18 19 | FEDERAL CO | M 422H (30-025-5 | 0086) | | |

No allowable will be assigned to this completion until all interests have been consolidated or a non-standard unit has been approved by the division.



District I 1625 N. French Dr., Hobbs, NM 88240 Phone: (575) 393-6161 Fax: (575) 393-0720 District II 811 S. First St., Artesia, NM 88210 Phone: (575) 748-1283 Fax: (575) 748-9720

<u>District III</u> 1000 Rio Brazos Road, Aztec, NM 87410 Phone: (505) 334-6178 Fax: (505) 334-6170 District IV

1220 S. St. Francis Dr., Santa Fe, NM 87505 Phone: (505) 476-3460 Fax: (505) 476-3462

State of New Mexico Energy, Minerals & Natural Resources Department OIL CONSERVATION DIVISION 1220 South St. Francis Dr. Santa Fe. NM 87505

Form C-102 Revised August 1, 2011 Submit one copy to appropriate District Office

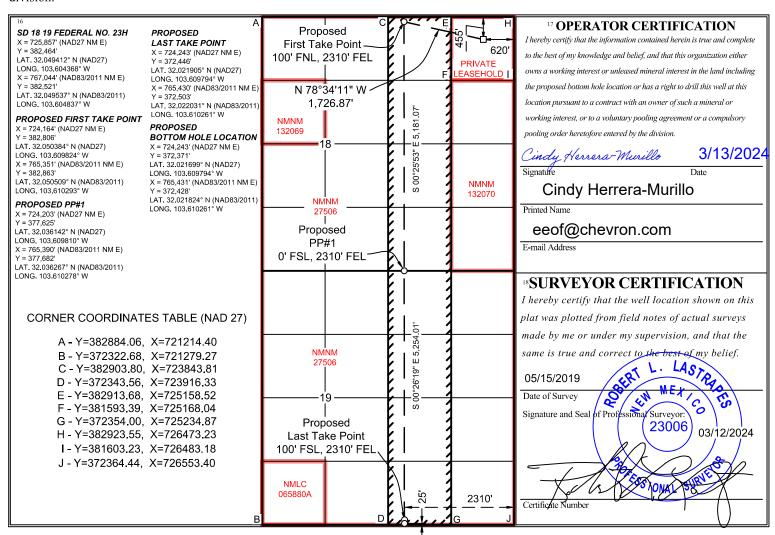
☐ AMENDED REPORT

WELL LOCATION AND ACREAGE DEDICATION PLAT

| ¹ API Number | | ² Pool Code | ³ Pool Name | | | |
|--------------------------------|--|----------------------------|-----------------------------------|--|--|--|
| 30-025-51685 | | 97955 | WC-025 G-06 S263319P; BONE SPRING | | | |
| ⁴ Property Code | | ⁵ Pr | 6 Well Number | | | |
| 332808 | | SD 18 | 23Н | | | |
| ⁷ OGRID No. | | ⁸ Operator Name | | | | |
| 4323 | | CHEVRON U.S.A. INC. | | | | |
| ¹⁰ Surface Location | | | | | | |

| | Surface Location | | | | | | | | | |
|----------------|--|----------|-------------------|---------|---------------|------------------|----------------------|--------------------|--------|--|
| UL or lot no. | Section | Township | Range | Lot Idn | Feet from the | North/South line | Feet from the | East/West line | County | |
| A | 18 | 26 SOUTH | 33 EAST, N.M.P.M. | | 455' | NORTH | 620' | EAST | LEA | |
| | ¹¹ Bottom Hole Location If Different From Surface | | | | | | | | | |
| UL or lot no. | Section | Township | Range | Lot Idn | Feet from the | North/South line | Feet from the | East/West line | County | |
| О | 19 | 26 SOUTH | 33 EAST, N.M.P.M. | | 25' | SOUTH | 2310' | EAST | LEA | |
| 12 Dedicated A | 12 Dedicated Acres 13 Joint or Infill 14 Consolidation Code 15 Order No. | | | | | | | | | |
| 320 | | INFILL | |] | DEFINING WE | ELL IS SD PAD | 18 19 FEDER <i>A</i> | AL 424H (30-025-50 | 0088) | |

No allowable will be assigned to this completion until all interests have been consolidated or a non-standard unit has been approved by the division.



District I 1625 N. French Dr., Hobbs, NM 88240 Phone: (575) 393-6161 Fax: (575) 393-0720 District II 811 S. First St., Artesia, NM 88210 Phone: (575) 748-1283 Fax: (575) 748-9720

District III 1000 Rio Brazos Road, Aztec, NM 87410 Phone: (505) 334-6178 Fax: (505) 334-6170

District IV 1220 S. St. Francis Dr., Santa Fe, NM 87505 Phone: (505) 476-3460 Fax: (505) 476-3462

State of New Mexico Energy, Minerals & Natural Resources Department OIL CONSERVATION DIVISION 1220 South St. Francis Dr. Santa Fe. NM 87505

Form C-102 Revised August 1, 2011 Submit one copy to appropriate District Office

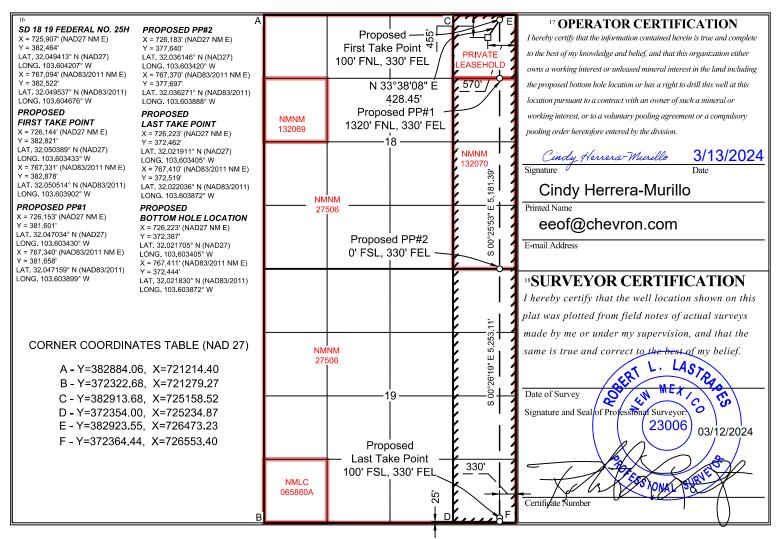
■ AMENDED REPORT

WELL LOCATION AND ACREAGE DEDICATION PLAT

| ¹ API Numbe | ¹ API Number | | ³ Pool Name | | | |
|----------------------------|-------------------------|----------------------------|-----------------------------------|---------------|--|--|
| 30-025-5168 | 37 | 97955 | WC-025 G-06 S263319P; BONE SPRING | | | |
| ⁴ Property Code | | ⁵ Pr | operty Name | 6 Well Number | | |
| 332808 | | SD 18 19 | FEDERAL COM | 25H | | |
| ⁷ OGRID No. | | ⁸ Operator Name | | | | |
| 4323 | | CHEVRON U.S.A. INC. | | | | |

| | ¹⁰ Surface Location | | | | | | | | | |
|----------------|--|----------|-------------------|---------|---------------|------------------|---------------|-------------------|--------|--|
| UL or lot no. | Section | Township | Range | Lot Idn | Feet from the | North/South line | Feet from the | East/West line | County | |
| A | 18 | 26 SOUTH | 33 EAST, N.M.P.M. | | 455' | NORTH | 570' | EAST | LEA | |
| | Bottom Hole Location If Different From Surface | | | | | | | | | |
| UL or lot no. | Section | Township | Range | Lot Idn | Feet from the | North/South line | Feet from the | East/West line | County | |
| P | 19 | 26 SOUTH | 33 EAST, N.M.P.M. | | 25' | SOUTH | 330' | EAST | LEA | |
| 12 Dedicated A | 12 Dedicated Acres 13 Joint or Infill 14 Consolidation Code 15 Order No. | | | | | | | | | |
| 320 | | INFILL | | Γ | EFINING WE | LL IS SD 18 19 | FEDERAL CO | OM 426H (30-025-5 | 0142) | |

No allowable will be assigned to this completion until all interests have been consolidated or a non-standard unit has been approved by the division.



Sante Fe Main Office Phone: (505) 476-3441

General Information Phone: (505) 629-6116

Online Phone Directory https://www.emnrd.nm.gov/ocd/contact-us

State of New Mexico Energy, Minerals and Natural Resources Oil Conservation Division 1220 S. St Francis Dr. Santa Fe, NM 87505

CONDITIONS

Action 435312

CONDITIONS

| Operator: | OGRID: |
|---------------------|--------------------------------------|
| CHEVRON U S A INC | 4323 |
| 6301 Deauville Blvd | Action Number: |
| Midland, TX 79706 | 435312 |
| | Action Type: |
| | [C-103] Sub. General Sundry (C-103Z) |

CONDITIONS

| Created By | | Condition Date |
|----------------|--|-------------------|
| sarah.clelland | Please review the content of the order to ensure you are familiar with the authorities granted and any conditions of approval. If you have any questions regarding this matter, please contact me. | 2/26/2025 |
| sarah.clelland | This application is being approved however, operator should submit a C-103A to update the HSU for 30-025-51693 and 30-025-51694. | 2/26/2025 |