Sundry Print Report

U.S. Department of the Interior BUREAU OF LAND MANAGEMENT

Well Name: LITTLEFIELD AB Well Location: T18S / R31E / SEC 22 / County or Parish/State: EDDY /

SWNE / 32.7348211 / -103.8552001

Well Number: 11 Type of Well: OIL WELL Allottee or Tribe Name:

Lease Number: NMNM014103 Unit or CA Name: Unit or CA Number:

OPERATING LLC

Notice of Intent

Sundry ID: 2838071

Type of Submission: Notice of Intent

Type of Action: Plug and Abandonment

Date Sundry Submitted: 02/23/2025 Time Sundry Submitted: 02:29

Date proposed operation will begin: 04/01/2025

Procedure Description: 1) TAG EXISTING 4-1/2" CIBP + CMT. @ +/-3,300'; CIRC. WELL W/ M.L.F.; PRES. TEST CSG. TO 500# X HOLD FOR 30 MINS. 2) PUMP (25) SXS. CLASS "C" CMT. @ 3,300'-3,100'; WOC X TAG TOC. 3) PUMP (60) SXS. CLASS "C" CMT. @ 2,645'-2,093' (T/S.R., T/YATES); WOC X TAG TOC. 4) PERF. X ATTEMPT TO SQZ.(70) SXS. CLASS "C" CMT. @ 774'-603' (8-5/8" CSG.SHOE, T/ANHY.); WOC X TAG TOC. 5) PERF. X CIRC. TO SURF., FILLING ALL ANNULI, (30) SXS. CLASS "C" CMT. @ 100'-3'. 6) DIG OUT X CUT OFF WELLHEAD 3' B.G.L.; VERIFY CMT. TO SURF. ON ALL ANNULI; WELD ON STEEL PLATE TO CSGS. X INSTALL DRY HOLE MARKER. DURING THIS PROCEDURE WE PLAN TO USE A CLOSED-LOOP SYSTEM WITH A STEEL TANK AND HAUL CONTENTS TO THE REQUIRED DISPOSAL, PER OCD RULE 19.15.17.

CBL NMOCD Submitted - Action ID 379462

Surface Disturbance

Is any additional surface disturbance proposed?: No

NOI Attachments

Procedure Description

Permian_Resources CBL Littlefield_AB_Federal_011_20250223142813.pdf

Permian_Resources___Proposed_WBD___Littlefield_AB_Federal_011_20250223142755.pdf

Permian_Resources___Current_WBD___Littlefield_AB_Federal_011_20250223142741.pdf

eceived by OCD: 3/4/2025 7:22:07 AM
Well Name: LITTLEFIELD AB

Well Location: T18S / R31E / SEC 22 /

SWNE / 32.7348211 / -103.8552001

County or Parish/State: EDDY? of

NM

Zip:

Well Number: 11

Type of Well: OIL WELL

Allottee or Tribe Name:

Lease Number: NMNM014103

Unit or CA Name:

Unit or CA Number:

US Well Number: 300152030000S1

Operator: PERMIAN RESOURCES

OPERATING LLC

Conditions of Approval

Specialist Review

Littlefield_AB_11_Sundry_ID_2838071_P_A_20250303153856.pdf

Operator

I certify that the foregoing is true and correct. Title 18 U.S.C. Section 1001 and Title 43 U.S.C. Section 1212, make it a crime for any person knowingly and willfully to make to any department or agency of the United States any false, fictitious or fraudulent statements or representations as to any matter within its jurisdiction. Electronic submission of Sundry Notices through this system satisfies regulations requiring a

Operator Electronic Signature: DAVID EYLER Signed on: FEB 23, 2025 02:29 PM

Name: PERMIAN RESOURCES OPERATING LLC

Title: Agent

Street Address: 415 W. WALL AVE., SUITE 1118

City: MIDLAND State: TX

Phone: (432) 687-3033

Email address: DEYLER@MILAGRO-RES.COM

Field

Representative Name:

Street Address:

City: State:

Phone:

Email address:

BLM Point of Contact

Signature: Long Vo

BLM POC Name: LONG VO **BLM POC Title:** Petroleum Engineer

BLM POC Phone: 5759885402 BLM POC Email Address: LVO@BLM.GOV

Disposition: Approved **Disposition Date:** 03/03/2025

Disposition: Approved

Page 2 of 2

Form 3160-5 (June 2019)

UNITED STATES DEPARTMENT OF THE INTERIOR

FORM APPROVED
OMB No. 1004-0137
Expires: October 31, 202

BURE	EAU OF LAND MANAGEMENT		3. Ecase Serial 146.			
SUNDRY NOTICES AND REPORTS ON WELLS Do not use this form for proposals to drill or to re-enter all abandoned well. Use Form 3160-3 (APD) for such proposal			6. If Indian, Allottee or Tribe Name			
	TRIPLICATE - Other instructions on pag		7. If Unit of CA/Agreement, No	ame and/or No.		
1. Type of Well			8. Well Name and No.			
Oil Well Gas W	ell Other		o. Well Ivalle and Ivo.			
2. Name of Operator			9. API Well No.			
3a. Address	3b. Phone No.	(include area code)	10. Field and Pool or Explorato	ory Area		
4. Location of Well (Footage, Sec., T.,R.	.,M., or Survey Description)		11. Country or Parish, State			
12. CHEC	CK THE APPROPRIATE BOX(ES) TO INI	DICATE NATURE (OF NOTICE, REPORT OR OTH	ER DATA		
TYPE OF SUBMISSION		TYPI	E OF ACTION			
Notice of Intent	Acidize Deep		Production (Start/Resume)	Water Shut-Off		
_		raulic Fracturing Construction	Reclamation	Well Integrity Other		
Subsequent Report		and Abandon	Recomplete Temporarily Abandon	Other		
Final Abandonment Notice		Back	Water Disposal			
is ready for final inspection.)						
4. I hereby certify that the foregoing is	true and correct. Name (Printed/Typed)					
		Title				
Signature		Date				
	THE SPACE FOR FED	ERAL OR STA	TE OFICE USE			
Approved by						
		Title	Е	Date		
	ned. Approval of this notice does not warran quitable title to those rights in the subject leduct operations thereon.					
Fitle 18 U.S.C Section 1001 and Title 43	U.S.C Section 1212, make it a crime for an	ny person knowingly	and willfully to make to any dep	partment or agency of the United States		

any false, fictitious or fraudulent statements or representations as to any matter within its jurisdiction.

(Instructions on page 2)

GENERAL INSTRUCTIONS

This form is designed for submitting proposals to perform certain well operations and reports of such operations when completed as indicated on Federal and Indian lands pursuant to applicable Federal law and regulations. Any necessary special instructions concerning the use of this form and the number of copies to be submitted, particularly with regard to local area or regional procedures and practices, are either shown below, will be issued by or may be obtained from the local Federal office.

SPECIFIC INSTRUCTIONS

Item 4 - Locations on Federal or Indian land should be described in accordance with Federal requirements. Consult the local Federal office for specific instructions.

Item 13: Proposals to abandon a well and subsequent reports of abandonment should include such special information as is required by the local Federal office. In addition, such proposals and reports should include reasons for the abandonment; data on any former or present productive zones or other zones with present significant fluid contents not sealed off by cement or otherwise; depths (top and bottom) and method of placement of cement plugs; mud or other material placed below, between and above plugs; amount, size, method of parting of any casing, liner or tubing pulled and the depth to the top of any tubing left in the hole; method of closing top of well and date well site conditioned for final inspection looking for approval of the abandonment. If the proposal will involve **hydraulic fracturing operations**, you must comply with 43 CFR 3162.3-3, including providing information about the protection of usable water. Operators should provide the best available information about all formations containing water and their depths. This information could include data and interpretation of resistivity logs run on nearby wells. Information may also be obtained from state or tribal regulatory agencies and from local BLM offices.

NOTICES

The privacy Act of 1974 and the regulation in 43 CFR 2.48(d) provide that you be furnished the following information in connection with information required by this application.

AUTHORITY: 30 U.S.C. 181 et seq., 351 et seq., 25 U.S.C. 396; 43 CFR 3160.

PRINCIPAL PURPOSE: The information is used to: (1) Evaluate, when appropriate, approve applications, and report completion of subsequent well operations, on a Federal or Indian lease; and (2) document for administrative use, information for the management, disposal and use of National Resource lands and resources, such as: (a) evaluating the equipment and procedures to be used during a proposed subsequent well operation and reviewing the completed well operations for compliance with the approved plan; (b) requesting and granting approval to perform those actions covered by 43 CFR 3162.3-2, 3162.3-3, and 3162.3-4; (c) reporting the beginning or resumption of production, as required by 43 CFR 3162.4-1(c)and (d) analyzing future applications to drill or modify operations in light of data obtained and methods used.

ROUTINE USES: Information from the record and/or the record will be transferred to appropriate Federal, State, local or foreign agencies, when relevant to civil, criminal or regulatory investigations or prosecutions in connection with congressional inquiries or to consumer reporting agencies to facilitate collection of debts owed the Government.

EFFECT OF NOT PROVIDING THE INFORMATION: Filing of this notice and report and disclosure of the information is mandatory for those subsequent well operations specified in 43 CFR 3162.3-2, 3162.3-4.

The Paperwork Reduction Act of 1995 requires us to inform you that:

The BLM collects this information to evaluate proposed and/or completed subsequent well operations on Federal or Indian oil and gas leases.

Response to this request is mandatory.

The BLM would like you to know that you do not have to respond to this or any other Federal agency-sponsored information collection unless it displays a currently valid OMB control number.

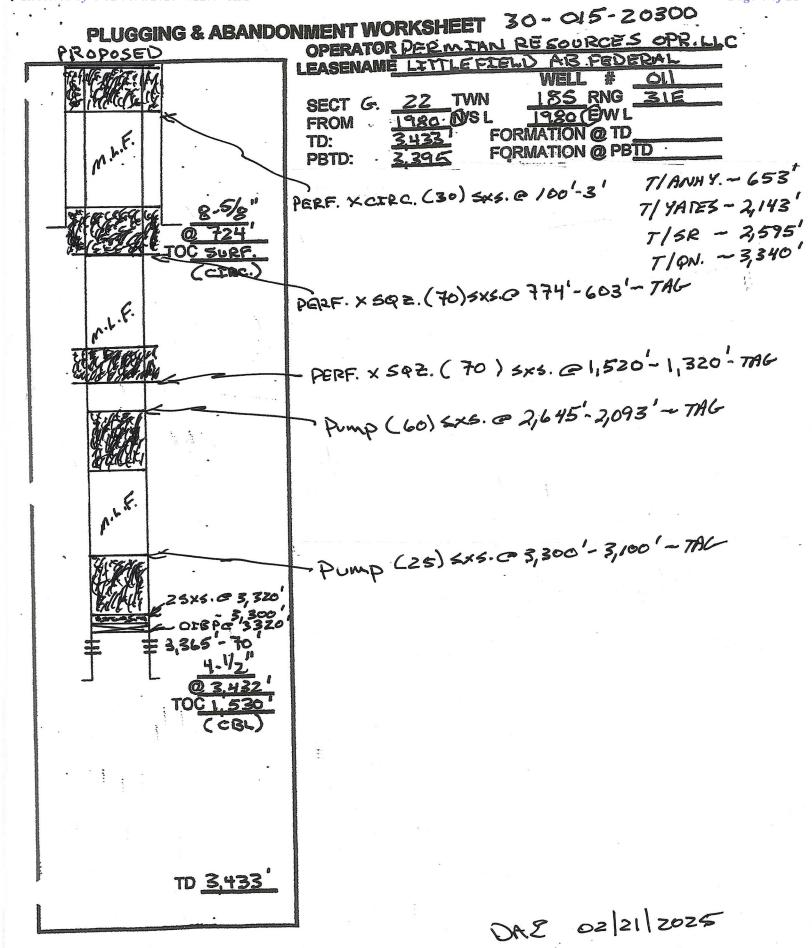
BURDEN HOURS STATEMENT: Public reporting burden for this form is estimated to average 8 hours per response, including the time for reviewing instructions, gathering and maintaining data, and completing and reviewing the form. Direct comments regarding the burden estimate or any other aspect of this form to U.S. Department of the Interior, Bureau of Land Management (1004-0137), Bureau Information Collection Clearance Officer (WO-630), 1849 C St., N.W., Mail Stop 401 LS, Washington, D.C. 20240

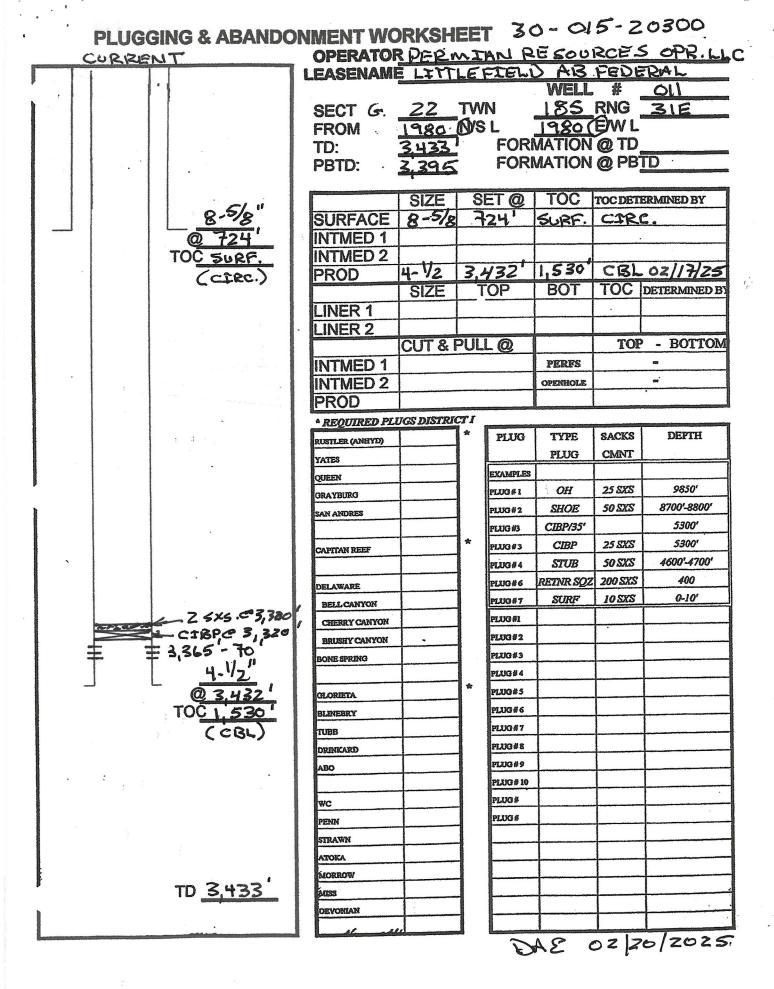
(Form 3160-5, page 2)

Additional Information

Location of Well

 $0. \ SHL: \ SWNE \ / \ 1980 \ FNL \ / \ 1980 \ FEL \ / \ TWSP: \ 18S \ / \ RANGE: \ 31E \ / \ SECTION: \ 22 \ / \ LAT: \ 32.7348211 \ / \ LONG: \ -103.8552001 \ (\ TVD: \ 0 \ feet, \ MD: \ 0 \ feet \)$ BHL: $SWNE \ / \ 1980 \ FNL \ / \ 1980 \ FEL \ / \ TWSP: \ 18S \ / \ SECTION: \ / \ LAT: \ 0.0 \ / \ LONG: \ 0.0 \ (\ TVD: \ 0 \ feet, \ MD: \ 0 \ feet \)$





Sundry Print Report

U.S. Department of the Interior BUREAU OF LAND MANAGEMENT

Well Name: LITTLEFIELD AB Well Location: T18S / R31E / SEC 22 / County or Parish/State: EDDY /

SWNE / 32.7348211 / -103.8552001 N

Well Number: 11 Type of Well: OIL WELL Allottee or Tribe Name:

Lease Number: NMNM014103 Unit or CA Name: Unit or CA Number:

OPERATING LLC

Notice of Intent

Sundry ID: 2838071

Type of Submission: Notice of Intent

Type of Action: Plug and Abandonment

Date Sundry Submitted: 02/23/2025 Time Sundry Submitted: 02:29

Date proposed operation will begin: 04/01/2025

Procedure Description: 1) TAG EXISTING 4-1/2" CIBP + CMT. @ +/-3,300'; CIRC. WELL W/ M.L.F.; PRES. TEST CSG. TO 500# X HOLD FOR 30 MINS. 2) PUMP (25) SXS. CLASS "C" CMT. @ 3,300'-3,100'; WOC X TAG TOC. 3) PUMP (40) SXS. CLASS "C" CMT. @ 2,645'-2,068' (T/S.R., T/YATES); WOC X TAG TOC. 4) PERF. X ATTEMPT TO suface SQZ.(199) SXS. CLASS "C" CMT. @ 774'-Surface' (8-5/8" CSG.SHOE, T/ANHY.) (In 54 sxs/Out 145 sxs); FILLING ALL ANNULI. 6) DIG OUT X CUT OFF WELLHEAD 3' B.G.L.; VERIFY CMT. TO SURF. ON ALL ANNULI; WELD ON STEEL PLATE TO CSGS. X INSTALL DRY HOLE MARKER. DURING THIS PROCEDURE WE PLAN TO USE A CLOSED-LOOP SYSTEM WITH A STEEL TANK AND HAUL CONTENTS TO THE REQUIRED DISPOSAL, PER OCD RULE 19.15.17.

Surface Disturbance

Is any additional surface disturbance proposed?: No

APPROVAL SUBJECT TO
GENERAL REQUIREMENTS AND
SPECIAL STIPULATIONS
ATTACHED

NOI Attachments

Procedure Description

Permian_Resources CBL Littlefield_AB_Federal_011_20250223142813.pdf

Permian_Resources___Proposed_WBD___Littlefield_AB_Federal_011_20250223142755.pdf

Permian_Resources___Current_WBD___Littlefield_AB_Federal_011_20250223142741.pdf

eceived by OCD: 3/4/2025 7:22:07 AM
Well Name: LITTLEFIELD AB

Well Location: T18S / R31E / SEC 22 /

SWNE / 32.7348211 / -103.8552001

County or Parish/State: Page 9 of

Well Number: 11 Type of Well: OIL WELL **Allottee or Tribe Name:**

Lease Number: NMNM014103

Unit or CA Name:

Unit or CA Number:

US Well Number: 300152030000S1

Operator: PERMIAN RESOURCES

OPERATING LLC

Operator

I certify that the foregoing is true and correct. Title 18 U.S.C. Section 1001 and Title 43 U.S.C. Section 1212, make it a crime for any person knowingly and willfully to make to any department or agency of the United States any false, fictitious or fraudulent statements or representations as to any matter within its jurisdiction. Electronic submission of Sundry Notices through this system satisfies regulations requiring a

Operator Electronic Signature: DAVID EYLER Signed on: FEB 23, 2025 02:29 PM

Name: PERMIAN RESOURCES OPERATING LLC

Title: Agent

Street Address: 415 W. WALL AVE., SUITE 1118

City: MIDLAND State: TX

Phone: (432) 687-3033

Email address: DEYLER@MILAGRO-RES.COM

Field

Representative Name:

Street Address:

City: State: Zip:

Phone:

Email address:

APPROVED by Long Vo Petroleum Engineer Carlsbad Field Office 575-988-50402 LVO@BLM.GOV

Form 3160-5 (June 2019)

UNITED STATES DEPARTMENT OF THE INTERIOR DUDE ALL OF LAND MANAGEMENT

FORM APPROVED
OMB No. 1004-0137
Expires: October 31, 202

BUR	EAU OF LAND MANAGEMEN	T	5. Lease Serial No.	
Do not use this t	NOTICES AND REPORTS ON form for proposals to drill or Use Form 3160-3 (APD) for s	to re-enter an	6. If Indian, Allottee or Tribe	Name
SUBMIT IN	TRIPLICATE - Other instructions on pa	age 2	7. If Unit of CA/Agreement,	Name and/or No.
1. Type of Well Oil Well Gas W	Vell Other		8. Well Name and No.	
2. Name of Operator			9. API Well No.	
3a. Address	3b. Phone N	(o. (include area code)	10. Field and Pool or Explora	atory Area
4. Location of Well (Footage, Sec., T., K	R.,M., or Survey Description)		11. Country or Parish, State	
12. CHE	CK THE APPROPRIATE BOX(ES) TO I	INDICATE NATURE C	DF NOTICE, REPORT OR OT	THER DATA
TYPE OF SUBMISSION		TYPE	OF ACTION	
Notice of Intent	Alter Casing Hy	eepen [ydraulic Fracturing [ew Construction [Production (Start/Resume) Reclamation Recomplete	Water Shut-Off Well Integrity Other
Subsequent Report Final Abandonment Notice	Change Plans Plans	ug and Abandon [ug Back [Temporarily Abandon Water Disposal	Onlei
completed. Final Abandonment No is ready for final inspection.)	tices must be filed only after all requirement.			3160-4 must be filed once testing has been the operator has detennined that the site 40 sxs from 2645' to 2068' 199 sxs from 774' to surface. (In 54 sxs/Ou 145 sxs)
4. I hereby certify that the foregoing is	true and correct. Name (Printed/Typed)	Title		
Signature		Date		
	THE SPACE FOR FE	DERAL OR STA	TE OFICE USE	
Approved by Long Vo	2	Petro	oleum Engineer	3-3-2025 Date
	hed. Approval of this notice does not warn equitable title to those rights in the subject duct operations thereon.		arlsbad Field Office	

Title 18 U.S.C Section 1001 and Title 43 U.S.C Section 1212, make it a crime for any person knowingly and willfully to make to any department or agency of the United States any false, fictitious or fraudulent statements or representations as to any matter within its jurisdiction.

(Instructions on page 2)

GENERAL INSTRUCTIONS

This form is designed for submitting proposals to perform certain well operations and reports of such operations when completed as indicated on Federal and Indian lands pursuant to applicable Federal law and regulations. Any necessary special instructions concerning the use of this form and the number of copies to be submitted, particularly with regard to local area or regional procedures and practices, are either shown below, will be issued by or may be obtained from the local Federal office.

SPECIFIC INSTRUCTIONS

Item 4 - Locations on Federal or Indian land should be described in accordance with Federal requirements. Consult the local Federal office for specific instructions.

Item 13: Proposals to abandon a well and subsequent reports of abandonment should include such special information as is required by the local Federal office. In addition, such proposals and reports should include reasons for the abandonment; data on any former or present productive zones or other zones with present significant fluid contents not sealed off by cement or otherwise; depths (top and bottom) and method of placement of cement plugs; mud or other material placed below, between and above plugs; amount, size, method of parting of any casing, liner or tubing pulled and the depth to the top of any tubing left in the hole; method of closing top of well and date well site conditioned for final inspection looking for approval of the abandonment. If the proposal will involve **hydraulic fracturing operations**, you must comply with 43 CFR 3162.3-3, including providing information about the protection of usable water. Operators should provide the best available information about all formations containing water and their depths. This information could include data and interpretation of resistivity logs run on nearby wells. Information may also be obtained from state or tribal regulatory agencies and from local BLM offices.

NOTICES

The privacy Act of 1974 and the regulation in 43 CFR 2.48(d) provide that you be furnished the following information in connection with information required by this application.

AUTHORITY: 30 U.S.C. 181 et seq., 351 et seq., 25 U.S.C. 396; 43 CFR 3160.

PRINCIPAL PURPOSE: The information is used to: (1) Evaluate, when appropriate, approve applications, and report completion of subsequent well operations, on a Federal or Indian lease; and (2) document for administrative use, information for the management, disposal and use of National Resource lands and resources, such as: (a) evaluating the equipment and procedures to be used during a proposed subsequent well operation and reviewing the completed well operations for compliance with the approved plan; (b) requesting and granting approval to perform those actions covered by 43 CFR 3162.3-2, 3162.3-3, and 3162.3-4; (c) reporting the beginning or resumption of production, as required by 43 CFR 3162.4-1(c)and (d) analyzing future applications to drill or modify operations in light of data obtained and methods used.

ROUTINE USES: Information from the record and/or the record will be transferred to appropriate Federal, State, local or foreign agencies, when relevant to civil, criminal or regulatory investigations or prosecutions in connection with congressional inquiries or to consumer reporting agencies to facilitate collection of debts owed the Government.

EFFECT OF NOT PROVIDING THE INFORMATION: Filing of this notice and report and disclosure of the information is mandatory for those subsequent well operations specified in 43 CFR 3162.3-2, 3162.3-3, 3162.3-4.

The Paperwork Reduction Act of 1995 requires us to inform you that:

The BLM collects this information to evaluate proposed and/or completed subsequent well operations on Federal or Indian oil and gas leases.

Response to this request is mandatory.

The BLM would like you to know that you do not have to respond to this or any other Federal agency-sponsored information collection unless it displays a currently valid OMB control number.

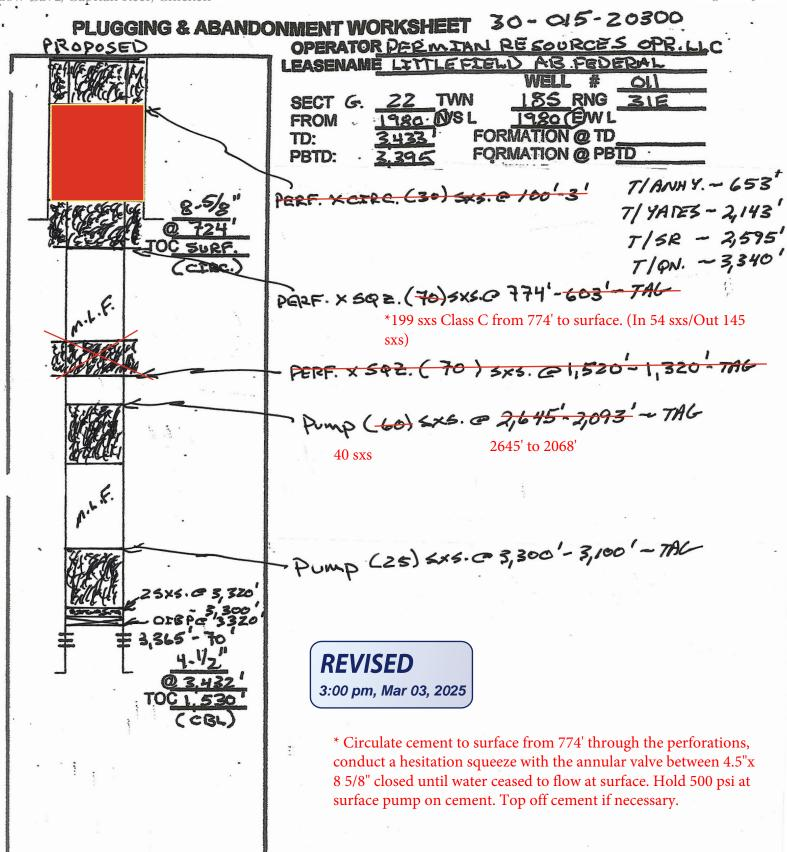
BURDEN HOURS STATEMENT: Public reporting burden for this form is estimated to average 8 hours per response, including the time for reviewing instructions, gathering and maintaining data, and completing and reviewing the form. Direct comments regarding the burden estimate or any other aspect of this form to U.S. Department of the Interior, Bureau of Land Management (1004-0137), Bureau Information Collection Clearance Officer (WO-630), 1849 C St., N.W., Mail Stop 401 LS, Washington, D.C. 20240

(Form 3160-5, page 2)

Additional Information

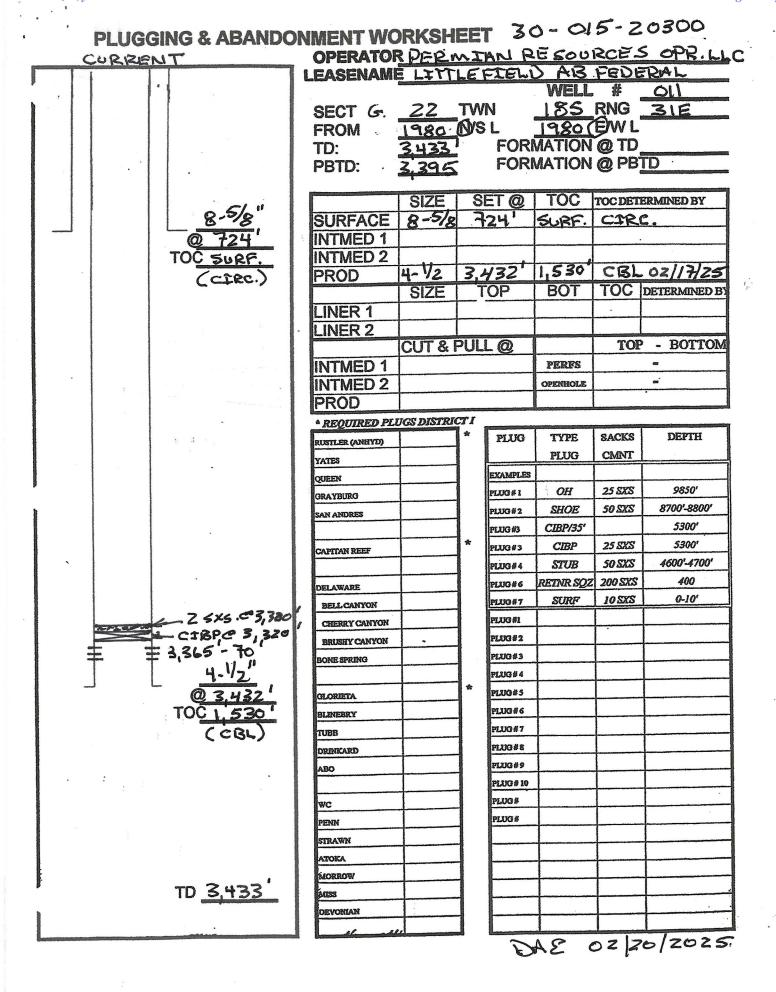
Location of Well

 $0. \ SHL: \ SWNE \ / \ 1980 \ FNL \ / \ 1980 \ FEL \ / \ TWSP: \ 18S \ / \ RANGE: \ 31E \ / \ SECTION: \ 22 \ / \ LAT: \ 32.7348211 \ / \ LONG: \ -103.8552001 \ (\ TVD: \ 0 \ feet, \ MD: \ 0 \ feet \)$ BHL: $SWNE \ / \ 1980 \ FNL \ / \ 1980 \ FEL \ / \ TWSP: \ 18S \ / \ SECTION: \ / \ LAT: \ 0.0 \ / \ LONG: \ 0.0 \ (\ TVD: \ 0 \ feet, \ MD: \ 0 \ feet \)$



DAE 02/21/2025

TD 3,433



BUREAU OF LAND MANAGEMENT Carlsbad Field Office 620 East Greene Street Carlsbad, New Mexico 88220 575-234-5972

Permanent Abandonment of Federal Wells Conditions of Approval (LPC Habitat)

Failure to comply with the following Conditions of Approval may result in a Notice of Incidents of Noncompliance (INC) in accordance with 43 CFR 3163.1.

1. Plugging operations shall commence within <u>ninety (90)</u> days from the approval date of this Notice of Intent to Abandon.

If you are unable to plug the well by the 90th day provide this office, prior to the 90th day, with the reason for not meeting the deadline and a date when we can expect the well to be plugged. Failure to do so will result in enforcement action.

The rig used for the plugging procedure cannot be released and moved off without the prior approval of the authorized officer. Failure to do so may result in enforcement action.

- 2. <u>Notification:</u> Contact the appropriate BLM office at least 24 hours prior to the commencing of any plugging operations. For wells in Chaves and Roosevelt County, call 575-627-0272; Eddy County, call 575-361-2822; Lea County, call 575-689-5981.
- 3. <u>Blowout Preventers</u>: A blowout preventer (BOP), as appropriate, shall be installed before commencing any plugging operation. The BOP must be installed and maintained as per API and manufacturer recommendations. The minimum BOP requirement is a 2M system for a well not deeper than 9,090 feet; a 3M system for a well not deeper than 13,636 feet; and a 5M system for a well not deeper than 22,727 feet.
- 4. <u>Mud Requirement:</u> Mud shall be placed between all plugs. Minimum consistency of plugging mud shall be obtained by mixing at the rate of 25 sacks (50 pounds each) of gel per 100 barrels of water. Minimum nine (9) pounds per gallon.
- 5. <u>Cement Requirement</u>: Sufficient cement shall be used to bring any required plug to the specified depth and length. Any given cement volumes on the proposed plugging procedure are merely estimates and are not final. Unless specific approval is received, no plug except the surface plug shall be less than 25 sacks of cement. Any plug that requires a tag will have a minimum WOC time of 4 hours for Class C or accelerated cement (calcium chloride) and 6 hours for Class H. Tagging the plug means running in the hole with a string of tubing or drill pipe and placing sufficient weight on the plug to ensure its integrity. Other methods of tagging the plug may be approved by the BLM authorized officer or BLM field representative.

In lieu of a cement plug across perforations in a cased hole (not for any other plugs), a bridge plug set within 50 feet to 100 feet above the perforations shall be capped with 25 sacks of cement. If a

bailer is used to cap this plug, 35 feet of cement shall be sufficient. **Before pumping or bailing** cement on top of CIBP, tag will be required to verify depth. Based on depth, a tag of the cement may be deemed necessary.

Unless otherwise specified in the approved procedure, the cement plug shall consist of either Neat Class "C", for up to 7,500 feet of depth or Neat Class "H", for deeper than 7,500 feet plugs.

Fluid used to mix the cement in R111Q shall be saturated with the salts common to the section penetrated, and in suitable proportions but not less than 1% and not more than 3% calcium chloride by weight of cement will be considered the desired mixture whenever possible.

6. <u>Below Ground Level Cap (Lesser Prairie-Chicken Habitat)</u>: All casing shall be cut-off at the base of the cellar or 3 feet below final restored ground level (whichever is deeper). The BLM is to be notified *BY PHONE* (numbers listed in 2. Notifications) a minimum of 4 hours prior to the wellhead being cut off to verify that cement is to surface in the casing and all annuluses. Wellhead cut off shall commence within ten (10) calendar days of the well being plugged. If the cut off cannot be done by the 10th day, the BLM is to be contacted with justification to receive an extension for completing the cut off.

Upon the plugging and subsequent abandonment of wells that are located in lesser prairie-chicken habitat, the casings shall be cut-off at the base of the cellar or 3 feet below final restored ground level (whichever is deeper). The well bore shall then be covered with a metal plate at least ¼ inch thick and welded in place. A weep hole shall be left in the plate and/or casing. The following information shall be permanently inscribed on the plate: well name and number, name of operator, lease serial number, surveyed location (quarter-quarter section, section, township and range or other authorized survey designation acceptable to the authorized officer such as metes and bounds).

NMOCD also requires the operator to notify NMOCD when this type of dry hole marker is used. This can be done on the subsequent report of abandonment which is submitted to the BLM after the well is plugged. State that a below ground cap was installed as required in the COA's from the BLM.

- 7. <u>Subsequent Plugging Reporting:</u> Within 30 days after plugging work is completed, file one original and three copies of the Subsequent Report of Abandonment, Form 3160-5 to BLM. The report should give in detail the manner in which the plugging work was carried out, the extent (by depths) of cement plugs placed, and the size and location (by depths) of casing left in the well. **Show date well was plugged.**
- 8. <u>Trash:</u> All trash, junk and other waste material shall be contained in trash cages or bins to prevent scattering and will be removed and deposited in an approved sanitary landfill. Burial on site is not permitted.

Following the submission and approval of the Subsequent Report of Abandonment, surface restoration will be required. See attached reclamation objectives.

Timing Limitation Stipulation/ Condition of Approval for Lesser Prairie-Chicken:

From March 1st through June 15th annually, abandonment activities will be allowed except between the hours from 3:00 am and 9:00 am. Normal vehicle use on existing roads will not be restricted



United States Department of the Interior

BUREAU OF LAND MANAGEMENT

Carlsbad Field Office 620 E. Greene St. Carlsbad, New Mexico 88220-6292 www.blm.gov/nm



In Reply Refer To: 1310

Reclamation Objectives and Procedures

Reclamation Objective: Oil and gas development is one of many uses of the public lands and resources. While development may have a short- or long-term effect on the land, successful reclamation can ensure the effect is not permanent. During the life of the development, all disturbed areas not needed for active support of production operations should undergo "interim" reclamation in order to minimize the environmental impacts of development on other resources and uses. At final abandonment, well locations, production facilities, and access roads must undergo "final" reclamation so that the character and productivity of the land and water are restored.

The long-term objective of final reclamation is to set the course for eventual ecosystem restoration, including the restoration of the natural vegetation community, hydrology, and wildlife habitats. In most cases this means returning the land to a condition approximating or equal to that which existed prior to the disturbance. The final goal of reclamation is to restore the character of the land and water to its pre-disturbance condition. The operator is generally not responsible for achieving full ecological restoration of the site. Instead, the operator must achieve the short-term stability, visual, hydrological, and productivity objectives of the surface management agency and take steps necessary to ensure that long-term objectives will be reached through natural processes.

To achieve these objectives, remove any/all contaminants, scrap/trash, equipment, pipelines and powerlines (Contact service companies, allowing plenty of time to have the risers and power lines and poles removed prior to reclamation, don't wait till the last day and try to get them to remove infrastructure). Strip and remove caliche, contour the location to blend with the surrounding landscape, re-distribute the native soils, provide erosion control as needed, rip (across the slope and seed as specified in the original APD COA. This will apply to well pads, facilities, and access roads. Barricade access road at the starting point. If reserve pits have not reclaimed due to salts or other contaminants, submit a plan for approval, as to how you propose to provide adequate restoration of the pit area.

- 1. The Application for Permit to Drill or Reenter (APD, Form 3160-3), Surface Use Plan of Operations must include adequate measures for stabilization and reclamation of disturbed lands. Oil and Gas operators must plan for reclamation, both interim and final, up front in the APD process as per Onshore Oil and Gas Order No. 1.
- 2. For wells and/or access roads not having an approved plan, or an inadequate plan for surface reclamation (either interim or final reclamation), the operator must submit a proposal describing the procedures for reclamation. For interim reclamation, the appropriate time for submittal would be when filing the Well Completion or Recompletion Report and Log (Form 3160-4). For final reclamation, the appropriate time for submittal would be when filing the Notice of Intent, or the Subsequent Report of Abandonment, Sundry Notices and Reports on Wells (Form 3160-5). Interim reclamation is to be completed within 6 months of well abandonment.
- 3. The operator must file a Subsequent Report Plug and Abandonment (Form 3160-5) following the plugging of a well.
- 4. Previous instruction had you waiting for a BLM specialist to inspect the location and provide you with reclamation requirements. If you have an approved Surface Use Plan of Operation and/or an approved Sundry

Notice, you are free to proceed with reclamation as per approved APD. If you have issues or concerns, contact a BLM specialist to assist you. It would be in your interest to have a BLM specialist look at the location and access road prior to the removal of reclamation equipment to ensure that it meets BLM objectives. Upon conclusion submit a Form 3160-5, Subsequent Report of Reclamation. This will prompt a specialist to inspect the location to verify work was completed as per approved plans.

- 5. The approved Subsequent Report of Reclamation will be your notice that the native soils, contour and seedbed have been reestablished. If the BLM objectives have not been met the operator will be notified and corrective actions may be required.
- 6. It is the responsibility of the operator to monitor these locations and/or access roads until such time as the operator feels that the BLM objective has been met. If after two growing seasons the location and/or access roads are not showing the potential for successful revegetation, additional actions may be needed. When you feel the BLM objectives have been met submit a Final Abandonment Notice (FAN), Form 3160-5, stating that all reclamation requirements have been achieved and the location and/or access road is ready for a final abandonment inspection.
- 7. At this time the BLM specialist will inspect the location and/or access road. If the native soils and contour have been restored, and the revegetation is successful, the FAN will be approved, releasing the operator of any further liability of the location and/or access road. If the location and/or access road have not achieved the objective, you will be notified as to additional work needed or additional time being needed to achieve the objective.

If there are any questions, please feel free to contact any of the following specialists:

Jim Amos

Supervisory Petroleum Engineering Tech/Environmental Protection Specialist 575-234-5909 (Office), 575-361-2648 (Cell)

Arthur Arias Environmental Protection Specialist 575-234-6230

Crisha Morgan Environmental Protection Specialist 575-234-5987

Jose Martinez-Colon Environmental Protection Specialist 575-234-5951

Mark Mattozzi Environmental Protection Specialist 575-234-5713

Robert Duenas Environmental Protection Specialist 575-234-2229

Doris Lauger Martinez Environmental Protection Specialist 575-234-5926

Jaden Johnston Environmental Protection Asst. (Intern) 575-234-6252 Sundry ID 2838071

Sundry ID	2838071						
						Cement	
Plug Type	Тор	Bottom	Length	Tag	Sacks	Class	Notes
Surface Plug	0.00	100.00	100.00	Tag/Verify			
Top of Salt @ 653	596.47		106.53	Tag/Verify			
8.625 inch- Shoe Plug	666.76	774.00	107.24	Tag/Verify			
							Perf and squeeze
							from 774' to surface.
Dana of Oak @ 0440	0000.00	0400.00	404.40	Tag/Verify	199.00	<u></u>	Verify at surface. (In 54 sxs/Out 145 sxs)
Base of Salt @ 2140	2068.60	2190.00	121.40	rag/verily	199.00	C	54 SXS/Out 145 SXS)
				If solid			
				base no			
				need to			
				Tag (CIBP present			
				and/or			
				Mechanic			
				al Integrity			
				Test), If			
				Perf &			
				Sqz then			
				Tag, Leak			
				Test all			
				CIBP if no Open			Spot cement from
				Perforatio			2645' to 2068'.
Yates @ 2143	2071.57	2193.00	121.43		40.00	С	WOC and Tag.
							·
				l f = = 1; =1			
				If solid base no			
				need to			
				Tag (CIBP			
				present			
				and/or			
				Mechanic			
				al Integrity			
				Test), If			
				Perf & Sqz then			
				Tag, Leak			
				Test all			
				CIBP if no			
				Open			Tag CIBP @3380'
				Perforatio			and spot 25 sxs on
Queen @ 3340	3256.60				25.00	С	top.
Perforations Plug (If No CIBP)	3286.30	3420.00		Tag/Verify			
4.5 inch- Shoe Plug	3347.68	3482.00	134.32	Tag/Verify			

No more than 2000' is to be allowed between plugs in open hole, and no more than 3000' between plugs in cased hole. Class H >7500' Class C < 7500'

Fluid used to mix the cement in R111P shall be saturated with the salts common to the section penetrated, and in suitable proportions, but not more than 3% calcium chloride by weight of cement will be considered the desired mixture whenever possible.

Medium, Secretary: Top of salt to surface If no salt take the deepest fresh water or Karst Depth

High, Critical: Bottom of Karst to surface or Deepest fresh water, whichever is greater R111P: 50 Feet from Base of Salt to surface.

Class C: 1.32 ft^3/sx Class H: 1.06 ft^3/sx

Onshore Order 2.III.G Drilling Abandonment Requirements: "All formations bearing usable-quality water, oil, gas, or geothermal resources, and/or a prospectively valuable deposit of minerals shall be protected.

Cave Karst/Potash Cement Requirement:	<u>Low</u>			
8.625 inch- Shoe Plug @ 4.5 inch- Shoe Plug @	724.00 3432.00	тос @	1580.00	
Perforatons Top @	3365.00	Bottom @	3370.00	

Sante Fe Main Office Phone: (505) 476-3441

General Information Phone: (505) 629-6116

Online Phone Directory https://www.emnrd.nm.gov/ocd/contact-us

State of New Mexico Energy, Minerals and Natural Resources Oil Conservation Division 1220 S. St Francis Dr. Santa Fe, NM 87505

CONDITIONS

Action 438514

CONDITIONS

Operator:	OGRID:
Permian Resources Operating, LLC	372165
300 N. Marienfeld St Ste 1000	Action Number:
Midland, TX 79701	438514
	Action Type:
	[C-103] NOI Plug & Abandon (C-103F)

CONDITIONS

Creat	ed By	Condition	Condition Date
gco	rdero	Adhere to current Plug & Abandon (P&A) Conditions Of Approvals (COA).	3/14/2025