

Sundry Print Report

U.S. Department of the Interior BUREAU OF LAND MANAGEMENT

Well Name: OSAGE FEDERAL Well Location: T19S / R29E / SEC 34 / County or Parish/State: EDDY /

NENW / 32.6226339 / -104.0648664

Well Number: 13 Type of Well: OIL WELL Allottee or Tribe Name:

Lease Number: NMNM90807 Unit or CA Name: Unit or CA Number:

**OPERATING LLC** 

#### **Subsequent Report**

**Sundry ID: 2851662** 

Type of Submission: Subsequent Report

Type of Action: Plug and Abandonment

Date Sundry Submitted: 05/07/2025 Time Sundry Submitted: 12:13

**Date Operation Actually Began:** 04/24/2025

**Actual Procedure:** P&A Operations were completed by JMR Services, LLC on behalf of Permian Resources Operations, LLC from 4/24/2025 - 5/5/2025. Please see attached P & A Subsequent Report

#### **SR Attachments**

#### **Actual Procedure**

Osage\_Federal\_\_13\_P\_A\_SR\_20250507121202.pdf

eceived by OCD: 5/8/2025 2:40:27 PM Well Name: OSAGE FEDERAL

Well Location: T19S / R29E / SEC 34 /

NENW / 32.6226339 / -104.0648664

County or Parish/State: Page 2 of

IM

Well Number: 13

Type of Well: OIL WELL

Allottee or Tribe Name:

Lease Number: NMNM90807

**Unit or CA Name:** 

**Unit or CA Number:** 

**US Well Number: 3001526216** 

**Operator: PERMIAN RESOURCES** 

**OPERATING LLC** 

#### **Operator**

I certify that the foregoing is true and correct. Title 18 U.S.C. Section 1001 and Title 43 U.S.C. Section 1212, make it a crime for any person knowingly and willfully to make to any department or agency of the United States any false, fictitious or fraudulent statements or representations as to any matter within its jurisdiction. Electronic submission of Sundry Notices through this system satisfies regulations requiring a

Operator Electronic Signature: JESSICA DOOLING Signed on: MAY 07, 2025 12:12 PM

Name: PERMIAN RESOURCES OPERATING LLC

Title: Regulatory Specialist

Street Address: 300 N MARIENFELD ST STE 1000

City: MIDLAND State: TX

Phone: (432) 999-3072

Email address: JESSICA.DOOLING@PERMIANRES.COM

#### **Field**

**Representative Name:** 

**Street Address:** 

Citv:

State:

Zip:

Phone:

Email address:

#### **BLM Point of Contact**

BLM POC Name: JAMES A AMOS BLM POC Title: Acting Assistant Field Manager

**BLM POC Phone:** 5752345927 **BLM POC Email Address:** jamos@blm.gov

**Disposition:** Accepted **Disposition Date:** 05/08/2025

Signature: James A Amos

Page 2 of 2

Form 3160-5 (June 2019)

### UNITED STATES DEPARTMENT OF THE INTERIOR

FORM APPROVED
OMB No. 1004-0137
Expires: October 31, 202

BURI	EAU OF LAND MANA	5. Lease Serial No.				
Do not use this f	IOTICES AND REPOR form for proposals to Use Form 3160-3 (AP	drill or to re-	enter an	6. If Indian, Allottee or Tribe N	lame	
SUBMIT IN T	TRIPLICATE - Other instruc	tions on page 2		7. If Unit of CA/Agreement, N	ame a	nd/or No.
1. Type of Well  Oil Well  Gas W	Vell Other			8. Well Name and No.		
2. Name of Operator				9. API Well No.		
3a. Address	31	b. Phone No. (include	de area code)	10. Field and Pool or Explorat	ory Ar	ea
4. Location of Well (Footage, Sec., T.,R	C.,M., or Survey Description)			11. Country or Parish, State		
12. CHE	CK THE APPROPRIATE BOX	X(ES) TO INDICAT	E NATURE O	F NOTICE, REPORT OR OTH	IER D	ATA
TYPE OF SUBMISSION			TYPE	OF ACTION		
Notice of Intent	Acidize	Deepen		Production (Start/Resume)		Water Shut-Off
Tvotice of Intent	Alter Casing	Hydraulic F	Fracturing [	Reclamation		Well Integrity
Subsequent Report	Casing Repair	New Constr	ruction	Recomplete		Other
	Change Plans	Plug and Al	bandon	Temporarily Abandon		
Final Abandonment Notice	Convert to Injection	Plug Back		Water Disposal		
completed. Final Abandonment Not is ready for final inspection.)			dung reciamat	ion, nave been completed and t	ile ope	rator has determined that the site
14. I hereby certify that the foregoing is	true and correct. Name (Print					
		Title				
Signature		Date				
	THE SPACE I	FOR FEDERA	L OR STAT	TE OFICE USE		
Approved by						
			Title	I	Date	
Conditions of approval, if any, are attack certify that the applicant holds legal or e which would entitle the applicant to con	equitable title to those rights in		Office			
Title 18 U.S.C Section 1001 and Title 43	3 U.S.C Section 1212, make it	a crime for any pers	son knowingly	and willfully to make to any de	partme	ent or agency of the United States

Title 18 U.S.C Section 1001 and Title 43 U.S.C Section 1212, make it a crime for any person knowingly and willfully to make to any department or agency of the United State any false, fictitious or fraudulent statements or representations as to any matter within its jurisdiction.

(Instructions on page 2)

#### **GENERAL INSTRUCTIONS**

This form is designed for submitting proposals to perform certain well operations and reports of such operations when completed as indicated on Federal and Indian lands pursuant to applicable Federal law and regulations. Any necessary special instructions concerning the use of this form and the number of copies to be submitted, particularly with regard to local area or regional procedures and practices, are either shown below, will be issued by or may be obtained from the local Federal office.

#### **SPECIFIC INSTRUCTIONS**

*Item 4* - Locations on Federal or Indian land should be described in accordance with Federal requirements. Consult the local Federal office for specific instructions.

Item 13: Proposals to abandon a well and subsequent reports of abandonment should include such special information as is required by the local Federal office. In addition, such proposals and reports should include reasons for the abandonment; data on any former or present productive zones or other zones with present significant fluid contents not sealed off by cement or otherwise; depths (top and bottom) and method of placement of cement plugs; mud or other material placed below, between and above plugs; amount, size, method of parting of any casing, liner or tubing pulled and the depth to the top of any tubing left in the hole; method of closing top of well and date well site conditioned for final inspection looking for approval of the abandonment. If the proposal will involve **hydraulic fracturing operations**, you must comply with 43 CFR 3162.3-3, including providing information about the protection of usable water. Operators should provide the best available information about all formations containing water and their depths. This information could include data and interpretation of resistivity logs run on nearby wells. Information may also be obtained from state or tribal regulatory agencies and from local BLM offices.

#### **NOTICES**

The privacy Act of 1974 and the regulation in 43 CFR 2.48(d) provide that you be furnished the following information in connection with information required by this application.

AUTHORITY: 30 U.S.C. 181 et seq., 351 et seq., 25 U.S.C. 396; 43 CFR 3160.

PRINCIPAL PURPOSE: The information is used to: (1) Evaluate, when appropriate, approve applications, and report completion of subsequent well operations, on a Federal or Indian lease; and (2) document for administrative use, information for the management, disposal and use of National Resource lands and resources, such as: (a) evaluating the equipment and procedures to be used during a proposed subsequent well operation and reviewing the completed well operations for compliance with the approved plan; (b) requesting and granting approval to perform those actions covered by 43 CFR 3162.3-2, 3162.3-3, and 3162.3-4; (c) reporting the beginning or resumption of production, as required by 43 CFR 3162.4-1(c)and (d) analyzing future applications to drill or modify operations in light of data obtained and methods used.

ROUTINE USES: Information from the record and/or the record will be transferred to appropriate Federal, State, local or foreign agencies, when relevant to civil, criminal or regulatory investigations or prosecutions in connection with congressional inquiries or to consumer reporting agencies to facilitate collection of debts owed the Government.

EFFECT OF NOT PROVIDING THE INFORMATION: Filing of this notice and report and disclosure of the information is mandatory for those subsequent well operations specified in 43 CFR 3162.3-2, 3162.3-4.

The Paperwork Reduction Act of 1995 requires us to inform you that:

The BLM collects this information to evaluate proposed and/or completed subsequent well operations on Federal or Indian oil and gas leases.

Response to this request is mandatory.

The BLM would like you to know that you do not have to respond to this or any other Federal agency-sponsored information collection unless it displays a currently valid OMB control number.

**BURDEN HOURS STATEMENT:** Public reporting burden for this form is estimated to average 8 hours per response, including the time for reviewing instructions, gathering and maintaining data, and completing and reviewing the form. Direct comments regarding the burden estimate or any other aspect of this form to U.S. Department of the Interior, Bureau of Land Management (1004-0137), Bureau Information Collection Clearance Officer (WO-630), 1849 C St., N.W., Mail Stop 401 LS, Washington, D.C. 20240

(Form 3160-5, page 2)

#### **Additional Information**

#### **Location of Well**

 $0. \ SHL: \ NENW \ / \ 660 \ FNL \ / \ 1980 \ FWL \ / \ TWSP: \ 19S \ / \ RANGE: \ 29E \ / \ SECTION: \ 34 \ / \ LAT: \ 32.6226339 \ / \ LONG: \ -104.0648664 \ ( \ TVD: \ 0 \ feet, \ MD: \ 0 \ feet \ )$   $BHL: \ NENW \ / \ 660 \ FNL \ / \ 1980 \ FWL \ / \ TWSP: \ 19S \ / \ SECTION: \ / \ LAT: \ 0.0 \ / \ LONG: \ 0.0 \ ( \ TVD: \ 0 \ feet, \ MD: \ 0 \ feet \ )$ 

## P&A Subsequent Report Permian Resources Operating, LLC Osage Federal #13 30-015-26216

**04/24/25** MIRU Plugging equipment. Dug out cellar. Removed horse's head & unset rod pump. POH w/ twenty-one 7/8" rods and two hundred eight 3/4" rods.

04/25/25 ND wellhead, NU BOP. POH w/ 180 jts of tbg.

**04/28/25** Set 5 ½" CIBP @ 5,545'. Circulated hole w/ 122 bbls 10# MLF. Pressure tested csg, held 1000 psi. Spotted 25 sxs class C cmt @ 5,545-5,285'. WOC.

**04/29/25** Tagged TOC @ 5,336'. Spotted 30 sxs class C cmt @ 3,310-3,007'. WOC & tagged @ 2,988'.

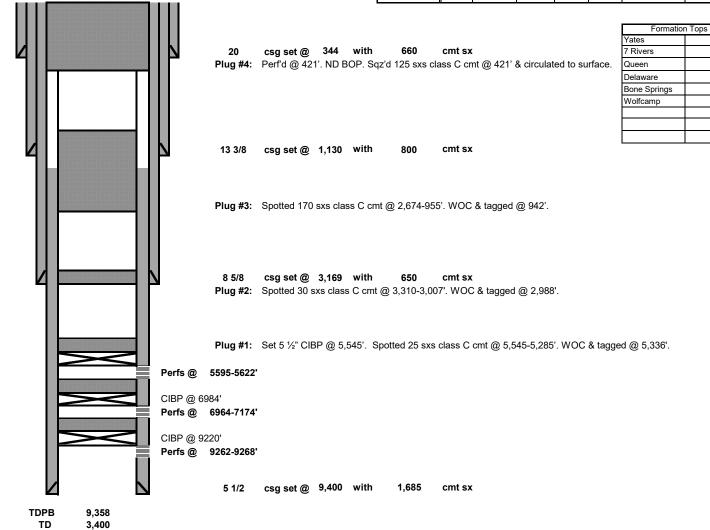
**04/30/25** Ran CBL from 2,988' to surface per Long Vo w/ BLM's request. TOC @ 1,250'. Spotted 170 sxs class C cmt @ 2,674-955'. WOC & tagged @ 942' per Long Vo w/ BLM's approval.

05/01/25 Perf'd @ 421'. ND BOP. Sqz'd 125 sxs class C cmt @ 421' & circulated to surface. RDMO.


**05/05/25** Moved in backhoe & welder. Dug out cellar. Cut off wellhead & verified cement to surface. Installed an above ground DHM. Dug up anchors, backfilled cellar, cleaned location, & moved off.

Permian R	Resources	PLUGGED		
Author:	Abby @ JMR			
Well Name	Osage Federal	Well No.	#13	
Field	Parkway; Bone Springs	API#:	30-15-26216	
County	Eddy	Location	Sec 34, T19S, R29E	
State	NM	_	660 FNL & 1980 FWL	
Spud Date	11/3/1989	GL	3304'	
_		_		


Description	O.D.	Grade	Weight	Depth	Hole	Cmt Sx	TOC
Surface Csg	20	J55	91#	344	26	660	Circ
1st Inter Csg	13 3/8	J55	48#	1,130	17 1/2	800	Circ
2nd Inter Csg	8 5/8	J55	24&32#	3,169	12 1/4	650	Circ
Prod Csg	5 1/2	N80/J55	17#	9,400	7 7/8	1,685	1250' CBL





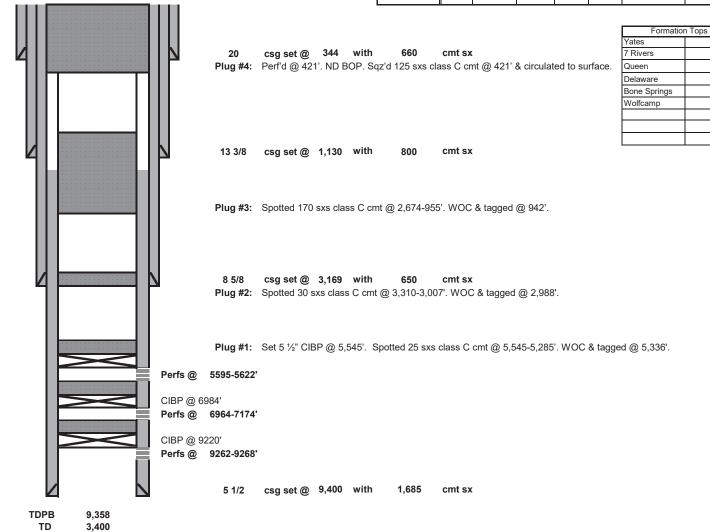






Permian F	Resources	PLUGGED			
Author:	Abby @ JMR				
Well Name	Osage Federal	Well No.	#13		
Field	Parkway; Bone Springs	API#:	30-15-26216		
County	Eddy	Location	Sec 34, T19S, R29E		
State	NM		660 FNL & 1980 FWL		
Spud Date	11/3/1989	GL	3304'		
I -					

Description	O.D.	Grade	Weight	Depth	Hole	Cmt Sx	TOC
Surface Csg	20	J55	91#	344	26	660	Circ
1st Inter Csg	13 3/8	J55	48#	1,130	17 1/2	800	Circ
2nd Inter Csg	8 5/8	J55	24&32#	3,169	12 1/4	650	Circ
Prod Csg	5 1/2	N80/J55	17#	9,400	7 7/8	1,685	1250' CBL



Sante Fe Main Office Phone: (505) 476-3441

General Information Phone: (505) 629-6116

Online Phone Directory <a href="https://www.emnrd.nm.gov/ocd/contact-us">https://www.emnrd.nm.gov/ocd/contact-us</a>

# State of New Mexico Energy, Minerals and Natural Resources Oil Conservation Division 1220 S. St Francis Dr. Santa Fe, NM 87505

CONDITIONS

Action 460332

#### **CONDITIONS**

Operator:	OGRID:
Permian Resources Operating, LLC	372165
300 N. Marienfeld St Ste 1000	Action Number:
Midland, TX 79701	460332
	Action Type:
	[C-103] Sub. Plugging (C-103P)
	1 12 22 33 3 4 2 2 7

#### CONDITIONS

Created By		Condition Date
gcordero	None	5/15/2025