BEFORE THE OIL CONSERVATION DIVISION EXAMINER HEARING AUGUST 05, 2021

CASE No. 22051

CLETUS 28-21 FED COM WCA #2H & #3H WELLS

EDDY COUNTY, NEW MEXICO



STATE OF NEW MEXICO ENERGY, MINERALS AND NATURAL RESOURCES DEPARTMENT OIL CONSERVATION DIVISION

APPLICATION OF CHISHOLM ENERGY OPERATING, LLC FOR COMPULSORY POOLING EDDY COUNTY, NEW MEXICO.

CASE NO. 22051

TABLE OF CONTENTS

Chisholm Exhibit A – Compulsory Pooling Application Checklists

Chisholm Exhibit B – Application of Chisholm Energy Operating, LLC for Compulsory

Pooling, Eddy County, New Mexico

Chisholm Exhibit C – Affidavit of Luke Shelton, Landman

Chisholm Exhibit C-1 – C-102

Chisholm Exhibit C-2 – Tract/Unit Recap

Chisholm Exhibit C-3 – Well Proposal/AFE

Chisholm Exhibit C-4 – Chronology of Contact with Uncommitted Interests

Chisholm Exhibit D – Affidavit of Josh Kuhn, Geologist

Chisholm Exhibit D-1 – Project Locator Map

Chisholm Exhibit D-2 – Wolfcamp Structure & Cross-Section Map

Chisholm Exhibit D-3 – Wolfcamp Cross-Section

Chisholm Exhibit E – Notice Affidavit

Chisholm Exhibit F - Notice of Publication

COMPULSORY POOLING APPLICATION CHECKLIST

ALL INFORMATION IN THE APPLICATION MUST BE SUPPORTED BY SIGNED AFFIDAVITS Case: 22051 **APPLICANT'S RESPONSE** Date: August 5, 2021 **Applicant Chisholm Energy Operating, LLC** Designated Operator & OGRID (affiliation if applicable) Chisholm Energy Operating, LLC (OGRID No. 327137) Applicant's Counsel: Holland & Hart LLP Case Title: APPLICATION OF CHISHOLM ENERGY OPERATING, LLC FOR COMPULSORY POOLING, EDDY COUNTY, NEW MEXICO N/A Entries of Appearance/Intervenors: Well Family Cletus 28-21 Fed Com WCA wells Formation/Pool Formation Name(s) or Vertical Extent: Wolfcamp Primary Product (Oil or Gas): Gas N/A Pooling this vertical extent: Pool Name and Pool Code: Purple Sage; Wolfcamp (Gas) Pool [98220] Well Location Setback Rules: Standard Spacing Unit Size: 640-acres, more or less **Spacing Unit** Type (Horizontal/Vertical) Horizontal Size (Acres) 640-acres, more or less **Building Blocks:** half sections Orientation: North-South Description: TRS/County E/2 of Sections 21 and 28, Township 23 South, Range 26 East, NMPM, Eddy County, New Mexico Standard Horizontal Well Spacing Unit (Y/N), If No, describe Yes **Other Situations** Depth Severance: Y/N. If yes, description No Proximity Tracts: If yes, description No Proximity Defining Well: if yes, description N/A Applicant's Ownership in Each Tract Exhibit C-2 **BEFORE THE OIL CONSERVATION DIVISION** Santa Fe, New Mexico Well(s) **Exhibit No. A** Submitted by: Chisholm Energy Operating, LLC Name & API (if assigned), surface and bottom hole location, Hearing Date: August 05, 2021 footages, completion target, orientation, completion status Case No. 22051 (standard or non-standard)

Released to Imaging: 8/2/2021 10:02:52 AM

| Received by OCD. 8/2/2021 7.48.15 AM | Fuge 3 0 |
|---|--|
| Geology | |
| Summary (including special considerations) | Exhibit D |
| Spacing Unit Schematic | Exhibit D-2 |
| Gunbarrel/Lateral Trajectory Schematic | Exhibit D-1, D-2 |
| Well Orientation (with rationale) | Exhibit D, D-1 |
| Target Formation | Exhibit D |
| HSU Cross Section | Exhibit D-3 |
| Depth Severance Discussion | N/A |
| Forms, Figures and Tables | |
| C-102 | Exhibit C-1 |
| Tracts | Exhibit C-2 |
| Summary of Interests, Unit Recapitulation (Tracts) | Exhibit C-2 |
| General Location Map (including basin) | Exhibit D-1 |
| Well Bore Location Map | Exhibit D-1 |
| Structure Contour Map - Subsea Depth | Exhibit D-2 |
| Cross Section Location Map (including wells) | Exhibit D-2 |
| Cross Section (including Landing Zone) | Exhibit D-3 |
| Additional Information | |
| Special Provisions/Stipulations | N/A |
| CERTIFICATION: I hereby certify that the information pr | ovided in this checklist is complete and accurate. |
| Printed Name (Attorney or Party Representative): | Kaitlyn A. Luck |
| Signed Name (Attorney or Party Representative): | Annalul 1 |
| Date: | 31-Jul-21 |

STATE OF NEW MEXICO ENERGY, MINERALS AND NATURAL RESOURCES DEPARTMENT OIL CONSERVATION DIVISION

APPLICATION OF CHISHOLM ENERGY OPERATING, LLC FOR COMPULSORY POOLING, EDDY COUNTY, NEW MEXICO.

CASE NO. 22051

APPLICATION

Chisholm Energy Operating, LLC ("Applicant" or "Chisholm") (OGRID No. 372137), through its undersigned attorneys, hereby files this application with the Oil Conservation Division pursuant to the provisions of NMSA 1978, § 70-2-17, for an order pooling all uncommitted interests in the Wolfcamp formation in the 640-acre horizontal spacing unit comprised of the E/2 of Sections 21 and 28, Township 23 South, Range 26 East, NMPM, Eddy County, New Mexico. In support of its application, Chisholm states:

- 1. Applicant is a working interest owner in the proposed horizontal spacing unit and has the right to drill thereon.
- 2. Applicant seeks to dedicate the above-referenced horizontal spacing unit to the following proposed initial wells:
 - (1) the Cletus 28-21 Fed Com WCA #2H well, to be horizontally drilled from a surface location in the SE/4 SE/4 (Unit P) of Section 28 to a bottom hole location in the NE/4 NE/4 (Unit A) of Section 21; and
 - (2) the Cletus 28-21 Fed Com WCA #3H well, to be horizontally drilled from a surface location in the SE/4 SE/4 (Unit P) of Section 28 to a bottom hole location in the NW/4 NE/4 (Unit B) of Section 21.

BEFORE THE OIL CONSERVATION DIVISION
Santa Fe, New Mexico
Exhibit No. B
Submitted by: Chisholm Energy Operating, LLC
Hearing Date: August 05, 2021
Case No. 22051

- 3. The completed interval of the proposed wells will comply with Statewide setbacks for oil wells.
- 4. Applicant has sought and been unable to obtain voluntary agreement for the development of these lands from all the working interest owners in the subject spacing unit.
- 5. The pooling of interests will avoid the drilling of unnecessary wells, will prevent waste, and will protect correlative rights.
- 6. In order to permit Applicant to obtain its just and fair share of the oil and gas underlying the subject lands, all uncommitted interests in this horizontal spacing unit should be pooled, and Applicant should be designated the operator of the proposed horizontal well and spacing unit.

WHEREFORE, Applicant requests that this application be set for hearing before an Examiner of the Oil Conservation Division on August 5, 2021, and, after notice and hearing as required by law, the Division enter an order:

- A. Pooling all uncommitted interests in the horizontal spacing unit;
- B. Designating Applicant operator of this horizontal spacing unit and the horizontal wells to be drilled thereon;
- C. Authorizing Applicant to recover its costs of drilling, equipping, and completing the wells;
- D. Approving the actual operating charges and costs of supervision while drilling and after completion, together with a provision adjusting the rates pursuant to the COPAS accounting procedures; and
- E. Imposing a 200% charge for the risk assumed by Applicant in drilling and completing the wells against any working interest owner who does not voluntarily participate in the drilling of the wells.

Respectfully submitted,

HOLLAND & HART LLP

By:

Michael H. Feldewert
Adam G. Rankin
Julia Broggi
Kaitlyn A. Luck
Post Office Box 2208
Santa Fe, New Mexico 87504-2208
(505) 988-4421
(505) 983-6043 Facsimile
mfeldewert@hollandhart.com
agrankin@hollandhart.com
jbroggi@hollandhart.com
kaluck@hollandhart.com

ATTORNEYS FOR CHISHOLM ENERGY OPERATING, LLC

STATE OF NEW MEXICO ENERGY, MINERALS AND NATURAL RESOURCES DEPARTMENT OIL CONSERVATION DIVISION

APPLICATION OF CHISHOLM ENERGY OPERATING, LLC FOR COMPULSORY POOLING EDDY COUNTY, NEW MEXICO.

CASE NO. 22051

AFFIDAVIT OF LUKE SHELTON, LANDMAN

Luke Shelton, of lawful age and being first duly sworn, declares as follows:

1. My name is Luke Shelton, and I am employed by Chisholm Energy Operating, LLC ("Chisholm") as a Landman.

2. I have previously testified before the New Mexico Oil Conservation Division as an expert witness in petroleum land matters. My credentials as a petroleum landman have been accepted by the Division and made a matter of record.

3. I am familiar with the application filed by Chisholm in this case, and I am familiar with the status of the lands in the subject area.

4. I do not expect any opposition to the presentation of this case by affidavits.

5. Chisholm seeks an order pooling all uncommitted interests in the Wolfcamp formation (Purple Sage; Wolfcamp (Gas) Pool [98220]) in the 640-acre horizontal spacing unit comprised of the E/2 of Sections 21 and 28, Township 23 South, Range 26 East, NMPM, Eddy County, New Mexico.

6. This unit will be initially dedicated to the following proposed initial wells:

(1) the Cletus 28-21 Fed Com WCA #2H well (API No. 30-015-45409), to be horizontally drilled from a surface location in the SE/4 SE/4 (Unit P) of Section 28 to a bottom hole location in the NE/4 NE/4 (Unit A) of Section 21; and

BEFORE THE OIL CONSERVATION DIVISION
Santa Fe, New Mexico
Exhibit No. C
Submitted by: Chisholm Energy Operating, LLC
Hearing Date: August 05, 2021
Case No. 22051

- (2) the Cletus 28-21 Fed Com WCA #3H well (API No. 30-015-45407), to be horizontally drilled from a surface location in the SE/4 SE/4 (Unit P) of Section 28 to a bottom hole location in the NW/4 NE/4 (Unit B) of Section 21.
- 7. This acreage contains federal lands and no ownership depth severances exist in the Wolfcamp formation underlying the subject acreage.
 - 8. There are no unleased mineral interest owners.
- 9. **Chisholm Exhibit C-1** contains Form C-102s for the proposed initial wells. They reflect that each well will comply with the standard setback requirements for wells in the Purple Sage; Wolfcamp Pool.
- 10. **Chisholm Exhibit C-2** identifies the tracts of lands comprising the proposed spacing unit, the working interests in each tract, and their respective percentage interest in each of the horizontal spacing unit. This exhibit reflects the working interest owners and the overriding royalty interest owners that remain to be pooled.
- 11. Chisholm has conducted a diligent search of company records, county records, telephone directors and conducted computer searches to locate contact information for each of the mineral owners that it seeks to pool.
- 12. **Chisholm Exhibit C-3** contains a sample of the well proposal letters and AFE's Chisholm sent to the working interest owners. The costs reflected in each AFE are consistent with what Chisholm and other operators have incurred for drilling similar horizontal wells in this formation in this area.
- 13. **Chisholm Exhibit C-4** contains a chronology of the contacts with the uncommitted working interest owners Chisholm have been able to locate. It reflects that Chisholm has made a good faith effort to obtain voluntary joinder of these owners in the proposed wells.

- 14. If Chisholm reaches an agreement with any of the proposed pool parties before the Division enters any order, I will let the Division know that Chisholm is no longer seeking to pool that party.
- 15. Chisholm seeks approval of overhead and administrative rates of \$7,000/month while drilling and \$700/month while producing. These rates are consistent with what Chisholm and other operators are charging in this area for these types of wells.
- 16. I provided the law firm of Holland & Hart LLP a list of names and addresses of the mineral owners that Chisholm seeks to pool and instructed that they be notified of this hearing.
- 17. **Chisholm Exhibits C-1 through C-4** were either prepared by me or compiled under my direction and supervision.

FURTHER AFFIANT SAYETH NOT.

LUKE SHELTON

STATE OF TEXAS)
COUNTY OF TARRANT)

SUBSCRIBED and SWORN to before me this ______ day of ______ day of ______ 2021 by Luke Shelton.

NOTARY PUBLIC

My Commission Expires:

01-07-2024

JOHN S. SHOBERG

Notary Public, State of Texas

Notary ID #12883965-8

My Commission Expires 01-07-2024

<u>District I</u> 1625 N. French Dr., Hobbs, NM 88240 Phone: (575) 393-6161 Fax: (575) 393-0720 District II

811 S. First St., Artesia, NM 88210 Phone: (575) 748-1283 Fax: (575) 748-9720 <u>District III</u> 1000 Rio Brazos Road, Aztec, NM 87410 Phone: (505) 334-6178 Fax: (505) 334-6170

<u>District IV</u> 1220 S. St. Francis Dr., Santa Fe, NM 87505 Phone: (505) 476-3460 Fax: (505) 476-3462

640

State of New Mexico

Energy, Minerals & Natural Resources Department OIL CONSERVATION DIVISION 1220 South St. Francis Dr. Santa Fe, NM 87505 Form C-102 Revised August 1, 2011 Submit one copy to appropriate District Office

AMENDED REPORT


WELL LOCATION AND ACREAGE DEDICATION PLAT

| ¹ API Numbe | ¹ API Number | | ² Pool Code ³ Pool Name | | | | | |
|------------------------|-------------------------|---------------------|---|--------------------------|--|--|--|--|
| 30-015-45409 | | 98220 | MP | | | | | |
| 4 Property Code | | ⁵ Pr | operty Name | ⁶ Well Number | | | | |
| 32850 | | CLETUS 28-21 | 1 FED COM WCA 2H | | | | | |
| OGRID No. | | 8 OI | perator Name | ⁹ Elevation | | | | |
| 372137 | | CHISHOLM ENE | RGY OPERATING, LLC | 3338.4 | | | | |

¹⁰ Surface Location

| | 0 | | | · | Bullace I | Document | | | | | |
|-------------------|--|--------------|---------------|---------|---------------------------|------------------|---------------|----------------|--------|--|--|
| UL or lot no. | Section | Township | Range | Lot Idn | Feet from the North/South | | Feet from the | East/West line | County | | |
| P | 28 | 23 S | 26 E | | 175 SOUTH 790 | | 790 | EAST | EDDY | | |
| | ¹¹ Bottom Hole Location If Different From Surface | | | | | | | | | | |
| UL or lot no. | Section | Township | Range | Lot Idn | Feet from the | North/South line | Feet from the | East/West line | County | | |
| A | 21 | 23 S | 26 E | | 330 NORTH 400 | | 400 | EAST | EDDY | | |
| 12 Dedicated Acre | es ¹³ Joint | or Infill 14 | Consolidation | 1 Code | 15 Order No. | | | | | | |

No allowable will be assigned to this completion until all interests have been consolidated or a non-standard unit has been approved by the division.



BEFORE THE OIL CONSERVATION DIVISION
Santa Fe, New Mexico
Exhibit No. C1
Submitted by: Chisholm Energy Operating, LLC
Hearing Date: August 05, 2021

Case No. 22051

| Intent | X | As Drill | ed | | | | | | | | | | |
|---------|------------------------|--------------------------|--------------|---------------|--------------|------------------|---------------|-------------|------------------|----------------|-----------------|----------------|--|
| API# | 015-4540 | 20 |] | | | | | | | | | | |
| | ator Nan | | | | | Propert | y Name | : | | | | Well Number | |
| | | SHOLM E RGY OP | FR ATING | 3 II <i>C</i> | | CLET | TUS 28-2 | 21 FED | COM W | CA | | 2H | |
| | LINI | LKG1 OI | LICATION | J, LLC | | | | | | | | | |
| Kick O | ff Point (| КОР) | | | | | | | | | | | |
| UL P | Section 28 | Township 23S | Range 26E | Lot | Feet 175 | | om N/S UTH | Feet 790 | | rom E/W | / County | | |
| Latitu | de 32.2684163 | | | | Longitu 1 | de 04.292214 | .0 | ı | | | NAD 83 | | |
| | | | | | | | | | | | | | |
| First T | ake Point | t (FTP) | | | | | | | | | | | |
| UL P | Section 28 | Township 23S | Range 26E | Lot | Feet 330 | | om N/S UTH | Feet 400 | | rom E/W AST | / County LEA | | |
| Latitu | de 32.268846 | 2 | | | Longitu | de 104.2909! | 520 | | | | NAD 8 | 33 | |
| Last T | ake Point | (LTP) | | | , | | | | | | , | | |
| UL A | Section 21 | Township 23S | Range 26E | Lot | Feet 330 | From N/ NORTH | /S Fee | | From E/\ EAST | N Cou | unty | | |
| Latitu | de 32.2960 |)170 | | | Longitu | de 104.290 | 9477 | | | NA | AD 83 | | |
| | | | | | | | | | | | | | |
| Is this | well the | defining w | ell for the | Horizo | ontal Spa | cing Unit | :? | YES |] | | | | |
| | | | | | | | | | | | | | |
| Is this | well an ii | nfill well? | | NO | | | | | | | | | |
| | I is yes p ng Unit. | lease prov | ride API if | availa | able, Ope | erator Na | ame an | d well | number | for De | efining well | for Horizontal | |
| API# | | |] | | | | | | | | | | |
| Opei | ator Nan | ne: | | | | Propert | y Name | : | | | | Well Number | |
| | | | | | | | | | | | | | |

KZ 06/29/2018

District I 1625 N. French Dr., Hobbs, NM 88240 Phone: (575) 393-6161 Fax: (575) 393-0720 District II

811 S. First St., Artesia, NM 88210 Phone: (575) 748-1283 Fax: (575) 748-9720 <u>District III</u>

1000 Rio Brazos Road, Aztec, NM 87410 Phone: (505) 334-6178 Fax: (505) 334-6170 <u>District IV</u>

1220 S. St. Francis Dr., Santa Fe, NM 87505 Phone: (505) 476-3460 Fax: (505) 476-3462

State of New Mexico Energy, Minerals & Natural Resources Department OIL CONSERVATION DIVISION 1220 South St. Francis Dr. Santa Fe, NM 87505

Form C-102 Revised August 1, 2011 Submit one copy to appropriate District Office

☐ AMENDED REPORT

WELL LOCATION AND ACREAGE DEDICATION PLAT

| ¹ API Numbe | er | ² Pool Code | | | | | |
|----------------------------|----|----------------------------|------------------------|--|--|--|--|
| | | | | | | | |
| ⁴ Property Code | | ⁵ Property Name | | | | | |
| | | CLETUS 28- | 3Н | | | | |
| ⁷ OGRID No. | | 8 O _l | ⁹ Elevation | | | | |
| 372137 | | CHISHOLM ENE | 3338.5 | | | | |


Surface Location

| UL or lot no. | Section | Township | Range | Lot Idn | Feet from the | North/South line | Feet from the | East/West line | County |
|---------------|---------|----------|-------|---------|---------------|------------------|---------------|----------------|--------|
| P | 28 | 23 S | 26 E | | 175 | SOUTH | 820 | EAST | EDDY |

¹¹ Bottom Hole Location If Different From Surface

| UL or lot no. B | Section 21 | Township 23 S | Range 26 E | Lot Idn | Feet from the 330 | North/South line NORTH | Feet from the 2310 | East/West line EAST | County EDDY |
|--------------------|------------|---------------|---------------|---------|-------------------|------------------------|-------------------------|------------------------|----------------|
| 12 Dedicated Acres | 3 Joint | or Infill 14 | Consolidation | 1 Code | | | ¹⁵ Order No. | | |

No allowable will be assigned to this completion until all interests have been consolidated or a non-standard unit has been approved by the division.

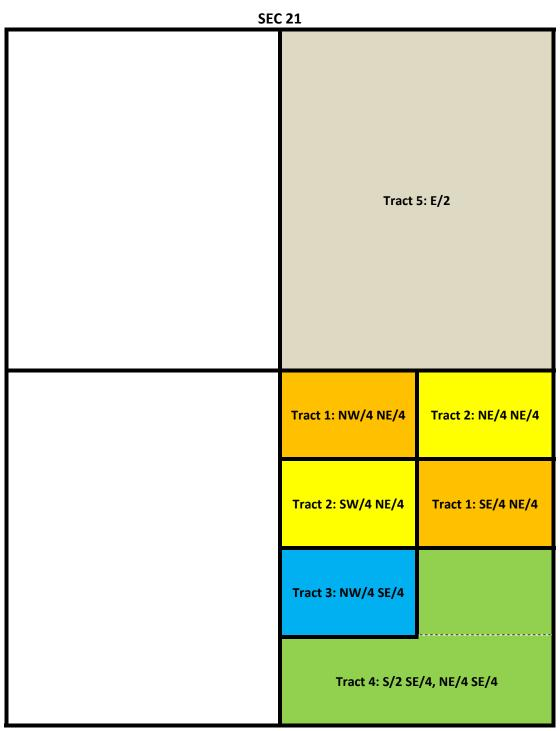


| Inten | t | As Drill | ed | | | | | | | | | | | |
|-------------|-------------------|-----------------|--------------|--------|----------------|----------------|-----------------|--------------|-------------|----------------|--------------|--------------|-----------|----------------|
| API# | | |] | | | | | | | | | | | |
| Ope | rator Nar | ne: | <u> </u> | | | Prop | perty N | ame: | | | | | | Well Number |
| | СН | ISHOLM | | | | (| CLETUS | 28-22 | 1 FED | СОМ | WCA | | | 3H |
| | | | | | | | | | | | | | | |
| | | | | | | | | | | | | | | |
| Kick C | Off Point (| KOP) | | | | | | | | | | | | |
| UL P | Section 28 | Township 23S | Range 26E | Lot | Feet 175 | | From N SOUTH | | Feet 820 | | From EAST | n E/W | County | |
| Latitu | ıde 32.2684161 | <u>I</u> | | | Longitu | ıde 104.292 |)2111 | | | | | | NAD 83 | |
| | 32.2084101 | | | | | 104.232 | 23111 | | | | | | 83 | |
| First 1 | Take Poin | t (FTP) | | | | | | | | | | | | |
| UL | Section | Township | Range | Lot | Feet | | From N | | Feet | | | n E/W | County | |
| O Latitu | 28 ıde | 235 | 26E | | 330 Longitu | ıde | SOUTH | | 2310 | | EAST | | NAD LEA | |
| | 32.268827 | 2 | | | | | 971301 | | | | | | 83 | |
| | | | | | | | | | | | | | | |
| | ake Point | | T | T | , | | | | | | | T | | |
| UL B | Section 21 | Township 23S | Range 26E | Lot | Feet 330 | Froi NOI | m N/S RTH | Feet 2310 | | From I EAST | E/W | Count LEA | У | |
| Latitu | ide 32.2960 | 0052 | | | Longitu | | .2971276 | 5 | | | | NAD 83 | | |
| | | | | | | | | | | | | | | |
| | | | | | | | | | | | | | | |
| Is this | well the | defining w | ell for the | Horizo | ontal Spa | icing l | Jnit? | | |] | | | | |
| | | | | | | | | | | | | | | |
| Is this | well an i | nfill well? | | | | | | | | | | | | |
| | | | | | | | | | | | | | | |
| | | lease prov | vide API if | availa | able, Op | erato | r Name | e and | well | numb | er fo | r Defir | ning well | for Horizontal |
| | ng Unit. | | 7 | | | | | | | | | | | |
| API# | | | | | | | | | | | | | | |
| Ope | rator Nar | ne: | | | | Prop | oerty N | ame: | | | | | | Well Number |
| | | | | | | | | | | | | | | |
| | | | | | | | | | | | | | | |

KZ 06/29/2018

CLETUS FED COM WCA 2H AND WCA 3H

T23S-R26E-Sections 28 and 21 Eddy County, NM



SEC 28

BEFORE THE OIL CONSERVATION DIVISION
Santa Fe, New Mexico
Exhibit No. C2
Submitted by: Chisholm Energy Operating, LLC
Hearing Date: August 05, 2021
Case No. 22051

Tract 1: NW/4 NE/4, SE/4 NE/4, SEC 28, 80.0 AC

| Chisholm Energy Operating, LLC | 1.000000000 |
|--------------------------------|-------------|
| TOTAL: | 1.000000000 |

Tract 2: SW/4 NE/4, NE/4 NE/4, SEC 28, 80.0 AC

| Chisholm Energy Operating, LLC | 0.88750000 |
|--------------------------------|-------------|
| S & P CO. | 0.04781250 |
| SANTO PETROLEUM LLC | 0.06468750 |
| TOTAL: | 1.000000000 |

Tract 3: NW/4 SE/4, SEC 28, 40.0 AC

| BLACKSTONE MINERALS COMPANY, L.P. | 0.50000000 |
|-----------------------------------|-------------|
| Chisholm Energy Operating, LLC | 0.50000000 |
| TOTAL: | 1.000000000 |

Tract 4: S/2 SE/4, NE/4 SE/4, SEC 28, 120.0 AC

| Chisholm Energy Operating, LLC | 0.88750000 |
|--------------------------------|-------------|
| S & P CO. | 0.04781250 |
| SANTO PETROLEUM LLC | 0.0646875 |
| TOTAL: | 1.000000000 |

Tract 5: E/2, SEC 21, 320.0 AC

| Chisholm Energy Agent, Inc. | 0.82449884 |
|---------------------------------------|-------------|
| THE ESTATE OF J. PATRICK ARBOW | 0.00014653 |
| ROBERT B. BUNN REVOCABLE LIVING TRUST | |
| DATED MAY 18, 1982; ROBERT B. BUNN, | 0.00058611 |
| TRUSTEE | |
| THE ESTATE OF EDWARD C. HALLOCK | 0.00029306 |
| JOSEPH R. HODGE | 0.00004884 |
| SANFORD J. HODGE, III | 0.00004884 |
| CHARLES C. JOHNSTON | 0.00146528 |
| THE ESTATE OF RUBY F. KAWASAKI | 0.00029306 |
| IRWIN M. KURASHIGE TRUST DATED MARCH | 0.00020206 |
| 23, 2001; IRWIN M. KURASHIGE, TRUSTEE | 0.00029306 |
| DENNIS I. MAEHARA TRUST; IRWIN M. | 0.00029306 |
| KURASHIGE, TRUSTEE | 0.00023300 |
| EOG Y RESOURCES, INC. | 0.00073264 |
| LESTER G. NAITO | 0.00029305 |
| ADOLPH P. SCHUMAN MARITAL TRUST | 0.00043958 |
| SPACE BUILDING CORPORATION | 0.00293055 |
| J. FREDERICK VAN VRANKEN, JR. | 0.00043958 |
| MICHAEL Y. MCGOVERN | 0.01000000 |
| MICHAEL W. ENGLERT | 0.01000000 |
| SHERRI B. CLARK | 0.01000000 |
| SCOTT GUTTERMAN | 0.01000000 |
| AXIS ENERGY CORPORATION | 0.00219792 |
| WPX ENERGY PERMIAN, LLC | 0.12500000 |
| TOTAL: | 1.000000000 |

UNIT RECAPITULATION

CLETUS FED COM WCA 2H AND WCA 3H T23S-R26E-E/2 of Sections 28 and 21, 640.0 AC

| Chisholm Energy Agent, Inc. | 0.41224942 |
|---|------------|
| Chisholm Energy Operating, LLC | 0.43359375 |
| WPX ENERGY PERMIAN, LLC | 0.06250000 |
| BLACKSTONE MINERALS COMPANY, L.P. | 0.03125000 |
| S & P CO. | 0.01494141 |
| SANTO PETROLEUM LLC | 0.02021484 |
| MICHAEL Y. MCGOVERN | 0.00500000 |
| MICHAEL W. ENGLERT | 0.00500000 |
| SHERRI B. CLARK | 0.00500000 |
| SCOTT GUTTERMAN | 0.00500000 |
| SPACE BUILDING CORPORATION | 0.00146528 |
| AXIS ENERGY CORPORATION | 0.00109896 |
| CHARLES C. JOHNSTON | 0.00073264 |
| EOG Y RESOURCES, INC. | 0.00036632 |
| ROBERT B. BUNN REVOCABLE LIVING | |
| TRUST DATED MAY 18, 1982; ROBERT B. | 0.00029306 |
| BUNN, TRUSTEE | |
| ADOLPH P. SCHUMAN MARITAL TRUST | 0.00021979 |
| J. FREDERICK VAN VRANKEN, JR. | 0.00021979 |
| THE ESTATE OF RUBY F. KAWASAKI | 0.00014653 |
| IRWIN M. KURASHIGE TRUST DATED | |
| MARCH 23, 2001; IRWIN M. KURASHIGE, | 0.00014653 |
| TRUSTEE THE ESTATE OF EDWARD C. HALLOCK | 0.00014653 |
| DENNIS I. MAEHARA TRUST; IRWIN M. | 0.00014033 |
| KURASHIGE, TRUSTEE | 0.00014653 |
| LESTER G. NAITO | 0.00014653 |
| THE ESTATE OF J. PATRICK ARBOW | 0.00007327 |
| JOSEPH R. HODGE | 0.00002442 |
| SANFORD J. HODGE, III | 0.00002442 |
| TOTAL: | 1.00000000 |

INTERESTS SEEKING TO COMPULSORY POOL



June 10, 2021

VIA CERTIFIED MAIL: 7021 0950 0002 1815 2735

WPX ENERGY PERMIAN, LLC 3500 One Williams Center, MD: 34 Tulsa, Oklahoma 71472

RE: Cletus 28-21 Fed Com WCA 2H and WCA 3H E/2 of Section 28-T23S-R26E & E/2 of Section 21-T23S-R26E Eddy County, New Mexico

To whom it may concern,

Chisholm Energy Operating, LLC ("Chisholm") hereby proposes the drilling of two horizontal Wolfcamp "A" wells to TVD of approximately 8,813' and a MD of approximately 18,684' (2H) and a TVD of approximately 8,814' and a MD of approximately 18,826' (3H).

Approximate surface hole locations:

Cletus 28-21 Fed Com WCA 2H: At a legal location in Unit P, Section 28, 23 South, 26 East, Eddy Co. New Mexico Cletus 28-21 Fed Com WCA 3H: At a legal location in Unit P, Section 28, 23 South, 26 East, Eddy Co. New Mexico

Approximate bottom hole locations:

Cletus 28-21 Fed Com WCA 2H: At a legal location in Unit A, Section 21, 23 South, 26 East, Eddy Co. New Mexico Cletus 28-21 Fed Com WCA 3H: At a legal location in Unit B, Section 21, 23 South, 26 East, Eddy Co. New Mexico

Chisholm is proposing to drill this well under the terms of a modified 1989 AAPL form Operating Agreement covering the E/2 of Section 28 and E/2 of Section 21, Township 23 South, Range 26 East, Eddy Co. Said Operating Agreement will be made available for your review upon request and contains the following general provision.

- 100/300 Non-consenting penalty
- \$7,500/\$750 Drilling and Production Rate
- Chisholm Energy Operating, LLC named as Operator

Please indicate your election in the space provided below and return one copy of this letter to the undersigned. If you elect to participate under this well proposal, please sign and return one copy of the AFE.

Please call at your earliest convenience to discuss our proposal.

Chisholm Energy Operating, LLC

Luke Shelton Senior Landman Ishelton@chisholmenergy.com 817-953-0359

Englosuros

| LIICIOSU | 165 |
|---------------------------------|---|
| | Elect to participate in the drilling of the Cletus 28-21 Fed Com WCA 2H and WCA 3H. |
| | Elect to farmout/assign our interest in the Cletus 28-21 Fed Com WCA 2H and WCA 3H. |
| WPX EN | ERGY PERMIAN, LLC |
| By: Name: Title: Date: | |

BEFORE THE OIL CONSERVATION DIVISION
Santa Fe, New Mexico
Exhibit No. C3
Submitted by: Chisholm Energy Operating, LLC
Hearing Date: August 05, 2021
Case No. 22051

Received by OCD: 8/2/2021 9:48:15 AM

| # | Name | Address | Proposal Date | Tracking Number | Green Card Received | Contact | Phone | Email | Election | Comments | wı |
|----|---|--|---------------|--------------------------|------------------------|-------------------|--|---|--------------------|---|------------|
| 1 | WPX ENERGY PERMIAN, LLC | 3500 One Williams Center, MD: 34 Tulsa, Oklahoma 71472 | 6/11/21 | 7021 0950 0002 1815 2735 | | | | | | No response | 0.06250000 |
| 2 | BLACK STONE MINERALS COMPANY, L.P. | 1001 Fannin, Ste. 2020 Houston, TX 77002 | 6/11/21 | 7021 0950 0002 1815 2728 | 6/21/21 | Thad Montgomery | 713-929-1645 | tmontgomery@blackstoneminerals.com | | Assigning interest to 3rd party, 3rd party will assign and deliver 75% to Chisholm | 0.03125000 |
| 3 | SANTO PETROLEUM LLC | 11 Greenway Plaza, St. 535 Houston, TX 77046 | 6/11/21 | 7021 0950 0002 1815 2711 | | Colleen Bradley | 713-600-7500 | cbradley@santopetroleum.com | | 6/11-Confirmed interest, answered questions 6/23-Offered 2 yr term assignment, deliver 80% | 0.02021484 |
| 4 | S & P CO. | 330 Marshall St., Ste. 300 Shreveport, LA 71101 | 6/11/21 | 7021 0950 0002 1815 2704 | 6/18/21 | | | | | 6/16-Confirmed Interest, answered questions 7/22-S&P reviewing Farmout, deliver 75% | 0.01494141 |
| 5 | MICHAEL Y. MCGOVERN | 18 Berkley Hall Ct. The Woodlands, TX 77389 | 6/11/21 | 7021 0950 0002 1815 2698 | 7/15/21 | Mike McGovern | 832-534-8186 | mikemcgovern@piona.com | Participate-JOA | 6/17-Answered Tech questions, sent JOA 6/18-Received JOA signature pages | 0.00500000 |
| 6 | MICHAEL W. ENGLERT | 2009 Persa Houston, Texas 77019 | 6/11/21 | 7021 0950 0002 1815 2681 | 6/18/21 | Mike Englert | Office: 713-739-9700 ext. 10 Cell: 713-702-6016 | menglert@de-energy.com | Participate-JOA | 6/17-Answered Tech questions, sent JOA | 0.00500000 |
| 7 | SHERRI B. CLARK | 1052 Cheshire Houston, Texas 77018 | 6/11/21 | 7021 0950 0002 1815 2674 | | | 573-221-6834 | sclark@spe.org | Non-Consent | | 0.00500000 |
| 8 | SCOTT GUTTERMAN | 85 Cardinal Lane Mandeville, LA 70471 | 6/11/21 | 7021 0950 0002 1815 2667 | 6/18/21 | | 985-377-4469 | sgutterman@llog.com | | No response | 0.00500000 |
| 9 | SPACE BUILDING CORPORATION | 250 Cape Highway, Route 44 East Taunton, Maine 02718 | 6/11/21 | 7021 0950 0002 1815 2650 | 6/21/21 | | | | Participate-No JOA | | 0.00146528 |
| 10 | AXIS ENERGY CORPORATION | P.O. Box 2107 Roswell, New Mexico 88202 | 6/11/21 | 7021 0950 0002 1815 2643 | 6/18/21 | Chad Barbe | 415-776-0981 | chad@manzanoenergy.com | | | 0.00109896 |
| 11 | CHARLES C. JOHNSTON | 706 Ocean Drive North Palm Beach, FL 33408 | 6/11/21 | 7021 0950 0002 1815 2957 | 7/6/21 | | | | | Returned to sender 6/25, sent to Ocean Dr. address on 6/28 No response | 0.00073264 |
| 12 | EOG RESOURCES, INC. | 5509 Champions Dr. Midland, Texas 79702 | 6/11/21 | 7021 0950 0002 1815 2636 | 6/18/21 | Chris Leyendecker | 432-686-3673 | chrisleyendecker@eogresources.com | | Provided interest and answered timing questions | 0.00036632 |
| 13 | ROBERT B. BUNN REVOCABLE LIVING TRUST DATED MAY 18, 1982; ROBERT B. BUNN, TRUSTEE | 2493 Makiki Heights Drive Honolulu, Hawaii 96822 | 6/11/21 | 7021 0950 0002 1815 2629 | 6/29/21 | | | | Participate-No JOA | | 0.00029306 |
| 14 | ADOLPH P. SCHUMAN MARITAL TRUST | Orrick, Herrington & Sutcliffe, LLP. 405 Howard Street San Francisco, CA 94115 | 6/11/21 | 7021 0950 0002 1815 2612 | | | 415-776-0981 | | | 6/29-Returned to sender | 0.00021979 |
| 15 | J. FREDERICK VAN VRANKEN, JR. | 950 Regency Square, Apt 202 E Vero Beach, FL 32967 | 6/11/21 | 7021 0950 0002 1815 2605 | | | Virginia=781-891-9259 Cynthia=203-762-1071 | Virginia=shopperz@comcest.net cynthiakeating@gci.net | | 6/29-Returned to sender | 0.00021979 |
| 16 | ESTATE OF RUBY F. KAWASAKI | 2927 Robert Place Honolulu, HI 96816 | 6/11/21 | 7021 0950 0002 1815 2599 | | | Bertram=808-228-0925 James=N/A | betramn@yahoo.com | | No response | 0.00014653 |
| 17 | IRWIN M. KURASHIGE TRUST DATED MARCH 23, 2001; IRWIN M. KURASHIGE, TRUSTEE | 4209 Carmen St Torrance, CA 90503-6430 | 6/11/21 | 7021 0950 0002 1815 2582 | 6/21/21 | | 808-988-2679 | ikurashige@crownmail.net | | 6/16-Spoke to on the phone, made an offer 7/15-will send offer by mail | 0.00014653 |
| 18 | ESTATE OF EDWARD C. HALLOCK | 18 Friar Tuck Circle Summit, New Jersey 07901 | 6/11/21 | 7021 0950 0002 1815 2575 | 6/21/21 | | | | | No response | 0.00014653 |
| 19 | DENNIS I. MAEHARA TRUST; IRWIN M. KURASHIGE, TRUSTEE | 2934 Oahu Avenue Honolulu, Hawaii 96822 | 6/11/21 | 7021 0950 0002 1815 2568 | | | 808-988-2679 | ikurashige@crownmail.net | | No response | 0.00014653 |
| 20 | LESTER G. NAITO | 98-1370 Kaonohi St. Aiea, Hawaii 96701 | 6/11/21 | 7021 0950 0002 1815 2551 | 6/21/21 | | 808-393-4604 | Inaito@comcest.net | | No response | 0.00014653 |
| 21 | ESTATE OF J. PATRICK ARBOW | 1301 Harbor Ave. SW, Unit 213 Seattle, Washington 98116 | 6/11/21 | 7021 0950 0002 1815 2544 | 6/29/21 | | | | | No response | 0.00007327 |
| 22 | JOSEPH R. HODGE | 404 West 27th Street Houston, Texas 77008-2011 | 6/11/21 | 7021 0950 0002 1815 2742 | 7/15/21 | | 214-559-3187 | jhodge@airmail.net | | No response | 0.00002442 |
| 23 | SANFORD J. HODGE, III | 4323 Gilbert Ave., #2 Dallas, TX 75219 | 6/11/21 | 7021 0950 0002 1815 2537 | 6/14/21 | | | | | No response | 0.00002442 |

| Non-Op Total: | 0.15415683 |
|--------------------------------|------------|
| CHISHOLM ENERGY AGENT, INC. | 0.41224942 |
| CHISHOLM ENERGY OPERATING, LLC | 0.43359375 |
| | 1.00000000 |

BEFORE THE OIL CONSERVATION DIVISION Santa Fe, New Mexico Exhibit No. C4
Submitted by: Chisholm Energy Operating, LLC
Hearing Date: August 05, 2021

Case No. 22051

STATE OF NEW MEXICO ENERGY, MINERALS AND NATURAL RESOURCES DEPARTMENT OIL CONSERVATION DIVISION

APPLICATION OF CHISHOLM ENERGY OPERATING, LLC FOR COMPULSORY POOLING EDDY COUNTY, NEW MEXICO.

CASE NO. 22051

<u>AFFIDAVIT OF JOSH KUHN, GEOLOGIST</u>

Josh Kuhn, of lawful age and being first duly sworn, declares as follows:

1. My name is Josh Kuhn. I work for Chisholm Energy Operating, LLC ("Chisholm")

as a Geologist.

2. I have previously testified before the New Mexico Oil Conservation Division as an

expert witness in petroleum geology. My credentials as a petroleum geologist have been accepted

by the Division and made a matter of record.

3. I am familiar with the application filed by Chisholm in the case, and I have

conducted a geologic study of the lands in the subject area.

4. In this case, Chisholm is targeting the Wolfcamp formation.

5. Chisholm Exhibit D-1 is a project location map showing the area comprising the

standard horizontal spacing unit in the case in relation to the surrounding area.

6. **Chisholm Exhibit D-2** is a subsea structure map that I prepared off the top of the

Wolfcamp formation. Within Sections 21 and 28, there are dashed lines on the map that reflect the

paths of the proposed wellbores for the Cletus 28-21 Fed Com WCA #2H well and the Cletus

28-21 Fed Com WCA #3H well. The contour interval is 50 feet. The structure map shows that

the targeted interval is dipping gently to the east. The structure appears consistent in this section.

I do not observe any faulting, pinchouts, or other geologic hazards to developing horizontal wells.

BEFORE THE OIL CONSERVATION DIVISION

Santa Fe, New Mexico

Exhibit No. D

Submitted by: Chisholm Energy Operating, LLC

Hearing Date: August 05, 2021

Case No. 22051

- 7. **Chisholm Exhibit D-2** also shows the location of the four wells, depicted by the blue line, that were used to construct a cross-section from A to A'. I consider these wells to be representative of the geology of the area.
- 8. **Chisholm Exhibit D-3** is a stratigraphic cross section prepared by me for the four representative wells from A to A'. The exhibit shows logs for gamma ray, resistivity, and porosity for the wells. The proposed targeted interval for the wells is labeled and depicted with a green shading. The logs in the cross-section demonstrate that the targeted interval within the Wolfcamp formation is consistent in thickness, across the entire spacing unit.
- 9. Based on my geologic study of the areas, I have not identified any geologic impediments to drilling horizontal wells in the area.
- 10. In my opinion, each tract comprising the proposed spacing unit will be productive and contribute more-or-less equally to production from the wellbores.
- 11. In my opinion, the stand-up orientation of the proposed wells is the preferred orientation for horizontal well development in this area and is appropriate to efficiently and effectively develop the subject acreage.
- 12. In my opinion, the granting of Chisholm application in this case is in the best interest of conservation, the prevention of waste, and protection of correlative rights.
- 13. **Chisholm Exhibits D-1 through D-3** were either prepared by me or compiled under my direction and supervision.

FURTHER AFFIANT SAYETH NOT.

JOSH KUHN

STATE OF TEXAS

COUNTY OF TARRANT

SUBSCRIBED and SWORN to before me this ______ day of July 2021 by Josh Kuhn.

NOTARY PUBLIC

My Commission Expires:

01-07-2024

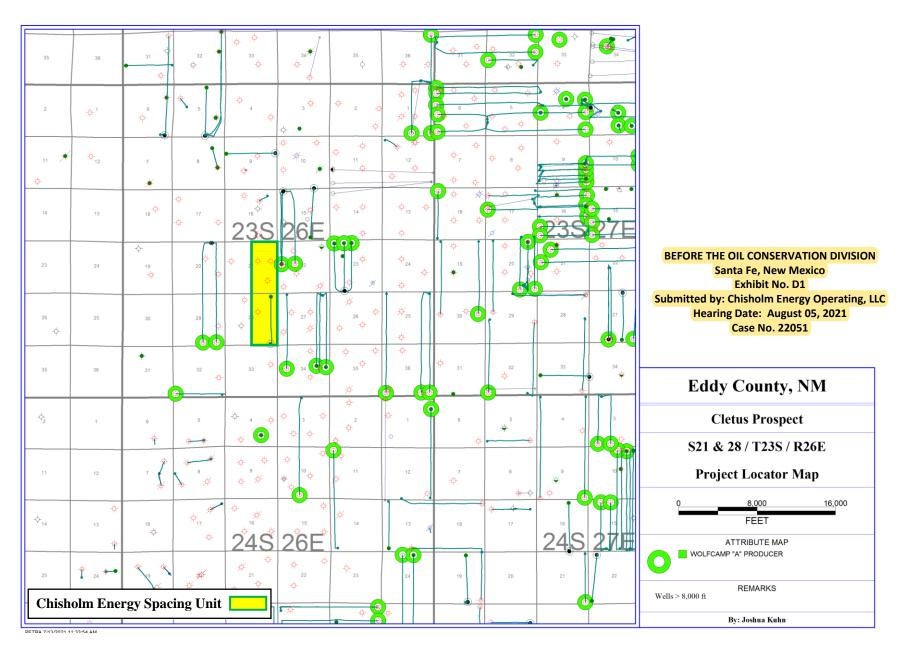
JOHN S. SHOBERG

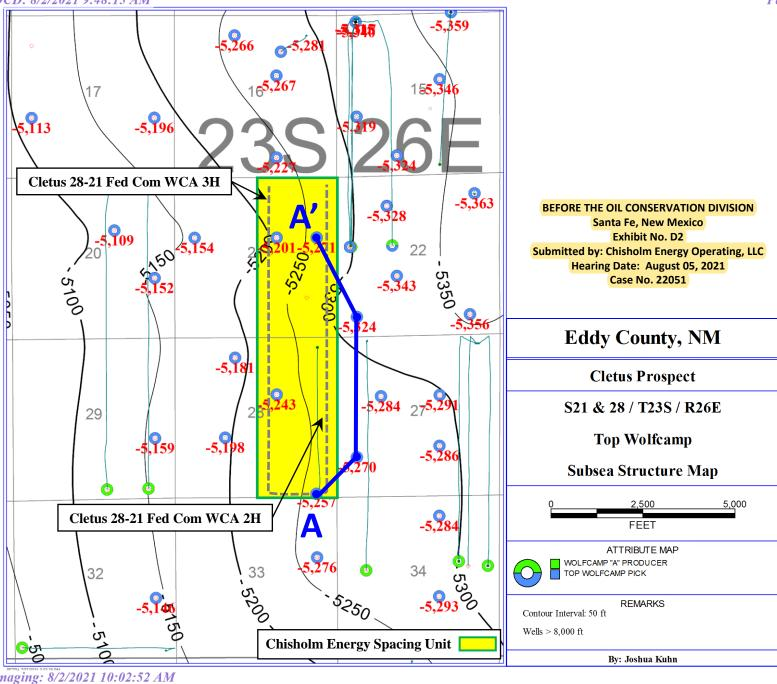
Notary Public, State of Texas

Notary ID #12883965-8

My Commission Expires 01-07-2024

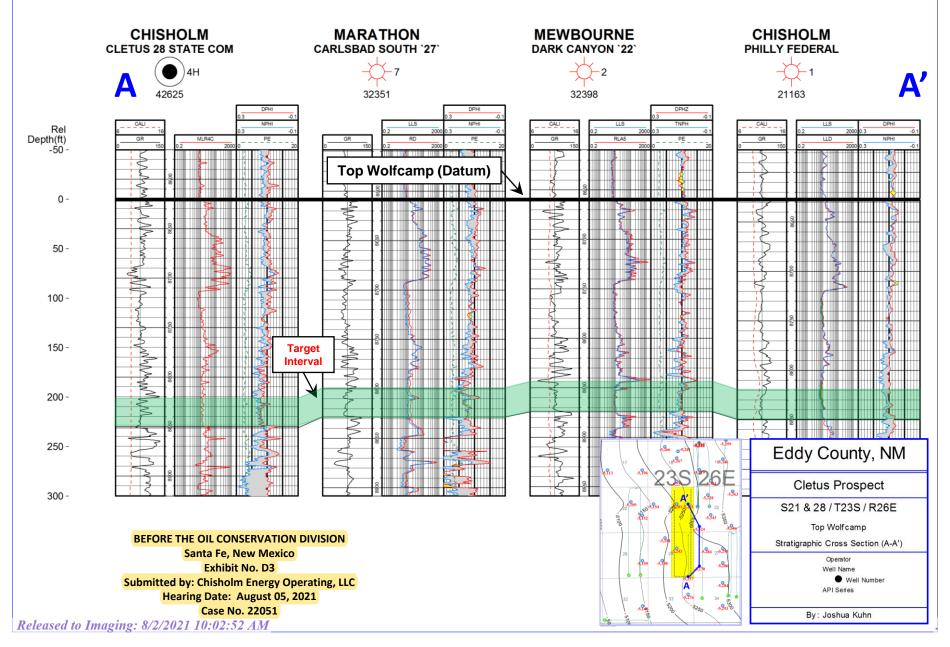
17129853_v1





S

N



STATE OF NEW MEXICO DEPARTMENT OF ENERGY, MINERALS AND NATURAL RESOURCES OIL CONSERVATION DIVISION

APPLICATION OF CHISHOLM ENERGY.
OPERATING, LLC FOR COMPULSORY
POOLING, EDDY COUNTY, NEW MEXICO.

CASE NO 22051

AFFIDAVIT

STATE OF NEW MEXICO) ss. COUNTY OF SANTA FE)

Kaitlyn A. Luck, attorney in fact and authorized representative of Chisholm Energy Operating, LLC, the Applicant herein, being first duly sworn, upon oath, states that the above-referenced Application has been provided under the notice letters and proof of receipts attached hereto.

Kaitlyn A. Luck

SUBSCRIBED AND SWORN to before me this 2nd day of August, 2021 by Kaitlyn A.

Luck.

My Commission Expires:

Nov. 12, 2023

Notary Public

OFFICIAL SEAL
Carla Garcia
NOTARY PUBLIC - STATE OF NEW MEXICO
My Commission Expires:

WOV. [2, 2023

BEFORE THE OIL CONSERVATION DIVISION
Santa Fe, New Mexico
Exhibit No. E
Submitted by: Chisholm Energy Operating, LLC
Hearing Date: August 05, 2021
Case No. 22051



Kaitlyn A. Luck Associate Phone (505) 988-4421 kaluck@hollandhart.com

July 16, 2021

<u>VIA CERTIFIED MAIL</u> CERTIFIED RECEIPT REQUESTED

TO: ALL INTEREST OWNERS SUBJECT TO POOLING PROCEEDINGS

Re: Application of Chisholm Energy Operating LLC for compulsory pooling,

Eddy County, New Mexico.

Cletus 28-21 Fed Com WCA #2H & #3H wells

Ladies & Gentlemen:

This letter is to advise you that Chisholm Energy Operating, LLC has filed the enclosed application with the New Mexico Oil Conservation Division.

During the COVID-19 Public Health Emergency, state buildings are closed to the public and hearings will be conducted remotely. The hearing will be conducted on August 5, 2021 beginning at 8:15 a.m. To participate in the electronic hearing, see the instructions posted on the OCD Hearings website: http://www.emnrd.state.nm.us/OCD/announcements.html.

You are not required to attend this hearing, but as an owner of an interest that may be affected by this application, you may appear and present testimony. Failure to appear at that time and become a party of record will preclude you from challenging the matter at a later date. Parties appearing in cases are required by Division Rule 19.15.4.13.B to file a Pre-hearing Statement four business days in advance of a scheduled hearing. This statement must be filed at the Division's Santa Fe office at the above specified address and should include: the names of the parties and their attorneys; a concise statement of the case; the names of all witnesses the party will call to testify at the hearing; the approximate time the party will need to present its case; and identification of any procedural matters that are to be resolved prior to the hearing.

If you have any questions about this matter please contact Luke Shelton at (817) 953-0359 or lshelton@chisholmenergy.com.

Sincerely,

Kaitlyn A. Luck

ATTORNEY FOR CHISHOLM ENERGY OPERATING LLC

T 505.988.4421 F 505.983.6043 110 North Guadalupe, Suite 1, Santa Fe, NM 87501-1849 Mail to: P.O. Box 2208, Santa Fe, NM 87504-2208 www.hollandhart.com

Alaska Colorado

Montana Nevada Utah
Washington, D.C.
Wyoming

Chisholm Cletus 2H, 3H Case No. 22051 Postal Delivery Report

| TrackingNo | ToName | DeliveryAddress | City | State | Zip | USPS Status |
|--|--|---|--|-------------------|--|---|
| | | | 1 | | | Your item was delivered to an individual at the address at 8:00 am |
| 9414811898765804649589 | WPX Energy Permian, LLC | 3500 One Williams Ctr | Tulsa | ОК | 74172-0135 | on July 19, 2021 in TULSA, OK 74172. |
| | | | | | | Your item was delivered at 10:34 am on July 19, 2021 in ROSWELL, |
| 9414811898765804643280 | Axis Energy Corporation | PO Box 2107 | Roswell | NM | 88202-2107 | , . |
| | - ms = 1018/ 001 points | | | 1 | | Your item was delivered to the front desk, reception area, or mail |
| | | | | | | room at 12:03 pm on July 19, 2021 in NORTH PALM BEACH, FL |
| 9414811898765804643235 | Charles C. Johnston | 706 Ocean Dr | Juno Beach | FL | 33408-1911 | |
| 9414811898703804043233 | Charles C. Johnston | 700 Ocean Di | Julio Beach | FL | 33406-1911 | |
| 044 404 400076500 46 42272 | FOC December Inc. | FF00 Chamaiana Da | N 4: -11 | TV | 70706 2042 | Your item was delivered to an individual at the address at 12:01 pm |
| 9414811898765804643273 | | 5509 Champions Dr | Midland | TX | 79706-2843 | on July 19, 2021 in MIDLAND, TX 79706. |
| | Robert B. Bunn Revocable Living Trust Dated May | | | l ' | | Your item was delivered to an individual at the address at 10:08 am |
| 9414811898765804643853 | 18, 1982 Robert B. Bunn, Trustee | 2493 Makiki Heights Dr | Honolulu | HI | | on July 21, 2021 in HONOLULU, HI 96822. |
| | | | | | | Your package will arrive later than expected, but is still on its way. |
| 9414811898765804643860 | Adolph P. Schuman Marital Trust | Orrick, Herrington & Sutcliffe, Llp. | San Francisco | CA | 94115 | It is currently in transit to the next facility. |
| | | | | | | |
| | | | | | | Your item was delivered to the front desk, reception area, or mail |
| 9414811898765804643822 | J. Frederick Van Vranken, Jr. | 950 Regency Sq Apt 202E | Vero Beach | FL | 32967-1816 | room at 11:49 am on July 19, 2021 in VERO BEACH, FL 32967. |
| | | | | | | Your item was delivered to an individual at the address at 2:27 pm |
| 9414811898765804643808 | Estate Of Ruby F. Kawasaki | 2927 Robert Pl | Honolulu | н | 96816-1719 | on July 23, 2021 in HONOLULU, HI 96816. |
| | Irwin M. Kurashige Trust Dated March 23, 2001 | | | | | Your item has been delivered to an agent for final delivery in |
| 9414811898765804643891 | _ | 4209 Carmen St | Torrance | CA | 90503-6430 | TORRANCE, CA 90503 on July 21, 2021 at 4:00 pm. |
| 3 12 10220307 0300 10 13032 | in with the readings, in dates | 1203 carrier of | 101101100 | | 30303 0.00 | Your item was delivered to an individual at the address at 3:41 pm |
| 9414811898765804643846 | Estate Of Edward C. Hallock | 18 Friar Tuck Cir | Summit | NJ | 07001 2712 | on July 21, 2021 in SUMMIT, NJ 07901. |
| | | 16 Friar Tuck Cir | Summit | INJ | 0/901-3/13 | · |
| | Dennis I. Maehara Trust Irwin M. Kurashige, | | | l ' | 0.5000 4700 | Your item has been delivered to an agent for final delivery in |
| 9414811898765804643884 | irustee | 2934 Oahu Ave | Honolulu | HI | | TORRANCE, CA 90503 on July 24, 2021 at 1:16 pm. |
| | | | | | | Your item was delivered to an individual at the address at 4:34 pm |
| 9414811898765804649534 | Black Stone Minerals Company, L.P. | 1001 Fannin St Ste 2020 | Houston | TX | 77002-6715 | on July 19, 2021 in HOUSTON, TX 77002. |
| | | | | | | Your item was delivered to an individual at the address at 12:39 pm |
| 9414811898765804643839 | Lester G. Naito | 98-1370 Kaonohi St | Aiea | HI | 96701-2837 | on July 21, 2021 in AIEA, HI 96701. |
| | | | | | | |
| | | | | | | Your item was delivered to the front desk, reception area, or mail |
| 9414811898765804643877 | Estate Of J. Patrick Arbow | 1301 Harbor Ave SW Apt 213 | Seattle | WA | 98116-1751 | room at 1:19 pm on July 21, 2021 in SEATTLE, WA 98116. |
| | | | | | | Your item was delivered to an individual at the address at 2:44 pm |
| 9414811898765804643716 | Joseph R. Hodge | 404 W 27th St | Houston | | 1 | on July 19, 2021 in HOUSTON, TX 77008. |
| | | | | TX | 77008-2011 | 011 July 19, 2021 III HOOSTON, 1X 77006. |
| 9414811898765804643754 | | | | IX | 77008-2011 | · |
| | Sanford J. Hodge. III | 4323 Gilbert Ave Apt 2 | | | | Your package will arrive later than expected, but is still on its way. |
| | Sanford J. Hodge, III | 4323 Gilbert Ave Apt 2 | Dallas | | | Your package will arrive later than expected, but is still on its way. It is currently in transit to the next facility. |
| 9414811898765804643723 | | · | Dallas | TX | 75219-7909 | Your package will arrive later than expected, but is still on its way. It is currently in transit to the next facility. Your item was delivered at 4:22 pm on July 20, 2021 in ODESSA, TX |
| 9414811898765804643723 | | 4323 Gilbert Ave Apt 2 PO Box 13323 | | | 75219-7909 79768-3323 | Your package will arrive later than expected, but is still on its way. It is currently in transit to the next facility. Your item was delivered at 4:22 pm on July 20, 2021 in ODESSA, TX 79762. |
| | Wildcat Energy, L.L.C. | PO Box 13323 | Dallas Odessa | TX TX | 75219-7909 79768-3323 | Your package will arrive later than expected, but is still on its way. It is currently in transit to the next facility. Your item was delivered at 4:22 pm on July 20, 2021 in ODESSA, TX 79762. Your item was delivered at 11:01 am on July 19, 2021 in ALBANY, |
| 9414811898765804643723 9414811898765804643709 | Wildcat Energy, L.L.C. | · | Dallas | TX | 75219-7909 79768-3323 | Your package will arrive later than expected, but is still on its way. It is currently in transit to the next facility. Your item was delivered at 4:22 pm on July 20, 2021 in ODESSA, TX 79762. Your item was delivered at 11:01 am on July 19, 2021 in ALBANY, TX 76430. |
| 9414811898765804643709 | Wildcat Energy, L.L.C. Movest Capital | PO Box 13323 PO Box 2439 | Dallas Odessa Albany | TX TX | 75219-7909 79768-3323 76430-8020 | Your package will arrive later than expected, but is still on its way. It is currently in transit to the next facility. Your item was delivered at 4:22 pm on July 20, 2021 in ODESSA, TX 79762. Your item was delivered at 11:01 am on July 19, 2021 in ALBANY, TX 76430. Your item was delivered to an individual at the address at 10:10 am |
| | Wildcat Energy, L.L.C. Movest Capital | PO Box 13323 | Dallas Odessa | TX TX | 75219-7909 79768-3323 76430-8020 | Your package will arrive later than expected, but is still on its way. It is currently in transit to the next facility. Your item was delivered at 4:22 pm on July 20, 2021 in ODESSA, TX 79762. Your item was delivered at 11:01 am on July 19, 2021 in ALBANY, TX 76430. Your item was delivered to an individual at the address at 10:10 am on July 20, 2021 in KILGORE, TX 75662. |
| 9414811898765804643799 9414811898765804643792 | Wildcat Energy, L.L.C. Movest Capital Larry T. Long | PO Box 13323 PO Box 2439 PO Box 1777 | Dallas Odessa Albany Kilgore | TX TX TX | 75219-7909 79768-3323 76430-8020 75663-1777 | Your package will arrive later than expected, but is still on its way. It is currently in transit to the next facility. Your item was delivered at 4:22 pm on July 20, 2021 in ODESSA, TX 79762. Your item was delivered at 11:01 am on July 19, 2021 in ALBANY, TX 76430. Your item was delivered to an individual at the address at 10:10 am on July 20, 2021 in KILGORE, TX 75662. Your item was delivered at 10:50 am on July 31, 2021 in SARASOTA, |
| 9414811898765804643799 9414811898765804643792 | Wildcat Energy, L.L.C. Movest Capital | PO Box 13323 PO Box 2439 | Dallas Odessa Albany | TX TX TX | 75219-7909 79768-3323 76430-8020 | Your package will arrive later than expected, but is still on its way. It is currently in transit to the next facility. Your item was delivered at 4:22 pm on July 20, 2021 in ODESSA, TX 79762. Your item was delivered at 11:01 am on July 19, 2021 in ALBANY, TX 76430. Your item was delivered to an individual at the address at 10:10 am on July 20, 2021 in KILGORE, TX 75662. Your item was delivered at 10:50 am on July 31, 2021 in SARASOTA, FL 34231. |
| 9414811898765804643709 9414811898765804643792 9414811898765804643747 | Wildcat Energy, L.L.C. Movest Capital Larry T. Long Alan R. Hannifin, A Single Man | PO Box 13323 PO Box 2439 PO Box 1777 PO Box 20129 | Dallas Odessa Albany Kilgore Sarasota | TX TX TX TX FL | 75219-7909 79768-3323 76430-8020 75663-1777 34276-3129 | Your package will arrive later than expected, but is still on its way. It is currently in transit to the next facility. Your item was delivered at 4:22 pm on July 20, 2021 in ODESSA, TX 79762. Your item was delivered at 11:01 am on July 19, 2021 in ALBANY, TX 76430. Your item was delivered to an individual at the address at 10:10 am on July 20, 2021 in KILGORE, TX 75662. Your item was delivered at 10:50 am on July 31, 2021 in SARASOTA, FL 34231. This is a reminder to arrange for redelivery of your item or your |
| 9414811898765804643799 9414811898765804643792 | Wildcat Energy, L.L.C. Movest Capital Larry T. Long Alan R. Hannifin, A Single Man | PO Box 13323 PO Box 2439 PO Box 1777 | Dallas Odessa Albany Kilgore | TX TX TX TX FL | 75219-7909 79768-3323 76430-8020 75663-1777 34276-3129 | Your package will arrive later than expected, but is still on its way. It is currently in transit to the next facility. Your item was delivered at 4:22 pm on July 20, 2021 in ODESSA, TX 79762. Your item was delivered at 11:01 am on July 19, 2021 in ALBANY, TX 76430. Your item was delivered to an individual at the address at 10:10 am on July 20, 2021 in KILGORE, TX 75662. Your item was delivered at 10:50 am on July 31, 2021 in SARASOTA, FL 34231. This is a reminder to arrange for redelivery of your item or your item will be returned to sender. |
| 9414811898765804643709 9414811898765804643792 9414811898765804643747 | Wildcat Energy, L.L.C. Movest Capital Larry T. Long Alan R. Hannifin, A Single Man | PO Box 13323 PO Box 2439 PO Box 1777 PO Box 20129 | Dallas Odessa Albany Kilgore Sarasota | TX TX TX TX FL | 75219-7909 79768-3323 76430-8020 75663-1777 34276-3129 | Your package will arrive later than expected, but is still on its way. It is currently in transit to the next facility. Your item was delivered at 4:22 pm on July 20, 2021 in ODESSA, TX 79762. Your item was delivered at 11:01 am on July 19, 2021 in ALBANY, TX 76430. Your item was delivered to an individual at the address at 10:10 am on July 20, 2021 in KILGORE, TX 75662. Your item was delivered at 10:50 am on July 31, 2021 in SARASOTA, FL 34231. This is a reminder to arrange for redelivery of your item or your |
| 9414811898765804643709 9414811898765804643792 9414811898765804643747 | Wildcat Energy, L.L.C. Movest Capital Larry T. Long Alan R. Hannifin, A Single Man Motowi, LLC | PO Box 13323 PO Box 2439 PO Box 1777 PO Box 20129 | Dallas Odessa Albany Kilgore Sarasota | TX TX TX TX CO | 75219-7909 79768-3323 76430-8020 75663-1777 34276-3129 80035-0010 | Your package will arrive later than expected, but is still on its way. It is currently in transit to the next facility. Your item was delivered at 4:22 pm on July 20, 2021 in ODESSA, TX 79762. Your item was delivered at 11:01 am on July 19, 2021 in ALBANY, TX 76430. Your item was delivered to an individual at the address at 10:10 am on July 20, 2021 in KILGORE, TX 75662. Your item was delivered at 10:50 am on July 31, 2021 in SARASOTA, FL 34231. This is a reminder to arrange for redelivery of your item or your item will be returned to sender. |
| 9414811898765804643709 9414811898765804643792 9414811898765804643747 9414811898765804643785 | Wildcat Energy, L.L.C. Movest Capital Larry T. Long Alan R. Hannifin, A Single Man Motowi, LLC | PO Box 13323 PO Box 2439 PO Box 1777 PO Box 20129 PO Box 350010 | Dallas Odessa Albany Kilgore Sarasota Westminster | TX TX TX TX CO | 75219-7909 79768-3323 76430-8020 75663-1777 34276-3129 80035-0010 | Your package will arrive later than expected, but is still on its way. It is currently in transit to the next facility. Your item was delivered at 4:22 pm on July 20, 2021 in ODESSA, TX 79762. Your item was delivered at 11:01 am on July 19, 2021 in ALBANY, TX 76430. Your item was delivered to an individual at the address at 10:10 am on July 20, 2021 in KILGORE, TX 75662. Your item was delivered at 10:50 am on July 31, 2021 in SARASOTA, FL 34231. This is a reminder to arrange for redelivery of your item or your item will be returned to sender. Your item was delivered to an individual at the address at 7:29 pm |
| 9414811898765804643709 9414811898765804643792 9414811898765804643747 9414811898765804643785 | Wildcat Energy, L.L.C. Movest Capital Larry T. Long Alan R. Hannifin, A Single Man Motowi, LLC | PO Box 13323 PO Box 2439 PO Box 1777 PO Box 20129 PO Box 350010 | Dallas Odessa Albany Kilgore Sarasota Westminster | TX TX TX TX CO | 75219-7909 79768-3323 76430-8020 75663-1777 34276-3129 80035-0010 | Your package will arrive later than expected, but is still on its way. It is currently in transit to the next facility. Your item was delivered at 4:22 pm on July 20, 2021 in ODESSA, TX 79762. Your item was delivered at 11:01 am on July 19, 2021 in ALBANY, TX 76430. Your item was delivered to an individual at the address at 10:10 am on July 20, 2021 in KILGORE, TX 75662. Your item was delivered at 10:50 am on July 31, 2021 in SARASOTA, FL 34231. This is a reminder to arrange for redelivery of your item or your item will be returned to sender. Your item was delivered to an individual at the address at 7:29 pm |
| 9414811898765804643709 9414811898765804643792 9414811898765804643747 9414811898765804643785 9414811898765804643730 | Wildcat Energy, L.L.C. Movest Capital Larry T. Long Alan R. Hannifin, A Single Man Motowi, LLC S & E Royalty, LLC | PO Box 13323 PO Box 2439 PO Box 1777 PO Box 20129 PO Box 350010 | Dallas Odessa Albany Kilgore Sarasota Westminster | TX TX TX TX CO CO | 75219-7909 79768-3323 76430-8020 75663-1777 34276-3129 80035-0010 80226-1306 | Your package will arrive later than expected, but is still on its way. It is currently in transit to the next facility. Your item was delivered at 4:22 pm on July 20, 2021 in ODESSA, TX 79762. Your item was delivered at 11:01 am on July 19, 2021 in ALBANY, TX 76430. Your item was delivered to an individual at the address at 10:10 am on July 20, 2021 in KILGORE, TX 75662. Your item was delivered at 10:50 am on July 31, 2021 in SARASOTA, FL 34231. This is a reminder to arrange for redelivery of your item or your item will be returned to sender. Your item was delivered to an individual at the address at 7:29 pm on July 20, 2021 in DENVER, CO 80226. |
| 9414811898765804643709 9414811898765804643792 9414811898765804643747 9414811898765804643785 | Wildcat Energy, L.L.C. Movest Capital Larry T. Long Alan R. Hannifin, A Single Man Motowi, LLC S & E Royalty, LLC | PO Box 13323 PO Box 2439 PO Box 1777 PO Box 20129 PO Box 350010 8470 W 4th Ave | Dallas Odessa Albany Kilgore Sarasota Westminster Lakewood | TX TX TX TX CO CO | 75219-7909 79768-3323 76430-8020 75663-1777 34276-3129 80035-0010 80226-1306 | Your package will arrive later than expected, but is still on its way. It is currently in transit to the next facility. Your item was delivered at 4:22 pm on July 20, 2021 in ODESSA, TX 79762. Your item was delivered at 11:01 am on July 19, 2021 in ALBANY, TX 76430. Your item was delivered to an individual at the address at 10:10 am on July 20, 2021 in KILGORE, TX 75662. Your item was delivered at 10:50 am on July 31, 2021 in SARASOTA, FL 34231. This is a reminder to arrange for redelivery of your item or your item will be returned to sender. Your item was delivered to an individual at the address at 7:29 pm on July 20, 2021 in DENVER, CO 80226. |

Chisholm Cletus 2H, 3H Case No. 22051 Postal Delivery Report

| | | | | | | Your item was delivered at 10:50 am on July 31, 2021 in SARASOTA, |
|--|---|-------------------------------|---------------|------|-------------|---|
| 9414811898765804643952 | FFF, Inc. | PO Box 20129 | Sarasota | FL | 34276-3129 | , , |
| | | | | | | |
| | | | | | | Your item was delivered to the front desk, reception area, or mail |
| 9414811898765804643969 | MW Oil Investment Company, Inc. | 730 17th St Ste 325 | Denver | CO | 80202-3559 | room at 11:47 am on July 19, 2021 in DENVER, CO 80202. |
| | | | | | | Your item arrived at the SANTA FE, NM 87504 post office at 7:22 |
| 9414811898765804643921 | Wambaugh Exploration, LLC | 6203 Alden Bridge Dr Apt 2209 | The Woodlands | TX | 77382-5112 | am on July 31, 2021 and is ready for pickup. |
| | | | | | | Your item was delivered at 5:13 am on July 20, 2021 in OKLAHOMA |
| 9414811898765804643938 | Map 98A-Ok | PO Box 268988 | Oklahoma City | OK | 73126-8988 | CITY, OK 73125. |
| | | | | | | Your item was delivered at 5:13 am on July 20, 2021 in OKLAHOMA |
| 9414811898765804643976 | Map 98B-Net | PO Box 268984 | Oklahoma City | OK | 73126-8984 | CITY, OK 73125. |
| | | | | | | This is a reminder to arrange for redelivery of your item or your |
| 9414811898765804643617 | Paul R. Barwis | PO Box 230 | Midland | TX | 79702-0230 | item will be returned to sender. |
| | | | | | | This is a reminder to arrange for redelivery of your item or your |
| 9414811898765804643655 | Jareed Partners, Ltd. | PO Box 51451 | Midland | TX | 79710-1451 | item will be returned to sender. |
| | | | | | | |
| | | | | | | Your item was delivered to the front desk, reception area, or mail |
| 9414811898765804643662 | Penwell Employee Royalty Pool | 200 N Loraine St Ste 1550 | Midland | TX | 79701-4765 | room at 11:10 am on July 19, 2021 in MIDLAND, TX 79701. |
| | | | | | | Your item was picked up at a postal facility at 6:38 am on July 24, |
| 9414811898765804643624 | Lowe Royalty Partners, LP Dept 4 | PO Box 4887 | Houston | TX | 77210-4887 | 2021 in HOUSTON, TX 77002. |
| | | | | | | Your item has been delivered to an agent for final delivery in |
| 9414811898765804643211 | S & P Co. | 330 Marshall St Ste 300 | Shreveport | LA | 71101-3025 | SHREVEPORT, LA 71101 on July 20, 2021 at 12:33 pm. |
| | | | | | | |
| | | | | | | Your item was delivered to the front desk, reception area, or mail |
| 9414811898765804643600 | Camterra Resources Partners, Ltd. | 2615 E End Blvd S | Marshall | TX | 75672-7425 | room at 10:10 am on July 19, 2021 in MARSHALL, TX 75672. |
| | | | | | | Your item was delivered at 11:00 am on July 28, 2021 in CARLSBAD, |
| 9414811898765804643693 | Michelle R. Sandoval | 97 Merganser Ln. | Carlsbad | CA | 92011 | CA 92011. |
| 0.44.404.400075500.45.425.40 | South Develor Comment II C | DO D - 1020 | A | | 00244 4020 | Your package will arrive later than expected, but is still on its way. |
| | Santo Royalty Company LLC | PO Box 1020 | Artesia | NM | 88211-1020 | It is currently in transit to the next facility. |
| | Deborah Ann Au, Sole Trustee Of The Revocable | | | | | Value there were delicensed to an individual at the address at 2:10 and |
| | Trust Of Frankie Lorene Payne Dated January 25, | CO 17C1 Niv Haabaa Di | \\/a: .= .= | | 06720 5244 | Your item was delivered to an individual at the address at 3:10 pm |
| 9414811898765804643686 | 2007 | 68-1761 Niu Haohao Pl | Waikoloa | HI | 96/38-5341 | on July 21, 2021 in WAIKOLOA, HI 96738. Your item has been delivered to an agent for final delivery in |
| 0.41.491.190976590.46.42670 | Tooklo Oil Co. LLC | PO Box 3066 | Ocala | FL | 24479 2066 | , |
| 9414811898765804643679 | Teckia Oii Co., LLC | PO BOX 3000 | Ocaia | LL. | 34478-3000 | OCALA, FL 34478 on July 26, 2021 at 1:32 pm. Your item was delivered at 9:52 am on July 19, 2021 in FORT |
| 9414811898765804643112 | Pac Energy ID | PO Box 472087 | Fort Worth | TX | 761 47 0207 | WORTH, TX 76147. |
| 9414811898703804043112 | bas Lifergy, Lr | FO BOX 472087 | FOIL WOILII | 17 | 70147-0267 | Your item was delivered to an individual at the address at 12:06 pm |
| 9414811898765804643150 | Thomas P. Smith | 1409 S County Road 1130 | Midland | TX | 79706-4802 | on July 19, 2021 in MIDLAND, TX 79706. |
| 9414811898703804043130 | monias K. Smith | 1409 3 County Road 1130 | Iviidialid | 17 | 73700-4802 | Your item was picked up at a postal facility at 10:51 am on July 20, |
| 9414811898765804643167 | Good News Minerals LLC | PO Box 50820 | Midland | TX | 70710-0820 | 2021 in MIDLAND, TX 79705. |
| 9414811898703804043107 | dood News Willierdis, LEC | FO BOX 30820 | Iviidialid | 17 | 73710-0820 | Your package will arrive later than expected, but is still on its way. |
| 9414811898765804643259 | Michael V. Mcgovern | 18 Berkley Hall Ct | Spring | TX | 77389-3262 | It is currently in transit to the next facility. |
| 3414011030703004043233 | Wilding 1. Wegovern | 10 Berniey Hair et | Spring | 17 | 77303 3202 | Your package will arrive later than expected, but is still on its way. |
| 9414811898765804643228 | Michael W Englert | 2009 Persa St | Houston | TX | 77019-5619 | It is currently in transit to the next facility. |
| 1.1.011030,00000000000000000000000000000 | | | | | | Your item was delivered to an individual at the address at 10:58 am |
| 9414811898765804643204 | Sherri B. Clark | 1052 Cheshire Ln | Houston | TX | 77018-2025 | on July 19, 2021 in HOUSTON, TX 77018. |
| 1 12 1322337 3333 1343204 | | | | | | Your item has been delivered to an agent for final delivery in |
| 9414811898765804643297 | Scott Gutterman | 85 Cardinal Ln | Mandeville | LA | 70471-6758 | MANDEVILLE, LA 70471 on July 22, 2021 at 1:08 pm. |
| 1.1.011030,000000000007070207 | | | | - ' | | Your item was delivered to an individual at the address at 1:44 pm |
| 9414811898765804643242 | Space Building Corporation | 250 Cape Highway, Route 44 | East Taunton | MA | 02718 | on July 20, 2021 in EAST TAUNTON, MA 02718. |
| 3 .1-01103070304043242 | aa0 co.ko.aa | | East raunton | 1117 | 52,10 | ,, |

Carlsbad Current Argus.

Affidavit of Publication Ad # 0004830290 This is not an invoice

HOLLAND AND HART POBOX 2208

SANTA FE, NM 87504

I, a legal clerk of the Carlsbad Current Argus, a newspaper published daily at the City of Carlsbad, in said county of Eddy, state of New Mexico and of general paid circulation in said county; that the same is a duly qualified newspaper under the laws of the State wherein legal notices and advertisements may be published; that the printed notice attached hereto was published in the regular and entire edition of said newspaper and not in supplement thereof on the date as follows, to wit:

07/21/2021

Subscribed and sworn before me this July 21, 2021:

State of WI, County of Brown NOTARY PUBLIC

My commission expires

KATHLEEN ALLEN Notary Public State of Wisconsin

Ad # 0004830290 PO #: # of Affidavits1

This is not an invoice

BEFORE THE OIL CONSERVATION DIVISION
Santa Fe, New Mexico
Exhibit No. F
Submitted by: Chisholm Energy Operating, LLC
Hearing Date: August 05, 2021
Case No. 22051

STATE OF NEW MEXICO ENERGY, MINERALS AND NATURAL RESOURCES DE-PARTMENT OIL CONSERVATION DIVI-SION SANTA FE, NEW MEXICO

The State of New Mexico, **Energy Minerals and Natural** Resources Department, Oil Conservation Division ("Division") hereby gives notice that the Division will hold public hearings before a public hearings before a hearing examiner on the following case. During the COVID-19 Public Health Emergency, state buildings are closed to the public and Division hearings will be conducted remotely. The public hearing for the following case will be electronic and conducted remotely. The hearing will be conducted on Thursday, August 5, 2021, beginning at 8:15 a.m. To participate in the electronic hearing, see the instructions posted below. The docket may be viewed at htt docket may be viewed at htt p://www.emnrd.state.nm.us/ OCD/hearings.html or ob-tained from Marlene Salvidrez, at Marlene.Salvidr ez@state.nm.us. Documents filed in the case may be viewed at http://ocdimage.e mnrd.state.nm.us/imaging/C aseFileCriteria.aspx. If you are an individual with a disability who needs a reader, amplifier, qualified sign language interpreter, or other form of auxiliary aid or service to attend or participate in a hearing, contact Mar-lene Salvidrez at Marlene.Sa lvidrez@state.nm.us, or the New Mexico Relay Network at 1-800-659-1779, no later than July 25, 2021.

Persons may view and participate in the hearings through the following link:

https://nmemnrd.webex.com /nmemnrd/onstage/g.php?M TID=e12d56bf176d7f280e15 d2923570bbb1c Event number: 146 234 7684 Event password: u47kXsERRb4

Join by video: 1462347684@ nmemnrd.webex.com Numeric Password: 949758 You can also dial 173.243.2.68 and enter your meeting number Join by audio: 1-844-992-4726 United States Toll Free Access code: 146 234 7684

STATE OF NEW MEXICO TO: All named parties and persons having any right, title, interest or claim in the following case and notice to the public.

(NOTE: All land descriptions herein refer to the New Mexico Principal Meridian whether or not so stated.)

To: All overriding royalty interest owners and pooled parties, including: WPX Energy Permian, LLC; Black Stone Minerals Company, L.P.; Santo Petroleum LLC; S & P CO.; Michael Y. McGovern, his heirs and devisees; Michael W. Englert, his heirs and devisees; Sherri B. Clark, her heirs and de ri B. Clark, her heirs and de-visees; Scott Gutterman, his visees; Scott Gutterman, his heirs and devisees; Space Building Corporation; Axis Energy Corporation; Charles C. Johnston, his heirs and devisees; EOG Resources, Inc.; Robert B. Bunn Revocable Living Trust Dated May 18, 1982; Robert B. Bunn, 18, 1982; Robert B. Bunn, Trustee; Adolph P. Schuman Marital Trust; J. Frederick Van Vranken, Jr., his heirs and devisees; Estate Of Ruby F. Kawasaki, her heirs and devisees; Irwin M. Kurashige Trust Dated March 23, 2001; Irwin M. Kurashige, Trustee; Estate Of Edward C. Hallock, his heirs and devisees; Dennis I. Maehara Trust; Irwin M. heirs and devisees; Dennis I. Maehara Trust; Irwin M. Kurashige, Trustee; Lester G. Naito, his heirs and devisees; Estate Of J. Patrick Arbow, his heirs and devisees; Joseph R. Hodge, his heirs and devisees; Wildcat Energy, L.L.C.; Movest Capital; Larry T. Long, his heirs and devisees; Alan R. Hannifin, A Single Man, his heirs and devisees; Motowi, LLC; S & E Royalty, LLC; Frannifin Min-Royalty, LLC; Frannifin Minerals, LLC; FFF, Inc.; MW Oil Investment Company, Inc.; Wambaugh Exploration, LLC; Map 98A-Ok; Map 98B-Net; Paul R. Barwis, his heirs and devisees; Jareed Partners, Ltd.; Penwell Employee Royalty Pool; Lowe Royalty Partners, LP; Camterra

Resources Partners, Ltd.; Michelle R. Sandoval, her heirs and devisees; Santo Royalty Company LLC; Deborah Ann Au, Sole Trustee Of The Revocable Trust Of Frankie Lorene Payne Dated January 25, 2007; Teckla Oil Co., LLC; Bas Energy, LP; Thomas R. Smith, his heirs and devisees; and Good News Minerals, LLC.

Case No. 22051: Application of Chisholm Energy Operating LLC for compulsory pooling, Eddy County, New Mexico. Applicant in the above-styled cause seeks an order pooling all uncommit-ted interest owners in the ted interest owners in the Wolfcamp formation underlying a 640-acre horizontal spacing unit comprised of the E/2 of Sections 21 and 28, Township 23 South, Range 26 East, NMPM, Eddy County, New Mexico. The above-referenced unit will be dedicated to following proposed initial wells: (1) the Cletus 28-21 Fed Com WCA #2H well, to be horizontally drilled from a surface location in the SE/4 SE/4 (Unit P) of Section 28 to a (Unit P) of Section 28 to a bottom hole location in the NE/4 NE/4 (Unit A) of Section 21; and (2) the Cletus 28-21 Fed Com WCA #3H well, to be horizontally drilled from a surface location in the SE/4 SE/4 (Unit P) of Section 28 to a bottom hole location in the NW/4 NE/4 (Unit B) of Section 21. The completed interval for each well will comply with the setback requirements set forth in the Special Rules. Also to be considered will be the cost considered will be the cost of drilling and completing the wells, the allocation of the cost thereof, as well as actual operating costs and charges for supervision, designation of Chisholm Energy Operating LLC as operator, and a 200% charge for risk involved in drilling and completing each well. Said area is located approximately 20 miles southwest of Eunice, miles southwest of Eunice, New Mexico. #4830290, Current Argus, July 21, 2021