STATE OF NEW MEXICO
DEPARTMENT OF ENERGY, MINERALS AND NATURAL RESOURCES
OIL CONSERVATION DIVISION

APPLICATION OF STEWARD ENERGY II, LLC FOR COMPULSORY POOLING, LEA COUNTY, NEW MEXICO

**CASE NO. 22476** 

**NOTICE OF SUBMISSION OF CORRECTED C-102** 

As requested at the February 3, 2022 hearing in this matter, Steward Energy II, LLC ("Steward") is providing a corrected version of the C-102 for the Huell Fee #5H well. Steward's application seeks an order pooling all uncommitted interests within the San Andres formation underlying a 320-acre, more or less, standard horizontal spacing unit comprised of the W/2 of Section 15, Township 13 South, Range 38 East, Lea County, New Mexico ("Unit") and seeks to dedicate the Unit to its **Huell Fee #5H** well ("Well"). The C-102 provided as Exhibit A-2 incorrectly located the Unit boundary and bottom hole location of the Well in Section 10. A revised C-102 that shows the correct location of the Unit boundary and bottom hole location in Section 15 is attached as Exhibit A.

Respectfully submitted,

HINKLE SHANOR, LLP

/s/ Dana S. Hardy

Dana S. Hardy Michael Rodriguez

P.O. Box 2068

Santa Fe, NM 87504-2068

Phone: (505) 982-4554

Facsimile: (505) 982-8623

dhardy @hinkle law firm.com

mrodriguez@hinklelawfirm.com

Counsel for Steward Energy II, LLC

<u>District I</u>
1625 N. French Dr., Hobbs, NM 88240
Phone: (575) 393-6161 Fax: (575) 393-0720
District II

811 S. First St., Artesia, NM 88210 Phone: (575) 748-1283 Fax: (575) 748-9720 District III

1000 Rio Brazos Road, Aztec, NM 87410 Phone: (505) 334-6178 Fax: (505) 334-6170 <u>District IV</u>

1220 S. St. Francis Dr., Santa Fe, NM 87505 Phone: (505) 476-3460 Fax: (505) 476-3462

## State of New Mexico Energy, Minerals & Natural Resources Department OIL CONSERVATION DIVISION 1220 South St. Francis Dr. Santa Fe, NM 87505

Form C-102 Revised August 1, 2011 Submit one copy to appropriate District Office

☐ AMENDED REPORT

## WELL LOCATION AND ACREAGE DEDICATION PLAT

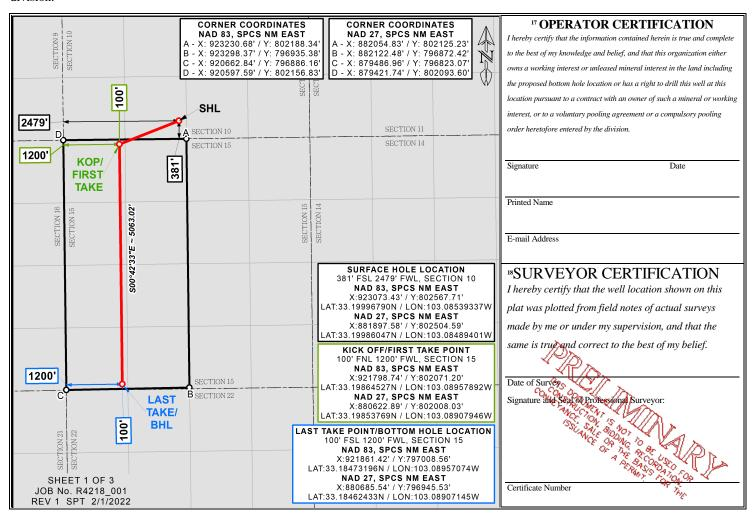
<sup>1</sup> API Number		<sup>2</sup> Pool Code			
		7500	S, SOUTH		
<sup>4</sup> Property Code		<sup>5</sup> Pr	operty Name	<sup>6</sup> Well Number	
		HU	ELL FEE	5H	
<sup>7</sup> OGRID No.		8 O <sub>I</sub>	perator Name	<sup>9</sup> Elevation	
371682		STEWARD	ENERGY II, LLC	3810'	

<sup>10</sup> Surface Location

UL or lot no.	Section	Township	Range	Lot Idn	Feet from the	North/South line	Feet from the	East/West line	County	
N	10	13S	38E		381	SOUTH	2479	WEST	LEA	
<sup>11</sup> Bottom Hole Location If Different From Surface										

UL or lot no.	Section	Township	Range	Lot Idn	Feet from the	North/South line	Feet from the	East/West line	County	
M	15	13S	38E		100	SOUTH	1200	WEST	LEA	
12 Dedicated Acres	13 Joint or	Infill <sup>14</sup> (	Consolidation (	Code 15 Or	der No.					
320.0										

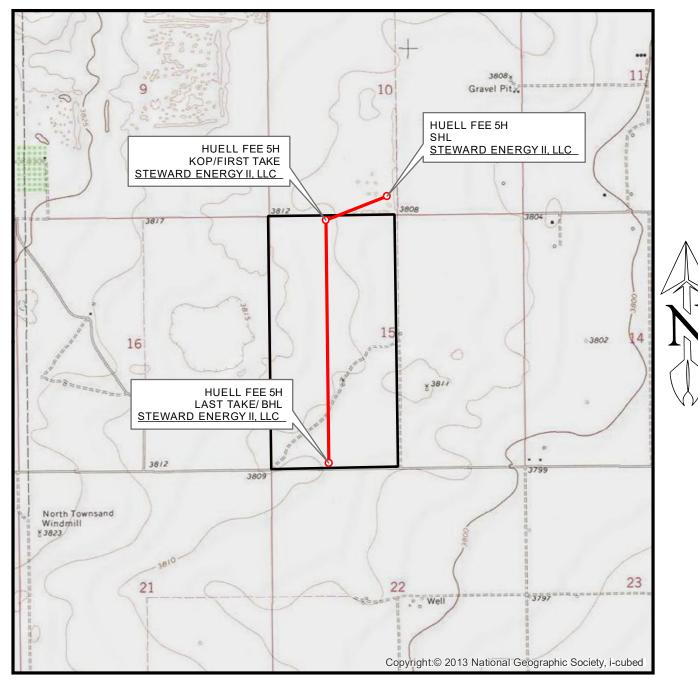
No allowable will be assigned to this completion until all interests have been consolidated or a non-standard unit has been approved by the division.



Distances/areas relative to NAD 83 Combined Scale Factor: 0.99990013 Convergence Angle: 00°41'16.54001"

Horizontal Spacing Unit

## LOCATION VERIFICATION MAP



SEC. 10 TWP. 13-S RGE. 38-E

SURVEY: N.M.P.M. COUNTY: LEA

OPERATOR: STEWARD ENERGY II, LLC DESCRIPTION: 381' FSL & 2479' FWL

ELEVATION: 3810' LEASE: HUELL FEE

U.S.G.S. TOPOGRAPHIC MAP: PRAIRIEVIEW NE, NM, TX.

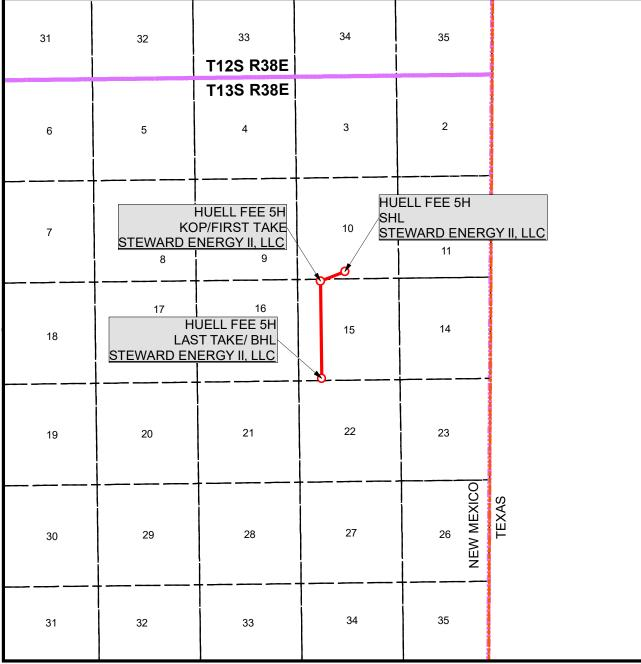
1 " = 2,000 ' CONTOUR INTERVAL = 5'



SHEET 2 OF 3

PREPARED BY:
R-SQUARED GLOBAL, LLC
510 TRENTON ST., UNIT B, WEST MONROE, LA 71291
318-323-6900 OFFICE
JOB No. R4218\_001

## VICINITY MAP



1"=1MILE

SEC. 10 TWP. 13-S RGE. 38-E

SURVEY: N.M.P.M. COUNTY: LEA

OPERATOR: STEWARD ENERGY II, LLC DESCRIPTION: 381' FSL & 2479' FWL

ELEVATION: 3810' LEASE: HUELL FEE

U.S.G.S. TOPOGRAPHIC MAP: PRAIRIEVIEW NE, NM, TX.



SHEET 3 OF 3

PREPARED BY:
R-SQUARED GLOBAL, LLC
510 TRENTON ST., UNIT B, WEST MONROE, LA 71291
318-323-6900 OFFICE
JOB No. R4218\_001