



Before the Oil Conservation Division Examiner Hearing March 3, 2022

Compulsory Pooling

Case No. 22564: KC7 Fed Com 704H, El Paso Fed Com 705H & El Paso Fed Com 706H

Released to Imaging: 3/2/2022 8:11:38 AM

APPLICATION OF FRANKLIN MOUNTAIN ENERGY, LLC FOR COMPULSORY POOLING, LEA COUNTY, NEW MEXICO.

CASE NO. 22564

TABLE OF CONTENTS

Tab A: Compulsory Pooling Checklist

Tab B: Declaration of Lee Zink Land Professional

- Exhibit 1: Application
- Exhibit 2: C-102s
- Exhibit 3: Lease Tract Maps/Summary of Interests
- Exhibit 4: Notice Affidavit

Tab C: Affidavit of Ben Kessel, Geologist

- Exhibit 5: Locator Map
- Exhibit 6: Wellbore Schematic
- Exhibit 7: Wolfcamp Geology Study
- Exhibit 8: Regional Stress Orientation Justification

COMPULSORY POOLING APPLICATION CHECKLIST

ALL INFORMATION IN THE APPLICATION MUST B	E SUPPORTED BY SIGNED AFFIDAVITS					
Case: 22564	APPLICANT'S RESPONSE					
Date: Hearing Date-March 3, 2022						
Applicant	Franklin Mountain Energy, LLC					
Designated Operator & OGRID (affiliation if applicable)	Franklin Mountain Energy, LLC (373910)					
Applicant's Counsel:	Modrall Sperling (Deana Bennett, Earl DeBrine, Bryce Smith)					
Case Title:	Application of Franklin Mountain Energy, LLC for Compulsory Pooling, Lea County, New Mexico					
Entries of Appearance/Intervenors:	None					
Well Family	KC7 and El Paso					
Formation/Pool						
Formation Name(s) or Vertical Extent:	Wolfcamp					
Primary Product (Oil or Gas):	Oil					
Pooling this vertical extent:	Wolfcamp					
Pool Name and Pool Code:	WC-025 G-09 S253502D; UPR WOLFCAMP 98187					
Well Location Setback Rules:	Statewide rules					
Spacing Unit Size:	640 acres					
Spacing Unit						
Type (Horizontal/Vertical)	Horizontal					
Size (Acres)	640 acres					
Building Blocks:	40 acres					
Orientation:	North-South					
Description: TRS/County	E/2 of Sections 25 and 36, Township 24 South, Range 35 East, NMPM, Lea County, New Mexico					
Standard Horizontal Well Spacing Unit (Y/N), If No, describe	Y					
Other Situations						
Depth Severance: Y/N. If yes, description	N					
Proximity Tracts: If yes, description	Υ.					
Proximity Defining Well: if yes, description	The completed interval for the El Paso Fed Com 705H well will be less than 330' from the adjoinin tracts and the Division's rules allow for the inclusion of proximity tracts within the proposed spacing unit.					
Applicant's Ownership in Each Tract	Exhibit 3.					
Released to Imaging: 3/2/2022 8:11:38 AMCase No. 22Page 3 of 5						

BEFORE THE OIL CONSERVATION DIVISION

.

EXAMINER HEARING M	IARCH 3, 2022
Well(s)	
Name & API (if assigned), surface and bottom hole location,	Exhibit 2 and Exhibit B, paragraph 11.
footages completion target orientation completion status	

footages, completion target, orientation, completion status	
(standard or non-standard)	
Well #1	KC7 Fed Com 704H
	API: Not yet assigned
	SHL: 250 feet from the North line and 2237 feet
	from the West line, Section 1, Township 25 South,
	Range 35 East, NMPM.
	BHL: 150 feet from the North line and 2152 feet
	from the East line, Section 25, Township 24 South,
	Range 35 East, NMPM.
	Completion Target: Wolfcamp.
	Well Orientation: North/South
	Completion location: Expected to be standard.
	See also Exhibit 2 for C-102.
Horizontal Well First and Last Take Points	Exhibit 2
Completion Target (Formation, TVD and MD)	Wolfcamp: TVD 11,797'; MD 22,288'
Well #2	El Paso Fed Com 705H
	API: Not yet assigned
	SHL: 263 feet from the North line and 685 feet
	from the East line, Section 1, Township 25 South,
	Range 35 East, NMPM.
	BHL: 150 feet from the North line and 1226 feet
	from the East line, Section 25, Township 24 South,
	Range 35 East, NMPM.
	Completion Target: Wolfcamp.
	Well Orientation: North/South
	Completion location: Expected to be standard.
	See also Exhibit 2 for C-102.
Horizontal Well First and Last Take Points	Exhibit 2
Completion Target (Formation, TVD and MD)	
	Wolfcamp: TVD 11,847'; MD 22,482'

Received by OCD: 3/1/2022 6:00:09 PM BEFORE THE OIL CONSER	Paga 5 o
EXAMINER HEARING N	ARCH 3, 2022 El Paso Fed Com 706H
	API: Not yet assigned
	SHL: 263 feet from the North line and 615 feet
	from the West line, Section 1, Township 25 South,
	Range 35 East, NMPM.
	BHL: 150 feet from the North line and 350 feet
	from the West line, Section 25, Township 24
	South, Range 35 East, NMPM.
	Completion Target: Wolfcamp.
	Well Orientation: North/South
	Completion location: Expected to be standard.
	See also Exhibit 2 for C-102.
Horizontal Well First and Last Take Points	Exhibit 2
Completion Target (Formation, TVD and MD)	Wolfcamp: TVD 11,684'; MD 22,305'
AFE Capex and Operating Costs	
Drilling Supervision/Month \$	N/A
Production Supervision/Month \$	N/A
Justification for Supervision Costs	N/A
Requested Risk Charge	N/A
Notice of Hearing	
Proposed Notice of Hearing	Exhibits 1, 4
Proof of Mailed Notice of Hearing (20 days before hearing)	Exhibit 4
Proof of Published Notice of Hearing (10 days before hearing)	Exhibit 4
Ownership Determination	
Land Ownership Schematic of the Spacing Unit	Exhibit 3
Tract List (including lease numbers and owners)	Exhibit 3
Pooled Parties (including ownership type)	Exhibit 3
Unlocatable Parties to be Pooled	N/A
Ownership Depth Severance (including percentage above & be	lovN/A
Joinder	
Sample Copy of Proposal Letter	N/A
List of Interest Owners (ie Exhibit A of JOA)	N/A
Chronology of Contact with Non-Joined Working Interests Released to Imaging: 3/2/2022 8:11:38 AM	564 N/A

•

<i>Received by OCD</i> • 3/1/2022 6•00•09 PM	ISERVATION DIVISION Page 6 of 5.
Overhead Rates In Proposal Letter	NG MARCH 3, 2022 N/A
Cost Estimate to Drill and Complete	N/A
Cost Estimate to Equip Well	N/A
Cost Estimate for Production Facilities	N/A
Geology	
Summary (including special considerations)	Tab C
Spacing Unit Schematic	Exhibit 6
Gunbarrel/Lateral Trajectory Schematic	Exhibit 6
Well Orientation (with rationale)	Exhibit 8
Target Formation	Exhibit 7-C
HSU Cross Section	Exhibit 7-C
Depth Severance Discussion	N/A
Forms, Figures and Tables	
C-102	Exhibit 2
Tracts	Exhibit 3
Summary of Interests, Unit Recapitulation (Tracts)	Exhibit 3
General Location Map (including basin)	Exhibit 5
Well Bore Location Map	Exhibit 5
Structure Contour Map - Subsea Depth	Exhibit 7-A
Cross Section Location Map (including wells)	Exhibit 7-B
Cross Section (including Landing Zone)	Exhibit 7-C
Additional Information	
CERTIFICATION: I hereby certify that the information	provided in this checklist is complete and accurate.
Printed Name (Attorney or Party Representative): Signed Name (Attorney or Party Representative): Date:	Deana M. Bennett March 1, 2022

APPLICATIONS OF FRANKLIN MOUNTAIN ENERGY, LLC FOR COMPULSORY POOLING, LEA COUNTY, NEW MEXICO.

CASE NOS. 22564

SELF AFFIRMED DECLARATION OF LEE ZINK

Lee Zink hereby states and declares as follows:

1. I am over the age of 18, I am the Director of Land for Franklin Mountain Energy, LLC ("Franklin"), and I have personal knowledge of the matters stated herein. I have previously testified before the Oil Conservation Division ("Division") and I have been qualified by the Division as an expert petroleum landman.

2. My area of responsibility at Franklin includes the area of Lea County in New Mexico.

3. I am familiar with the application filed by Franklin in this case, which is attached as **Exhibit 1**.

4. I am familiar with the status of the lands that are subject to the application.

5. I submit the following information pursuant to NMAC 19.15.4.12.A(1) in support of the above referenced compulsory pooling application.

6. The purpose of the application is to force pool only overriding royalty interests into the horizontal spacing unit described below, and in the wells to be drilled in the unit.

7. No opposition is expected because the overriding royalty interest owners being pooled have been contacted regarding the proposed wells, but have failed or refused to voluntarily commit their interests in the wells.



8. The spacing unit and wells that Franklin proposes in this case are part of a comprehensive development plan covering Sections 25 and 36, Township 24 South, Range 35 East, NMPM, Lea County, New Mexico.

9. In this case, Franklin seeks an order from the Division pooling overriding royalty interests within a 640-acre, more or less, Wolfcamp horizontal spacing unit underlying the E/2 of Sections 25 and 36, Township 24 South, Range 35 East, NMPM, Lea County, New Mexico.

10. This spacing unit will be dedicated to the KC7 Fed Com 704H, the El Paso Fed Com 705H, and the El Paso Fed Com 706H wells to be horizontally drilled.

11. The approximate TVD for the KC7 Fed Com 704H well is 11,797' and the approximate MD is 22,288'. The approximate TVD for the El Paso Fed Com 705H well is 11,847' and the approximate MD is 22,482'. The approximate TVD for the El Paso Fed Com 706H well is 11,684' and the approximate MD is 22,305'.

12. Attached as **Exhibit 2** are the proposed C-102s for the wells.

13. The C-102s identify the proposed surface hole location, the first take point, and the bottom hole location. The C-102s also identifies the pool and pool code.

14. The completed interval for the El Paso Fed Com 705H well will be less than 330' from the adjoining tracts and the Division's rules allow for the inclusion of proximity tracts within the proposed spacing unit.

15. The wells will develop the WC-025 G-09 S253502D; UPR WOLFCAMP pool, pool code 98187.

16. This pool is an oil pool with 40-acre building blocks.

17. This pool is governed by the state-wide horizontal well rules. The producing interval for the wells will be orthodox and will comply with the Division's set back requirements.

18. There are no depth severances within the proposed spacing unit.

19. **Exhibit 3** includes a lease tract map outlining the unit being pooled. Franklin only needs to pool overriding interest owners because there are no other working interest owners within this unit. Exhibit 3 also includes the overriding interest owners being pooled and a summary of the percent of their interests.

20. Because Franklin seeks only to pool overrides, Franklin was not required to send proposal letters to them, or Authorization for Expenditures. In addition, because Franklin only seeks to pool overrides, Franklin does not request any overhead or administrative rates or the imposition of a risk charge.

21. I have conducted a diligent search of the public records in the county where the well will be located, and conducted phone directory and computer searches to locate contact information for parties entitled to notification.

22. The parties Franklin is seeking to pool were notified of this hearing.

23. **Exhibit 4** is an affidavit of notice prepared by counsel for Franklin that shows the parties who were notified of this hearing, the status of whether they received notice, and an affidavit of publication from the Hobbs News-Sun newspaper, showing that notice of this hearing was published on February 6, 2022.

24. The attachments to this declaration were prepared by me, or compiled from company business records, or were prepared at my direction.

25. In my opinion, the granting of this application is in the interests of conservation and the prevention of waste.

BEFORE THE OIL CONSERVATION DIVISION EXAMINER HEARING MARCH 3, 2022

I attest under penalty of perjury under the laws of the State of New Mexico that the information

provided herein is correct and complete to the best of my knowledge and belief.

Dated: February 24, 2022

Lee Zink

APPLICATION OF FRANKLIN MOUNTAIN ENERGY, LLC FOR COMPULSORY POOLING, LEA COUNTY, NEW MEXICO

CASE NO. <u>22564</u>

APPLICATION

Franklin Mountain Energy, LLC ("FME"), OGRID Number 373910, through its undersigned attorneys, hereby files this application with the Oil Conservation Division ("Division") pursuant to the provisions of NMSA 1978, § 70-2-17, for an order pooling all overriding royalty owners within a Wolfcamp horizontal spacing unit underlying the E/2 of Sections 25 and 36, Township 24 South, Range 35 East, NMPM, Lea County, New Mexico. In support of this application, FME states:

1. FME has an interest in the subject lands and has a right to drill and operate a well thereon.

FME seeks to dedicate the E/2 of Sections 25 and 36, Township 24 South, Range
35 East, NMPM, Lea County, New Mexico to form a 640-acre, more or less, spacing unit.

3. FME plans to drill the KC7 Fed Com 704H, the El Paso Fed Com 705H, and the El Paso Fed Com 706H wells to a depth sufficient to test the Wolfcamp formation.

4. The completed interval for the El Paso Fed Com 705H well will be less than 330' from the adjoining tracts and the Division's rules allow for the inclusion of proximity tracts within the proposed spacing unit.

5. The wells will be horizontally drilled and will be drilled at orthodox locations under the Division's rules.

XHIBIT

6. FME seeks only to pool overriding royalty interest owners. The pooling of such interests in the Wolfcamp formation underlying the proposed unit will prevent the drilling of unnecessary wells, prevent waste and protect correlative rights.

WHEREFORE, FME requests this application be set for hearing before an Examiner of the Oil Conservation Division on March 3, 2022, and after notice and hearing as required by law, the Division enter its order:

A. Pooling all overriding royalty interest owners in the Wolfcamp formation underlying a horizontal spacing unit within the E/2 of Sections 25 and 36, Township 24 South, Range 35 East, NMPM, Lea County, New Mexico; and

B. Designating FME as operator of this unit and the wells to be drilled thereon.

MODRALL, SPERLING, ROEHL, HARRIS

& SISK, P.A.

Bv:

Deana M. Bennett Earl E. DeBrine Bryce H. Smith Post Office Box 2168 500 Fourth Street NW, Suite 1000 Albuquerque, New Mexico 87103-2168 Telephone: 505.848.1800 *Attorneys for Applicant*

Released to Imaging: 3/2/2022 8:11:38 AM

CASE NO. _____: Application of Franklin Mountain Energy, LLC for compulsory pooling, Lea County, New Mexico. Applicant seeks an order from the Division pooling all overriding royalty interests within a Wolfcamp horizontal spacing unit underlying the E/2 of Sections 25 and 36, Township 24 South, Range 35 East, NMPM, Lea County, New Mexico. This spacing unit will be dedicated to the KC7 Fed Com 704H, the El Paso Fed Com 705H, and the El Paso Fed Com 706H wells to be horizontally drilled. The completed interval for the El Paso Fed Com 705H well will be less than 330' from the adjoining tracts to allow inclusion of proximity tracts within the proposed standard horizontal spacing unit. The producing area for the wells will be orthodox. Also to be considered will be designation of Franklin Mountain Energy, LLC as operator of the wells. Said area is located approximately 11 miles Northwest of Jal, New Mexico.

BEFORE THE OIL CONSERVATION DIVISION EXAMINER HEARING MARCH 3, 2022

District I 1625 N. French Dr., Hobbs, NM 88240 Phone: (575) 393-6161 Fax: (575) 393-0720 District II 811 S. First St., Artesia, NM 88210 Phone: (575) 748-1283 Fax: (575) 748-9720 District III 1000 Rio Brazos Road, Aztec, NM 87410 Phone: (505) 334-6178 Fax: (505) 334-6170 District IV 1220 S. St. Francis Dr., Santa Fe, NM 87505 Phone: (505) 476-3460 Fax: (505) 476-3462

State of New Mexico Energy, Minerals & Natural Resources Department OIL CONSERVATION DIVISION 1220 South St. Francis Dr. Santa Fe, NM 87505


Form C-102 Revised August 1, 2011 Submit one copy to appropriate District Office

AMENDED REPORT

	WELL LOCATION	AND	ACREAGE	DEDICATION PLAT	
--	---------------	-----	---------	-----------------	--

1,			² Pool Code ³ Pool Name								
	98185 WC-025 G-09 S253502D;UPR W							D;UPR W	OLFCAN	4P	
⁴ Property C	Code				⁵ Property N KC7 FED				6	Well Number 704H	
⁷ OGRID N 37391		⁸ Operator Name FRANKLIN MOUNTAIN ENERGY LLC								⁹ Elevation 3321.1'	
"Surface Location											
UL or lot no. 3	Section 1	Township 25S	Range 35E	Lot Idn	Feet from the 250	North/South line NORTH	est line ST	County LEA			
"Bottom Hole Location If Different From Surface											
UL or lot no. B	Section Township Range Lot Idn Feet from the North/South line Feet from the East/W 25 24S 35E 150 NORTH 2152 EA					County LEA					
¹² Dedicated Acres ¹³ Joint or Infill 640			14 Conso	lidation Code	¹⁵ Order No.						

No allowable will be assigned to this completion until all interests have been consolidated or a non-standard unit has been approved by the division.



Released to Imaging: 3/2/2022 8:11:38 AM

Case No. 22564 Page 14 of 55

BEFORE THE OIL CONSERVATION DIVISION **EXAMINER HEARING MARCH 3, 2022**

District I 1625 N. French Dr., Hobbs, NM 88240 Phone: (575) 393-6161 Fax: (575) 393-0720 <u>District II</u> 811 S. First St., Artesia, NM 88210 Phone: (575) 748-1283 Fax: (575) 748-9720 District UI District III 1000 Rio Bi 1000 Rio Brazos Road, Aztec, NM 87410 Phone: (505) 334-6178 Fax: (505) 334-6170 District IV 1220 S. St. Francis Dr., Santa Fe, NM 87505 Phone: (505) 476-3460 Fax: (505) 476-3462

State of New Mexico Energy, Minerals & Natural Resources Department OIL CONSERVATION DIVISION 1220 South St. Francis Dr. Santa Fe, NM 87505

Form C-102 Revised August 1, 2011 Submit one copy to appropriate District Office

AMENDED REPORT

WELL LOCATION AND ACREAGE DEDICATION PLAT 1 API Number Pool Cod 98187 ³ Pool Name WC-025 G-09 S253502D;UPR WOLFCAMP 4 Property Code ⁵ Property Name EL PASO FED COM 705H OGRID No Elevation ⁸ Operator Na FRANKLIN MOUNTAIN ENERGY LLC 3334.5 373910 "Surface Location Lot Ida East/West lin County LEA UL or lot no eet from the Feet from th 35E 25S 263 NORTH 685 EAST 1 "Bottom Hole Location If Different From Surface UL or lot no Lot Idn Fownship Range Feet from th Feet from County ection orth/South I NORTH 245 35Ē 150 EAST 25 1226 Α Joint or Infill 12 Dedicated Acres 5 Order N 640 No allowable will be assigned to this completion until all interests have been consolidated or a non-standard unit has been approved by the division. ● = SURFACE HOLE LOCATION ◆ = KICK OFF POINT/PPP "OPERATOR 20 S89'50'46"W - 5287.05' (Meas.) CERTIFICATION CENTIFICATION I hereby cerify that he information contained herein is true and complete to the best of my knowledge and belief, and that this organization either owns a working interest or unleased mineral interest in the land including the proposed bottom hole location or has a BHL O = BOTTOM HOLE LOCATION NOTE: Distances referenced on plat to section lines are perpendicular. Basis of Bearing is a Transverse Mercator Projection with a Centri 1226' ▲ = SECTION CORNER LOCATED '48"W (Meas.) \triangle = SECTION CORNER RE-EST. (Not Set on Ground.) NAD 83 (SURFACE HOLE LOCATION) LATITUDE = 32°09'57.56" (32.165990°) LONGITUDE = 103°18'53.76" (103.314934°) N0075'4 2640.51' (right to drill this well at this location pursuan Projection with a Central 8 right to util this well at this tocation pursuan to a contract with an owner of such a mineral or working interest, or to a voluntary pooling agreement or a compulsory pooling order heretofore entered by the division. Meridian of W103°53'00" (NAD 83) NAD 27 (SURFACE HOLE LOCATION) LATITUDE = 32°09'57.11" (32.165863°) LONGITUDE = 103°18'52.09" (103.314470°) 34 5281 We Munut 5-12-2020 25 STATE PLANE NAD 83 (N.M. EAST) 0.58' N: 425613.17' E: 856466.19' STATE PLANE NAD 27 (N.M. EAST) N: 425554.34' E: 815279.70' Signature NM-132081 N0078'1 5130.5 Shelly Albrecht Printed Name NOO77'46"W 2637.66° (Meas. NAD 83 (KICK OFF POINT) LATITUDE = 32°09'55.83" (32.165508 Dei 8 LONGITUDE = 103°19'00.06" (103.316683° LATITUDE = 32°09'53.37" (32.165382°) LATITUDE = 32°09'55.37" (32.165382°) LONGITUDE = 103°18'58.38" (103.316218°) STATE PLANE NAD 83 (N.M. EAST) slabrecht@fmellc.com E-mail Address Re-Established by Single Proportion Method 589'52'49"W ¹⁸SURVEYOR N: 425432.87' E: 855926.84' STATE PLANE NAD 33 (N.M. EAST) N: 425374.05' E: 814740.35' CERTIFICATION 5289.28' (Meas. CERTIFICATION Interby certify that the well location show on this plat was plotted from field notes of actual surveys made by me or under my supervision, and that the same is true and correct to the best of my belief. PPP #3 NAD 83 (PPP #1) LATITUDE = 32°10'00.18" (32.166716°) LONGITUDE = 103°19'00.06" (103.316683°) 0' FSL 1226' FEL N00'22'02"W 0649.17' (Meas. NAD 27 (PPP #1) LATITUDE = 32°09'59.72" (32.166589°) February 13, 2020 Date of Survey LEASE LONGITUDE = 103°18'58.38" (103.316218°) Signature and Seal of Professional Surveyor STATE PLANE NAD 83 (N.M. EAST) N: 425872.29' E: 855922.67' BOUNDARY BUCHE STATE PLANE NAD 27 (N.M. EAST) 5281. NA 425813.47' E: 814736. 36 NAD 83 (PPP #2) LATITUDE = 32°10'01.66" (32.167128°) LONGITUDE = 103°19'00.06" (103.316683°) MEX M. 01,81.001 EN ģ STATE V-9256 5133. N00"24"00"W 2646.07" (Meas.,
 LONGITUDE
 103 15 00 10
 103 15 00 10

 NAD 27 (PPP #2)
 LATITUDE
 32°10'01.21" (32.167002°)

 LONGITUDE
 32°10'1.21" (32.167002°)

 STATE PLANE NAD 83 (NM. EAST)
 STATE PLANE NAD 83 (NM. EAST)
 PPP #2 PPP 05 20 N- 426022 28' F- 855921 2 "#1 STATE PLANE NAD 27 (N.M. EAST) 89'46'55"W 263' °s V: 425963.45' E: 814734.78 2639.71 S89'40'37"W 2642.16' (Meas ONAL T24SNAD 83 (PPP #3) LATITUDE = 32°10'52.45" (32.181236°) (Meas.) LOT 2 KOP SHL T25S Certificate Numb ONGITUDE = 103°19'00.06" (103.316683°) See Detail NAD 27 (PPP #3) LATITUDE = 32°10'51.99" (32.181109°) LOT 4 LOT 3 **TPPP** #2 N00"27"28"W 2670.45" (Meas.) Detail "A ONGITUDE = 103°18'58 38" (103 316218°) ¢ FEE LOT 1 STATE PLANE NAD 83 (N.M. EAST) N: 431154.70' E: 855872.66' STATE PLANE NAD 72 (N.M. EAST) 1226 No Scale 2 150' N: 431095 74' E: 814686 3 Section Line PPP #1
 NAD 83 (BOTTOM HOLE LOCATION)

 LATITUDE = 32°11'43.21" (32.195336°)

 LONGITUDE = 103°19'00.06" (103.316683°)
 Line O' FSL
 Image: Construction
 Image: Construction of Construction

 LATITUDE = 32°11'42.75" (32.195209°)

 LONGITUDE = 103°18'58.38" (103.316217°)

 STATE PLANE NAD 83 (N.M. EAST)
 1226' FEL R Section R 5.36 E 35 440' N00"24"12"W 2638.11" (Meas.) 1/16 N: 436284.31' E: 855824.09' STATE PLANE NAD 27 (N.M. EAST) N: 436225.20' E: 814638.02' E 9 LINE TABLE Re-Established by Single Proportion Metho KOP LINE DIRECTION LENGTH 1226 S89'25'42"W - 5270.32 (Meas.) L1 S71*45'19"W 568.77' 2000' 000 NOO78'19"W DRAWN BY: T.A. 02-24-20 L2 N00"18'15"W 439.51' 5280.85 REV:2 05-11-20 C.D. (NAME CHANGE, L3 N00"18'15"W 150.02 (Meas.) SE Cor. ADDED LEASE INFO & PPPS) SCALE

Case No. 22564 Page 15 of 55

Sec 12 District I 1625 N. French Dr., Hobbs, NM 88240

Phone: (575) 393-6161 Fax: (575) 393-0720

District II 811 S. First St., Artesia, NM 88210 Phone: (575) 748-1283 Fax: (575) 748-9720

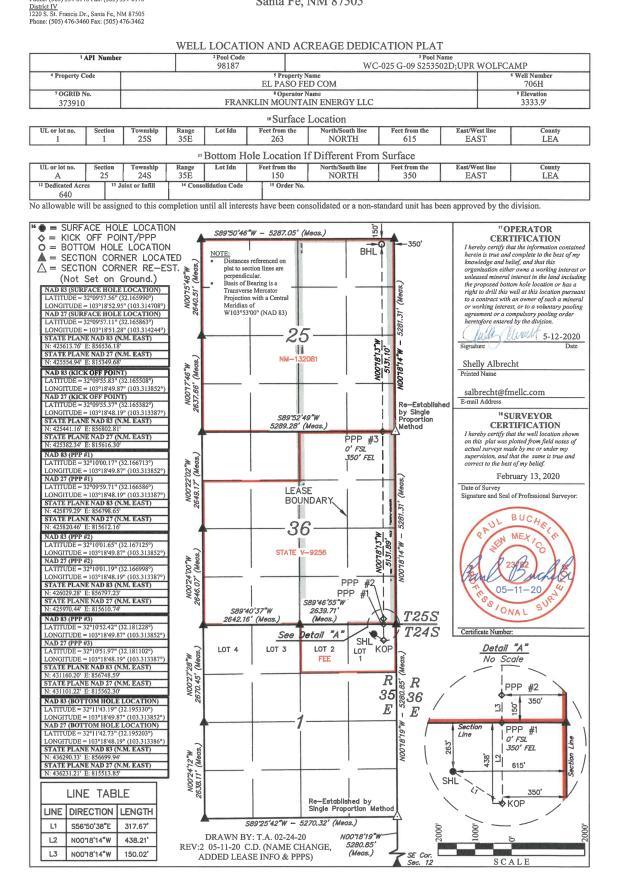
District III 1000 Rio Brazos Road, Aztec, NM 87410

Phone: (505) 334-6178 Fax: (505) 334-6170

BEFORE THE OIL CONSERVATION DIVISION EXAMINER HEARING MARCH 3, 2022

State of New Mexico Energy, Minerals & Natural Resources Department OIL CONSERVATION DIVISION 1220 South St. Francis Dr. Santa Fe, NM 87505 Form C-102 Revised August 1, 2011 Submit one copy to appropriate District Office

AMENDED REPORT



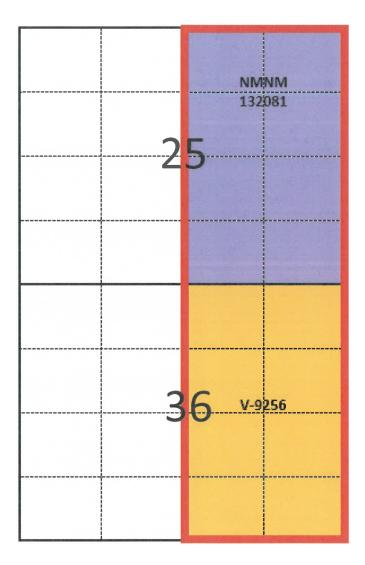
Released to Imaging: 3/2/2022 8:11:38 AM


Case No. 22564 Page 16 of 55

•

Lease Tract Map

Case No. 22564 E/2 of Sections 25 & 36-T24S-R35E, 640 Gross Acres KC7 Fed Com 704H, El Paso Fed Com 705H & El Paso Fed Com 706H







Summary of Interests

Case No. 22564 E/2 of Sections 25 & 36-T24S-R35E, 640 Gross Acres KC7 Fed Com 704H, El Paso Fed Com 705H & El Paso Fed Com 706H

Commited Working Interests							
Franklin Mountain Energy, LLC 100							
Overriding Royalty Interests							
Monticello Minerals, LLC	0.279055%						
Prevail Energy, LLC	1.089999%						
Rheiner Holdings, LLC	0.796730%						
Cayuga Royalties, LLC	1.581452%						
TOTAL:	100.00000%						

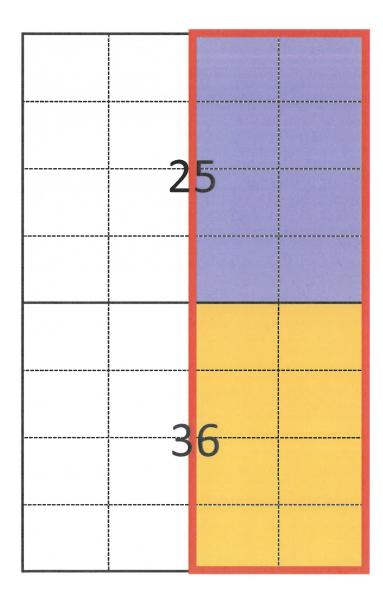


Unit Recapitulation

Case No. 22564

E/2 of Sections 25 & 36-T24S-R35E, 640 Gross Acres KC7 Fed Com 704H, El Paso Fed Com 705H & El Paso Fed Com 706H

Commited Working Interests							
Franklin Mountain Energy, LLC	100.000000%						
Overriding Royalty Interests							
Monticello Minerals, LLC	0.279055%						
Prevail Energy, LLC	1.089999%						
Rheiner Holdings, LLC	0.796730%						
Cayuga Royalties, LLC	1.581452%						
TOTAL:	100.000000%						



Tract	Lease
	NMNM
	132081
	V-9256



APPLICATIONS OF FRANKLIN MOUNTAIN ENERGY, LLC FOR COMPULSORY POOLING, LEA COUNTY, NEW MEXICO.

CASE NOS. 22560-22565

AFFIDAVIT

STATE OF NEW MEXICO)) ss. COUNTY OF BERNALILLO)

Deana M. Bennett, attorney in fact and authorized representative of Franklin Mountain Energy, LLC, the Applicant herein, being first duly sworn, upon oath, states that the abovereferenced Applications were provided under a notice letter mailed February 4, 2022, attached, and that proof of receipt is attached hereto. I also state that notice of the hearing was published in the Hobbs News-Sun on February 6, 2022, as reflected in the attached Affidavit of Publication.

Deana M. Bennett

SUBSCRIBED AND SWORN to before me this 1 day of March, 2022 by Deana M. Bennett.

Notary Public STATE OF NEW MEXICO

NOTARY PUBLIC Zina Carmelita Crum Commission No. 1062220 December 07, 2023



My commission expires: Dec 09, 2023

BEFORE THE OIL CONSERVATION DIVISION EXAMINER HEARING MARCH 3, 2022

Transaction Report Details - CertifiedPro.net Firm Mail Book ID= 222119 Generated: 2/28/2022 10:19:46 AM									
USPS Article Number	Date Created	Reference Number	Name 1	City	State	Zip	Mailing Status	Service Options	Mail Delivery Date
9314869904300091522744	2022-02-04 1:05 PM	10154.0001.	Cayuga Royalties, LLC	Houston	ТΧ	77254	Delivered	Return Receipt - Electronic, Certified Mail	2022-02-24 9:47 AM
9314869904300091522737	2022-02-04 1:05 PM	10154.0001.	Rheiner Holdings, LLC	Houston	тх	77098	Delivered	Return Receipt - Electronic, Certified Mail	2022-02-16 9:13 AM
9314869904300091522720	2022-02-04 1:05 PM	10154.0001.	Prevail Energy, LLC	Denver	CO	80220	Delivered	Return Receipt - Electronic, Certified Mail	2022-02-08 2:16 PM
9314869904300091522713	2022-02-04 1:05 PM	10154.0001.	Monticello Minerals, LLC	Dallas	TX	75206	Delivered	Return Receipt - Electronic, Certified Mail	2022-02-08 4:38 PM
9314869904300091522706	2022-02-04 1:05 PM	10154.0001.	United States of America, BLM	Santa Fe	NM	87508	Undelivered	Return Receipt - Electronic, Certified Mail	
9314869904300091522690	2022-02-04 1:05 PM	10154.0001.	New Mexico State Land Office	Santa Fe	NM	87504	Delivered	Return Receipt - Electronic, Certified Mail	2022-02-08 7:30 AM
9314869904300091522683	2022-02-04 1:05 PM	10154.0001.	New Mexico State Land Office	Santa Fe	NM	87504	Delivered	Return Receipt - Electronic, Certified Mail	2022-02-08 11:39 AM

Received by OCD: 3/1/2022 6:00:09 PM

Karlene Schuman Medrall Sperling Roehl Harris & Sisk P.A. 565 Fourth Street, Suite 1000 A Huquerque NM 87102

Rele

BEFORE THE OIL CONSERVATION DIVISION EXAMINER HEARING MARCH 3, 2022

PS Form 3877

Type of Mailing: CERTIFIED MAIL 02/04/2022

Firm Mailing Book ID: 222119

ng: 3/	Line	USPS Article Number	Name, Street, City, State, Zip		Postage	Service Fee	RR Fee	Rest.Del.Fee	Reference Contents
2/2022	1	9314 8699 0430 0091 5226 83	New Mexico State Land Office 310 Old Santa Fe Trail Santa Fe NM 87504		\$1.56	\$3.75	\$1.85	\$0.00	10154.0001. Notice
8:11:38	2	9314 8699 0430 0091 5226 90	New Mexico State Land Office PO Box 1148 Santa Fe NM 87504		\$1.56	\$3.75	\$1.85	\$0.00	10154.0001. Notice
S AM	3	9314 8699 0430 0091 5227 06	United States of America, BLM 301 Dinosaur Trail Santa Fe NM 87508		\$1.56	\$3.75	\$1.85	\$0.00	10154.0001. Notice
	4	9314 8699 0430 0091 5227 13	Monticello Minerals, LLC 5528 Vickery Blvd. Dallas TX 75206		\$1.56	\$3.75	\$1.85	\$0.00	10154.0001. Notice
	5	9314 8699 0430 0091 5227 20	Prevail Energy, LLC 521 Dexter St. Denver CO 80220		\$1.56	\$3.75	\$1.85	\$0.00	10154.0001. Notice
	6	9314 8699 0430 0091 5227 37	Rheiner Holdings, LLC PO Box 980552 Houston TX 77098		\$1.56	\$3.75	\$1.85	\$0.00	10154.0001. Notice
	7	9314 8699 0430 0091 5227 44	Cayuga Royalties, LLC PO Box 540711 Houston TX 77254		\$1.56	\$3.75	\$1.85	\$0.00	10154.0001. Notice
				Totals:	\$10.92	\$26.25	\$12.95	\$0.00	
						Grand	Total:	\$50.12	

List Number of Pieces Listed by Sender

7

Total Number of Pieces Postmaster: Name of receiving employee **Received at Post Office**

Dated:

Page 22 of

55

BEFORE THE OIL CONSERVATION DIVISION EXAMINER HEARING MARCH 3, 2022

February 6, 2022

Affidavit of Publication

STATE OF NEW MEXICO COUNTY OF LEA

I, Daniel Russell, Publisher of the Hobbs News-Sun, a newspaper published at Hobbs, New Mexico, solemnly swear that the clipping attached hereto was published in the regular and entire issue of said newspaper, and not a supplement thereof for a period of 1 issue(s).

> Beginning with the issue dated February 06, 2022 and ending with the issue dated February 06, 2022.

Jassell

Publisher

Sworn and subscribed to before me this 6th day of February 2022.

ie Black

Business Manager

My commission expires January 29, 2023



This newspaper is duly qualified to publish legal notices or advertisements within the meaning of Section 3, Chapter 167, Laws of 1937 and payment of fees for said CASE NO. 22560: Notice to all affected parties, as well as their heirs and devisees of New Mexico State Land Office; United States of America, Bureau of Land Management; Monticello Minerals, LLC; Prevail Energy, LLC; Rheiner Holdings, LLC; Cayuga Royaltes, LLC of Application of Franklin Mountain Energy, LLC; for compulsory pooling, Lea County, New Mexico. The State of New Mexico through its Oil Conservation Division, hereby gives notice that the Division will conduct a public hearing at 8:15 a.m. on March 3, 2022 to consider this application. Due to state building closures during the COVID-19 Public Health Emergency, the hearing will be conducted remotely. You may access the instructions to appear at http://www.emnrd.state.nm.us/OCD/decuments/10-080CDHearing.pdf or under "OCD NOTICES" at http://www.emnrd.state.nm.us/OCD/hearings.html.Applicant seeks an order from the Division pooling all overriding royalty interests within a Bone Spring horizontal spacing unit underlying the W2W/2 of Sections 25 and 36, Township 24 South, Range 35 East, NMPM, Lea County, New Mexico. This spacing unit will be ordicated to the Western Fed Com 601H well to be horizontally drilled. The producing area for the well will be origination of Franklin Mountain Energy, LLC as operator of the well. Said area is located approximately 11 miles Northwest of Jal, New Mexico.

CASE NO. 22561: Notice to all affected parties, as well as their heirs and devisees of New Mexico State Land Office; United States of America, Bureau of Land Management; Monticello Minerais, LLC; Prevail Energy, LLC; Rheiner Holdings, LLC; Cayuga Royalties, LLC of Application of Franklin Mountain Energy, LLC for compulsory pooling, Lea County, New Mexico. The State of New Mexico through its Oil Conservation Division, hereby gives notice that the Division will conduct a public hearing at 815 a.m. on March 3, 2022 to consider this application. Due to state building closures during the COVID-19 Public Health Emergency, the hearing will be conducted remotely. You may access the instructions to appear at http://www.emnrd.state.nm.us/OCD/documents/10-080CDHearing.pdf or under "OCD NOTICES" at http://www.emnrd.state.nm.us/OCD/documents/10-080CDHearing.pdf or under "OCD NOTICES" at http://www.emnrd.state.nm.us/OCD/documents/10-080CDHearing.pdf or under "OCD NOTICES" at http://www.emnrd.state.nm.us/OCD/documents/10-080CDHearing.pdf or under "UCD NOTICES" at http://www.emnrd.state.nm.us/OCD/documents/10-080CDHearing.pdf or under the Division pooling all overriding royalty interests within a Bone Spring horizontal spacing unit underlying the E/2W/2 of Sections 25 and 36, Township 24 South, Range 35 East, NMPM, Lea County, New Mexico. This spacing unit will be dedicated to the Bidder 49 Fed Com 602H well to be horizontalty drilled. The producing area for the well will be orthodox. Also to be conside

CASE NO. 22562: Notice to all affected parties, as well as their heirs and devisees of New Mexico State Land Office; United States of America, Bureau of Land Management; Monticello Minerais, LLC; Prevail Energy, LLC; Rheiner Holdings, LLC; Cayuga Royaities, LLC of Application of Franklin Mountain Energy, LLC; for compulsory pooling, Lea County, New Mexico. The State of New Mexico through its Oil Conservation Division, hereby gives notice that the Division will conduct a public hearing at 815 a.m. on March 3, 2022 to consider this application. Due to state building closures during the COVID-19 Public Health Emergency, the hearing will be conducted remotely. You may access the instructions to appear at http://www.emnrd.state.nm.us/OCD/documents/10-080CDHearing.pdf or under "OCD NOTICES" at http://www.emnrd.state.nm.us/OCD/hearings.html.Applicant seeks an order from the Division pooling all overriding royalty interests within a Bone Spring horizontal spacing unit underlying the W2 E/2 of Sections 25 and 36. Township 24 South, Range 35 East, NMPM, Lea County, New Mexico. This spacing unit will be dedicated to the KC7 Fed Com 603H well to be horizontally dirilled. The producing area for the well will be orthodox. Also to be considered will be designation of Franklin Mountain Energy, LLC as operator of the well. Said area is located approximately 11 miles. Northwest of Jal, New Mexico.

CASE NO. 22563: Notice to all affected parties, as well as their heirs and devisees of New Mexico State Land Office; United States of America, Bureau of Land Management; Monticello Minerais, LLC; Prevail Energy, LLC; Rheiner Holdings, LLC; Cayuga Royalties, LLC of Application of Erankling Mountain Energy, LLC for compulsory pooling, Lea County, New Mexico. The State of New Mexico through its Oil Conservation Distance in the polication of Erankling 815 a.m. on March 3, 2022 to consider this application. Due to state building closures duling the COVID 19 Puble Health Emergency, the hearing will be conducted remotely. You may access the instructions to appear at http://www.emnrd.state.nm/us/OCD/documents/10-080CDHearing.pdf or under "OCO NOTICES" at http://www.emnrd.state.nm/us/OCD/mearings.html.Applicantseaks an order from the Division pooling all overnding royalty interests within a Bone Spaing horizontal spacing.guit underlying the E/22/2 of Sections 25 and 36, fownship 24 South, Range 35 East, NMPM, Lea County, New Mexico, This spacing.unit will be dedicated/to the El Pasoffed Com 604H well to be horizontally dified. The producing area for the well will be orthodox. Also to be considered will be designation of Franklin Mountain Energy, LLC as operator of the well. Said area is located approximately 11 miles Northwest of Jal, New Mexico.

CASE NO. 22564: Notice to all affected parties, as well as their heirs and devisees of New Mexico State Land Office; United States of America, Bureau of Land Management; Monticello Minerais, LLC; Prevall Energy, LLC; Rheiner Holdings, LLC; Cayuga Royatiles, LLC of Application of Franklin Mountain Energy, LLC for compulsory pooling, Lea County, New Mexico. The State of New Mexico through its Oil Conservation Division, hereby gives notice that the Division will conduct a public hearing at 8:15 a.m. on March 3, 2022 to consider this application. Due to state building closures during the COVID-19 Public Health Emergency, the hearing will be conducted remotely. You may access the instructions to appear at http://www.emnrd.state.nm.us/OCD/documents/10-08OCDHearing.pdf or under "OCD NOTICES" at http://www.emnrd.state.nm.us/OCD/hearings.html.Applicant seeks an order from the Division pooling all overriding royalty interests within a Wolfcamp horizontal spacing unit underlying the E/2 of Sections 25 and 36, Township 24 South, Range 35 East, NMPM, Lea County, New Mexico. This spacing unit will be dedicated to the KC7 Fed Com 704H, the El Paso Fed Com 705H, and the El Paso Fed Com 706H wells to be horizontally drilled. The completed interval for the El Paso Fed Com 705H well will be less than 330' from the adjoining tracts to allow inclusion of proximity tracts within the proposed standard horizontal spacing unit. The producing area for the wells. Said area is located approximately 11 miles Northwest of Jal, New Mexico.

CASE NO. 22565: Notice to all affected parties, as well as their heirs and devisees of New Mexico State Land Office; United States of America, Bureau of Land Management; Monticello Minerais, LLC; Prevail Energy, LLC; Rheiner Holdings, LLC; Cayuga Royalties, LLC of Application of Franklin Mountain Energy, LLC for compulsory pooling, Lea County, New Mexico. The State of New Mexico through its Oil Conservation Division, hereby gives notice that the Division will conduct a public hearing at 8:15 a.m. on March 3, 2022 to consider this application. Due to state building closures during the COVID-19 Public Health Emergency, the hearing will be conducted remotely. You may access the instructions to appear at http://www.emnrd.state.nm.us/OCD/documents/10-08OCDHearing.pdf or under "OCD NOTICES" at http://www.emnrd.state.nm.us/OCD/hearings.html.Applicant seeks an order from the Division pooling all overriding royalty interests within a Wolfcamp horizontal spacing unit underlying the W/2 of Sections 25 and 36, Township 24 South, Range 35 East, NMPM, Lea County, New Mexico. This spacing unit will be dedicated to the Western Fed Com 702H and Bidder 49 Fed Com 703H wells to be horizontally drilled. The completed interval for the Western Fed Com 702H well will be less than 330' from the adjoining tracts to allow inclusion of proximity tracts within the proposed standard horizontal spacing unit. The producing area for the wells will be orthodox. Also to be considered will be designation of Franklin Mountain Energy, LLC as operator of the wells. Said area is located approximately 11 miles Northwest of Jal, New Mexico.





February 4, 2022

Deana M. Bennett 505.848.1834 Deana.Bennett@modrall.com

<u>VIA CERTIFIED MAIL RETURN RECEIPT REQUESTED</u>

Re: APPLICATION OF FRANKLIN MOUNTAIN ENERGY, LLC FOR COMPULSORY POOLING, LEA COUNTY, NEW MEXICO.

CASE NO. 22560

APPLICATION OF FRANKLIN MOUNTAIN ENERGY, LLC FOR COMPULSORY POOLING, LEA COUNTY, NEW MEXICO.

CASE NO. 22561

APPLICATION OF FRANKLIN MOUNTAIN ENERGY, LLC FOR COMPULSORY POOLING, LEA COUNTY, NEW MEXICO.

CASE NO. 22562

APPLICATION OF FRANKLIN MOUNTAIN ENERGY, LLC FOR COMPULSORY POOLING, LEA COUNTY, NEW MEXICO.

CASE NO. 22563

APPLICATION OF FRANKLIN MOUNTAIN ENERGY, LLC FOR COMPULSORY POOLING, LEA COUNTY, NEW MEXICO.

CASE NO. 22564

APPLICATION OF FRANKLIN MOUNTAIN ENERGY, LLC FOR COMPULSORY POOLING, LEA COUNTY, NEW MEXICO.

CASE NO. 22565

TO: AFFECTED PARTIES

This letter is to advise you that Franklin Mountain Energy, LLC ("FME") has filed the above-listed applications.

Modrall Sperling Roehl Harris & Sisk P.A.

500 Fourth Street NW Suite 1000 Albuquerque, New Mexico 87102

PO Box 2168 Albuquerque, New Mexico 87103-2168

Tel: 505.848.1800 www.modrall.com

Page 2

In Case No. 22560, FME seeks an order from the Division pooling all uncommitted interests within a Bone Spring horizontal spacing unit underlying the W/2W/2 of Sections 14 and 23, Township 24 South, Range 35 East, NMPM, Lea County, New Mexico. This spacing unit will be dedicated to the **Elevate Fed Com 601H** well to be horizontally drilled. The producing area for the Elevate Fed Com 601H well will be orthodox. Also to be considered will be the cost of drilling, completing, and equipping said well, the allocation of these costs as well as the actual operating costs and charges for supervision while drilling and after completion, designation of Franklin Mountain Energy, LLC as operator of the well, and a 200% charge for risk involved in drilling said well. Said area is located approximately 11 miles Northwest of Jal, New Mexico.

In Case No. 22561, FME seeks an order from the Division pooling all overriding royalty interests within a Bone Spring horizontal spacing unit underlying the E/2W/2 of Sections 25 and 36, Township 24 South, Range 35 East, NMPM, Lea County, New Mexico. This spacing unit will be dedicated to the **Bidder 49 Fed Com 602H** well to be horizontally drilled. The producing area for the well will be orthodox. Also to be considered will be designation of Franklin Mountain Energy, LLC as operator of the well. Said area is located approximately 11 miles Northwest of Jal, New Mexico.

In Case No. 22562, FME seeks an order from the Division pooling all overriding royalty interests within a Bone Spring horizontal spacing unit underlying the W/2 E/2 of Sections 25 and 36, Township 24 South, Range 35 East, NMPM, Lea County, New Mexico. This spacing unit will be dedicated to the **KC7 Fed Com 603H** well to be horizontally drilled. The producing area for the well will be orthodox. Also to be considered will be designation of Franklin Mountain Energy, LLC as operator of the well. Said area is located approximately 11 miles Northwest of Jal, New Mexico.

In Case No. 22563, FME seeks an order from the Division pooling all overriding royalty interests within a Bone Spring horizontal spacing unit underlying the E/2E/2 of Sections 25 and 36, Township 24 South, Range 35 East, NMPM, Lea County, New Mexico. This spacing unit will be dedicated to the **El Paso Fed Com 604H** well to be horizontally drilled. The producing area for the well will be orthodox. Also to be considered will be designation of Franklin Mountain Energy, LLC as operator of the well. Said area is located approximately 11 miles Northwest of Jal, New Mexico.

In Case No. 22564, FME seeks an order from the Division pooling all overriding royalty interests within a Wolfcamp horizontal spacing unit underlying the E/2 of Sections 25 and 36, Township 24 South, Range 35 East, NMPM, Lea County, New Mexico. This spacing unit will be dedicated to the **KC7 Fed Com 704H**, the **El Paso Fed Com 705H**, and the **El Paso Fed Com**

Page 3

706H wells to be horizontally drilled. The completed interval for the El Paso Fed Com 705H well will be less than 330' from the adjoining tracts to allow inclusion of proximity tracts within the proposed standard horizontal spacing unit. The producing area for the wells will be orthodox. Also to be considered will be designation of Franklin Mountain Energy, LLC as operator of the wells. Said area is located approximately 11 miles Northwest of Jal, New Mexico.

In Case No. 22565, FME seeks an order from the Division pooling all overriding royalty interests within a Wolfcamp horizontal spacing unit underlying the W/2 of Sections 25 and 36, Township 24 South, Range 35 East, NMPM, Lea County, New Mexico. This spacing unit will be dedicated to the **Western Fed Com 702H** and **Bidder 49 Fed Com 703H** wells to be horizontally drilled. The completed interval for the Western Fed Com 702H well will be less than 330' from the adjoining tracts to allow inclusion of proximity tracts within the proposed standard horizontal spacing unit. The producing area for the wells will be orthodox. Also to be considered will be designation of Franklin Mountain Energy, LLC as operator of the wells. Said area is located approximately 11 miles Northwest of Jal, New Mexico.

During the COVID-19 Public Health Emergency, state buildings are closed to the public and hearings will be conducted remotely. The hearing will be conducted on March 3, 2022 beginning at 8:15 a.m. To participate in the electronic hearing, see the instructions posted on the docket for the hearing date: <u>http://www.emnrd.state.nm.us/OCD/hearings.html</u>.

As a party who may be affected by these applications, we are notifying you of your right to appear at the hearings and participate in the cases, including the right to present evidence either in support of or in opposition to the applications. Failure to appear at the hearing may preclude you from any involvement in the cases at a later date.

You are further notified that if you desire to appear in these cases, then you are requested to file a Pre-Hearing Statement with the Division at least four business days in advance of a scheduled hearing before the Division or the Commission, but in no event later than 5:00 p.m. mountain time, on the Thursday preceding the scheduled hearing date, with a copy delivered to the undersigned.

Sincerely,

Dema M Bennett

Deana M. Bennett Attorney for Applicant

APPLICATION OF FRANKLIN MOUNTAIN ENERGY, LLC FOR COMPULSORY POOLING, LEA COUNTY, NEW MEXICO

CASE NO. 22560

APPLICATION

Franklin Mountain Energy, LLC ("FME"), OGRID Number 373910, through its undersigned attorneys, hereby files this application with the Oil Conservation Division ("Division") pursuant to the provisions of NMSA 1978, § 70-2-17, for an order pooling all overriding royalty owners within a Bone Spring horizontal spacing unit underlying the W2W/2 of Sections 25 and 36, Township 24 South, Range 35 East, NMPM, Lea County, New Mexico. In support of this application, FME states:

1. FME has an interest in the subject lands and has a right to drill and operate a well thereon.

2. FME seeks to dedicate the W2W/2 of Sections 25 and 36, Township 24 South, Range 35 East, NMPM, Lea County, New Mexico to form a 320-acre, more or less, spacing unit.

3. FME plans to drill the Western Fed Com 601H well to a depth sufficient to test the Bone Spring formation.

4. The well will be horizontally drilled and will be drilled at orthodox locations under the Division's rules.

5. FME seeks only to pool overriding royalty interest owners. The pooling of such interests in the Bone Spring formation underlying the proposed unit will prevent the drilling of unnecessary wells, prevent waste and protect correlative rights.

WHEREFORE, FME requests this application be set for hearing before an Examiner of the Oil Conservation Division on March 3, 2022, and after notice and hearing as required by law, the Division enter its order:

A. Pooling all overriding royalty interest owners in the Bone Spring formation underlying a horizontal spacing unit within the W2W/2 of Sections 25 and 36, Township 24 South, Range 35 East, NMPM, Lea County, New Mexico; and

B. Designating FME as operator of this unit and the well to be drilled thereon.

MODRALL, SPERLING, ROEHL, HARRIS

& SISK, P.A.

M. Bennett By: N

Deana M. Bennett Earl E. DeBrine Bryce H. Smith Post Office Box 2168 500 Fourth Street NW, Suite 1000 Albuquerque, New Mexico 87103-2168 Telephone: 505.848.1800 *Attorneys for Applicant*

CASE NO. _____: Application of Franklin Mountain Energy, LLC for compulsory pooling, Lea County, New Mexico. Applicant seeks an order from the Division pooling all overriding royalty interests within a Bone Spring horizontal spacing unit underlying the W2W/2 of Sections 25 and 36, Township 24 South, Range 35 East, NMPM, Lea County, New Mexico. This spacing unit will be dedicated to the Western Fed Com 601H well to be horizontally drilled. The producing area for the well will be orthodox. Also to be considered will be designation of Franklin Mountain Energy, LLC as operator of the well. Said area is located approximately 11 miles Northwest of Jal, New Mexico.

APPLICATION OF FRANKLIN MOUNTAIN ENERGY, LLC FOR COMPULSORY POOLING, LEA COUNTY, NEW MEXICO

CASE NO. 22561

APPLICATION

Franklin Mountain Energy, LLC ("FME"), OGRID Number 373910, through its undersigned attorneys, hereby files this application with the Oil Conservation Division ("Division") pursuant to the provisions of NMSA 1978, § 70-2-17, for an order pooling all overriding royalty owners within a Bone Spring horizontal spacing unit underlying the E/2W/2 of Sections 25 and 36, Township 24 South, Range 35 East, NMPM, Lea County, New Mexico. In support of this application, FME states:

1. FME has an interest in the subject lands and has a right to drill and operate a well thereon.

2. FME seeks to dedicate the E/2W/2 of Sections 25 and 36, Township 24 South, Range 35 East, NMPM, Lea County, New Mexico to form a 320-acre, more or less, spacing unit.

3. FME plans to drill the **Bidder 49 Fed Com 602H** well to a depth sufficient to test the Bone Spring formation.

4. The well will be horizontally drilled and will be drilled at orthodox locations under the Division's rules.

5. FME seeks only to pool overriding royalty interest owners. The pooling of such interests in the Bone Spring formation underlying the proposed unit will prevent the drilling of unnecessary wells, prevent waste and protect correlative rights.

WHEREFORE, FME requests this application be set for hearing before an Examiner of the Oil Conservation Division on March 3, 2022, and after notice and hearing as required by law, the Division enter its order:

A. Pooling all overriding royalty interest owners in the Bone Spring formation underlying a horizontal spacing unit within the E/2W/2 of Sections 25 and 36, Township 24 South, Range 35 East, NMPM, Lea County, New Mexico; and

B. Designating FME as operator of this unit and the well to be drilled thereon.

MODRALL, SPERLING, ROEHL, HARRIS

& SISK, P.A.

M. Bennett ona By:

Deana M. Bennett Earl E. DeBrine Bryce H. Smith Post Office Box 2168 500 Fourth Street NW, Suite 1000 Albuquerque, New Mexico 87103-2168 Telephone: 505.848.1800 *Attorneys for Applicant*

CASE NO. _____: Application of Franklin Mountain Energy, LLC for compulsory pooling, Lea County, New Mexico. Applicant seeks an order from the Division pooling all overriding royalty interests within a Bone Spring horizontal spacing unit underlying the E/2W/2 of Sections 25 and 36, Township 24 South, Range 35 East, NMPM, Lea County, New Mexico. This spacing unit will be dedicated to the Bidder 49 Fed Com 602H well to be horizontally drilled. The producing area for the well will be orthodox. Also to be considered will be designation of Franklin Mountain Energy, LLC as operator of the well. Said area is located approximately 11 miles Northwest of Jal, New Mexico.

APPLICATION OF FRANKLIN MOUNTAIN ENERGY, LLC FOR COMPULSORY POOLING, LEA COUNTY, NEW MEXICO

CASE NO. 22562

APPLICATION

Franklin Mountain Energy, LLC ("FME"), OGRID Number 373910, through its undersigned attorneys, hereby files this application with the Oil Conservation Division ("Division") pursuant to the provisions of NMSA 1978, § 70-2-17, for an order pooling all overriding royalty owners within a Bone Spring horizontal spacing unit underlying the W/2 E/2 of Sections 25 and 36, Township 24 South, Range 35 East, NMPM, Lea County, New Mexico. In support of this application, FME states:

1. FME has an interest in the subject lands and has a right to drill and operate a well thereon.

2. FME seeks to dedicate the W/2 E/2 of Sections 25 and 36, Township 24 South, Range 35 East, NMPM, Lea County, New Mexico to form a 320-acre, more or less, spacing unit.

3. FME plans to drill the **KC7 Fed Com 603H** well to a depth sufficient to test the Bone Spring formation.

4. The well will be horizontally drilled and will be drilled at orthodox locations under the Division's rules.

5. FME seeks only to pool overriding royalty interest owners. The pooling of such interests in the Bone Spring formation underlying the proposed unit will prevent the drilling of unnecessary wells, prevent waste and protect correlative rights.

WHEREFORE, FME requests this application be set for hearing before an Examiner of the Oil Conservation Division on March 3, 2022, and after notice and hearing as required by law, the Division enter its order:

A. Pooling all overriding royalty interest owners in the Bone Spring formation underlying a horizontal spacing unit within the W/2 E/2 of Sections 25 and 36, Township 24 South, Range 35 East, NMPM, Lea County, New Mexico; and

B. Designating FME as operator of this unit and the well to be drilled thereon.

MODRALL, SPERLING, ROEHL, HARRIS

& SISK, P.A.

M. Bennett By:

Deana M. Bennett Earl E. DeBrine Bryce H. Smith Post Office Box 2168 500 Fourth Street NW, Suite 1000 Albuquerque, New Mexico 87103-2168 Telephone: 505.848.1800 *Attorneys for Applicant*

CASE NO. _____: Application of Franklin Mountain Energy, LLC for compulsory pooling, Lea County, New Mexico. Applicant seeks an order from the Division pooling all overriding royalty interests within a Bone Spring horizontal spacing unit underlying the W/2 E/2 of Sections 25 and 36, Township 24 South, Range 35 East, NMPM, Lea County, New Mexico. This spacing unit will be dedicated to the KC7 Fed Com 603H well to be horizontally drilled. The producing area for the well will be orthodox. Also to be considered will be designation of Franklin Mountain Energy, LLC as operator of the well. Said area is located approximately 11 miles Northwest of Jal, New Mexico.

APPLICATION OF FRANKLIN MOUNTAIN ENERGY, LLC FOR COMPULSORY POOLING, LEA COUNTY, NEW MEXICO

CASE NO. <u>22563</u>

APPLICATION

Franklin Mountain Energy, LLC ("FME"), OGRID Number 373910, through its undersigned attorneys, hereby files this application with the Oil Conservation Division ("Division") pursuant to the provisions of NMSA 1978, § 70-2-17, for an order pooling all overriding royalty owners within a Bone Spring horizontal spacing unit underlying the E/2E/2 of Sections 25 and 36, Township 24 South, Range 35 East, NMPM, Lea County, New Mexico. In support of this application, FME states:

1. FME has an interest in the subject lands and has a right to drill and operate a well thereon.

2. FME seeks to dedicate the E/2E/2 of Sections 25 and 36, Township 24 South, Range 35 East, NMPM, Lea County, New Mexico to form a 320-acre, more or less, spacing unit.

3. FME plans to drill the El Paso Fed Com 604H well to a depth sufficient to test the Bone Spring formation.

4. The well will be horizontally drilled and will be drilled at orthodox locations under the Division's rules.

5. FME seeks only to pool overriding royalty interest owners. The pooling of such interests in the Bone Spring formation underlying the proposed unit will prevent the drilling of unnecessary wells, prevent waste and protect correlative rights.

WHEREFORE, FME requests this application be set for hearing before an Examiner of the Oil Conservation Division on March 3, 2022, and after notice and hearing as required by law, the Division enter its order:

A. Pooling all overriding royalty interest owners in the Bone Spring formation underlying a horizontal spacing unit within the E/2E/2 of Sections 25 and 36, Township 24 South, Range 35 East, NMPM, Lea County, New Mexico; and

B. Designating FME as operator of this unit and the well to be drilled thereon.

MODRALL, SPERLING, ROEHL, HARRIS

& SISK, P.A.

M. Bennett ema By:

Deana M. Bennett Earl E. DeBrine Bryce H. Smith Post Office Box 2168 500 Fourth Street NW, Suite 1000 Albuquerque, New Mexico 87103-2168 Telephone: 505.848.1800 *Attorneys for Applicant*

CASE NO. _____: Application of Franklin Mountain Energy, LLC for compulsory pooling, Lea County, New Mexico. Applicant seeks an order from the Division pooling all overriding royalty interests within a Bone Spring horizontal spacing unit underlying the E/2E/2 of Sections 25 and 36, Township 24 South, Range 35 East, NMPM, Lea County, New Mexico. This spacing unit will be dedicated to the El Paso Fed Com 604H well to be horizontally drilled. The producing area for the well will be orthodox. Also to be considered will be designation of Franklin Mountain Energy, LLC as operator of the well. Said area is located approximately 11 miles Northwest of Jal, New Mexico.

STATE OF NEW MEXICO ENERGY, MINERALS AND NATURAL RESOURCES DEPARTMENT OIL CONSERVATION DIVISION

APPLICATION OF FRANKLIN MOUNTAIN ENERGY, LLC FOR COMPULSORY POOLING, LEA COUNTY, NEW MEXICO

CASE NO. <u>22564</u>

APPLICATION

Franklin Mountain Energy, LLC ("FME"), OGRID Number 373910, through its undersigned attorneys, hereby files this application with the Oil Conservation Division ("Division") pursuant to the provisions of NMSA 1978, § 70-2-17, for an order pooling all overriding royalty owners within a Wolfcamp horizontal spacing unit underlying the E/2 of Sections 25 and 36, Township 24 South, Range 35 East, NMPM, Lea County, New Mexico. In support of this application, FME states:

1. FME has an interest in the subject lands and has a right to drill and operate a well thereon.

FME seeks to dedicate the E/2 of Sections 25 and 36, Township 24 South, Range
35 East, NMPM, Lea County, New Mexico to form a 640-acre, more or less, spacing unit.

3. FME plans to drill the KC7 Fed Com 704H, the El Paso Fed Com 705H, and the El Paso Fed Com 706H wells to a depth sufficient to test the Wolfcamp formation.

4. The completed interval for the El Paso Fed Com 705H well will be less than 330' from the adjoining tracts and the Division's rules allow for the inclusion of proximity tracts within the proposed spacing unit.

5. The wells will be horizontally drilled and will be drilled at orthodox locations under the Division's rules.

6. FME seeks only to pool overriding royalty interest owners. The pooling of such interests in the Wolfcamp formation underlying the proposed unit will prevent the drilling of unnecessary wells, prevent waste and protect correlative rights.

WHEREFORE, FME requests this application be set for hearing before an Examiner of the Oil Conservation Division on March 3, 2022, and after notice and hearing as required by law, the Division enter its order:

A. Pooling all overriding royalty interest owners in the Wolfcamp formation underlying a horizontal spacing unit within the E/2 of Sections 25 and 36, Township 24 South, Range 35 East, NMPM, Lea County, New Mexico; and

B. Designating FME as operator of this unit and the wells to be drilled thereon.

MODRALL, SPERLING, ROEHL, HARRIS

& SISK, P.A.

ona M. Bennett

Deana M. Bennett Earl E. DeBrine Bryce H. Smith Post Office Box 2168 500 Fourth Street NW, Suite 1000 Albuquerque, New Mexico 87103-2168 Telephone: 505.848.1800 *Attorneys for Applicant* CASE NO. _____: Application of Franklin Mountain Energy, LLC for compulsory pooling, Lea County, New Mexico. Applicant seeks an order from the Division pooling all overriding royalty interests within a Wolfcamp horizontal spacing unit underlying the E/2 of Sections 25 and 36, Township 24 South, Range 35 East, NMPM, Lea County, New Mexico. This spacing unit will be dedicated to the KC7 Fed Com 704H, the El Paso Fed Com 705H, and the El Paso Fed Com 706H wells to be horizontally drilled. The completed interval for the El Paso Fed Com 705H well will be less than 330' from the adjoining tracts to allow inclusion of proximity tracts within the proposed standard horizontal spacing unit. The producing area for the wells will be orthodox. Also to be considered will be designation of Franklin Mountain Energy, LLC as operator of the wells. Said area is located approximately 11 miles Northwest of Jal, New Mexico.

STATE OF NEW MEXICO ENERGY, MINERALS AND NATURAL RESOURCES DEPARTMENT OIL CONSERVATION DIVISION

APPLICATION OF FRANKLIN MOUNTAIN ENERGY, LLC FOR COMPULSORY POOLING, LEA COUNTY, NEW MEXICO

CASE NO. 22565

APPLICATION

Franklin Mountain Energy, LLC ("FME"), OGRID Number 373910, through its undersigned attorneys, hereby files this application with the Oil Conservation Division ("Division") pursuant to the provisions of NMSA 1978, § 70-2-17, for an order pooling all overriding royalty owners within a Wolfcamp horizontal spacing unit underlying the W/2 of Sections 25 and 36, Township 24 South, Range 35 East, NMPM, Lea County, New Mexico. In support of this application, FME states:

1. FME has an interest in the subject lands and has a right to drill and operate a well thereon.

FME seeks to dedicate the W/2 of Sections 25 and 36, Township 24 South, Range
35 East, NMPM, Lea County, New Mexico to form a 640-acre, more or less, spacing unit.

3. FME plans to drill the Western Fed Com 702H and Bidder 49 Fed Com 703H wells to a depth sufficient to test the Wolfcamp formation.

4. The completed interval for the Western Fed Com 702H well will be less than 330' from the adjoining tracts and the Division's rules allow for the inclusion of proximity tracts within the proposed spacing unit.

5. The wells will be horizontally drilled and will be drilled at orthodox locations under the Division's rules.

6. FME's 640-acre horizontal spacing unit for the Western Fed Com 702H and Bidder 49 Fed Com 703H wells will overlap with an existing FME 320-acre spacing unit that is dedicated to the Proxy WCA State Com 001H located in the W/2W/2 of Section 25 and 36, Township 24 South, Range 35 East, NMPM, Lea County, New Mexico. FME is the operator of the Proxy WCA State Com 001H well and there are no other working interest owners.

7. FME seeks only to pool overriding royalty interest owners. The pooling of such interests in the Wolfcamp formation underlying the proposed unit will prevent the drilling of unnecessary wells, prevent waste and protect correlative rights.

WHEREFORE, FME requests this application be set for hearing before an Examiner of the Oil Conservation Division on March 3, 2022, and after notice and hearing as required by law, the Division enter its order:

A. Pooling all overriding royalty interest owners in the Wolfcamp formation underlying a horizontal spacing unit within the W/2 of Sections 25 and 36, Township 24 South, Range 35 East, NMPM, Lea County, New Mexico; and

B. Designating FME as operator of this unit and the wells to be drilled thereon.

MODRALL, SPERLING, ROEHL, HARRIS

& SISK, P.A.

ona M. Bennett

Deana M. Bennett Earl E. DeBrine Bryce H. Smith Post Office Box 2168 500 Fourth Street NW, Suite 1000 Albuquerque, New Mexico 87103-2168 Telephone: 505.848.1800 *Attorneys for Applicant*

CASE NO. ______: Application of Franklin Mountain Energy, LLC for compulsory pooling, Lea County, New Mexico. Applicant seeks an order from the Division pooling all overriding royalty interests within a Wolfcamp horizontal spacing unit underlying the W/2 of Sections 25 and 36, Township 24 South, Range 35 East, NMPM, Lea County, New Mexico. This spacing unit will be dedicated to the Western Fed Com 702H and Bidder 49 Fed Com 703H wells to be horizontally drilled. The completed interval for the Western Fed Com 702H well will be less than 330' from the adjoining tracts to allow inclusion of proximity tracts within the proposed standard horizontal spacing unit. The producing area for the wells will be orthodox. Also to be considered will be designation of Franklin Mountain Energy, LLC as operator of the wells. Said area is located approximately 11 miles Northwest of Jal, New Mexico.

STATE OF NEW MEXICO ENERGY, MINERALS AND NATURAL RESOURCES DEPARTMENT OIL CONSERVATION DIVISION

APPLICATION OF FRANKLIN MOUNTAIN ENERGY, LLC FOR COMPULSORY POOLING, LEA COUNTY, NEW MEXICO.

CASE NO. 22564

SELF AFFIRMED DECLARATION OF BEN KESSEL

Ben Kessel hereby states and declares as follows:

1. I am over the age of 18, I am a geologist for Franklin Mountain Energy, LLC ("Franklin"), and have personal knowledge of the matters stated herein. I have previously testified before the Oil Conservation Division ("Division") and my credentials as an expert petroleum geologist were accepted by the Division as a matter of record.

2. My area of responsibility at Franklin includes the area of Lea County in New Mexico.

3. I am familiar with the application filed by Franklin in this case.

4. **Exhibit 5** is a locator map showing the approximate location of the proposed unit in relation to the Capitan Reef.

5. **Exhibit 6** is a wellbore schematic showing Franklin's development plan, which includes the wells proposed in Case Numbers 22560 through 22565, including in this case.

6. The exhibits behind **Tab** 7 are the geology study I prepared for the KC7 Fed Com 704H, the El Paso Fed Com 705H, and the El Paso Fed Com 706H wells, which are Wolfcamp wells.

7. **Exhibit 7-A** is structure map of the top of the Wolfcamp. The proposed spacing unit is identified by a green box. The KC7 Fed Com 704H, the El Paso Fed Com 705Head 14b El



Paso Fed Com 706H wells are the black dashed lines identified by the boxes labeled "1", "2", and "3" respectively. The contour interval used this exhibit is 25 feet. This exhibit shows that the structure dips gently to the southwest.

8. **Exhibit 7-B** is a cross section reference map that identifies four wells in the vicinity of the proposed wells, shown by a line of cross-section running from A to A'.

9. **Exhibit 7-C** is a stratigraphic cross section hung on the top of the Wolfcamp. The well logs on the cross-section give a representative sample of the Wolfcamp formation in the area. The target zone is identified by a bracket and the words "Producing Interval". I have also identified where the proposed wells fall within the wells I used for the cross-section.

10. In my opinion, the gross interval thickens slightly toward the southwest.

11. **Exhibit 7-D** is a Gross Sand Isochore of the Upper Wolfcamp. The gross interval thickness increases slightly to the southwest.

12. I conclude from the maps that:

- a. The horizontal spacing unit is justified from a geologic standpoint.
- b. There are no structural impediments or faulting that will interfere with horizontal development.
- c. Each quarter quarter section in the proposed unit will contribute more or less equally to production.

13. Exhibit 8 provides an overview of the stress orientation in the area based on the2018 Snee-Zoback paper.

14. The preferred well orientation in this area is either north/south or south/north, nearly orthogonal to S_{Hmax} , optimal for inducted fracture propagation. This is because the S_{Hmax} is at approximately 265 degrees ENE in this area of Lea County.

15. Exhibits 5-8 were prepared by me or under my supervision or compiled from company business records.

16. In my opinion, the granting of Franklin's application is in the interests of conservation and the prevention of waste.

[Signature page follows]

I attest under penalty of perjury under the laws of the State of New Mexico that the information provided herein is correct and complete to the best of my knowledge and belief.

Dated: February <u>24</u>, 2022.

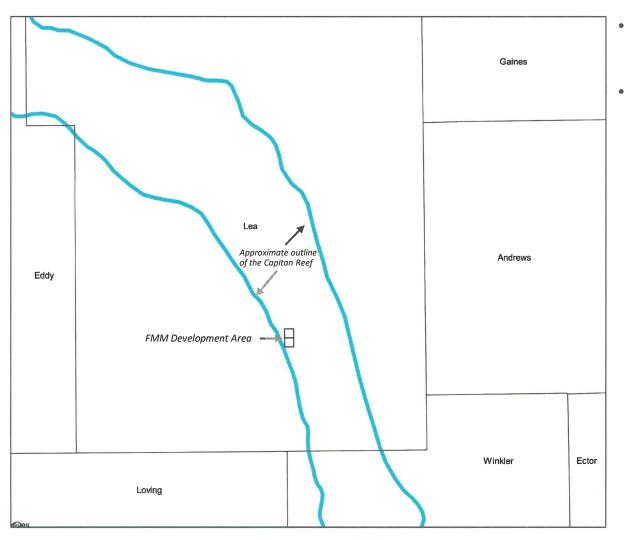
Ben Kessel

FMM Development

Locator Map

EXHIBIT

5





- Black box shows the location of FMM development area
- Planned wells are located inside of the western edge of the Capitan Reef

Received by OCD: 3/1/2022 6:00:09 PM

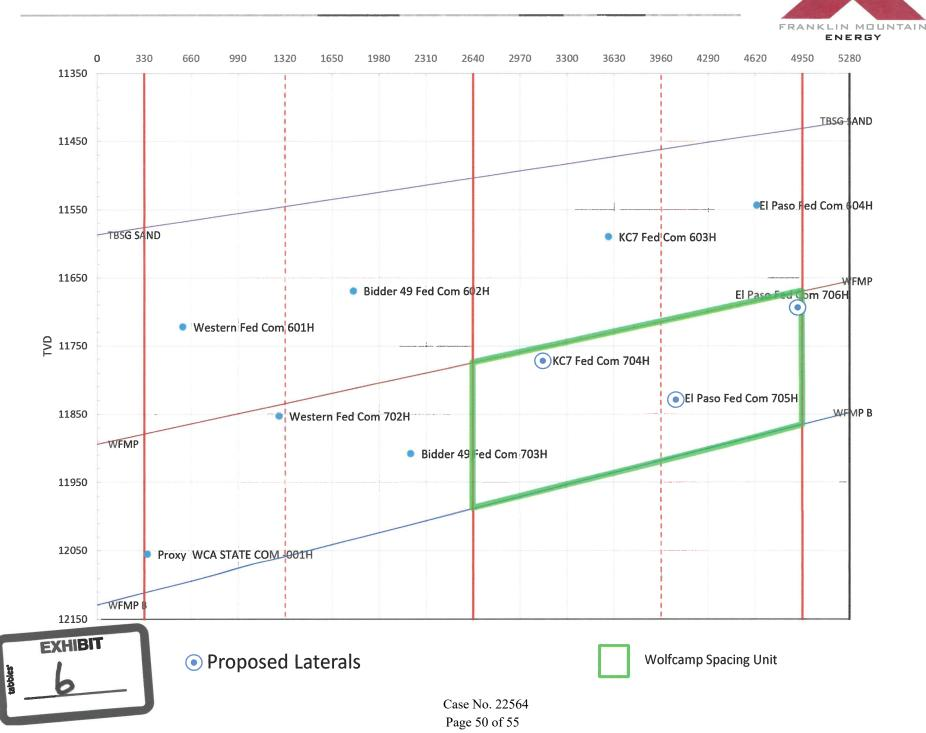
Case No. 22564

nttps://www.twdb.texas.gov/publications/reports/contracted_reports/doc/0804830794CapitanReef/Final%20Revised%20Capitan%20PDF%20w_Seals.pdf

Page 49 of 55

Wellbore Schematic

Released to Imaging: 3/2/2022 8:11:38 AM



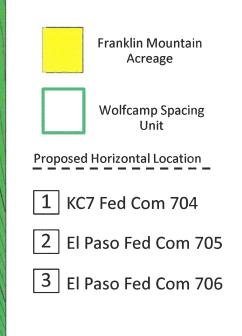
Wolfcamp Structure

Released to Imaging: 3/2/2022 8:11:38 AM





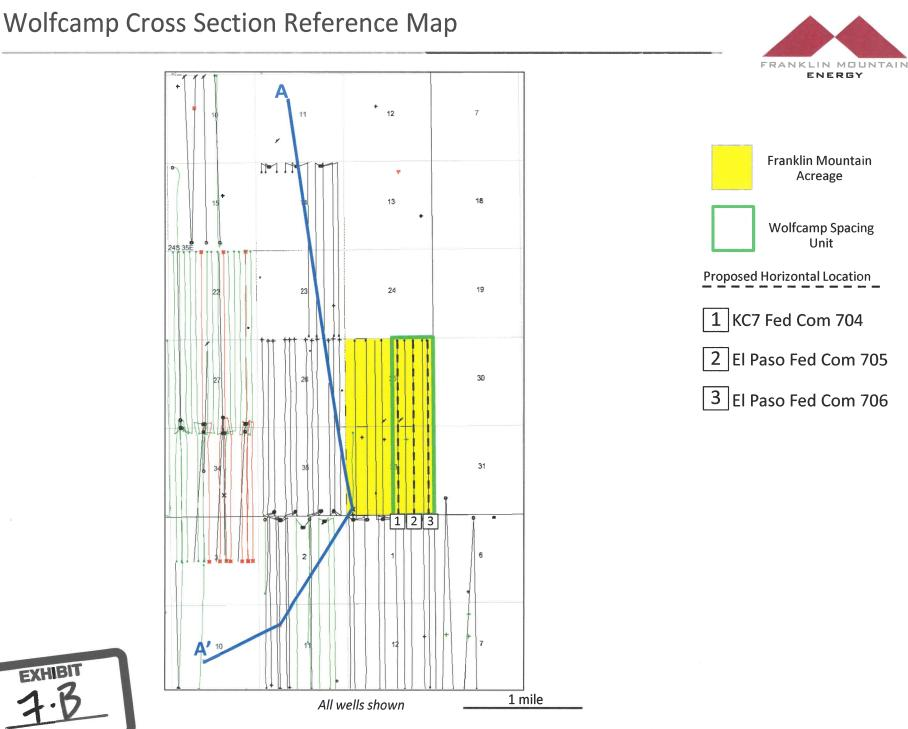
1 2 3 **EXHIBIT**





1 mile

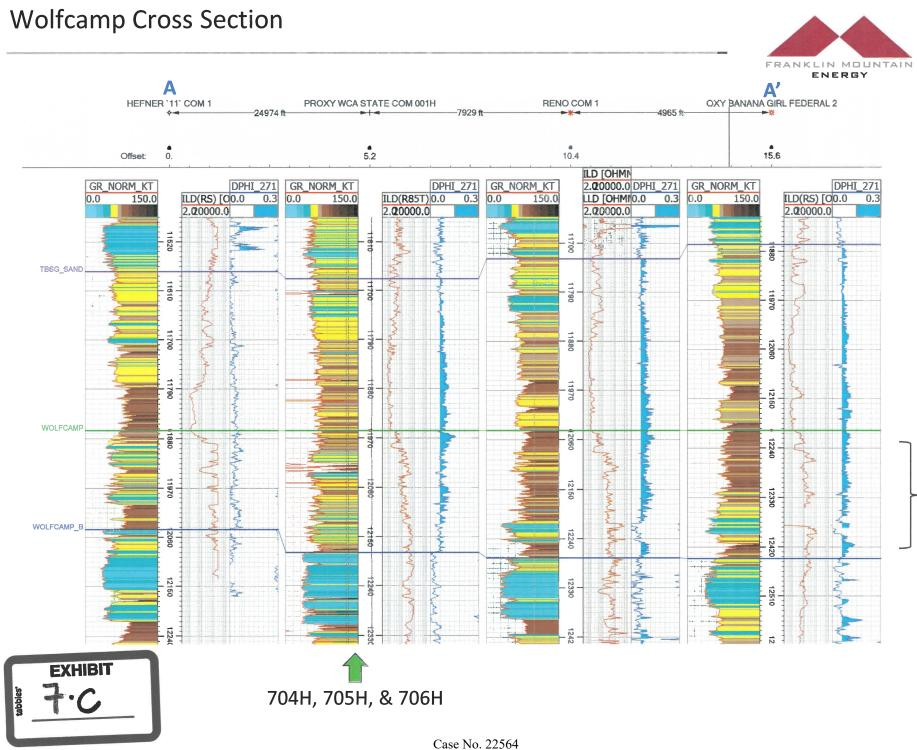
Case No. 22564 Page 51 of 55







Case No. 22564 Page 52 of 55

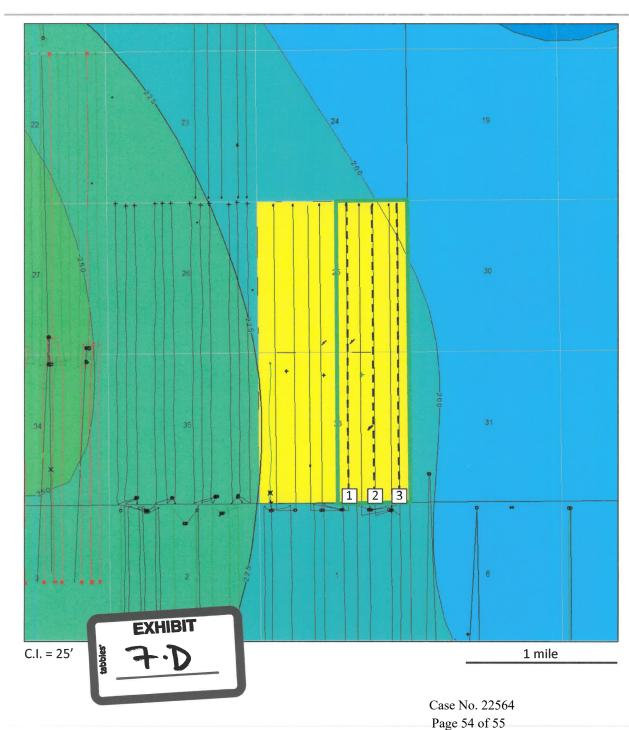


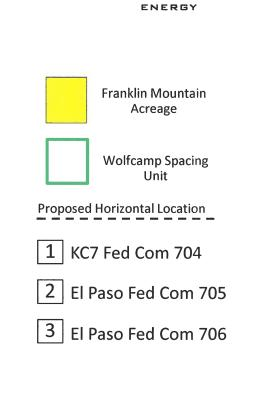
Producing Interval

Page 53 of 55

Released to Imaging: 3/2/2022 8:11:38 AM

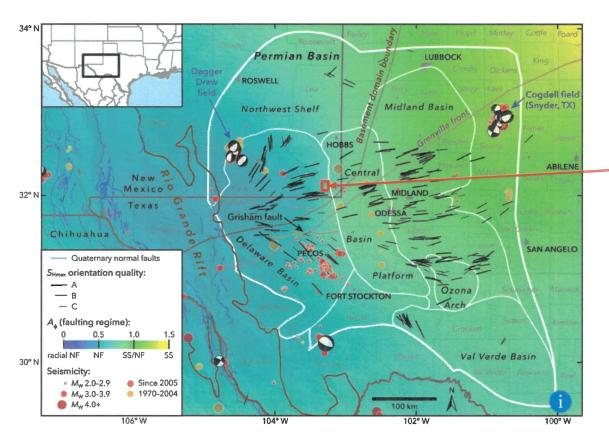
Wolfcamp Isopach





FRANKLIN MOUNTAIN

Regional Stress



- Red box shows the approximate location of the FMM development
- Reported local S_{Hmax} (Snee and Zoback, 2018) direction is ENE, around 265°
- The KC7 Fed Com 704, El Paso Fed Com 705 & 706 wells are planned to drill N-S, nearly orthogonal to S_{hmax}, optimal for induced fracture propagation

Snee, J.L. and Zoback, M.D., 2018, State of stress in the Permian Basin, Texas and New Mexico: Implications for induced seismicity: The Leading Edge, 37, no. 2

http://www.tleonline.org/theleadingedge/february_2018/MobilePagedArtic



Received by OCD: 3/1/2022 6:00:09 PM